

# The Emerald Bracelet Dallas, Texas

October 2005





**JACOBS** 

**GFF Planning** 



## **TABLE OF CONTENTS:**

# Tab I

Project Summary Emerald Bracelet Master Illustrative Plan

## Tab II

Woodall Rodgers Freeway Segment

## Tab III

U.S. Highway 75 Segment

# Tab IV

Interstate Highway 30 Segment

## Tab V

Interstate Highway 35E (Stemmons Freeway) Segment

# Tab VI

Design Standards





#### PROJECT SUMMARY

#### **BACKGROUND:**

The Emerald Bracelet is an idea for a continuous greenbelt encircling Downtown Dallas at its perimeter freeway loop. This idea was born out of early conceptual planning by the Inside the Loop Committee appointed by Dallas Mayor Laura Miller in April 2002, and was reinforced by the report of the Downtown Parks Master Plan team two years later.

Both groups put forth a vision for open space which might accomplish several purposes. First, in its simplest form, it would create a beautifully landscaped foreground against which Downtown's dramatic skyline would be viewed by thousands of daily visitors and commuters upon approach. Second, it might expand to include several larger park areas or deck parks in which active recreation might take place. And finally, the Emerald Bracelet might contain a continuous jogging or walking trail which would provide a 5.2-mile circuit appealing to Downtown residents, office workers and visitors – and which would connect the Katy Trail, East Dallas Veloway and Trinity River Trails.

Much of the land that would become the Emerald Bracelet is already in public ownership, but is disused excess right-of-way or lies beneath unsightly overhead structures without a cohesive plan. Vibrant neighborhoods, such as Uptown, Bryan Place and Deep Ellum are now separated from Downtown by these uninviting stretches of right-of-way. Attention to lighting, landscape and linkage could help cause the adjacent vitality (and therefore private investment) to "spill in" to Downtown.

#### THE PLANNING PROCESS:

Following the early concepts articulated by the Inside the Loop Committee, the idea for an Emerald Bracelet was endorsed and advanced in the Downtown Parks Master Plan (Carter and Burgess, June 2004) which referred to open space at Downtown's perimeter as "edge parks", and recommended seven specific sites as key opportunities for development as parks. Several of these were incorporated into the plans for the Emerald Bracelet, including the Woodall Rodgers Deck Park, portions of Gateway Park, Farmers Market East Park, two deck parks over the Interstate 30 canyon, Reunion Gateway Park and Jubilee Commons.

In late 2004, with financial underwriting from Belo Corp. through The Dallas Foundation, Good Fulton and Farrell Architects was engaged to prepare the attached report. The objectives of the report were to bring greater specificity to the recommendations of the Inside the Loop Committee and the Downtown Parks Master Plan. Our team prepared detailed maps of ownership and existing land uses, made recommendations regarding which parcels of land should be incorporated to create the Bracelet and where a trailway could feasibly be routed to create a continuous pedestrian and bicycle circuit. Additional consultants in the preparation of the report included Jacobs Civil (Mark Goode, Terry Watson and Jeremy Wyndham), authors of the Comprehensive Transportation Plan for the Dallas Central Business District to which this report is appended. Jacobs Civil addressed matters of traffic and transportation. TBG Partners (Jim Mansky and Ken Howell) served as landscape architects to establish design standards for paving materials, lighting, street furnishings and to prepare a palette of landscape materials. The sum of their efforts is directed to establish a consistency through the system during years of phased implementation.

The planning process proceeded through four phases over a period of several months. Those phases were data collection, mapping and analysis, priorities and recommendations and implementation strategies. Downtown stakeholders from the public and private sectors were engaged periodically throughout the process.

#### **RECOMMENDED ACTIONS:**

- 1. Adopt this report as a part of the <u>Comprehensive Transportation Plan for the Dallas Central Business</u>
  <u>District</u>, thereby giving the Emerald Bracelet official status as a part of the City of Dallas Thoroughfare Plan.

  (This action has been accomplished.)
- 2. Pursue with the City of the Dallas creation of a formal ordinance which, as a condition of platting, would mandate dedication of an access easement across properties which lie in the path of the Bracelet
- 3. Work with the Texas Department of Transportation to pursue cooperative landscape and irrigation enhancement of all Emerald Bracelet parcels which are within TxDOT right of way, including the removal of physical and landscape barriers between Downtown and adjoining districts. In addition, request permission to install any trailway sections which traverse these parcels. TxDOT has a landscape cost sharing program.
- 4. Conduct meetings with major private property owners who abut the Bracelet, such as Billingsley, Woodbine, Hunt Consolidated, Chavez, Camden and Transcontinental Realty. The purpose of these meetings would be to inform the property owners of the concept for the Bracelet and to secure their support and cooperation for the idea.









600 2400 Feet



**GFF Planning** 

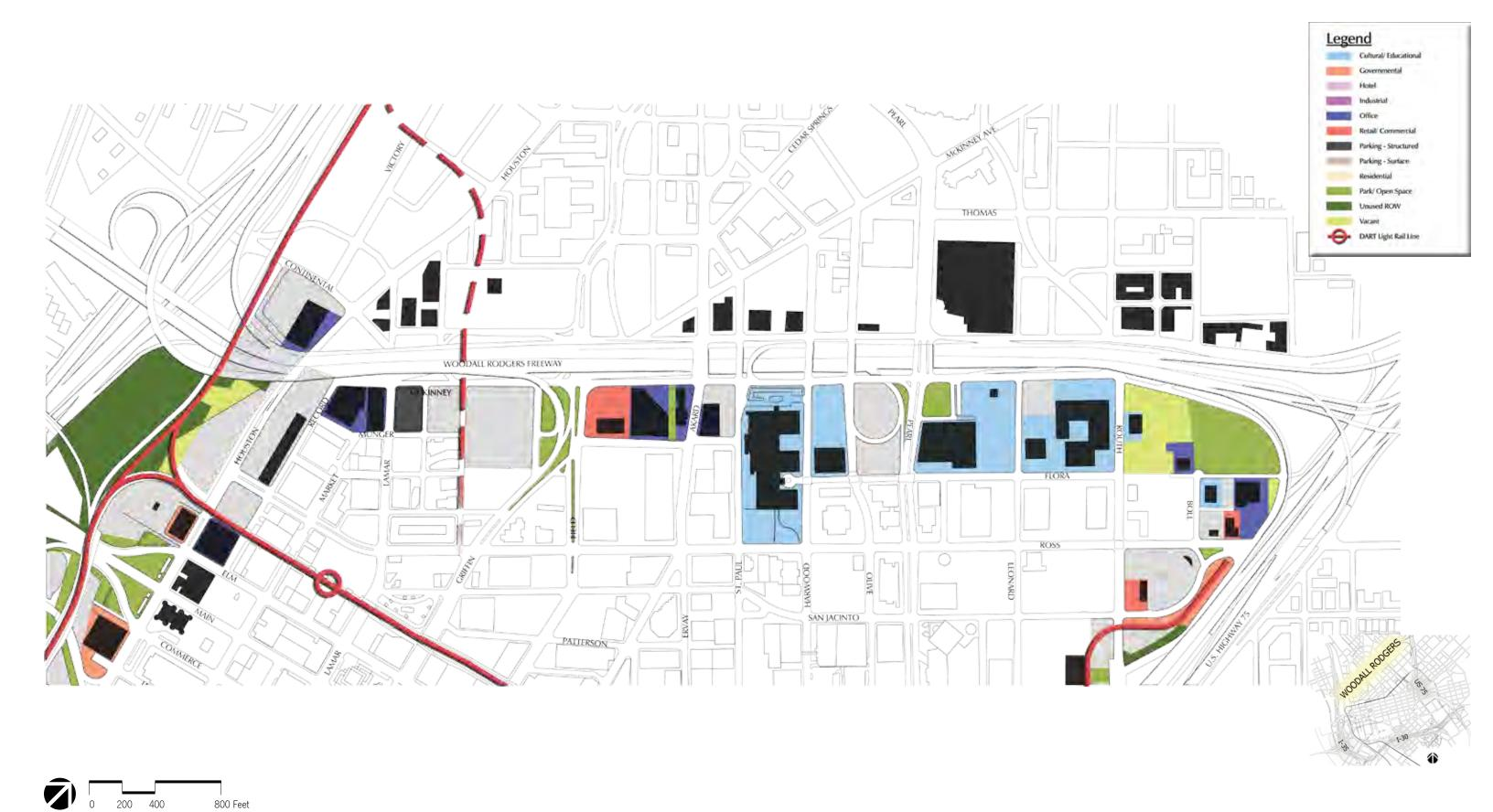
2808 Fairmount Street Suite 300 Dallas, Texas 75201

214.303.1500/Tel 214.303.1512/Fax www.gff.com



**JACOBS** 

**Master Illustrative Plan** 





2808 Fairmount Street Suite 300 Dallas, Texas 75201 214.303.1500/Tel 214.303.1512/Fax www.gff.com

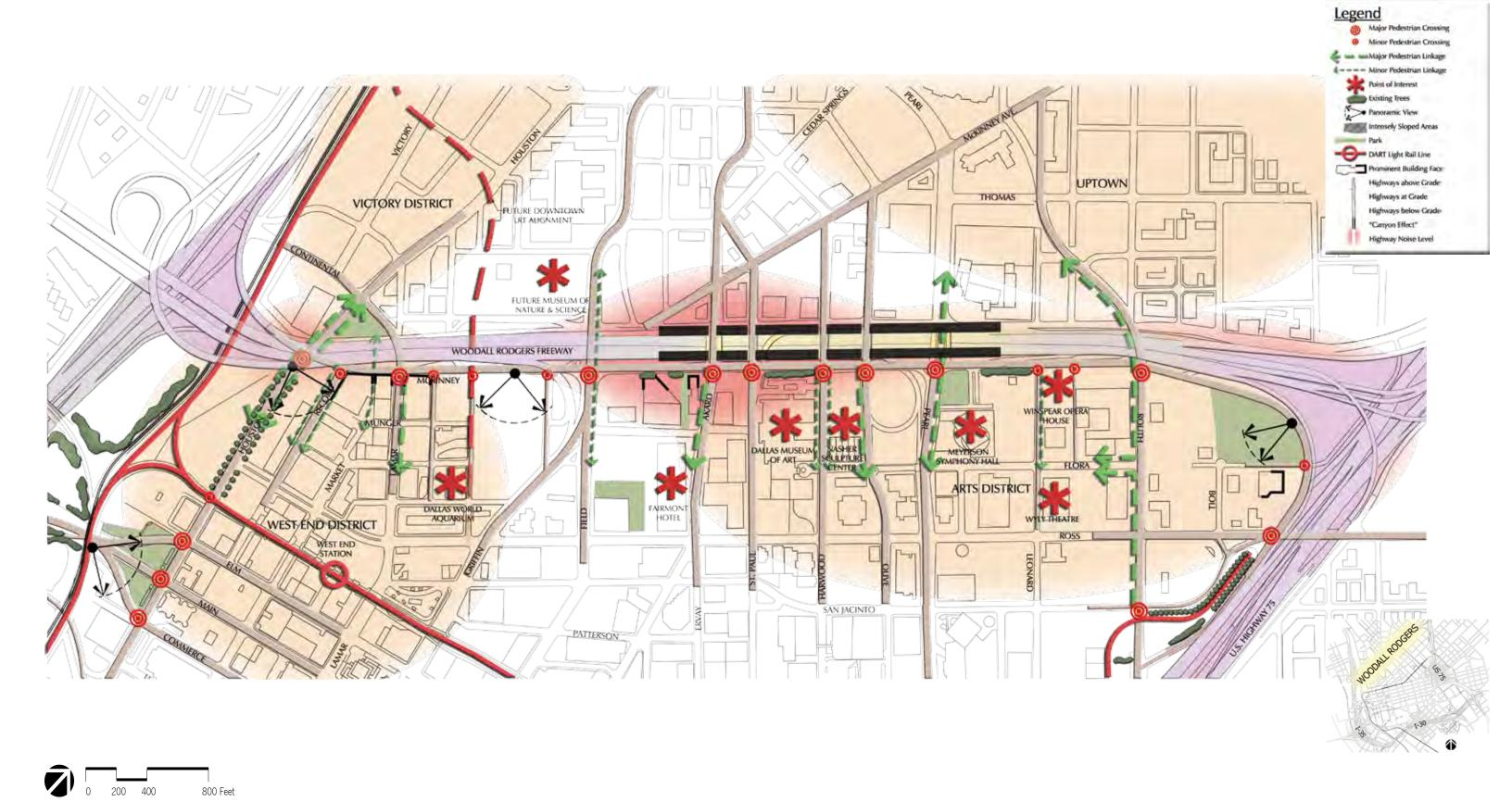






2808 Fairmount Street Suite 300 Dallas, Texas 75201









2808 Fairmount Street Suite 300 Dallas, Texas 75201











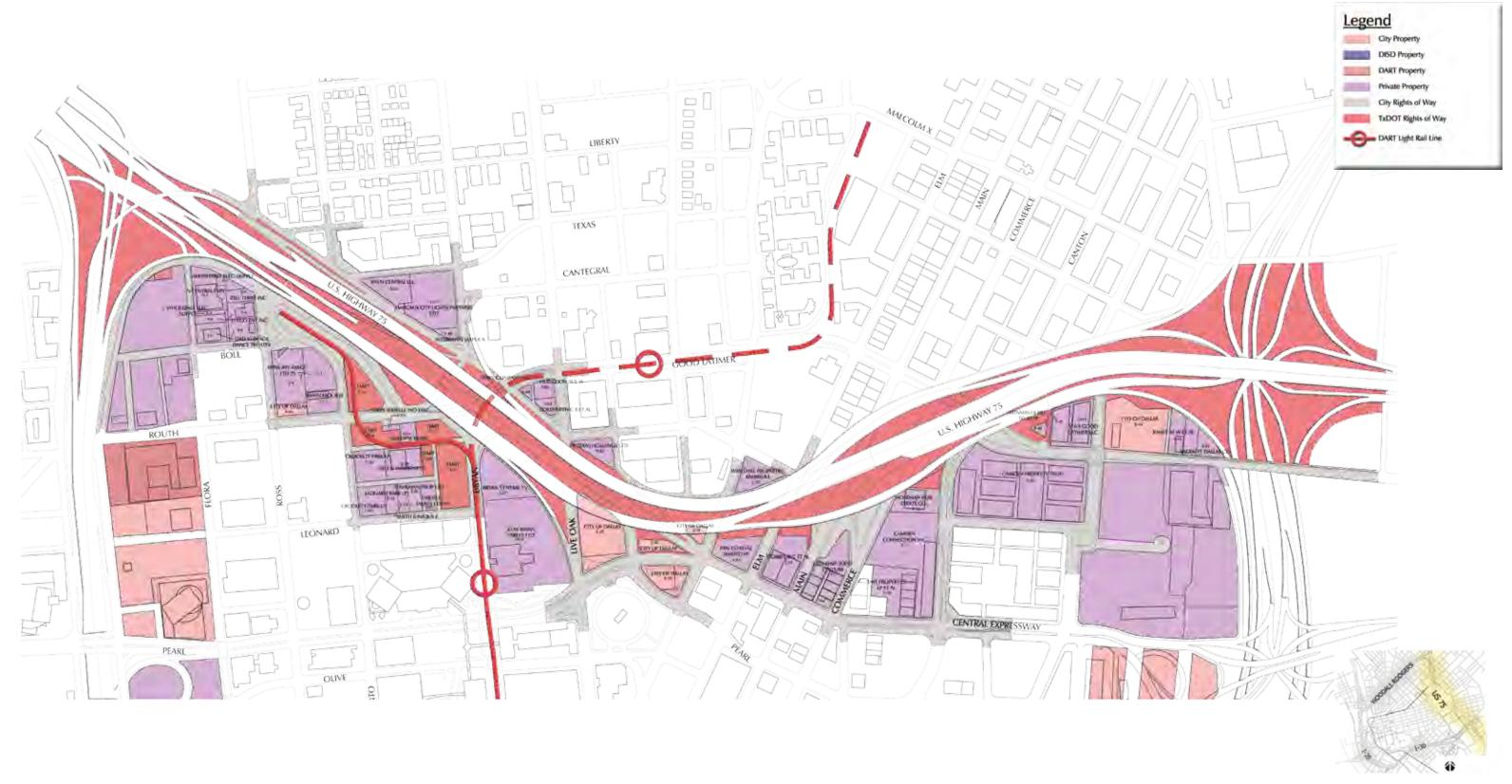






2808 Fairmount Street Suite 300 Dallas, Texas 75201 214.303.1500/Tel 214.303.1512/Fax www.gff.com













2808 Fairmount Street Suite 300 Dallas, Texas 75201 214.303.1500/Tel 214.303.1512/Fax www.gff.com





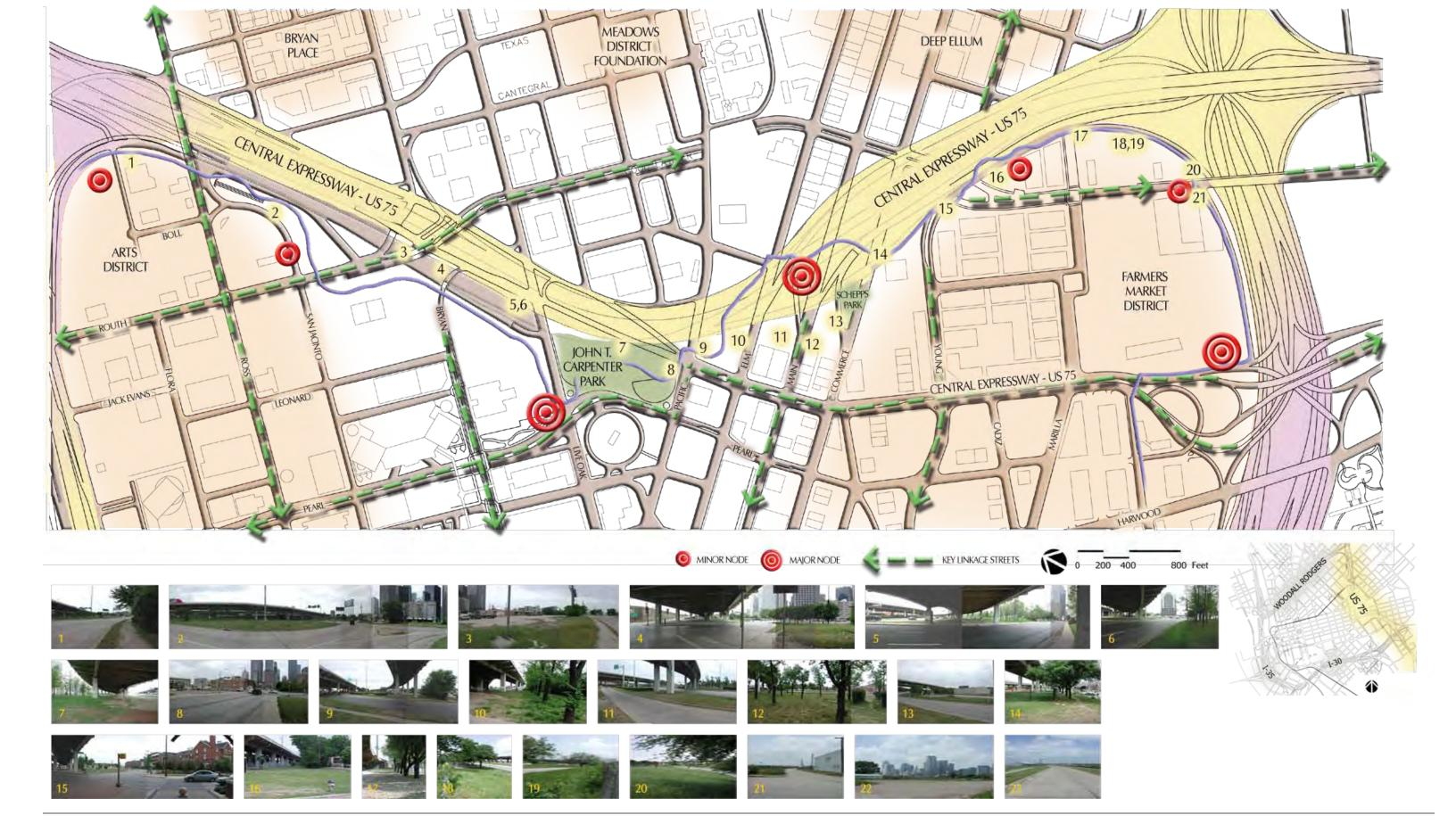




2808 Fairmount Street Suite 300 Dallas, Texas 75201 214.303.1500/Tel 214.303.1512/Fax www.gff.com



Dallas, Texas







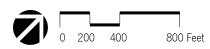
214.303.1500/Tel 214.303.1512/Fax

www.gff.com











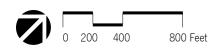
2808 Fairmount Street Suite 300 Dallas, Texas 75201









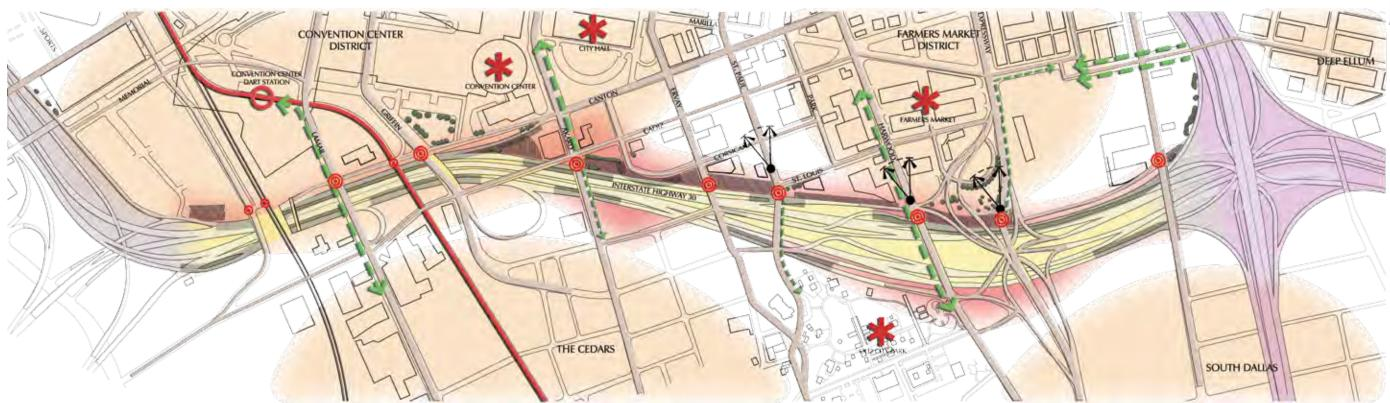




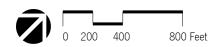
2808 Fairmount Street Suite 300 Dallas, Texas 75201













2808 Fairmount Street Suite 300 Dallas, Texas 75201

Dallas, Texas

214.303.1500/Tel 214.303.1512/Fax

www.gff.com









2808 Fairmount Street Suite 300 Dallas, Texas 75201

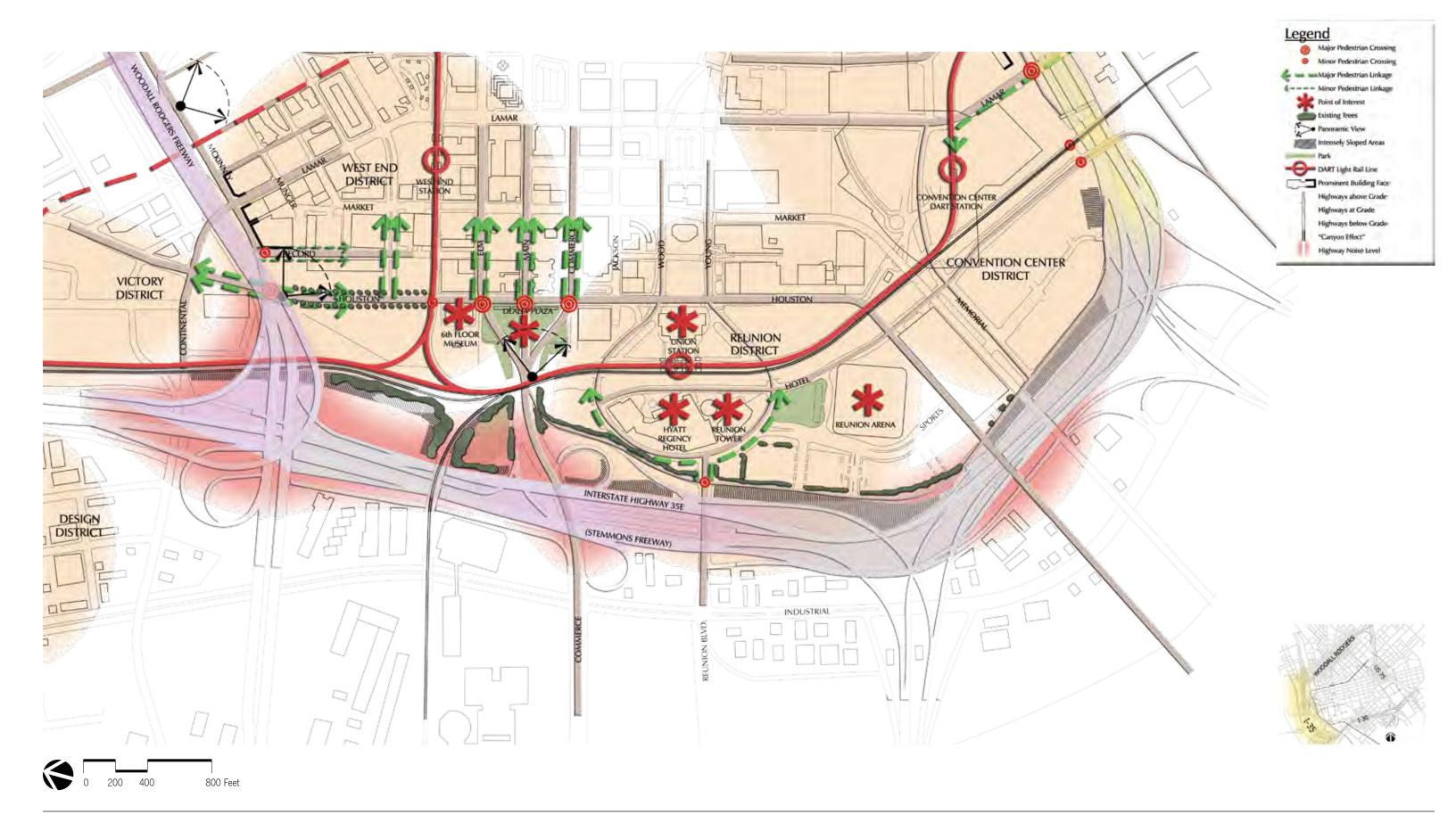






2808 Fairmount Street Suite 300 Dallas, Texas 75201 214.303.1500/Tel 214.303.1512/Fax www.gff.com







2808 Fairmount Street Suite 300 Dallas, Texas 75201 214.303.1500/Tel 214.303.1512/Fax www.gff.com



















800 Feet

0 200 400











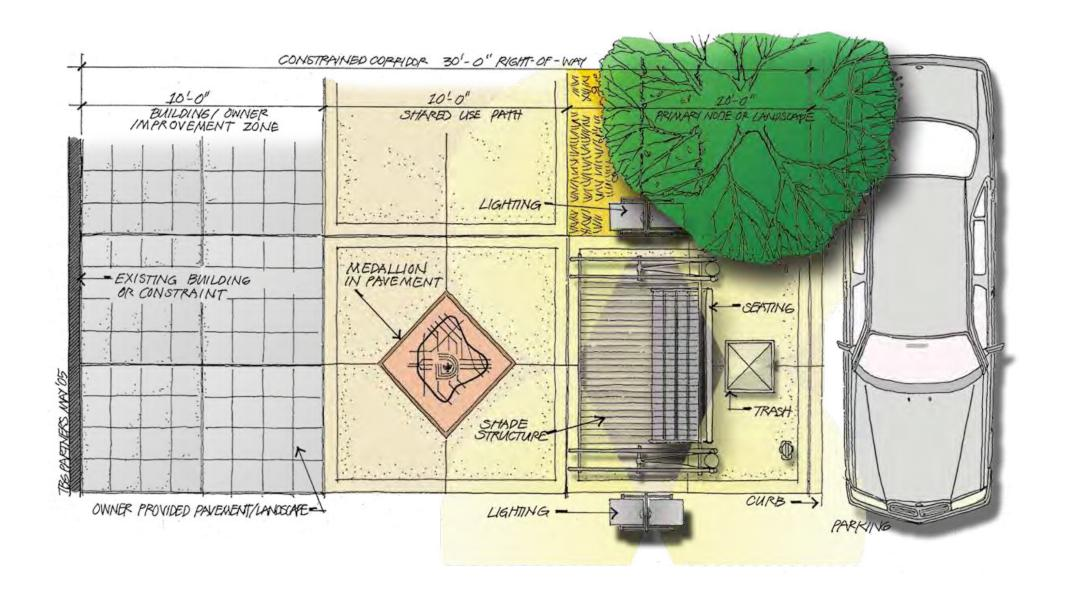


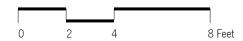
MINOR NODE MAJOR NODE KEY LINKAGE STREETS















2808 Fairmount Street

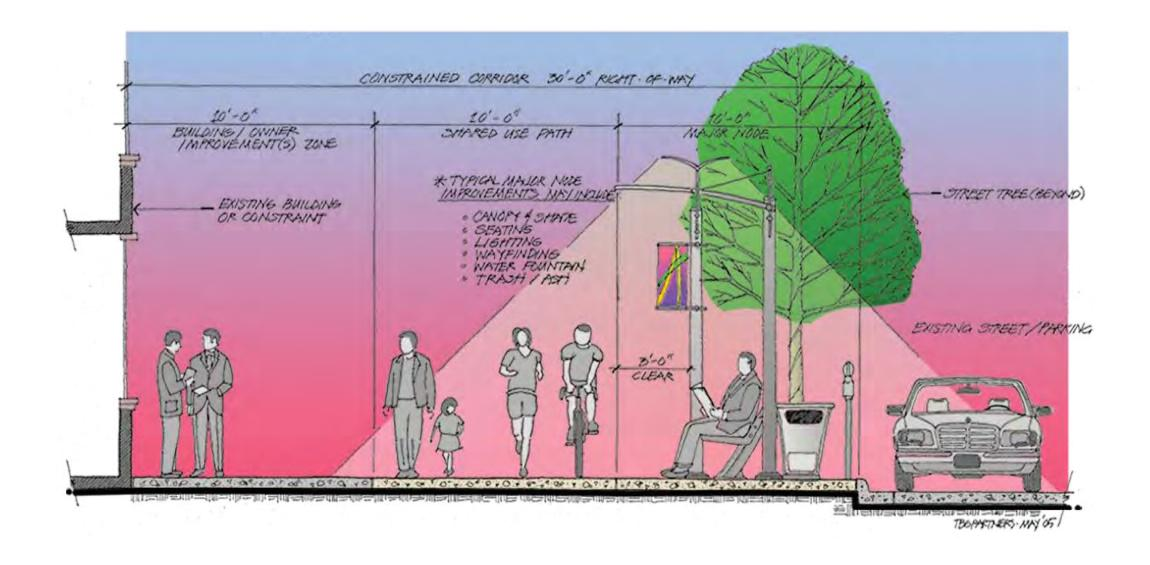
Suite 300 Dallas, Texas 75201

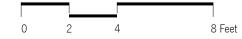


214.303.1500/Tel 214.303.1512/Fax

www.gff.com



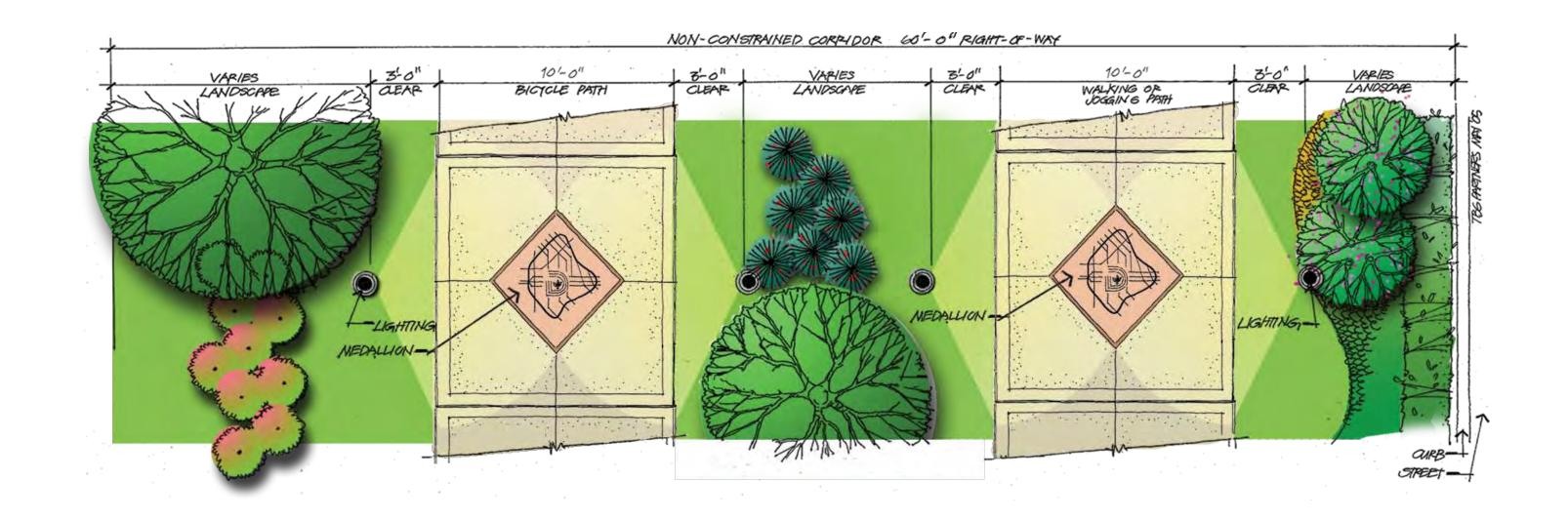


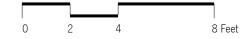




214.303.1500/Tel 214.303.1512/Fax

www.gff.com





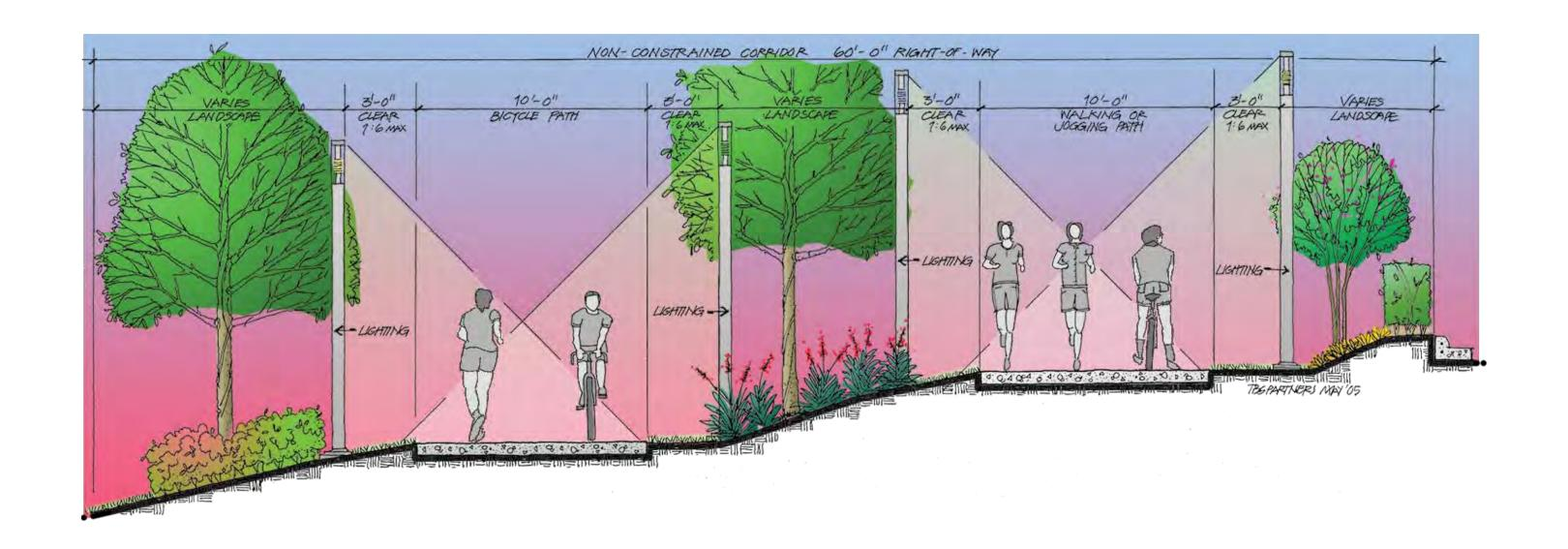


 2808 Fairmount Street
 214.303.1500/Tel

 Suite 300
 214.303.1512/Fax

 Dallas, Texas 75201
 www.gff.com











2808 Fairmount Street Suite 300 Dallas, Texas 75201









Leyland Cypress



ORNAMENTAL GRASSES

Mexican Feather Grass



Maiden Grass











Live Oak















**DECIDUOUS TREES** 















GROUNDCOVERS














RECEPTACLE



**ASH URN** 







SHRUBS

**BENCH** 

**BOLLARD** 

**BIKE RACK** 

**MEDALLION** 



**GFF Planning** 

2808 Fairmount Street Suite 300 Dallas, Texas 75201





**JACOBS** 

Landscape Materials







600 1200

2400 Feet

gff

**GFF Planning** 

2808 Fairmount Street Suite 300 Dallas, Texas 75201 214.303.1500/Tel 214.303.1512/Fax www.gff.com



**JACOBS** 

**Master Illustrative Plan**