Forward Dallas Comprehensive Land Use Plan

FORWARDALLAS 2.0

REVISED DRAFT #5 (GPG FINAL)

JULY 2024


Draft Version:

Staff

CLUP

CPC

Final (Council)







DRAFT ANNOTATION LEGEND

NEWLY ADDED PAGE





Newly added page / spread since last revision.
When shown, all or most content including text and graphics are newly added. Note:
Most or all text on pages with this asterisk will not be shown as pink, blue or yellow.

NEWLY ADDED TEXT

Lorem Ipsum Lorem Ipsum Lorem Ipsum = Newly added text since last revision. Most updated text will be pink, but in the limited instances where background color of page makes it difficult to read, text will appear blue or yellow for legibility

DRAFT TEXT UNDER REVIEW

Lorem Ipsum Lorem Ipsum = Draft text under review. Most updated text will be **red**, but in the limited instances where background color of page makes it difficult to read, text will appear **green** for legibility

Page Intentionally Left Blank





ORDINANCE

Page Intentionally Left Blank for Ordinance Page Intentionally Left Blank for Ordinance





ACKNOWLEDGMENTS

Page Intentionally Left Blank for Final Draft Acknowledgments Mayor / City Manager Page Intentionally Left Blank for Final Draft Acknowledgments





FORWARDALLAS Land Use Acknowledgment

City of Dallas' Department of Planning and Urban Design acknowledges the traditional territory of North Texas occupied by multiple American Indian groups because of the Trinity River which provided seasonal homes and trading exchanges. Most notably, it was inhabited by the Caddo, Wichita, and nomadic tribes such as the Comanche and Kiowa, and ancestral tribes including the Arkikosa, Atakapa, Karankawa, Tawakoni, and others. We recognize the American Indian peoples as original stewards of this land and all the relatives within it. The acknowledgment is a small gesture to a larger commitment to showing respect through ongoing awareness and action.





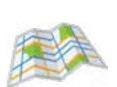
ALLAS.ONE.



Land Use Plan











CHAPTER 2: LAND USE THEMES

CHAPTER 3: PLACETYPES

CHAPTER 4: IMPLEMENTATION PLAN



2-1



4-1

Appendices









APPENDIX: A MAPS

APPENDIX: B EXISTING CONDITIONS REPORT

APPENDIX: C ENGAGEMENT REPORT

GLOSSARY + ACRONYMS









EXECUTIVE SUMMARY



HISTORY

Prior to looking forward, we must recognize that historically, in communities across the nation. land use and zoning has been used to exclude and segregate people of color. This has played a role in the creation and perpetuation of racial, economic and health inequities.

ForwardDallas cannot resolve the historical impact of inequitable land use and zoning issues overnight, or by itself, but the City is committed to applying an equity lens to how we plan and engage today and into the future.

ENGAGEMENT

1500+ IN-PERSON ATTENDEES

25000+ WEBMAP VISITS

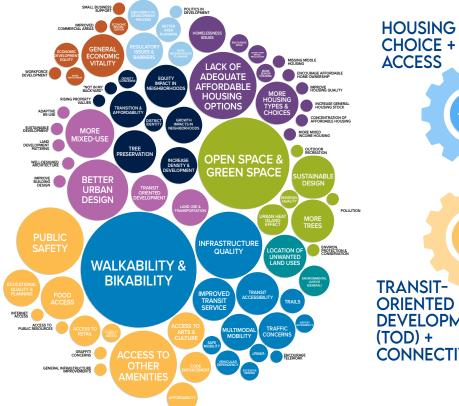
1600+ MAP COMMENTS

1000+ SURVEY RESPONSES

10000+ ONLINE USERS

200+ IN-PERSON EVENTS

70+ VIRTUAL EVENTS





TIMELINE

LAND-USE **VISIONING** LAND USE THEME **DEVELOPMENT**

PLACETYPE DEVELOPMENT **DRAFT PLAN REVIEW**

PUBLIC BRIEFINGS/

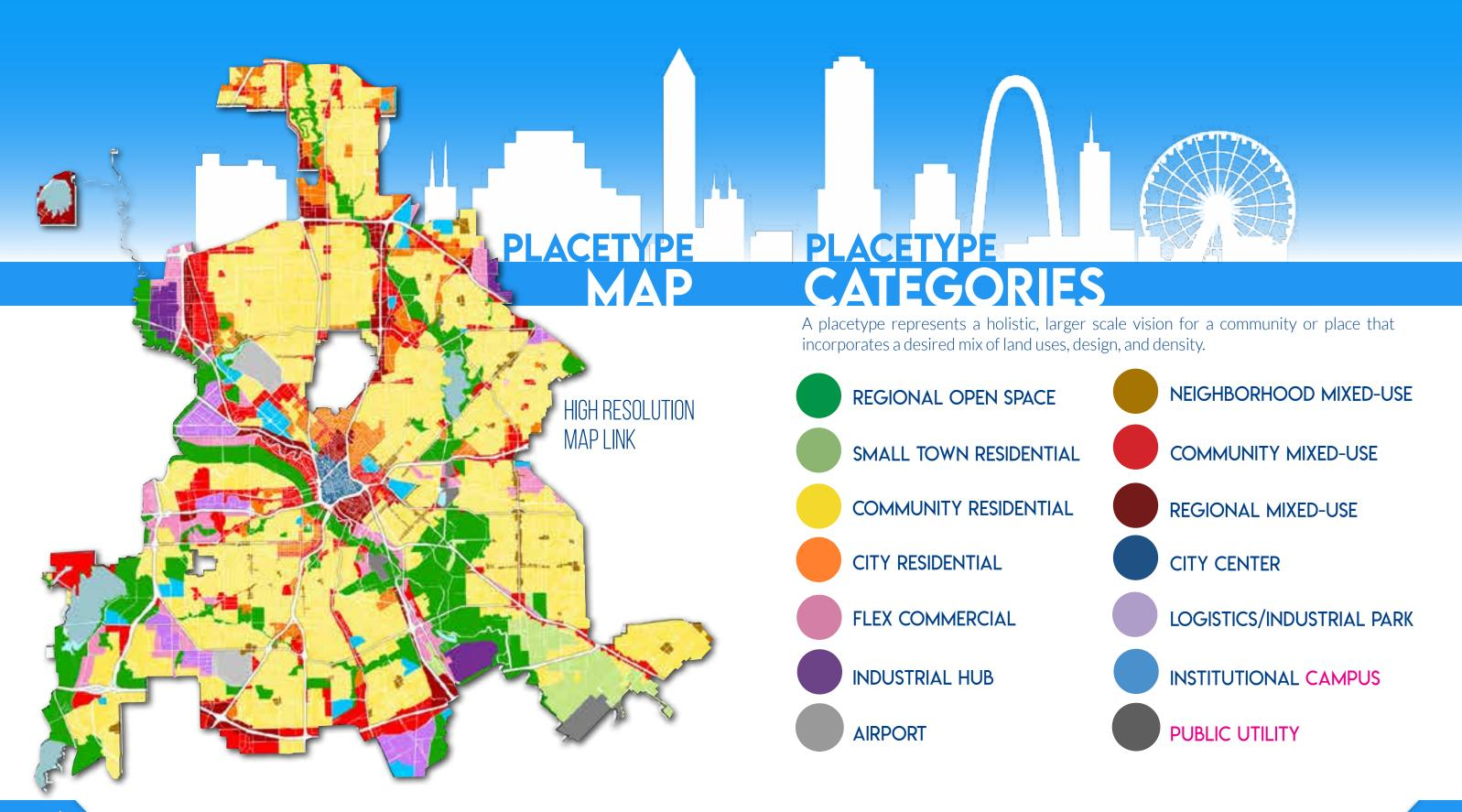
PROJECT INITIATION & EXISTING CONDITIONS

INITIAL COMMUNITY **ENGAGEMENT**

2023

FORWARDALLAS

EXECUTIVE SUMMARY







Objective 3: Support the

environmental protection

Objective 3: Promote a multi-

modal transportation network

of key natural resources

that is highly accessible

Objective 3: Align land use

policy and process with housing

strategies, plans, and programs

and well-connected

EXECUTIVE SUMMARY





JUSTICE +









Theme Goal: Actively and equitably protect communities from the effects of environmental hazards, while enhancing environmental quality through proactive protection, conservation, and sustainable practices in both natural and built environments.

Theme Goal: Advance safe, compact, and walkable mixed-use development around DART stations and other transportation nodes to further increase accessible connectivity to housing, job opportunities, and neighborhood amenities for all residents.

Theme Goal: Equitably increase attainable housing options throughout the city, particularly near job centers and transit-oriented locations, to meet the diverse housing needs of all people in Dallas.

Theme Goal: Promote equitable development of Dallas' diverse communities across the city, through the revitalization of neighborhood centers, commercial corridors, employment centers, and transit areas.

Theme Goal: Adopt and implement context-sensitive design and development guidance to help shape Dallas' streets, sidewalks, buildings, and open spaces, ensuring functional, safe, sustainable, and vibrant spaces that not only reflect but also enhance Dallas' distinct places and diverse communities.



Objective 1: Create and Support citywide Environmental Justice (EJ) goals



Objective 1: Encourage more housing, employment, services and amenities around transit stations



Objective 1: Provide a mix of housing types and affordabilities across all neighborhoods to meet diverse needs



Objective 1: Implement "transformative placemaking" strategies to revitalize commercial corridors, transit nodes,



and employment centers

Objective 1: Establish a citywide urban design framework

Objective 2: Mitigate negative environmental impacts from new development

Objective 2: Align transportation planning, land use planning, and development processes

Objective 2: Prioritize housing investments for the most vulnerable populations, especially the unhoused and those at high risk of displacement

Objective 2: Integrate urban design

standards and guidance into the

development review process

and future planning efforts

Objective 2: Prioritize **Objective 3:** Foster economically equitable growth by targeting Investment in underserved communities

resilient communities that are regionally connected and locally supported

Objective 4: Remove land use and zoning barriers that hinder small business development

Objective 3: Promote quality design principles to foster more inclusive and equitable neighborhoods

and spaces throughout Dallas





Page Intentionally Left Blank



CONTENTS

Overview
Purpose
History + Background
Process + Timeline
Community Values
How to Use the Plan



CHAPTER 1 INTRODUCTION



OVERVIEW

ForwardDallas 2.0 is the citywide visionary plan that establishes guidelines for how public and private land should be used and what the city should look like. Land use and urban design have significant impacts on most aspects of daily life, such as job opportunities, commute times, air quality, and access to recreation and green space.

BUC REVIEW ONLY CITY OF DALLAS CITY OF DALLAS

This section provides a general summary of what the plan is, what it isn't, and its importance for the city.

OVERVIEW



CHAPTER 1 | INTRODUCTION





FOREWORD

Many established neighborhoods, ranging from those that consist of exclusively single-family detached residences to those with a diverse array of housing types, have experienced considerable changes since the first ForwardDallas plan was published in 2006. in large part due to market demands for housing significantly outstripping our housing supply. While some of this redevelopment has benefitted neighborhoods, in too many instances, it has led to existing residents being displaced from their longtime homes. On one hand, many Dallas neighborhoods have experienced significant displacement despite being zoned single-family. On the other hand, neighborhoods that allow different housing types have not been immune to displacement, either.

The most important considerations as the City moves forward in the conversation about adding new housing types are (1) meeting the housing needs of Dallas residents in the midst of a housing shortage and in light of projections that housing demand will continue to grow along with the City itself; and (2) ensuring that residents of established neighborhoods are not displaced.

Other considerations are also relevant when having discussions about adding new housing types to existing neighborhoods.

FOREWORD (CONT.)

These considerations include but are not limited to ensuring that the new housing types are sensitive to and compatible with the existing housing in the neighborhood in terms of design and location, while addressing the infrastructure needs in the community, and mitigating any adverse environmental impacts that could result from the careless addition of the new housing types.

In contrast, certain considerations should not be given weight in any discussion about adding new types of housing. As history shows, land use and zoning have been used as tools to segregate people. Unfortunately, some continue to voice those sentiments today, particularly when it comes to excluding people of a lower socioeconomic status. Arguments based on these sentiments do not deserve any weight. Rather, land use and zoning decisions should proceed from the fundamental tenet that all residents of Dallas are equal and can live and thrive as neighbors in all parts of the City.

WHY UPDATE THIS NOW?

The previous iteration of the land use plan was approved by the City Council in 2006. During the ensuing 18 years, the city of Dallas has undergone rapid and significant growth. By revising our land use plan, we aim to envision new ways of utilizing and designing spaces in Dallas that offer equitable access to resources, reinforce the strengths of our communities, and foster continued growth as a thriving city accessible to all.

WHAT IS FORWARDDALLAS?

The ForwardDallas Comprehensive Land Use Plan Update, to be referenced as ForwardDallas 2.0, is a long-range, future land use vision that guides how and where the city grows over the coming decades and describes how to achieve that vision.

The plan is rooted in five overarching themes that serve as the foundation for the plan's goals, objectives, and actions steps.

Those themes are:

- 1. Environmental Justice and Sustainability
- 2. Transit-Oriented Development and Connectivity
- 3. Housing Choice and Access
- 4. Economic Development and Revitalization
- 5. Community and Urban Design

HOW WILL IT BE DONE?

Future land use plans are implemented through various tools and resources. One of the primary implementation tools is zoning. Zoning changes can be initiated by property owners or by the City. Implementation also occurs through the City's Capital Improvements Program, which allocates funding for projects including parks, streets, and utility connections.

WHAT THIS IS NOT

Forward Dallas 2.0 is not a regulatory document or a silver bullet for all public policy. It informs decisions about zoning and development, but does not constitute zoning nor change zoning. This plan and maps contained therein do not establish zoning district boundaries or regulations, nor do they guarantee that individual properties are suitable for the full range of land uses and design characteristics described within each placetype. Land use decisions on individual properties should consider not only the Future o Placetype Map, but other factors such as other city policies, the context of the surrounding area. and other individual site considerations that cannot be evaluated as part of the high-level policy guidance of Forward Dallas 2.0.

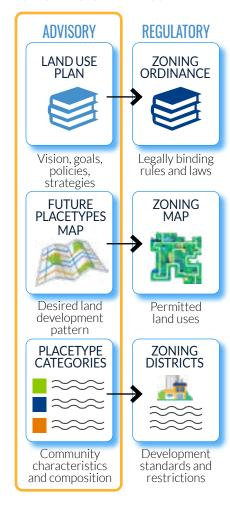
This plan does not recommend a city-initiated re-zoning of single-family neighborhoods. Under existing zoning, change has already come to countless established Dallas neighborhoods. Future policymaking should be sensitive to the fabic of neighborhoods, particularly those where long-term residents are at risk of displacement. Specifically, future discussions about different housing types and zoning considerations post ForwardDallas will require a separate public process that includes community engagement. City Plan Commission review and recommendation, and City Council adoption. Furthermore, tearing down existing housing for replacement and incompatible infill is not encouraged by this plan, particularly in areas at risk of displacement.

WHY IS THIS IMPORTANT?

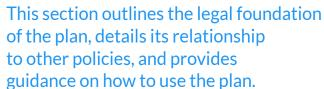
A comprehensive land use plan is a planning tool that outlines the vision for how land within a particular area should be used, developed, and managed over time. It can be important for several reasons:

- It can help to ensure that communities are developed to meet their needs and desired in areas, such as housing, parks, and other amenities.
- It can attract new businesses, industries, residential, and mixed-use development, and attract economic growth by providing a framework for development and zoning regulations.
- It can protect the environment and preserve natural resources by identifying areas that are sensitive to development and need protection.
- It can assist in infrastructure planning for transportation, water, and other services to support growth and development.
- It can provide a transparent and public process for planning and decision-making.

ROLE OF A FUTURE LAND USE PLAN



1-2 Revised Draft #5 (CPC Final) July 2024 Revised Draft #5 (CPC Final) July 2024



PURPOSE







LEGAL BASIS

City of Dallas Charter:

"The council may adopt [...] a comprehensive plan setting forth [...] policies to govern the future physical development of the city. Such plan may cover the entire city and all of its functions and services or may consist of a combination of plans governing specific functions and services or specific geographic areas which together cover the entire city and all of its functions and services."

Chapter 51A Dallas Development Code:

"The purpose of [the] comprehensive plan is to promote sound development of the city and promote the public health, safety, and welfare. The comprehensive plan is a plan for the long-range development of the city. The comprehensive plan sets forth policies to govern the future physical development of the city. The comprehensive plan shall serve as a guide to all future city council action concerning land use and development regulations, urban conservation and rehabilitation programs, and expenditures for capital improvements."

Texas Local Government Code:

The Texas Local Government Code, Section 213.005, states that municipalities may have comprehensive plans. Section 211.004 provides that zoning regulations must be adopted in accordance with the comprehensive plan.

RELATIONSHIP TO ZONING

"The relationship between the comprehensive plan and development regulations is that the comprehensive plan serves merely as a guide for rezoning requests rather than as a mandatory restriction on the city's authority to regulate land use. The comprehensive plan shall not constitute zoning regulations or establish zoning district boundaries. The comprehensive plan does not limit the ability of the city to prepare other plans, policies, or strategies as required. (Ord. Nos. 26371; 28073)".1

WORKING DRAFT

RELATIONSHIP TO HISTORIC DISTRICTS, CONSERVATION DISTRICTS, NEIGHBORHOOD STABILIZATION OVERLAYS, AND NEIGHBORHOOD-LED PLANNED DEVELOPMENT DISTRICTS

Historic Districts (HDs), Conservation Districts (CDs), Neighborhood Stabilization Overlays (NSOs) and other neighborhood-led efforts, including planned development districts (PDs), reflect thoughtful collaboration amongst stakeholders that allow neighborhoods to establish a more detailed vision of their community which ForwardDallas 2.0 does not change nor makes a recommendation to change. This plan does not preclude neighborhoods from creating such districts in the future.

1 Chapter 51A Dallas Development Code Sec. 51A-1.108, Comprehensive Plan

RELATIONSHIP TO OTHER PLANS

plan provides overarching context and guidance for smaller planning efforts including future neighborhood and corridor plans. While ForwardDallas 2.0 may provide sufficient guidance for the majority of the city, there may be areas where change is occurring at a pace for which a more granular analysis of an area is needed to sort out the property by property issues. For these areas, smaller area, neighborhood, or corridor plans may be most beneficial, both in areas without previous planning efforts and in areas with older area plans in need of an update.

Previously adopted plans with land use components were used to prepare the base draft of the ForwardDallas 2.0 land use map. Refinements were made based on changing conditions since original adoption, community feedback, and changing market conditions, as applicable. Land use plans are generally reviewed for an update every fiveten years, however, this has not occurred for most smaller area plans within the city.

RELATIONSHIP TO OTHER PLANS (CONT.)

These plans may still provide more detailed background information about the areas than what can be incorporated into a high-level, city-wide policy document; therefore, plans adopted more than a decade prior to the adoption of this plan may still be used as background reference. In areas where the original plan conflicts with ForwardDallas 2.0, FowardDallas 2.0 is the controlling land use policy. Plans adopted since the 2006 forwardDallas! plan are adopted into this Comprehensive Plan as components of the plan; however, policies in this plan supersede any policies in conflict with those in previously adopted plans.

Future area, neighborhood, or corridor plans that are adopted after the adoption of ForwardDallas 2.0 will be incorporated as amendments to and components of ForwardDallas 2.0. They advance the citywide vision, while providing the opportunity to work on more fine-grained issues with the local community. The more localized plans keep ForwardDallas 2.0 current and dynamic over time and hold as much weight as ForwardDallas 2.0.

HOW TO AMEND THE PLAN?

Plans should be adaptable documents and include an amendment process that provides an opportunity to propose, as part of the public process, changes or updates to the plan to address emergent economic or social trends or reflect new city plans and policies. Changes to the plan may occur through two different processes:

- 1. Annual tracking by staff to assess and report progress from implementation efforts, newly adopted City policies, or from zoning requests resulting in changes to the future land use vision for an area.
- 2. Adoption and incorporation of smaller area plans, including neighborhood and corridor plans, into the citywide plan.

MONITORING PROGRESS

After adoption of this plan, it is recommended that the city formalize a process for reviewing and updating, if necessary, the entirety of its comprehensive land use plan every ten years. The city should also consider completing a mid-cycle report of the plan five years after its adoption date to evaluate progress and maintain relevancy to the community, appointed and elected officials, and City staff. Annual reports and briefings will be provided to the City Plan Commission (CPC), applicable committees and sub-committees, City Council, and the general public.

WORKING DRAFT

INTRODUCTION | CHAPTER 1

Prior to looking forward, we must recognize that historically, in communities across the nation, land use and zoning has been used to exclude and segregate people of color.

HISTORY





HISTORICAL PLANNING CONTEXT

Zoning is the regulatory tool used by municipalities to enforce land-use policies and decisions that determine the physical development of land based on its usage, purpose, and geological characteristics. In its earliest application, zoning in the United States was intended to protect white single-family neighborhoods from the encroachment of common nuisances and people of color.

The impetus for employing zoning in cities was oftentimes to segregate undesired uses such as polluting industry away from white residential areas. Industrial land uses were intentionally located away from affluent white neighborhoods. As a result, nearly half of the areas in the city designated as "Racially/ Ethnic Concentrated Areas of Poverty" by the Federal Government have industrial uses in close proximity or in their midst.

The current proximity of residential homes to industrial areas reflects the lasting effects of Dallas' historical cumulative zoning, especially noticeable in the southern and western parts of the city.

Addressing these challenges becomes more complex due to discrepancies between adopted land use plans aimed at resolving such issues and subsequent zoning changes that haven't consistently aligned with the envisioned future development, as well as legal nonconforming land uses that continue to operate even after zoning is changed.

Zoning tools also frequently resulted from and into policies whose sole intent was to segregate land uses based on racial and socioeconomic demographics. Our nation has a troubled history of systematic practices and policies that have been used to enforce inequities. When Dallas adopted its first official zoning code in 1929, overtly or discreetly inequitable land use policies preceded its adoption and were codified into the zoning code. In 1921, Dallas adopted a city law which permitted neighborhoods to be legally closed to certain races.

Neighborhood and business associations who supported the 1926 Kessler Plan, such as the Kessler Plan Association, stated that "whites who have bought homes are entitled to protection from encroachment of Negroes moving into the neighborhood." 1

Much of post-World War II land use planning for residential areas has involved dedicating large land areas of Dallas solely for single-family, detached housing with pockets for large apartment complexes. This practice, coupled with underinvestment by banks and private developers in certain areas of the city, has contributed to limited housing options--- including types and price points--- and inadequate affordable housing. Zoning options have also not kept pace with evolving lifestyle and development trends, which have created barriers to developing different housing types and new, sensitively scaled, infill housing designs.

The Washington Post

TRENDS

CITY OF DALLAS

While emerging trends tell a story of population and economic growth in the city, significant equity challenges persist between certain population groups and geographic areas. Other important trends, such as the evolving economic use of space and shifting age demographics, point towards unique challenges and opportunities for future land use planning.

Dallas has experienced a 9% population increase in the last decade. While this is less than the growth rate of the Dallas-Fort Worth metroplex (43%) and Texas (26%) during this same period, the North Central Texas Council of Governments (NCTCOG) projected that the city's population will continue to grow over the next 20 years to 1.6 million by 2045, an increase of 300,000.

Dallas has seen an overall growth in median household incomes since 2010, a forty-two percent (42%) increase from around \$41,000 to \$58,249 (2021; ACS 5-Yr). While this is a lower growth rate than other peer cities studied, Dallas' median home values have increased at a greater rate than both the DFW metro and the State, at 37.4%, up to \$303,444 (2021; ACS 5-Yr).

This economic growth has led to uneven impacts on different population groups and geographic areas of the city. The rapid growth of home and property values has exacerbated challenges around housing costs, with 44.3% of Dallas renters and 25.1% of homeowners considered cost-burdened. Dallas leads all Texas peer city groups in the total number of persons living in poverty at 18.1%, while the percentage of people making over sixfigure incomes has increased by nearly 25%. This income inequality continues to express itself through the concentration of racialized poverty in some areas, with growing wealth in others. A Market Value Analysis has also demonstrated uneven opportunity for investment and development, leading to continued disinvestment in some areas, and growth and displacement pressures in

The Dallas economy continues to diversify, with large growth in areas such as management, the arts, real estate, professional and technical services, and education services. The national decline in traditional retail and office occupancy rates presents challenges and opportunities for land use and development throughout the city.

Over the past two decades, age distributions within the city have shown significant change. While persons over 55-64 and over 65 populations have grown 36% between 2010 and 2020, the next largest age group (20 – 34) only grew by 12.5% during the last ten (10) years. As of 2022, the median age in Dallas was 33.1 years, younger than the Dallas-Fort Worth-Arlington Metropolitan Statistical area with a median age of 35.3 years. These growing populations have different needs and lifestyles that will require careful thought about the provision of housing, leisure activities, services, and workforce preferences.

LEARN MORE IN THE EXISTING CONDITIONS REPORT



INTRODUCTION | CHAPTER 1

This section provides a summary of the steps taken to develop ForwardDallas 2.0.



PROCESS+ TIMELINE



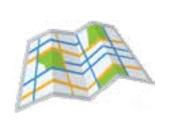














0





4

5

6



PROJECT INITIATION & EXISTING CONDITIONS

Kicking off the planning process and establishing a solid technical and conceptual foundation of Dallas.

INITIAL COMMUNITY ENGAGEMENT

Getting the community engagement efforts rolling with a series of workshops and an outline survey to identify priority issues.

LAND USE VISIONING

Forming the vision of Dallas' future together with the community and key stakeholders.

LAND USE THEME DEVELOPMENT

Development of land use themes based on the community's vision.

PLACETYPE & URBAN DESIGN MAP REVIEW

Meeting with the community to refine the placetypes into a recommended future placetype map.

DRAFT PLAN REVIEW

Community, staff, and advisory review of future placetype map.

PUBLIC BRIEFINGS/ HEARINGS + ADOPTION

Public discussion and review of draft plan and future land use map.

SEP 2021 - MAY 2022

SEP 2021 - MAY 2022

JUL 2022 - APR 2023

NOV 2022 - APR 2023

AUG 2022- MAY 2023

MAR 2023 - FALL 2024

FALL 2023 - FALL 2024

WORKING DRAFT WORKING DRAFT CHAPTER 1 | INTRODUCTION CITY OF DALLAS CITY OF DALLAS INTRODUCTION | CHAPTER 1

This section highlights the engagement process of the plan since its launch.

COMMUNITY LLL. ENGAGEMENT 1500+

10000+ IN-PERSON ATTENDEES ONLINE USERS

25000+ 1600+ 1000+

200+

The ForwardDallas engagement process started with an emphasis on consistent messaging and reaching residents "where there are." Relaying the message to diverse audiences served as the basis for developing specific engagement strategies and tools to extend the reach and convenience of the plan's message to underrepresented communities.

The plan draws its priorities and action steps from inclusive extensive community input, vital in shaping the City of Dallas' direction. Since its launch in September 2021, Dallas residents and stakeholders have actively participated through various ways, including in-person workshops. pop-up events, virtual discussions, and online/paper surveys.

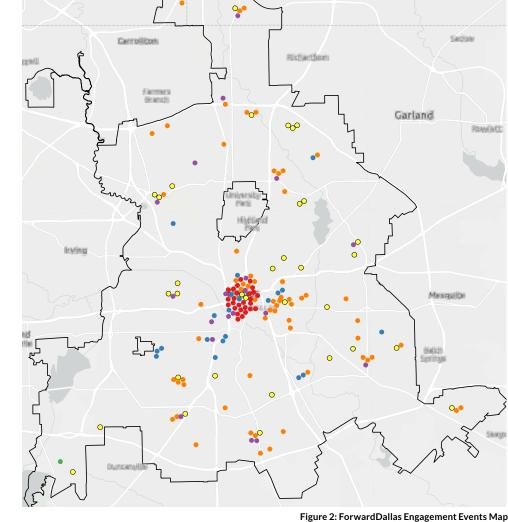
Public feedback has been summarized into key land use themes, shaping forthcoming action steps and policies. The word-cloud and topic bubbles (Figure 1) are scaled to represent the frequency of open-ended responses received for each theme. Each subtopic within the themes is distinctively color-coded for easy reference.

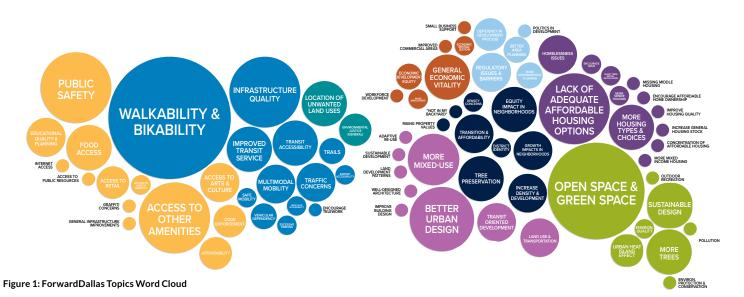
Mappingparticipant attendance and demographic data helps ensure that engagement efforts are equitably distributed throughout the city. The map in Figure 2 depicts event and engagement activity conducted throughout the course of the project.



- Advisory
- Capacity Building
- Listening Session/ Focus Group
- Open house
- Popup/Table
- Workshop

LEARN MORE IN THE ENGAGEMENT REPORT





1-10 Revised Draft #5 (CPC Final) July 2024 Revised Draft #5 (CPC Final) July 2024

CITY OF DALLAS

This plan is structured into 4 major sections, each building upon each other. The guide below provides a summary on how to navigate and best utilize this plan.

CHAPTER 1 | INTRODUCTION

HOW TO USE THIS PLAN





1 LAND USE THEMES

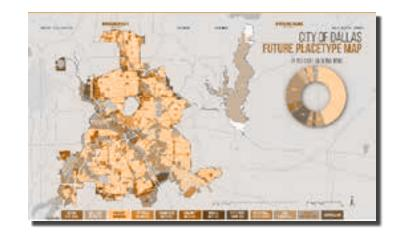


2 PLACETYPE DESCRIPTIONS



Details the land use themes developed from the community's shared values and vision. Each theme is made up of a primary goal, which provides direction and expectations of what the plan should achieve. Furthermore, each theme goal has a series of objectives that provide strategic recommendations on how to achieve each theme goal. Describes the various types of places in the city that represent a vision for the desired mix of uses, development character, urban design features, and density for areas within Dallas. This section provides character descriptions, application methods, and urban design guidance for each placetype.

3 FUTURE PLACETYPE MAP



Provides a graphical and geographical representation of where each placetype is located in the city and how they are related to each other.

4 IMPLEMENTATION PLAN



Details how each land use theme will be addressed, which agencies and departments will lead the effort, and a timeframe on when related action items will be achieved.

1-12 Revised Draft #5 (CPC Final) July 2024 Revised Draft #5 (CPC Final) July 2024 1-1



Page Intentionally Left Blank



CONTENTS

Environmental Justice
TOD + Connectivity
Housing Choice + Access
Economic Development + Revitalization
Community + Urban Design



CHAPTER 2 LAND USE THEMES



OVERVIEW

This chapter details the land use themes developed from the community's shared values and vision. Each theme is made up of a primary goal that provides direction and expectations of what the plan should achieve. Furthermore, each theme goal has a series of objectives that provide strategic recommendations on how to achieve each theme goal.



DID YOU KNOW?

Environmental Justice is the fair treatment and meaningful involvement of all people regardless of race, color, national origin, or income, concerning the development, implementation, and enforcement of environmental laws, regulations, and policies.¹

Environmental Justice ensures equitable access to healthy communities and environmental benefits. It prevents disproportionate burdens from environmental hazards and provides equitable involvement in decision-making processes for all people, regardless of race, ethnicity, income, or national origin².

Sustainability is the concept of creating and maintaining conditions under which humans and nature can exist in productive harmony and that permit fulfilling social, economic, and other requirements of present and future generations.³

1. United States EPA 2. City of Dallas OEQS 3. NEPA

ENVIRONMENTAL JUSTICE + SUSTAINABILITY

WHY IS THIS IMPORTANT? (KEY ISSUES)

1. Inequitable concentration of incompatible land-uses in communities of color leading to R/ECAP (Racially or Ethically Concentrated Areas of Poverty) areas.

WORKING DRAFT

- 2. Communities at risk near floodplains.
- 3. Negative impacts on community quality of life, health, air quality and water quality due to heavy industrial proximities.
- 4. Excessive impervious surfaces citywide, increasing urban heat island effect and storm water runoff.



Decrease the % of industrial zones/ uses near residential

zones/uses*

(Key Performance Indicators to be developed and tracked post plan adoption with annual reporting to either City Plan Commission or Council.)

WHERE ARE WE TODAY?

AY? (CURRENT CONDITIONS)

Land use policy has played a significant role in the disparate distribution of environmental burdens, particularly near communities of color, and outdated land use and zoning tools have reinforced barriers to addressing environmental justice concerns. The City of Dallas has nearly 70,000 acres of residential land (32% of city land), of which almost 10,700 acres (5% of city land) is within a 1000 feet of an industrially zoned district. ForwardDallas 2.0 prioritizes environmental justice concerns and identifies multiple areas on the future placetype map where changes in the future land use mix should occur to encourage healthier environments for people and habitat.

Dallas is the second-most polluted city in Texas regarding heat-generated ozone and the 16th most polluted in the US. Adding to the challenge is Dallas' increasing percentage of impermeable surfaces leading to the city's urban heat-island, which is the second-highest rate in the nation behind Phoenix. Following recommendations in the Comprehensive Environmental and Climate Action Plan (CECAP), this plan explores ways to reduce emissions and impervious land coverage through more sustainable land use practices.

3 WHAT NEEDS TO BE DONE?

(OBJECTIVES)

Create and Support Citywide Environmental Justice (EJ) Goals

Mitigate Negative
Environmental and Public
Health Impacts from the
Built Environment

Support the Environmental Protection and Expansion of Natural Resources

4 HOW WILL IT BE DONE?

WORKING DRAFT

(ACTION ITEMS)

WHO WILL DO IT?

(LEAD PARTNER)

Refer to Implementation Tables in Chapter 4

5 MEASURING SUCCESS

(METRICS)

6 EQUITY CONNECTION

*Implement policies and programs on existing pollution sources to identify compatible land use decisions in/near equity priority areas (Dallas Racial Equity Plan).

2-2





LAND USE THEMES | CHAPTER 2



TRANSIT-ORIENTED DEVELOPMENT (TOD) + CONNECTIVITY

WHY IS THIS IMPORTANT?

- 1. Overly restrictive zoning requirements limit a mix of uses around potential TOD sites that hinders feasibility.
- 2. Lack of integration and coordination in the planning of last mile connections.

(KEY ISSUES)

CITY OF DALLAS

- 3. Parking regulations citywide do not incentivize transitsupportive density.
- 4. Inequitable access to goods and services

Advance safe, compact, and walkable mixed-use development around DART stations and other transportation nodes to further increase accessible connectivity to housing, job opportunities, and neighborhood amenities for all residents.



Increase % of land use mix within **TOD** centers*

(Key Performance Indicators to be developed and tracked post plan adoption with annual reporting to either City Plan Commission or Council.)

Transit-Oriented Development (TOD) is a pattern of higherdensity residential, commercial, office, and civic uses with an urban design and high-quality support for walking, bicycling, transit use, and other forms of non-vehicular transportation, developed near high-performance transit stations. TOD is often encouraged using special development regulations around transit stations that require greater density, a higherquality public realm, limited parking, and connections to adjoining neighborhoods. It aims to spur economic growth, expand housing opportunities, increase connectivity around a mix of land uses, and promote revitalization around DART stations and transportation nodes.

TOD can be focused around 1/2 mile of major transit nodes. such as DART rails stations and bus transfer centers. However. TOD around bike, bus, and trail infrastructure are generally developed at lower intensities to blend appropriately with the scale of surrounding areas, where the range of walkable access is generally within a 1/4 mile of these connections.

WHERE ARE WE TODAY?

TOD should incorporate various

infrastructure. Dallas contains 249

miles of trails, over 100 DART bus

and there are 65 light-rail stations

within DART's system, 46 of which

are located within Dallas city limits.

with examples of walkable, transit-

oriented development are located

downtown and to the north along

the Orange line around Uptown, City

Place and Mockingbird Station. The

roughly 25,800 acres, approximately

11% of the city's land area. Of that

land, approximately 2,500 acres, or

10%, is city-owned, half of which is

parkland, and approximately 13%

of the total acreage is vacant.

land within TOD areas (1/2 mile

of DART rail stations) comprises

The majority of the rail stations

routes, over 100 miles of bike lanes

modes of transportation

Vacant or undeveloped land at the time of this plan presents an opportunity for a mix of new and equitable development including more options for housing, employment, and services.

(CURRENT CONDITIONS)

Some land use and zoning barriers may limit the potential around certain stations. Approximately 33% of the land around rail stations is zoned for low-density residential use. Future land use planning around these stations should be coordinated between the City, DART, and the surrounding neighborhoods to ensure that new development is well-integrated, connected, and appropriately adapted to the context.



(OBJECTIVES)

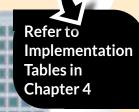
- Encourage more housing, employment, services, and amenities around transit stations.
- Align Transportation Planning, Land Use Planning, and **Development Processes.**
- Promote a multi-modal transportation network that is highly accessible and well-connected.



(ACTION ITEMS)

WHO WILL DO IT?

(LEAD PARTNER)



MEASURING SUCCESS

(METRICS)

EQUITY CONNECTION

*Investigate rezoning to encourage more development and walkability near transit in historically disadvantaged communities (Dallas Racial Equity Plan).

TOD typologies groups station areas into several "types" based on context and predominant mode of access.



MIXED USE CENTERS

CITY CENTER

SPECIAL PURPOSE CENTERS

TOD TYPOLOGIES

TYPOLOGIES

that context varies

throughout the city and

of development, use mix,

provides broad parameters for the scale and intensity

access, and market potential.

Each typology should feature

multiple modes of transpor-

These typologies are based

emphasis on their connec-

on Placetypes).

on DART's typologies with an

tion Dallas' future placetypes (see Chapter 3 for more info

For details on the application

of these typologies within

DART's "Transit Oriented

Development Guidelines".

Appendix A: Maps

Map of DART Rail Stations and TOD Typologies in:

DART station area, refer to

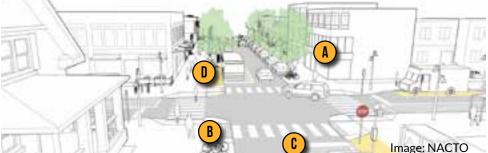
tation.

TOD typologies acknowledge

Example: Hampton Station

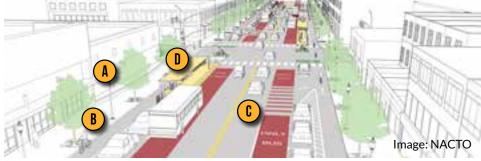
NEIGHBORHOOD CENTERS DART Typology: Community Centers

WORKING DRAFT

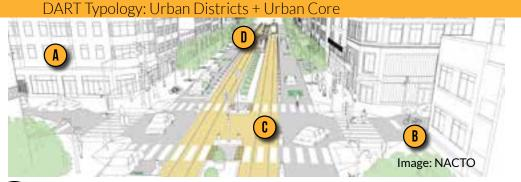


AIXED-USE CENTERS

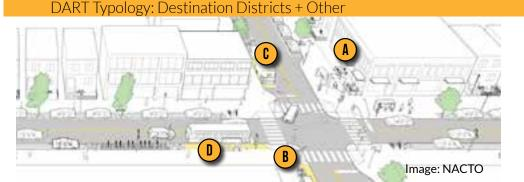
DART Typology: Urban Districts + Town Centers



CITY CENTERS



SPECIAL PURPOSE CENTER



Character Description Neighborhood Centers are

local activity centers in a suburban context with a low to moderate mix of uses near a transit station or center.

Example: Beckley Ave & Commerce St

Character Description These districts serve as commercial destinations and tend to include a mix of mid-rise uses catering to the daily needs of residents and workers in surrounding communities.

Example: McKinney Avenue

Character Description

These locations provide the highest levels of activity, density, mix of land uses, walkability, and transit access. Serves as central retail and entertainment destinations for the city.



Example: Parkland Health

LIGHT RAIL

TOD Typology Key Elements

- Buildings lining pedestrian-friendly streets and public spaces.
- Walking, cycling, & scootering offer multimodal access.
- Pattern and scale of development tends to support the potential for reduced parking, car usage, and/or lowspeed vehicular traffic.
- Creating designated space for curbside stops can reduce transit delays and create a safer environment for pedestrians and cyclists.

MODES OF TRANSPORTATION

WALKING





BICYCLE/SCOOTER

STREETCAR/TROLLEY



COMMUTER RAII



Character Description These districts have an

exclusive or predominant use, such as medical, employment, cultural, entertainment, or industrial and are often arranged in a campus setting, requiring more flexibility on block size.



Revised Draft #5 (CPC Final) July 2024



HOUSING CHOICE + ACCESS

Equitably increase attainable housing options throughout the city. meet the diverse housing needs of all people in Dallas.

WORKING DRAFT

particularly near job centers and transit-oriented locations, to



DID YOU

As a fundamental right, housing access refers not only to affordable housing for households with the lowest incomes but also ensures opportunities for residents of all incomes. phases of life, abilities, and lifestyles. This includes locating a variety of diverse and sensitively scaled housing types throughout the city, particularly in areas near transit, employment centers, services and amenities, as well as preserving and strengthening naturally occurring affordable and workforce housing in established neighborhoods.

WHY IS THIS IMPORTANT?

1. Decreasing stock of naturally occurring affordable housing.

WORKING DRAFT

- 2. A lack of diverse and affordable housing options citywide due in part to zoning and land use barriers.
- 3. Need for increased coordination between housing, economic development and

transportation planning.

(KEY ISSUES)

4. Disproportionate displacement in low-to-moderate income areas due in part to burdensome development restrictions.



Increase # of housing units in areas of displacement risk. TOD areas, and commercial corridors (REP) *

(Key Performance Indicators to be developed and tracked post plan adoption with annual reporting to either City Plan Commission or Council.)



WHERE ARE WE TODAY? **CURRENT CONDITIONS**

Over the past several years, housing costs have risen significantly, and incomes have not kept pace, particularly for Black and Latinx residents. According to the 2021 US Census American Community Survey (ACS) 5-year estimates, there have been significant changes in housing costs between the same survey in 2018. Estimated median home value has risen to \$303,444 from \$209,700, and Median Gross Rent is estimated at \$1,305, up from \$1,054. Median Household Income has risen to \$58,249, up from \$52,210, but has not increased proportionally with the increased cost of housing. US Census data further approximates that 44% of Dallas renters (59% of households) and 25% of owneroccupied households (41%) are considered cost-burdened

Dallas' total cost burdened household percentage is roughly 36%. In 2023, the City of Dallas adopted an updated housing policy, Housing Policy 2033, that included extensive housing-related data, much of which demonstrated continued disparities in housing opportunity and the need for a different approach to housing. Dallasites are increasingly more housing cost burdened, but the impact is falling disproportionally on Black and Latinx residents whose median household incomes are far less than White (Non-Hispanic/Latinx) households and whose median home values are estimated to be up to three times lower than the average median home value for White (Non-Hispanic/Latinx) households.



(OBJECTIVES)

Provide a mix of housing types and affordabilities across all neighborhoods to meet diverse needs.

Coordinate stabilization efforts in neighborhoods experiencing change, particularly in areas most vulnerable to displacement.

Align Land Use Policy & Process with Housing Strategies, Plans, and Programs

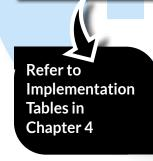


HOW WILL IT BE DONE?

(ACTION ITEMS)



(LEAD PARTNER)





(METRICS)



*Close the homeownership gap and secure housing stability by deploying anti-displacement strategies in transitioning neighborhoods (e.g., gentrification) to address longstanding inequities by ensuring zoning is inclusive of historically disadvantaged communities to encourage sustainability and thriving opportunities. (Dallas Racial Equity Plan).

DID YOU KNOW?

As Dallas experiences shifting market trends for retail and office spaces and geographical shifts in investment, land use policy must proactively respond to these dynamics while laying the foundation for a more balanced and equitable city.

A significant number of aging and underutilized commercial corridors present opportunities for placemaking, revisioning, and revitalization to inject new life into areas and accommodate the current and future demand for mixed use developments.

Additionally, the City's transit stations and high-capacity bus routes offer unique opportunities to drive transit-oriented development, seamlessly connecting people to employment.

ECONOMIC DEVELOPMENT + REVITALIZATION

WHY IS THIS IMPORTANT?

- Barriers to equitable economic development opportunities in areas with a concentration of incompatible land uses.
- 2. Increased vacancy in singleuse commercial shopping centers, corridors, and office parks due, in part, to restrictive use requirements.

(KEY ISSUES)

 Private investment and development barriers in Southern Dallas due to aging or non-existent infrastructure and difficulties accessing capital for local investors.

CITY OF DALLAS



Promote equitable development of Dallas' diverse communities

Increase percentage of mixed-use zoning along commercial corridors.*

(Key Performance Indicators to be developed and tracked post plan adoption with annual reporting to either City Plan Commission or Council.)

WHERE ARE WE TODAY?

Y? (CURRENT CONDITIONS)

One of the implementation items of the City of Dallas recently adopted (2022) Economic Development Policy (EDP) is to adopt a future land use map to address land use inequities, guide development and increase opportunities in disinvested areas. ForwardDallas is

aligned with the EDP, and the future land use recommendations in this plan support placing focus on aging and underutilized commercial corridors, particularly those adjacent to disinvested and underserved neighborhoods, to inject new life into areas with existing infrastructure.

3 WHAT NEEDS TO BE DONE?

(OBJECTIVES)

Implement Transformative
Placemaking Strategies to Revitalize
Commercial Corridors, Transit
Nodes, and Employment Centers

Prioritize Equitable Growth by Strategically Targeting Investment in Underserved Communities

Foster Economically Resilient
Communities Though Diverse and
Sustainable Development Practices

Remove land use and zoning barriers that hinder small business development

4 HOW WILL IT BE DONE?

(ACTION ITEMS)

WHO WILL DO IT?

(LEAD PARTNER)

Refer to Implementation Tables in Chapter 4

5 MEASURING SUCCESS

(METRICS)

6 EQUITY CONNECTION

*Increase the development of historically disadvantaged communities with high residential vacancies (Dallas Racial Equity Plan).

2-10

GOAL

DID YOU

Urban design crucially shapes the public realm to promote a healthy and socially interactive environment, thus contributing to the city's economic success. It gives form, shape, and character to buildings, neighborhoods, and the city, making each more functional and visually appealing.

COMMUNITY + URBAN DESIGN

WHY IS THIS IMPORTANT? (KEY ISSUES)

urban sprawl and form. detrimental to quality of life

WORKING DRAFT

- of cohesive urban design in the city identity
- 1. Unsustainable 2. Historical lack 3. Lack of historic preservation led to loss of community



(OBJECTIVES)

Establish a Citywide Urban Design Framework

Integrate urban design standards and guidance into the development review process and future planning efforts

 (\mathbf{C}) Strengthen the sense of place and community identity for all Dallas neighborhoods

HOW WILL IT BE DONE?

Adopt and implement context-sensitive design and development guidance

to help shape Dallas' streets, sidewalks, buildings, and open spaces, ensuring functional, safe, sustainable, and vibrant spaces that not only reflect but also

enhance Dallas' distinct places and diverse communities.

(ACTION ITEMS)

WHO WILL DO IT?

(LEAD PARTNER)

Refer to **Implementation** Tables in Chapter 4

Metrics to be developed with citywide urban design guidelines

(Key Performance Indicators to be developed and tracked post plan adoption with annual reporting to either City Plan **Commission or Council.)**

MEASURING SUCCESS (METRICS)

EQUITY CONNECTION

> **Engage residents** through arts and cultural programs that fully integrate neighborhoods and historically disadvantaged communities into civic life and create a community ecosystem where art and culture are valued in every neighborhood. (Dallas Racial Equity Plan).

2)

WHERE ARE WE TODAY? (CURRENT CONDITIONS)

A comprehensive or citywide set of urban design guidelines currently does not exist. The implementation of urban design principles within the city is primarily achieved through a handful of policies, precedents, and

projects that provide guidance and best practices for the public realm. To date, of the 40 urban design action items within ForwardDallas 2006, only seven (7) have been substantially completed.

2-12



URBAN DESIGN PRINCIPLES

- 1. Enhance the physical design of the public realm by harmoniously integrating citywide initiatives with local community values.
- 2. Build a resilient and sustainable Dallas to improve quality of life, focusing on equity, harmonizing the built and natural environment, and bolstering economic vitality.
- 3. Develop a balanced multimodal mobility network that creates a safe and more well-connected city.
- 4. Maximize the contributions of each public space to more effectively thread together the built environment.
- 5. New development should celebrate distinct built and
- to further enhance the public experience.

COMMUNITY + URBAN DESIGN

Adopt and implement context-sensitive design and development guidance to help shape Dallas' streets, sidewalks, buildings, and open spaces, ensuring functional, safe, sustainable, and vibrant spaces that not only reflect but also enhance Dallas' distinct places and diverse communities.



Community + Urban Design guidance within this document will be provided using two element types: Urban Framework & Urban Form

CITY OF DALLAS



GOAL

1. URBAN FRAMEWORK

Illustrates how users experience the arrangement of land uses throughout the city and how those activities relate to each other

APPEARS IN **Placetype maps**

PATHS

Networks or

channels of

frequent or

potential routes

DISTRICTS

Areas with

a cohesive

and natural

that define

communities

preservation

individual

and

areas.

features

LANDMARKS

Prominent

features that

orient users

to specific

focal points.

enhancing

navigation

communities.

within

or easily

character, style, recognizable

NODES

Key

of activity

within a

NATURAL FEATURES



Key ecological landforms crucial concentrations for forming, or central hubs protecting, and maintaining community. Act connected open as focal points spaces. They also provide essential for communal buffers between engagement developed areas and gathering.

and natural

habitats.

2. URBAN FORM

Describes the physical characteristics of a place within the city

APPEARS IN **PLACETYPE DESCRIPTIONS**

BUILDING FORM +

CHARACTER

MOBILITY + ACCESS



Identifies travel

prioritized for all

mode. Ensure

safety and

STREETSCAPE +

PARKING

but also designed

to minimize

visual impacts.

Describes the Suggests building appropriate orientation, parking type, density, connectivity are location, and placement, and relationship number of levels. mobility options. between the Development should street and pedestrian zones. harmoniously Parking should respect the scale be accessible. of its context.

GREEN + OPEN SPACE



Recommends shared space design, landscape treatments, and park accessibility. Open spaces should be easily accessible and located to ensure a 10-minute walk for all residents.

THEME CONNECTIONS

Community + Urban Design is a unifying theme that links all other themes together.









of movement through the natural assets to help further city. Facilitates strengthen each community's efficient and vitality, health, and identity. accessible

6. Unify the design of buildings, open space, and streetscapes

travel through Complete Street typologies.



Page Intentionally Left Blank



CONTENTS

What Are Placetypes?
Land Use/Placetype Matrix
Placetype Descriptions
Citywide Future Placetype Map



CHAPTER 3 PLACETYPES

OVERVIEW



The placetypes in this plan represent the form of future development as envisioned by the Dallas community. These placetypes will in turn provide the macro-level guidance that will help to inform the City's future Development Code Update and possible Citywide Urban Design Guidelines.





This section provides a general summary of what placetypes are and how to use them in this plan.





Placetypes describe the long-

term vision and desired building

and preservation characteristics

for different places within the city

including neighborhoods, mixed-

use areas, employment and industry

They provide a high-level guide for

the desired mix of land uses, design

and the recommended intensity

and scale of the different uses.

The placetype descriptions are

translated into a graphical placetype

map that provides the long-range

visual view of the different places in

centers, and open spaces.

Dallas.

WHAT ARE PLACETYPES?



HOW WERE PLACETYPES DEVELOPED?

The unique characteristics included

in each of the placetypes are rooted

in over two years of community

input and thousands of comments

from people across the city of

Dallas.



code updates may be required. For

example, the plan recommends

more housing and mixed use

development along higher capacity commercial corridors, which may

require updates to the commercial and mixed use zoning districts, especially to achieve the type of design that is envisioned for those

areas.


The Development Code is a regulatory (legal) tool used to implement guidance provided by the more generalized placetype descriptions and the actions items found within the implementation chapter. ForwardDallas 2.0 includes several actions steps where updates to the Development Code are recommended. In each placetype, a variety of zoning districts may be found and in order to achieve the vision laid out in the placetypes, certain development



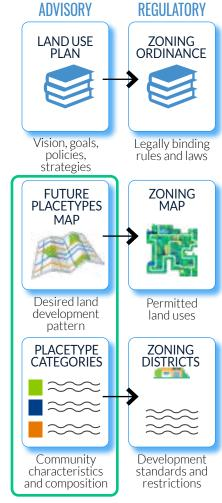
Due to the macro scale of the plan, not all uses or design considerations described within the placetypes may be suitable for every individual property. The placetypes are one of several factors that elected and appointed officials take into consideration when making decisions about new development, in addition to the context of the surrounding area, other property-specific considerations, and other citywide adopted policies.

SUPPORTING POLICY DOCUMENTS

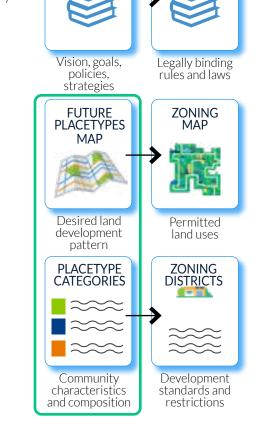
Several recommendations in this plan will also require updates to the City's Development Code and potentially the creation of citywide Urban Design Guidelines to fully implement the vision.



ROLE OF PLACETYPES IN THIS PLAN



PLACETYPES | CHAPTER 3



CHAPTER 3 | PLACETYPES

Revised Draft #5 (CPC Final) July 2024 Revised Draft #5 (CPC Final) July 2024

PLACETYPE / LAND USE **MATRIX**

Placetypes are land use categories that represent a vision for the desired mix of uses, development character, urban design features, and density for areas within the city.

- Primary Use: A more prevalent and prominent land use that plays a pivotal role in characterizing a placetype
- Secondary Use: A less prevalent use that may serve to support or complement the

WIATNIA		primary	land use in a pl	acetype				100	THE REAL PROPERTY.		1	HE HE HE HE				
Jan Layre										27 E P B W				A	0000 may	la constitución de la constituci
LAND USES		Agricultural	Public Open Space	Private Open Space	Single Family Detached	Single Family Attached	Multiplex	Apartments	Mixed-Use	Lodging	Commercial	Office	Civic / Public Institutional	Utility	Light Industry/ Distribution	Heavy Industrial
EXAMPLES TOD¹ PLACETYPES		 Animal production Commercial stable Crop production Agritourism 	Golf courses Cemetery	 City Park Nature Preserves Golf Courses Cemetery 	Family	TownhomesDuplexesTriplexes	Multifamily with 8 or less attached dwelling units	 Multifamily with 9 or more attached dwelling units 	Combination of residential, retail, oldging, and/or office	Motels	Retail Personal services Restaurants	Financial institutions Medical clinic Other office	institutions Hospitals	Tower Power station	0110111100111	 Warehouses Batch plant Salvage Outdoor storage Construction materials
	REGIONAL OPEN SPACE	0	•	0									•	0		
NEIGHBORHOOD Centers	SMALL TOWN RESIDENTIAL	•	•	0	•	•	O		0	0	0	0	0	0		
	COMMUNITY RESIDENTIAL	0	0	0	•	•	O	0	0		0	0	0	0		
	CITY RESIDENTIAL	0	0	0	0	0		•	•	0	0	0	0	0		
MIXED - USE Centers	NEIGHBORHOOD MIXED-USE	0	0	0	0	0	•	0	•	0	•	0	0	0		
	COMMUNITY MIXED USE	•	0	•	0	•	•	0	•	0	•	0	0	0	0	
	REGIONAL MIXED-USE	•	0	•		•	0	0	•	0	•	0	0	•	0	
CITY	CITY CENTER	0	0	•			0	0	•	0	•	0	•	0	0	
SPECIAL - PURPOSE Genters	INSTITUTIONAL CAMPUS	0	0	0		0	0	0	•	0	0	•	•	0		
	FLEX COMMERCIAL	0	0	0		0	0	0	•	0	•	0		0	0	
	LOGISTICS/ INDUSTRIAL PARK		0	0						0		•		0	•	
	INDUSTRIAL HUB		0	0							0	0		0		0
	AIRPORT ²	0	0	0				0	0	0	0	0	•	0	0	
	PUBLIC UTILITY ²		0	0							O	0	0	<u> </u>		

Revised Draft #5 (CPC Final) July 2024

LEGEND: ●-PRIMARY USE ○-SECONDARY USE

斯里基斯

無無無無 HRRH

In the Flex Commercial placetype, only small warehouses no greater than 20,000 - 25,000 square feet are recommended. Warehouses larger than 25,000 square feet should be directed toward the logistics/industrial park and

Transit-oriented development (tod) typology; refer to Chapter 2 for more details

Airport and Public Utility placetype description spreads not included in plan document industrial hub placetypes.



PLACETYPES | CHAPTER 3



REGIONAL OPEN SPACE (RO)

CHARACTER DESCRIPTION

Lakes, rivers, streams, forests and parks form a vital system of regional open spaces throughout Dallas. Nature preserves such as Cedar Ridge Preserve and green corridors such as the Trinity Greenbelt are examples of this placetype. Regional open spaces are typically open to everyone and can be programmed with a mix of recreational and leisure activities. In addition to leisure and recreation, regional open spaces preserve important environmental and ecological functions.

These natural environs give city residents a way to escape from their urban surroundings and opportunities to enjoy Dallas' natural resources. Preserving Regional Open Space areas is vital to the long-term environmental health and quality of life of residents and visitors of Dallas. Parks and open spaces of different sizes and utilities should be integrated throughout Dallas to serve neighborhoods and developments; however, the Regional Open Space place-type is reserved for large, dedicated areas that function as distinct places in their own right. Smallerscale communities, neighborhood parks, and greenways complement and add to these Regional Open Spaces.









LOCAL EXAMPLES

- 1. TRINITY RIVER
- 2. LAKE CLIFF PARK 3. WHITE ROCK LAKE
- 4. BACHMAN LAKE
- 5. GREAT TRINITY FOREST
- 6. MOUNTAIN CREEK LAKE

THEME CONNECTIONS







(A.) PLACETYPE APPLICATION

RO A-1

The City and partner organizations should continue to invest in the preserving and enhancing of established Regional Open Space areas.

RO A-2

Many of these areas identified on the Future Placetype Map are environmentally sensitive areas, such as riparian zones adjacent to waterways, floodplains, and flood-prone areas.

RO A-3

Where appropriate, Regional Open Space amenities can be integrated into new development using conservation design strategies that will preserve green space while enhancing access to natural areas; however, structures are typically limited in number and are intended to support on-site recreational activities and/or civic uses.

RO A-4

New development and infrastructure should include enhanced connectivity for pedestrians and bikes to access open spaces and parks.

FUTURE LAND USE MIX



Agricultural

Public Open Space Private Open Space

Single Family Detached

Single Family Attached

Multiplex

Apartments Mixed-Use

Office Civic/Public Institutional Utility

Lodging

Commercial

Light Industrial

Heavy Industrial

Revised Draft #5 (CPC Final) July 2024 Revised Draft #5 (CPC Final) July 2024

WORKING DRAF



As of 2023, Dallas has 381 Parks totaling 18,842 acres and over 14.7 million trees contributing to a tree canopy cover of 32%. The parks, trails, and open space within the Regional Open Space placetype play an important role in connecting people to nature, limiting urban encroachment into natural systems, and enhancing overall environmental quality.





ADJACENCIES



URBAN DESIGN ELEMENTS + STRATEGIES



URBAN DESIGN ELEMENTS + STRATEGIES (CONT.)

THEME CONNECTIONS 🕗 🚱 🚳 🕒 💷









RO B-1

The predominance of large areas of green space in the Regional Open Space placetype minimizes the need for established transition areas between adjacent development.



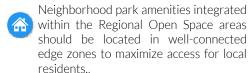


ROB-3



Regional recreation facilities and parking areas should include landscape buffers, appropriate lighting, and sound mitigations when abutting residential areas.

RO B-4



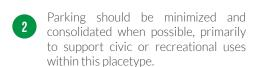
MOBILITY + ACCESS



GREEN + OPEN SPACE

- Utilize conservation design strategies, to be detailed in a future citywide urban design and conservation policy, that integrates connected local green space amenities into new development and increase access to Regional Open Space
- Integrate new or improved adjacent local-serving public green space such as neighborhood parks, greenways, parklets, and community gardens into the existing Regional Open Space fabric and enhance resident access to such amenities.
- When possible, prioritize creek and river access as an amenity.

STREETSCAPE + PARKING



Permeable and environmentally sensitive materials should be utilized when feasible.

BUILDING FORM + CHARACTER

- Structures are limited in number, vary in size depending on the purpose of the building and the setting, and are typically low-rise.
- Promote environmentally low-impact design (LID) for any supporting structures built within this placetype, including the use of green infrastructure and conservation design to reduce stormwater flows and improve water quality, while reducing the urban heat island effect and increasing tree canopy.
- Structures should be designed in a way that complements, supplements, and helps define the natural features and open space within the Regional Open Space placetype.





Agricultural Public Open Private Open

PLACETYPES | CHAPTER 3

Civic

Utility

CHAPTER 3 | PLACETYPES

Revised Draft #5 (CPC Final) July 2024 Revised Draft #5 (CPC Final) July 2024



SMALL TOWN RESIDENTIAL (ST)

CHARACTER DESCRIPTION

This placetype is found in portions of southeast and southwest Dallas and represents some of the last areas to be annexed into the City of Dallas in the 1960s and 1970s. Small Town Residential areas include communities such as Kleberg and Rylie that had their own defined identity prior to annexation including a mix of small single-family neighborhoods, rural estate lots, and active agricultural uses. Horse stables, tree farms, and small-scale farming complement the housing found in Small Town Residential areas.

The Neighborhood Mixed-Use and Community Mixed-Use placetypes serve as companions to Small-Town Residential communities, providing needed access to a variety of housing, services, shopping, and other activities essential to a high-quality of life.

However, with limited density to support local shops, Small Town Residential areas have fewer commercial and retail opportunities and both the Neighborhood Mixed-Use placetypes should be clustered and implemented strategically with existing or planned infrastructure to serve the immediate residential areas. Industrial land uses are not compatible in this placetype. Commercial and mixed-use development should be focused around "Town Center" style development, smaller town "main Streets," or Town Squares". As the population of the city increases and communities in this placetype densify, the Community Residential placetype could serve as a future option.









LOCAL EXAMPLES 1. WEST KLEBERG

- 2. EAST KLEBERG
- 3. RYLIE
 4. JOPPA

THEME CONNECTIONS







A. PLACETYPE APPLICATION

ST A-1

Roadways have limited improvements given their more rural nature, but where possible, multi-use paths are used to provide biking, riding, and pedestrian connectivity throughout the placetype.

ST A-2

When large open spaces or properties with limited development are defined as Small Town Residential, zoning and infrastructure should be planned in a manner that prevents heavy commercial or industrial land uses.

ST A-3

Changes within this placetype should be sensitive to the existing context and include inclusive community engagement efforts.

ST A-4

Supporting and accessory land uses near existing residential or agricultural land uses, such as farms and ranches, can be located along major corridors or adjacent to the Neighborhood Mixed-Use placetype.

FUTURE LAND USE MIX

PRIMARY USE
SECONDARY USE

Agricultural

Public Open Space

Private Open Space

Single Family Detached

Single Family Attached

Multiplex

Apa

Apartments

0

Mixed-Use

Lodging

Commercial

Commercia

Office

Civic/Public Institutional

O Utility

Light Industrial

Heavy Industrial

Revised Draft #5 (CPC Final) July 2024 Revised Draft #5 (CPC Final) July 2024

WORKING DRAFT







ADJACENCIES





THEME CONNECTIONS 🕗 🚱 🚳 🕙 💷









ST B-1



the compact, small-town neighborhood development pattern.

ST B-2

and consideration should be given a clustered-design approach to preserve quality open space, natural areas, and

ST B-3

scenic views.

The Industrial Hub Placetype and incompatible industrial and heavy commercial uses should not be adjacent to this placetype.

ST B-4

Natural areas should be integrated into development to provide a natural buffer between residential areas and more intense development.

ST B-5

New residential development in Service areas for agricultural uses should this placetype should align with the be situated and screened to minimize established large-lot ranchette style or impact on residential development.

Any industrial uses adjacent to this 2 placetype should be environmentally low-impact, well buffered with natural New development should be well-integrated with the natural landscape low-impact, well buffered with natural vegetation from residential uses, and contained within the property to avoid negative spill over impacts on residential uses or environmentally sensitive areas.

ST B-7

Single family attached, compact multifamily, and multiplexes should be context sensitive and located generally along larger roads, Complete Streets, and in close proximity to the Neighborhood Mixed-Use placetype.

MOBILITY + ACCESS

Create a well-connected multiuse street network with an emphasis on connecting residential areas to nearby commercial centers and community assets.

Adopt Vision Zero principles in rural residential neighborhoods by designing multi-use paths and strategically positioning transit infrastructure.

GREEN + OPEN SPACE

Integrate "agrihood" features into neighborhood design including working farms, community gardens, apiaries, orchards, and ranching.

STREETSCAPE + PARKING

Blend parking areas into its surroundings, using landscaping and materials that minimize its visual and environmental impact.

Consider shared parking arrangements to reduce overall parking demand especially if the rural development includes various facilities with differing peak usage times (e.g., a community center, library, and sports fields),

BUILDING FORM + CHARACTER

Preserve the small town character in this placetype through the development of deep setbacks on large lots and shorter setbacks on smaller lots within more compact residential areas.

Commercial development should be focused at intersections and be organized in a compact manner with a "main street" feel.

























Primary Secondary LAND USE TYPICAL SECTION

Agricultural Public Open Private Open SF Detached SF Attached

Multiplex

Mixed-Use

Lodging

CHAPTER 3 | PLACETYPES

Commercial

Office

Civic

Utility

PLACETYPES | CHAPTER 3

Revised Draft #5 (CPC Final) July 2024 Revised Draft #5 (CPC Final) July 2024



COMMUNITY RESIDENTIAL (CR)

CHARACTER DESCRIPTION

The Community Residential placetype represents a major mainstay of Dallas. Neighborhoods in this placetype are celebrated for their resilience and value they add to the city.

Community Residential placetype encompasses the largest percentage of land within Dallas and is primarily made up of single-family homes. Parks, schools, and places of worship are interspersed throughout, providing focal points for community activity. Sensitively integrated housing types, such as duplexes and smallerscaled multiplexes, can be found in many of these areas. Local commercial and office uses, as well as neighborhood-scaled apartments, may also be found, generally along main streets and at intersections, offering convenient access to goods and services, promoting a greater mix of uses, and supporting active, walkable environments. Non-residential and apartment uses are generally located within a 1/2 mile of DART transit stations and within a 1/4 mile of established

3-14

neighborhood-serving commercial nodes and multimodal facilities such as bus, bike, and trail infrastructure. Connections to high-capacity bus nodes, bike infrastructure and trails also provide residents access to destinations within and beyond their immediate neighborhoods. Both the Neighborhood and Community Mixed-Use placetypes complement this placetype, forming a complete community with activities essential to a high-quality of life.

This placetype generally appears in two different forms. The first was primarily developed before 1950 and consists of a gridded layout of interconnected streets and a blend of housing types. The other form was mostly developed after 1950 and has a suburban street pattern, limited interconnectivity, and less-integrated housing types. Adding new housing types to both contexts is appropriate, provided they are sensitive to existing scale, design, and stability of the neighborhood.

Revised Draft #5 (CPC Final) July 2024









LOCAL EXAMPLES

- 4. GLEN OAKS
- 5. KIDD SPRINGS
- 7. HILLCREST FOREST





















Commercial Office Civic/Public Institutional

Utility







1. LAKEWOOD


- 2. WINNETKA HEIGHTS
- 3. BUCKNER TERRACE

- 6. ARCADIA PARK

THEME CONNECTIONS











Revised Draft #5 (CPC Final) July 2024

PLACETYPES | CHAPTER 3

Strategic planning is needed in this placetype to help determine the appropriate mix of land uses and infrastructure improvements to promote multi-modal

A.) PLACETYPE APPLICATION

connectivity within the neighborhood and to surrounding neighborhoods, public spaces, commercial, and mixeduse areas.

CR A-1

CR A-2

Key intersections, local commercial areas, and areas within 1/2 mile of transit stations may represent the most appropriate opportunities for redevelopment with supporting land uses.

CR A-3

Explore creating incentives available to owners of older, market-rate multiple unit rental properties, such as garden apartments, to maintain and improve their properties while preserving affordability of their existing units and avoiding displacement of residents.

CR A-4

Changes to areas within Community Residential neighborhoods should look to add housing in a way that is gentle, equitable, incremental, and sensitive to the existing context, while doing so in a manner that strengthens these neighborhoods and incorporates inclusive community engagement efforts.

FUTURE LAND USE MIX

PRIMARY USE O SECONDARY USE

Lodging

Light Industrial

Heavy Industrial



LOCATIONAL STRATEGY

When development of different housing types is proposed, location should be an important consideration. Among other things, properties near transit stations and along corridors, transition areas between non-residential and existing residential areas, former civic/institutional properties, and possibly corner lots should be considered for adding these alternative housing types.

Existing housing stock should be retained whenever possible to minimize the displacement of existing residents, particularly in areas identified as high risk for displacement.





GRIDDED

URBAN DESIGN ELEMENTS + STRATEGIES (CONT.)



CR B-1

CR B-3

CR B-4

ADJACENCIES

and multi-plex should be designed to

complement the scale and character of

Industrial uses should not be within nor

Placetypes adjacent to this placetype

should match the low-rise scale of this

placetype at or along the adjacency

before rising to mid or high rise.

the surrounding neighborhood.

adjacent to this placetype.



URBAN DESIGN ELEMENTS + STRATEGIES





Commercial areas, including retail nixed-use development, should be 💶 be designed to promote walkability located at key intersections and along including enhanced sidewalks, street major roadways trees and landscaping, minimal curb cuts, and pedestrian-scaled lighting. **CR** B-2

Establish a comprehensive pedestrian Housing such as duplexes, townhomes, network emphasizing multimodal connections to transit routes, commercial areas, schools, and parks.

> Local streets ideally have 6-foot sidewalks with planting strips in locations with less intense development and have 8-foot sidewalks with planting 9 strips in locations with more intense development.

Arterials ideally have 8-foot sidewalks with either planting strips or amenity

Bike lanes or separated bike lanes are provided on arterial streets. Bike boulevards are included on local streets. The bike network is complete. well-marked, safe, and easy to use.

GREEN + OPEN SPACE

Supporting commercial areas should Plant parkways and private yards with shade trees to expand the urban forest and improve neighborhood character.

> Front and rear yards serve as private open spaces. Application can vary, but it should be generally consistent throughout this placetype.

> Increased side and rear yards can serve as transitions between different housing types and commercial developments.

> Have street connections to parks, schools, and other destinations, and include well-designed pedestrian connections to trails or greenways.

STREETSCAPE + PARKING

- Consider shared parking spaces, including the prioritization of street parking, that can serve both residential and business needs.
- Incorporate green spaces and landscaping within and around parking areas to enhance the aesthetic appeal of the neighborhood
- When feasible, place surface parking at the rear or interior of the lot to enhance the pedestrian experience.

BUILDING FORM + CHARACTER

- 13 Promote alleyway or side-loaded garages to provide a welcoming walking environment.
- Anchor neighborhoods with localserving commercial nodes.
- New development should be context-15 sensitive, and building scale, height and massing should complement existing buildings.
- Attention should be given to building height, orientation, architectural style, and setback to ensure new structures fit into existing neighborhood context.
- All structures should be low rise structures within this placetype. The tallest low rise structures should be oriented to major streets, adjacent to mixed-use placetypes or adjacent to other taller low rise structures.

THEME CONNECTIONS 🕗 🚱 😩 💷

- The preferred block length is ideally 400 feet and block lengths ideally do not exceed 800 feet.
- Front yards are semi-private and may include front stoops and porches that contribute to a neighborhood's character
- 20 Gentle density in the form of multiplexes should be prioritized along arterials and Complete Streets.
- Front, side, and rear setbacks vary in size across neighborhoods but are generally consistent within an individual neighborhood.





3-16

Primary Secondary













PLACETYPES | CHAPTER 3







Commercial











Lt. Industrial Hvy. Industrial

LAND USE TYPICAL SECTION

Agricultural

Public Open Private Open SF Detached SF Attached

Apartment

Mixed-Use

Lodging

Office

Civic

Utility

Multiplex

CHAPTER 3 | PLACETYPES

Revised Draft #5 (CPC Final) July 2024 Revised Draft #5 (CPC Final) July 2024



RESIDENTIAL (CU)

CHARACTER DESCRIPTION

The City Residential placetype provides the greatest variety of housing types among all of the residential placetypes. City Residential neighborhoods primarily consist of high and midrise multifamily development, complemented by townhomes and duplex housing. For City Residential areas surrounding Downtown Dallas, development is concentrated in compact blocks with quality access to transit and a high degree of connectivity to surrounding neighborhoods. Mixed-use buildings in urban areas, generally developed vertically (multiple uses in a single building), also offer retail and commercial amenities along fixed transit/ transportation nodes, hubs, and corridors.

Within more suburban areas of Dallas, these areas consist of multifamily complexes, often of fewer stories but highly dense, that are generally separated from other housing types and commercial areas by large parking areas or open spaces along the perimeter. They often offer a significant supply of more extensive, naturally occurring affordable housing for residents of varying income levels and family sizes. Development can be mixed and of similar densities to areas surrounding downtown; however in the more suburban context, multiple development uses are usually within separate structures on a single property, access is more auto-dependent, and is served mainly by bus transit. Within these areas, the City Residential placetype complements regional employment centers.











LOCAL EXAMPLES

1. VICKERY MEADOWS

2. THE VILLAGE

3. OAK LAWN

4. LOWEST GREENVILLE

THEME CONNECTIONS

















PLACETYPES | CHAPTER 3

(A.) PLACETYPE APPLICATION

CU A-

In addition to existing City Residential areas, new areas considered for this placetype should be located near existing or proposed DART stations, TOD sites, or along key transportation and commercial corridors to provide additional residential density and to support a mix of commercial activities.

CU A-2

Within established City Residential areas, properties without structures on them or without active land uses, including surface parking lots, provide opportunities for multi-family and mixed-use development.

CU A-3

A comfortable pedestrian environment should be prioritized to improve walkability between uses to parks and other amenities.

CU A-4

Redevelopment in the suburban areas with this placetype should consider consolidating density in some areas of a larger site to provide opportunities for additional open space, a greater mix of uses to provide commercial uses closer to residents, and better connected internal and external circulation, both vehicular and pedestrian.

CU A-5

Affordability should be prioritized if redevelopment occurs, and additional housing options should be considered to avoid displacement of existing residents.

Continued...

FUTURE LAND USE MIX

PRIMARY USE SECONDARY USE

Agricultural
Public Open Space

Private Open Space

Single Family Detached

Single Family Attached
Multiplex

Apartments
Mixed-Use

Lodging

Commercial

Office

Civic/Public Institutional

O Utility

Light Industrial

Heavy Industrial

Revised Draft #5 (CPC Final) July 2024 Revised Draft #5 (CPC Final) July 2024

CITY RESIDENTIAL (CU) 田田田

PLACETYPE APPLICATION (CONT.)

Employing anti-displacement tools when aging multifamily housing stock gets redeveloped should be considered to be used to reduce displacement.





SUBURBAN



Agricultural

URBAN DESIGN ELEMENTS + STRATEGIES



URBAN DESIGN ELEMENTS + STRATEGIES (CONT.)

THEME CONNECTIONS 🕗 🚱 😩 💷









CU B-1

New buildings adjacent to existing residential areas should step down building heights and create variations in wall planes to soften the transition between different development types

ADJACENCIES

CU B-2

Enhanced parks and open spaces should be incorporated into redevelopment proposals to provide transitions between new and existing developments.

CU B-3

Multifamily and redevelopment should be accomplished in a manner that transitions appropriately to adjoining neighborhoods.

CU B-4

The Industrial Hub Placetype should not be adjacent to this placetype

Primary Secondary

LAND USE TYPICAL SECTION

MOBILITY + ACCESS

- multimodal network with an emphasis on connections to transit routes, commercial areas, schools, and parks. through the integration of complete street guidelines
- Alleys are also used to improve access and limit the number of driveways and individual access points along local streets.
- Cross access is provided between adjacent multi-family residential sites 🔒 and between multi-family residential and commercial sites.
- mixed-use Local and arterial streets ideally have 8-foot sidewalks with a planting strip.

Public Open

Private Open

GREEN + OPEN SPACE

- Establish a comprehensive pedestrian and Utilize climate-appropriate plants to landscape parkways and private yards.
 - Integrate shade trees to expand the urban forest and improve neighborhood character.
 - Where new residential development or redevelopment fronts creeks and rivers. strengthen connection between water edge to utilize as an amenity.
 - Reduce irrigation and increase green infrastructure for drainage and flooding by climate-aware design of buildings, roofs, and open space.

STREETSCAPE + PARKING

- Strategically position parking facilities behind buildings or in side yards, minimizing the visual impact of surface parking and optimizing shared parking opportunities
- Limiting the number of driveways provides a safe and inviting public realm along streets that encourages walking and cycling.
- Where residential buildings are located near the sidewalk, either a small front yard provides horizontal separation, or the ground floor of the building is raised above the sidewalk to provide vertical separation between the public sidewalk and the interior of residences.

BUILDING FORM + CHARACTER

- Compact, pedestrian-friendly blocks should be framed by residential streets with low vehicle speeds, prioritizing pedestrian and bicycle safety.
- Provide individual, street-facing entrances to ground-floor residential units and storefronts where possible to increase activity on the street and in common outdoor areas.
- New buildings should taper down in height and scale toward existing singleunit detached homes to establish a compatible relationship between buildings.
- Buildings are typically located away from the street, with lawns between the building and sidewalk. However, buildings in more urban contexts or with ground floor retail may be located closer to the street to activate sidewalks and enhance the public realm.
- When located along arterial or Complete Streets, buildings are set back farther from the street to reduce noise or other traffic impacts and to provide privacy.
- The preferred block length is ideally 400 feet and block lengths ideally do not exceed 650 feet.



Commercial

Utility

SF Attached

SF Detached

Multiplex **Apartment** PLACETYPES | CHAPTER 3

CHAPTER 3 | PLACETYPES

Lodging

3-20 Revised Draft #5 (CPC Final) July 2024 Revised Draft #5 (CPC Final) July 2024

Mixed-Use



NEIGHBORHOOD MIXED-USE (NM)

CHARACTER DESCRIPTION

Areas comprising the Neighborhood Mixed-Use placetype are anchors of commercial and social activity for the surrounding neighborhoods. This placetype incorporates local-serving retail, services and dining options and a mix of lowand medium-density residential. These areas are typically located at key intersections in nodes or along corridors where small commercial shopping centers and corner stores provide access to daily needs for residents. It can include vertical mixeduse development as well as horizontally mixeduse centers that are compatibly scaled with surrounding neighborhoods.

Planning should incorporate infrastructure prioritizing improvements pedestrian connectivity with adjoining neighborhoods, activity centers, or institutional and employment centers. Over time, incompatible uses in neighborhood centers such as light industrial and outdoor storage, should be redeveloped with uses that complement the neighborhood's commercial character.









LOCAL EXAMPLES 1. SOUTH BUCKNER BLVD 2. HAMPTON ROAD 3. DOWNTOWN ELMWOOD

4. HENDERSON AVENUE

THEME CONNECTIONS













PLACETYPES | CHAPTER 3

(A.) PLACETYPE APPLICATION

NM A-1

Neighborhood Mixed-Use areas should complement the scale and character of their surrounding residential

NM A-2

Where appropriate, multi-family development should be incorporated alongside or above commercial development to strengthen local support for retail and foster long-term viability.

NM A-3

As redevelopment occurs, especially within established communities, look for opportunities to incorporate community gathering spaces and amenities such as such as green spaces, parklets, etc.

NM A-4

Aging neighborhood shopping areas may also be prime areas to incorporate additional housing units and types at a scale in context with the surrounding area.

Neighborhood-scale planning may be needed to re-envision, redevelop, and revitalize vacant properties or areas with inactive land uses.

FUTURE LAND USE MIX

PRIMARY LISE ○ SECONDARY USE

Civic/Public Institutional

Lodging

Office

Commercial

Agricultural

Public Open Space

Private Open Space Single Family Detached

Single Family Attached

Multiplex

Apartments

Mixed-Use

Utility

Light Industrial

Heavy Industrial

NEIGHBORHOOD MIXED-USE (NM)

LOCATIONAL STRATEGY

When development of different housing types is proposed, location should be an important consideration. Among other things, properties near transit stations and along corridors, transition areas between non-residential and existing residential areas, former civic/institutional properties, and possibly corner lots should be considered for adding these alternative housing types.



ADJACENCIES



URBAN DESIGN ELEMENTS + STRATEGIES



URBAN DESIGN ELEMENTS + STRATEGIES (CONT.)









NM B-1

Quality design is paramount to ensuring a beneficial relationship between



NM B-2

Neighborhood commercial development should be designed to knit into the fabric of the neighborhood with connections to local sidewalks and trails, "360-degree" 3 architecture that is attractive from all sides, and buildings and parking located in a manner that minimizes impacts to adiacent homes.

NM B-3

Commercial and mixed-use areas should have increased distances from abutting property lines to allow for enhanced landscaping buffers when adjacent to existing residential areas.

MOBILITY + ACCESS

Design roadways to emphasize multimodal access, including the integration of wide sidewalks on routes serving neighborhood nodes.

Locate retail development along bus routes and established mobility hubs to 5 maximize transit connectivity...

Emphasis should be placed on strengthening mobility connections placetypes and adjacent housing, parks, and service providers.

GREEN + OPEN SPACE

Integrate green spaces such as plazas and parklets into commercial districts to serve as an amenity to residents and

Space between the sidewalk and the building front should accommodate seating or active open space areas to activate the streetscape.

Incorporate landscaped buffers between Neighborhood Mixed-Use 6 to minimize impacts on nearby established residential areas and reduce opportunities for interactions between pedestrians and vehicles.

STREETSCAPE + PARKING

- Promote the use of shared parking facilities between commercial uses.
- Incorporate onsite landscaping to screen parking and service areas from public rights-of-way.
- Strategically position parking facilities behind buildings, wrapped by buildings, in side yards, or below grade, minimizing the visual impact of surface parking and optimizing shared parking opportunities.
- Large surface parking lots should be placed within the interior of blocks, shielded by commercial uses and landscaping and arranged to maximize sharing between multiple uses.
- On-street parking in commercial areas is encouraged.
- Integrate placemaking strategies, such as accessible public art, to reflect the community's identity, history, and culture at key gateways and open spaces.

BUILDING FORM + CHARACTER

- Anchor neighborhood commercial districts with mixed-use and commercial development at key intersections.
- Where commercial buildings are adjacent to residential uses, they should relate to one another in scale. proportion and massing.
- All structures should be low-rise structures within this placetype. The tallest low-rise structures should be oriented to major streets, adjacent to mixed-use placetypes or adjacent to other taller, low-rise structures
- Buildings are typically located near the back of the sidewalk on local and main streets, and on arterial streets greater separation between the building and street travel lanes is provided with landscape buffers between the streets and the sidewalks to promote pedestrian safety.

- A majority of the street frontage is occupied by buildings and urban open spaces, particularly on primary frontages.
- Space between the sidewalk and the face of buildings contains outdoor seating or usable open space that contributes to a lively streetscape and active public realm.
- Short block lengths allow for more connections and create more (and shorter) route options to and through the placetype, thereby encouraging walking and cycling, while helping disperse vehicular traffic.
- The preferred block length is 500 feet and block lengths ideally do not exceed 650 feet.





Primary Secondary





PLACETYPES | CHAPTER 3



















Lt. Industrial Hvy. Industrial

LAND USE TYPICAL SECTION

Multiplex

Apartment

Mixed-Use

Lodging

Commercial

CHAPTER 3 | PLACETYPES

COMMUNITY MIXED-USE (CM)

CHARACTER DESCRIPTION

Community Mixed-Use areas are located at major intersections and along key corridors, serving multiple surrounding neighborhoods and attracting retailers and services that require a larger market area. A mix of commercial, office, residential, retail, and services are concentrated adjacent to larger nodes of activity. Commercial centers, commercial corridors, and office parks are representative of this placetype. Residential uses are accommodated within mid-rise buildings, and some mixed-use structures are connected by internal and external pedestrian pathways.

These areas are often located along DART bus and rail routes to maximize transit connections to retail and job centers and provide multiple mobility options for residents and employees.

Vehicular access is generally easily accessible given that buildings are often located on separate parcels with their own parking areas.

For Community Mixed-Use areas closer to Downtown Dallas, development is concentrated in compact blocks with quality access to transit and a high degree of connectivity to surrounding neighborhoods. Buildings in these urban areas, are generally developed vertically (multiple uses in a single building), also offer more housing options and are along fixed transit and transportation nodes, hubs, and corridors. Within more suburban areas of Dallas, these areas are comprised of larger complexes, often with fewer stories while offering a large amount of retail, restaurant, and personal services that are generally separated by large parking areas or open spaces along the perimeter.









LOCAL EXAMPLES 1. KOREATOWN

- 2. DESIGN DISTRICT
- 3. WYNNEWOOD VILLAGE
- 4. CASALINDA 5. DEEP ELLUM

THEME CONNECTIONS

















PLACETYPES | CHAPTER 3

(A.) PLACETYPE APPLICATION

CM A-1

Established Community Mixed-Use areas should focus on incorporating additional community gathering spaces, pedestrian amenities, and enhanced landscaping as a catalyst for more destination activity around commercial uses.

Properties without structures on them or without active land uses, such as parking lots, provide opportunities for redevelopment for mixed-use and residential structures providing housing and housing choice in and around our neighborhoods.

CM A-3

New development should be located at the edges of large blocks to create a walkable environment, and parking and service areas should be screened from

CM A-4

Housing should be integrated into under-performing, mixed-use corridors and centers to help increase housing access.

CM A-5

Legacy industrial, outdoor storage areas and properties with incompatible land uses within close proximity to residential areas, particularly those near DART bus and rail routes, should be prioritized for redevelopment.

Areas intended for transition from another development pattern to the Community Mixed-Use placetype generally consist of roadway corridors or industrial areas that are no longer, or never were, compatible with proximate residential areas or the

broader surrounding development pattern.

FUTURE LAND USE MIX

O SECONDARY USE Lodging

Agricultural Public Open Space

Commercial

Private Open Space

Office

Single Family Detached

Civic/Public Institutional

Single Family Attached

0 Utility

Multiplex

Apartments

Light Industrial Heavy Industrial

Continued..

PRIMARY USE

Mixed-Use

COMMUNITY MIXED-USE (CM)

PLACETYPE APPLICATION (CONT.)

CM A-7

These areas may need more detailed planning to ensure coordinated incorporation of adequate infrastructure, appropriate redevelopment of adjacent land uses, and a well-connected public realm.

CM A-8

Certain light Industrial land use is intended as a supportive component, limited in scale (such as small office/warehouse showrooms and maker and artisanal spaces) and designed to fit cohesively within the overall composition of the



ADJACENCIES



URBAN DESIGN ELEMENTS + STRATEGIES



URBAN DESIGN ELEMENTS + STRATEGIES (CONT.)

THEME CONNECTIONS O 6 6 0







CM B-1

New development should transition along the edges to nearby residential neighborhoods with landscaping

buffering, complete streets, pedestrian pathways, and lower building heights.

CM B-2

Additional incombatable industrial uses should not be added to areas transitioning Community Mixed-Use has a dense street away from industrial.

MOBILITY + ACCESS

Design ground-floor building facades with a high degree of transparency and locate doorways along primary routes to foster a vibrant pedestrian environment.

Screen building service functions and mechanical equipment for commercial developments.

network to reflect the high emphasis on accessibility by all transportation modes.

GREEN + OPEN SPACE

Integrate green spaces such as plazas and parklets into commercial districts to serve as an amenity to residents and

Incorporate green infrastructure elements such as channels of absorptive landscaping, permeable pavement, and green roofs to mitigate urban flooding and heat-island effects.

STREETSCAPE + PARKING

- Promote the use of shared parking facilities between commercial uses.
- Incorporate onsite landscaping to screen parking and service areas from public rights-of-way.
- When possible, discourage site design that places parking lots along roadway frontage
- When possible, encourage below grade or wrapped parking.

BUILDING FORM + CHARACTER

- Incorporate landscaped buffers into new development to minimize impacts on nearby established residential areas.
- commercial districts with mixed-use and commercial development at key intersections.
- Taper building height and bulk in edge areas to transition to less intense development in neighboring areas.
- Front facades of buildings are typically located near the sidewalk on local and main streets, and on arterial streets greater separation between the building and street travel lanes is provided.
 - A majority of the street frontage is occupied by buildings and urban open spaces, particularly on primary frontages.

- Buildings are located near the side and rear property lines. When abutting neighborhoods, the buildings are further from the property line and there is room for a landscaped buffer.
- Space between the sidewalk and the face of buildings may contain outdoor seating or usable open space that contributes to a lively streetscape and active public realm.
- Short block lengths allow for more connections and create more (and shorter) route options to and through the placetype, thereby encouraging walking and cycling, while helping disperse vehicular traffic.
- The preferred block length is ideally 500 feet and block lengths ideally do not exceed 650 feet.





Primary Secondary





























LAND USE TYPICAL SECTION

Agricultural

SF Attached

Multiplex

Apartment

Mixed-Use

Lodging Commercial

Lt. Industrial Hvy. Industrial

PLACETYPES | CHAPTER 3

CHAPTER 3 | PLACETYPES

REGIONAL MIXED-USE (RM)

CHARACTER DESCRIPTION

The Regional Mixed-Useplacetype accommodates a wide range of large retail, commercial, office and institutional uses connected by Dallas' major roadways. This placetype provides major employment and shopping destinations outside of the City Center placetype. Additionally, high-rise office towers, multifamily dwelling units, and low- to mid-rise residential buildings for condominiums or apartments are located throughout this placetype.

While these areas are intended to serve the broader Dallas community, they should enhance and not detract from local quality of life.

Typically located at major intersections or along key transportation corridors, including roadways and DART routes, regional commercial areas rely heavily on automobiles and transit to bring in employees and visitors from throughout the region daily. Despite the efficient movement of automobile traffic, bicycle and pedestrian infrastructure improvements will help ensure quality multi-modal access.

Within more urbanized areas, regional commercial development includes a mix of uses organized in a compact, walkable environment. Within suburban areas of Dallas, regional commercial development is typically more segregated, with parking lots and roadways separating different uses.









LOCAL EXAMPLES 1. THE CEDARS

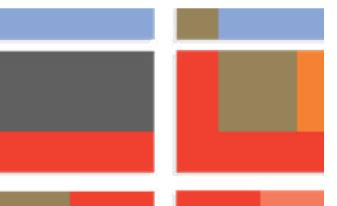
- 2. INTERNATIONAL DISTRICT (GALLERIA)
- 3. NORTH PARK MALL
- 4. REDBIRD MALL
- 5. ENERGY SQUARE

THEME CONNECTIONS











PLACETYPES | CHAPTER 3

(A.) PLACETYPE APPLICATION

RM A-1

Areas newly designated as Regional Mixed-Use primarily consist of undeveloped roadway corridors or underdeveloped commercial areas envisioned as regional commercial districts.

RM A-2

Key intersections should serve as the focus of regional commercial hubs, concentrating more intense uses along major roadways.

RM A-3

New development should tie into regional transit service where possible, and plan for multiple mobility options within the newly developed center.

Public transit has the potential to anchor these areas as transit-oriented development nodes in the more urbanized areas and provide greater options to "park once" and utilize other mobility options in the more suburban contexts.

RM A-5

Sensitive natural features within undeveloped areas should be preserved, or where possible, integrated into the development to serve as an amenity.

A framework of streets, sidewalks, and connecting pathways that support ground-floor retail and make movement within and around the site more efficient should be established.

RM A-7

The placement of lower intensity development, landscaped buffers, and greenspaces should be utilized to create gathering spaces and focal points.

Continued..

FUTURE LAND USE MIX

PRIMARY LISE SECONDARY USE

Agricultural

Public Open Space

Private Open Space

Single Family Detached

Single Family Attached Multiplex

Apartments

Mixed-Use

Lodging



Office



Civic/Public Institutional





Light Industrial/Distribution

Heavy Industrial



B. PLACETYPE APPLICATION (CONT.)

RM A-8

New development should include community-oriented services to support the density and activity on site and within the surrounding areas.

RM A-9

Multifamily development, including mixed-income housing options, should be integrated into regional commercial areas to reduce the need to commute long distances between where people live, work and shop.



ADJACENCIES



URBAN DESIGN ELEMENTS + STRATEGIES



URBAN DESIGN ELEMENTS + STRATEGIES (CONT.)

THEME CONNECTIONS 🕗 🚱 🚳 🕒 💷







CM B-1

Lower-intensity commercial and office uses should be located within edge zones to provide a gradual transition away from intense regional commercial and mixeduse areas.

MOBILITY + ACCESS

- Locate regional retail development along to maximize transit connectivity.
- Prioritize pedestrian, bicycle, and transit safety at intersections, while prioritizing pedestrian needs over traffic flow.
- Regional Mixed-Use has a dense street network to reflect the high emphasis on accessibility by all transportation modes.

GREEN + OPEN SPACE

- Integrate green spaces such as plazas bus routes and established mobility hubs 4 and parklets into commercial districts to serve as an amenity to residents and
 - Integrate green infrastructure such as bioswales, permeable pavement, and green roofs to reduce urban flooding and heat island effects.
 - Incorporate more "transit-aware" landscaping and materials at bus stops such as the increased utilization of permeable pavement pads and pedestrian-friendly materials.

STREETSCAPE + PARKING

- Promote the use of shared parking facilities between commercial uses.
- Incorporate on-site landscaping to screen parking and service areas from public rights-of-way.
- Structured parking should be wrapped and screened to minimize visual impact at the ground level.
- Surface parking should be located at the side or rear of buildings.
- Loading and service areas should be located toward the rear of the building and screened from public view.

BUILDING FORM + CHARACTER

- Design ground floor building facades with a high degree of transparency and locate doorways along primary routes to foster a vibrant pedestrian environment.
- Taper building height and bulk in edge areas to transition to less intense development near neighboring residential areas.
- Lower or step-back building heights along edges abutting neighborhoods.
- Use scale-appropriate intersections to serve as placemaking opportunities.

- Buildings are typically located near the sidewalk on local and main streets, and on arterial streets greater separation between the building and street travel lanes is provided.
- A majority of the street frontage is occupied by buildings and urban open spaces, particularly on primary frontages.
- Buildings are located near the side and rear property lines. When abutting neighborhoods, the buildings are further from the property line and there is room for a landscaped buffer.
- Space between the sidewalk and the face of buildings contains outdoor seating or usable open space that contributes to a lively streetscape and active public realm.
- The preferred block length is ideally 400 feet and block lengths ideally do not exceed 600 feet.



PLACETYPES | CHAPTER 3

















Lt. Industrial Hvy. Industrial

LAND USE TYPICAL SECTION

Primary Secondary

Agricultural

Private Open SF Detached

SF Attached

Apartment

Mixed-Use

Commercial

CHAPTER 3 | PLACETYPES



CITY CENTER (CC)

CHARACTER DESCRIPTION

The City Center is a complete and connected neighborhood made up of the centrally located Downtown district and its adjoining communities. It "offers an inclusive, robust, and unique combination of residential options, job opportunities, schools, open spaces, street activity, business, and retail connected by an accessible, balanced, multi-modal transportation network with a variety of options to move from one destination to the next". This placetype, only found in Downtown and Uptown, encompasses the historic downtown, central business district, the financial district, and civic center which is home to major employers and corporate headquarters.

This centrally located hub serves as the most concentrated regional, commercial, tourism, and activity center, supported by high-density housing and ringed by a vibrant collection of historic landmarks and cultural neighborhoods.

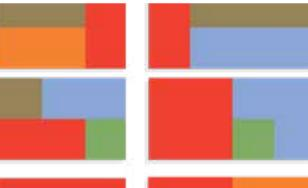
Ground floor windows of the numerous tall buildings in the City Center provide for visual interest and views into active storefronts. The streetscape incorporates trees for shade, wide sidewalks, easy-to-use signage, and wayfinding for locating the City Center's numerous destinations and points of interest. Civic and open spaces are featured throughout the City Center and provide an inviting atmosphere for pedestrians and a diversity of uses, generating activity throughout the day and evening.













(A.) PLACETYPE APPLICATION

Properties without structures on them or without active land uses, like parking lots, provide opportunities for redevelopment and should be maximized to expand the City Center's needs and functions.

CC A-2

While certain lower intensity development should be redeveloped for more intense mixed use multi-story development, careful attention must also be paid to historic preservation and incorporation of a diversity of uses to create and maintain a vibrant downtown.

CC A-3

Multifamily development, including mixed-income housing, should be integrated into City Center areas as redevelopment occurs, including the adaptive reuse of outmoded office development to housing, broadening support for retail and dining in the City Center and contributing non-workday activity.

FUTURE LAND USE MIX

PRIMARY LISE ○ SECONDARY USE

Agricultural

Public Open Space

Private Open Space

Single Family Detached

Single Family Attached

Multiplex

Apartments

Mixed-Use

Lodging

Commercial

Office

Civic/Public Institutional

Utility

Light Industrial/Distribution

Heavy Industrial

The 360 Plan: A Complete and Connected City Center



CITY CENTER (CC)





ADJACENCIES



URBAN DESIGN ELEMENTS + STRATEGIES



URBAN DESIGN ELEMENTS + STRATEGIES (CONT.)

THEME CONNECTIONS 🕗 🚱 😩 💷







CC B-1

While a mix of uses should continue to be encouraged, development intensity should taper in areas adjacent to lowerscale, non-City Center placetypes by reducing height and building bulk to better complement the scale of 2 surrounding placetypes.



In addition, greenways and regional 3 parks should be enhanced or developed to help buffer the City Center area from surrounding districts, while providing 4 valuable amenities to area employers and residents.

MOBILITY + ACCESS

- safety at intersections, while balancing pedestrian needs with traffic flow.
- Redesign and prioritize streets for multimodal
- New skybridges and tunnels should be discouraged as part of any new development or redevelopment to promote street-level pedestrian activity.
- City Center has a dense street network to reflect the high emphasis on accessibility by all modes.
- Incorporate and loop in the city's trail system for access to the city center and to serve as part of the city's multimodal transportation network.
- Auto-centric amenities like drive-through access are not appropriate in the city

GREEN + OPEN SPACE

- Prioritize pedestrian, bicycle, and transit 7 Integrate green spaces such as plazas and parklets into commercial districts to serve as an amenity to communities while also buffering from adjacent noise pollution.
 - Incorporate green infrastructure elements such as channels of absorptive landscaping, permeable pavement, and green roofs to mitigate urban flooding and heat island effects.
 - Increase street tree plantings and landscape buffers along sidewalks and within street medians, when applicable, to improve tree canopy and pedestrian safety within the city center.

STREETSCAPE + PARKING

- Promote the use of shared parking facilities between commercial uses.
- Incorporate onsite landscaping to screen parking and service areas from public rights-of-way.
- Structured parking should be buried below grade and located in a manner that does not interfere with the pedestrian environment.
- Prioritize underground or structured parking. Surface parking lots should be considered for redevelopment.
- Implement scale regulations at building ground-levels to humanize streetscape

BUILDING FORM + CHARACTER

- Integrate placemaking strategies, such as accessible public art, to reflect the community's identity, strengthen historic preservation, and culture at key gateways and open spaces.
- Design ground-floor building facades with a high degree of transparency and locate doorways along primary routes to foster a vibrant pedestrian environment.
- Integrate multifamily housing within the city center to provide housing choice close to retail and employment.
- Taper building height and bulk in edge areas to transition to less intense development in neighboring areas


- 18 Design future garages with floor-tofloor heights that would allow for future conversions.
- Incorporate adaptive reuse strategies as a tool for building preservation, when possible.
- Buildings are typically located near the back of the sidewalk on local and main streets, and on arterial streets greater separation between the building and street travel lanes is provided.
- A majority of the street frontage is occupied by buildings and urban open spaces, particularly on primary frontages.
- Space between the sidewalk and the face of buildings contains outdoor seating or usable open space that contributes to a lively streetscape and active public realm.
- The preferred block length is ideally 400 feet; and block lengths ideally do not exceed 600 feet.





















Lt. Industrial Hvy. Industrial

LAND USE TYPICAL SECTION

Primary Secondary

Agricultural

Public Open Private Open

PLACETYPES | CHAPTER 3

Apartment

Mixed-Use

Lodging

Commercial

CHAPTER 3 | PLACETYPES



INSTITUTIONAL CAMPUS (IC)

CHARACTER DESCRIPTION

The Institutional Campus placetype is home to various areas throughout Dallas where large master-planned educational, institutional, and business facilities primarily exist. Development in this placetype is typically more intense than surrounding areas with land uses focused in critical areas that support the area's anchor institution.

The Institutional Campus placetype hosts numerous epicenters of employment, providing jobs for the greater Dallas-Fort Worth region.

Multimodal connectivity and public transit access are vital to the success of this placetype. As an anchor for regional economic activity, public edges of master-planned campuses within this placetype should provide an inviting public realm and gateway features that invite visitors into the campus. Major roadways in these areas should also feature streetscaping and wayfinding that help visually unify the district's many users and support a unique sense of place.









LOCAL EXAMPLES 1. UNT DALLAS 2. SOUTHWESTERN MEDICAL / PARKLAND DISTRICT 3. BAYLOR MEDICAL

THEME CONNECTIONS











PLACETYPES | CHAPTER 3

A.) PLACETYPE APPLICATION

The Institutional Campus placetype's success is built on its strong association with regional-serving institutions and their integration into the broader community.

These institutional growth areas should be supported with needed infrastructure and corridor improvements to facilitate traffic flow, multimodal connectivity, and quality streetscaping.

IC A-3

Where possible, development should be designed to maximize the use of existing and planned DART station locations with transit-oriented development complementing anchor institutions. Institutional anchors are typically established first with complementary uses following.

IC A-4

New or revitalized campus areas should be walkable and context-sensitive at the street level to surrounding neighborhoods.

In established districts, reinvestment will require thoughtful and targeted planning and community engagement to ensure that anchor institutions have the space to prosper while also respecting the health of the businesses and residents that have grown around

IC A-6

Where possible, new development within the same district should utilize facades with similar or complementary architectural styles to provide a cohesive sense of identity.

FUTURE LAND USE MIX

Private Open Space

Single Family Detached

PRIMARY LISE ○ SECONDARY USE

Agricultural Public Open Space

Commercial

Office

Civic/Public Institutional

Lodging

Single Family Attached

Utility

Multiplex **Apartments**

Light Industrial/Distribution Heavy Industrial

Mixed-Use







ADJACENCIES



URBAN DESIGN ELEMENTS + STRATEGIES



URBAN DESIGN ELEMENTS + STRATEGIES (CONT.)

THEME CONNECTIONS 🕗 🚱 🚳 🕒 💷









IC B-1

In growth areas, institutional campuses should be designed to include contextspecific landscaped buffers or recreation fields to serve as transition areas to adjacent neighborhoods.

IC B-2

Intense office and institutional development should be focused in nodes, with less intense housing and complementary uses along the edge areas.

IC B-3

Different site-planning strategies should mitigate visual and operational impacts from institutional uses in neighborhoods.

IC B-4

Public utility campuses and facilities should not be redeveloped adjacent or abutting residential placetypes.

MOBILITY + ACCESS

- Locate institutional anchors development along bus routes and established mobility hubs to maximize transit connectivity.
- Prioritize pedestrian, bicycle, and transit safety at intersections, while balancing pedestrian needs with traffic flow.
- Incorporate street trees and landscaped areas, planting strip between the curb and sidewalk, and enhanced sidewalks.
- Implement gateway features, including 8 district branding elements, at key entry points to enhance the district's sense of place.
- Prioritize pedestrian and bicycle amenities along the surrounding streets.

GREEN + OPEN SPACE

- Plant parkways on institutional campus grounds with shade trees and vegetation to expand the urban forest, mitigate heat, reduce noise pollution, and improve neighborhood character.
- Invest in open space and park improvements to buffer more intense institutional uses from neighboring residential areas.
- Integrate green space such as plazas and parklets to serve as an amenity to residents and employees.

STREETSCAPE + PARKING

- Utilize on-site landscaping and parking lot design to screen parking and service areas to create an inviting pedestrian environment.
- Locate parking areas and associated driveways away from nearby neighborhoods and discourage site design that places parking areas along roadway frontages.
- Parking facilities should minimize curb cuts, particularly in pedestrianoriented areas.
- Surface parking between buildings and the sidewalk or street should be limited. Safe and complete pedestrian paths should be provided from the parking areas to building entrances when it

BUILDING FORM + CHARACTER

- Establish mixed-use and commercial development at key intersections to serve institutional users and local residents.
- Building heights are lower in locations abutting residential areas.
- Buildings on less intensely developed Campuses are typically located away from the sidewalk, and lawns; and open spaces may be found between buildings and streets.
- More intensely developed institutional Campuses have buildings and open spaces that line street frontages, providing an urban edge, while lawns and open spaces typically line the streets of less intensely developed Campuses and side and rear setback are typically larger, reflecting the dispersed nature of the development.
- Outdoor seating or usable open spaces are located between the face of buildings and the sidewalks of more intensely developed institutional Campuses, and positively contribute to a lively streetscape and attractive public realm.
- The preferred block length is ideally 500 feet and block lengths ideally do not exceed 650 feet.







LAND USE TYPICAL SECTION









Agricultural Public Open Private Open SF Detached SF Attached







Apartment



Mixed-Use





Commercial











PLACETYPES | CHAPTER 3

Multiplex

Lodging **CHAPTER 3** | PLACETYPES



COMMERCIAL (FC)

CHARACTER DESCRIPTION

The Flex Commercial placetype plays a role in signaling and initiating the transition from heavier industrial uses to more compatible and less impactful land uses surrounding residential communities and environmental resources. This placetype is a mixture of general commercial, employment centers, and supporting smaller-scaled, light industrial uses. Limited residential and retail areas may complement the employment focus of the area. Further incompatible industrial proximities to residential should not occur within this placetype, and as new development occurs, residential proximity should be given priority and any and new development should address existing incompatibilities.

Buildings within the Flex Commercial placetype should be designed intentionally and built to be versatile to accommodate a mix of uses at one time or as uses transition from another, including office, research, athletic spaces, small warehouses, and light productions.

A limited number of live/work units may also be accommodated within this placetype to meet the rise in the need for affordable, flexible spaces for artists, artisans and creative manufacturing. New buildings and enhancements to existing buildings should have an increased emphasis on how buildings interact with public right-ofway, incorporating a more pedestrian-friendly environment that includes quality landscaping, connected sidewalks and amenities such as benches, shade structures, and street trees. Reinvestment is encouraged to repurpose existing buildings and maximize the use of existing infrastructure.

Future smaller-scaled community planning efforts in this placetype should look to develop a clear vision for what their communities aspire to be as some areas transition away from legacy uses.











LOCAL EXAMPLES

2. REINHARDT

THEME CONNECTIONS











PLACETYPES | CHAPTER 3

A. PLACETYPE APPLICATION

FC A-1

Redevelopment and building retrofits should be used to mitigate the negative environmental and public health impacts of legacy industrial development and provide high-quality jobs in a healthy environment.

FC A-2

Reinvestment should include enhancements to parking areas and streetscape, such as added landscaping, street trees, and connections to sidewalks and internal site pathways.

FC A-3

Changes to areas within Flex Commercial districts should be incremental and sensitive to the existing context, and include inclusive community engagement efforts.

FC A-4

This placetype is characterized by adaptively reusing single-use structures that are transitioning to vertically integrated uses in a pedestrian-oriented environment.

FUTURE LAND USE MIX

PRIMARY USE SECONDARY USE

Lodging

Commercial

Office

O Agricultural

Public Open Space

O Private Open Space

Single Family Detached

Single Family Attached

Multiplex

Mixed-Use

Apartments

0

Civic/Public Institutional
Utility

Light Industrial/Distribution

Heavy Industrial

3-42 Revised Draft #5 (CPC Final) July 2024

3-43

FLEX COMMERCIAL

The City of Dallas has nearly 70,000 acres of residential land (42% of city land) of which almost 10,700 acres (4%) are within 1000 feet of an industrial zoned district. The Flex Commercial placetype plays a role in signaling the transition away from these incompatibilities.



ADJACENCIES





THEME CONNECTIONS O 6 6 0









FC B-1

New uses should be buffered from surrounding development by landscaped 🥢 areas, screened parking areas, and open paces that shield the view of structures, ading docks, or existing outdoor storage from nearby residential uses.

FC B-2

This placetype may function as a transion between heavier industrial operatransition should not include residential, to avoid placing many tions and residential areas, however, the to avoid placing more people closer to industry. Particular attention should be paid to the treatment of edge areas and adjacent areas.

Commercial and smaller office uses should be integrated into edge areas to 🚛 transition into and provide a buffer for 🥜 surrounding neighborhoods.

Sites with existing, negative external mpacts on the surrounding area, such as environmental and noise pollution, should be redeveloped with cleaner employment-generating uses more compatible with adjacent and nearby

Primary Secondary

LAND USE TYPICAL SECTION

FC B-5

any new land uses in the Flex Commercial area should provide a less intense and compatible transitional buffer between the residential and industrial uses.

FC B-6

New light industrial uses considered within this placetype should be low impact, small-scaled, incorporate clean emissions, and self-contained to the interior of the building if adjacent to residential uses.

FC B-7

Where Flex Commercial areas are adjacent to residential communities, proposed rezonings or development to smaller warehouses or other less intense light industrial uses should include performance measures to ensure uses are not incompatible with surroundings.

MOBILITY + ACCESS

When Flex Commercial exists between Locate industrial uses along truck routes residential and heavier industrial uses, designed for anticipated capacity and divert traffic away from residential neighborhoods.

> Provide direct paths for pedestrians from parking areas to primary building entrances within large development as well as to and from available transit stops.

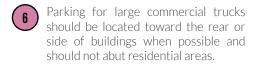
GREEN + OPEN SPACE





STREETSCAPE + PARKING





Future decisions regarding parking and drive-aisle paving materials should take into consideration both storm water and air-quality considerations.

BUILDING FORM + CHARACTER





When an industrial facility includes a structure that requires increased height, the structure is located so that it does not significantly visually or physically impact nearby residential areas.

Loading, trash service, and other backof-building functions should not be visible from the front of the building to ensure an attractive and inviting face to the community.





Lt. Industrial Hvy. Industrial

Agricultural

Public Open Private Open SF Detached SF Attached

Multiplex

Apartment

Mixed-Use

Commercial

Office

Utility

PLACETYPES | CHAPTER 3

Lodging **CHAPTER 3** | PLACETYPES



INDUSTRIAL PARK (LH)


CHARACTER DESCRIPTION

The Logistics/Industrial Park placetype consists of areas identified for wholesale, large distribution areas, and storage uses focused on production and employment. Logistics/Industrial Park areas represent significant employment assets providing space for innovation, employment, and the potential for upward mobility for Dallas' skilled workers. Clean and more sustainable practices that reduce adverse environmental impacts on human health and wildlife will ensure the viability of the Logistics/Industrial Park placetype and augment its beneficial economic role.

The efficient movement of freight through Dallas to the rest of the country is crucial to the success of the Logistics/Industrial Park placetype.

areas generally comprise contiguous parcels that are often self-contained. Access to major roadways, freeways, freight rail, and airports should be prioritized. To accommodate freight traffic and parking for employees, buildings within the Logistics/ Industrial Park placetype have large surface parking areas for cars and trucks as well as wider streets and intersections. Roadway and access planning is critical to the future of this land use given the increased truck traffic that results from these uses. Public transportation, sidewalks, and trail connections focus on connecting employees to employee and customer entrances and parking and drop-off areas.



















PLACETYPES | CHAPTER 3

A. PLACETYPE APPLICATION

LH A-1

The Logistics/Industrial Park placetype should accommodate Dallas' innovative and cuttingedge sustainable economic models that promote a green economy.

LH A-2

These developments will focus on light industrial uses, including clean manufacturing centers, technology centers, and biotech facilities.

FUTURE LAND USE MIX

PRIMARY USE
SECONDARY USE

Agricultural

Public Open Space

Private Open Space

Single Family Detached

Single Family Attached

Multiplex

Apartments
Mixed-Use

Lodging

Commercial

Office

Civic/Public Institutional

Utility

Light Industrial/Distribution

Heavy Industrial

Revised Draft #5 (CPC Final) July 2024 Revised Draft #5 (CPC Final) July 2024 Revised Draft #5 (CPC Final) July 2024



Heavy transportation and infrastructure systems are critical to the movement of goods which power the economy.¹Properly aligning logistics-oriented land uses to these transportation networks, while also preventing encroachment into residential communities, is key to locating Logistics/Industrial Parks throughout the city.

1. ForwardDallas Existing Conditions Report





INDUSTRIAL PARK



ADJACENCIES



URBAN DESIGN ELEMENTS + STRATEGIES

LOGISTICS



URBAN DESIGN ELEMENTS + STRATEGIES (CONT.)





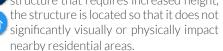






LH B-1





LH B-2

As reinvestment occurs in Logistics/ Industrial Park areas, addressing adverse environmental effects generated by 3 sources of pollution, particularly those impacting disadvantaged communities, should be prioritized and no new incompatible proximities should occur.

LH B-3



should be low impact, small-scaled, self contained to the interior of the buildings, and not create any additional incompatabilities.

MOBILITY + ACCESS

- uses along truck routes designed for anticipated capacity and divert traffic away from residential neighborhoods.
- Loading areas and loading docks should 5 be located away from primary street facades and pedestrian routes.
- Public transportation and sidewalks and trail connections are focused on connecting employees to employee and customer entrances and parking and drop-off areas.

GREEN + OPEN SPACE

- When an industrial facility includes a structure that requires increased height, Locate logistics and industrial park Integrate paths and outdoor recreation areas that are used as amenities by areas that are used as amenities by employees
 - Integrate green infrastructure, for example, tree boxes, permeable pavement, and green roofs to reduce urban flooding and heat island effects

STREETSCAPE + PARKING

- Use landscaped buffers to screen loading and service areas from view and limit impacts on adjacent development and uses.
- Permeable and environmentally sensitive materials that do not contribute to stormwater or air quality issues should be utilized when feasible.
- Large vehicle parking should be located to the side and rear of buildings, when possible and not abutting residential neighborhoods.
- Parking lots in front of buildings provide a clear pedestrian path between the public sidewalk and building entrances.
- Loading docks and vehicle storage are located to the side or rear of buildings and screened from streets.
- 11 Site design should incorporate adequate parking and queuing space on-site.

BUILDING FORM + CHARACTER

- Encourage commercial development within industrial areas to provide supportive services to local employees and residents.
- Implement gateway features, including district-branding elements, at key points of entry to enhance the district's sense of place.
- 14 Orient buildings with more intense industrial uses internal to the site, away from less intense uses and placetypes.
- Outdoor storage areas should be appropriately screened, particularly at the edges of the placetype.

- The preferred block length is ideally 800 feet and block lengths ideally do not exceed 1,500 feet. The longer block lengths help accommodate larger industrial buildings as necessary.
- In some cases, blocks might be longer because specific site conditions make new streets and street connections infeasible. These conditions include topography, natural barriers such as creeks and streams, and other barriers such as freeways and railroad lines.







Lt. Industrial



PLACETYPES | CHAPTER 3

Mixed-Use

Lodging **CHAPTER 3** | PLACETYPES

Commercial

Office

Utility

LAND USE TYPICAL SECTION

Public Open Private Open



INDUSTRIAL HUB (IH)

CHARACTER DESCRIPTION

The Industrial Hub placetype comprises areas identified for heavy industrial production, salvage, and storage operations. These areas, and the uses they include, should not be located in or near residential areas. Industrial uses such as asphalt batch plants, bulk processing, waste collection, and salvage facilities are contained in this placetype. The strategic and equitable location of this placetype within the city, away from proximity neighborhoods, aims to address historic residential adjacencies while providing critical infrastructure support.

Structures and buildings within Industrial Hubs often have large footprints with significant land needs for equipment and material storage. Large surface parking areas for cars and trucks, as well as wider streets and intersections, should be thoughtfully designed to minimally impact the environment. With the common conveyance of heavy machinery and freight traffic in this placetype, appropriately designed roadway networks, sufficient infrastructure, and access to major transportation hubs and corridors should be prioritized.
















PLACETYPES | CHAPTER 3

A. PLACETYPE APPLICATION

IH A-1

Cleaning up contaminated sites such as Superfund and Brownfield sites is a priority implementation action to be followed-up by local community-led redevelopment and capital project prioritization.

IH A-2

Despite existing challenges and current conditions, the Industrial Hub placetype has the potential to accommodate Dallas' innovative and cutting-edge sustainable economic models that promote a green economy.

IH A-3

Enhance areas designated as Industrial Hubs, ensuring they evolve into healthy environments with quality job opportunities while safeguarding communities from adverse environmental hazards.

FUTURE LAND USE MIX

PRIMARY USE O SECONDARY USE

Agricultural Public Open Space

Multiplex

Apartments Mixed-Use

Single Family Detached

Single Family Attached

Private Open Space

Commercial

Office

Lodging

Civic/Public Institutional

Utility

Light Industrial/Distribution

Heavy Industrial



The equitable, geographic location of this placetype aims to address the historic inequitable placement of industrial land uses and their adjacency to residential communities, especially communities of color. It is limited to areas not co-located with residential communities, while providing critical infrastructure support.



ADJACENCIES



URBAN DESIGN ELEMENTS + STRATEGIES



URBAN DESIGN ELEMENTS + STRATEGIES (CONTINUED) THEME CONNECTIONS (2) (4) (4) (4)









IH B-1



parking areas and open space, should be used to mitigate the negative environmental impacts of legacy industrial development.

IH B-2



Industrial areas should Hub address adverse environmental effects, particularly those impacting disadvantaged communities.

IH B-3



This placetype is not compatible with 5 neighborhood - scaled placetypes, residential placetypes, or those that permit residential zoning.

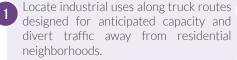
IH B-4

Heavy industrial uses should be concentrated at arterials, expressways, and railroad lines.

Primary Secondary

LAND USE TYPICAL SECTION

MOBILITY + ACCESS





- Enlarged landscape buffers should provide a transition to adjacent uses.
- Site design should incorporate adequate parking and queuing space on-site.
- The City should invest capital improvements to the public roadways in these areas, especially those that are contributors to dust propagation.

GREEN + OPEN SPACE





STREETSCAPE + PARKING



- Permeable and environmentally sensitive materials that do not contribute to stormwater or air quality issues should be utilized when feasible.
- Parking is typically provided on surface
- Large vehicle parking should be located to the side and rear of buildings, when possible and not abutting residential neighborhoods.
- Parking lots in front of buildings provide a clear pedestrian path between the public sidewalk and building entrances.

BUILDING FORM + CHARACTER

- Encourage commercial development within industrial areas to provide amenities to local employees.
- Orient buildings with more intense industrial uses internal to the site, away from less intense uses and placetypes.
- Outdoor storage areas should be appropriately screened, particularly at the edges of the placetype.
- 16 When an industrial facility includes a structure that requires increased height, the structure is located so that it does not significantly visually or physically impact nearby residential areas.
- The preferred block length is ideally 800 feet, and block lengths ideally do not exceed 1,500 feet. The longer block lengths help accommodate larger industrial buildings as necessary.
- In some cases, blocks might be longer because specific site conditions make new streets and street connections infeasible. These conditions include topography, natural barriers such as creeks and streams, and other barriers such as freeways and railroad lines.



Agricultural







Mixed-Use





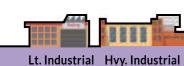
Commercial



Office







Public Open Private Open

CHAPTER 3 | PLACETYPES

Lodging

Revised Draft #5 (CPC Final) July 2024 Revised Draft #5 (CPC Final) July 2024

PLACETYPES | CHAPTER 3

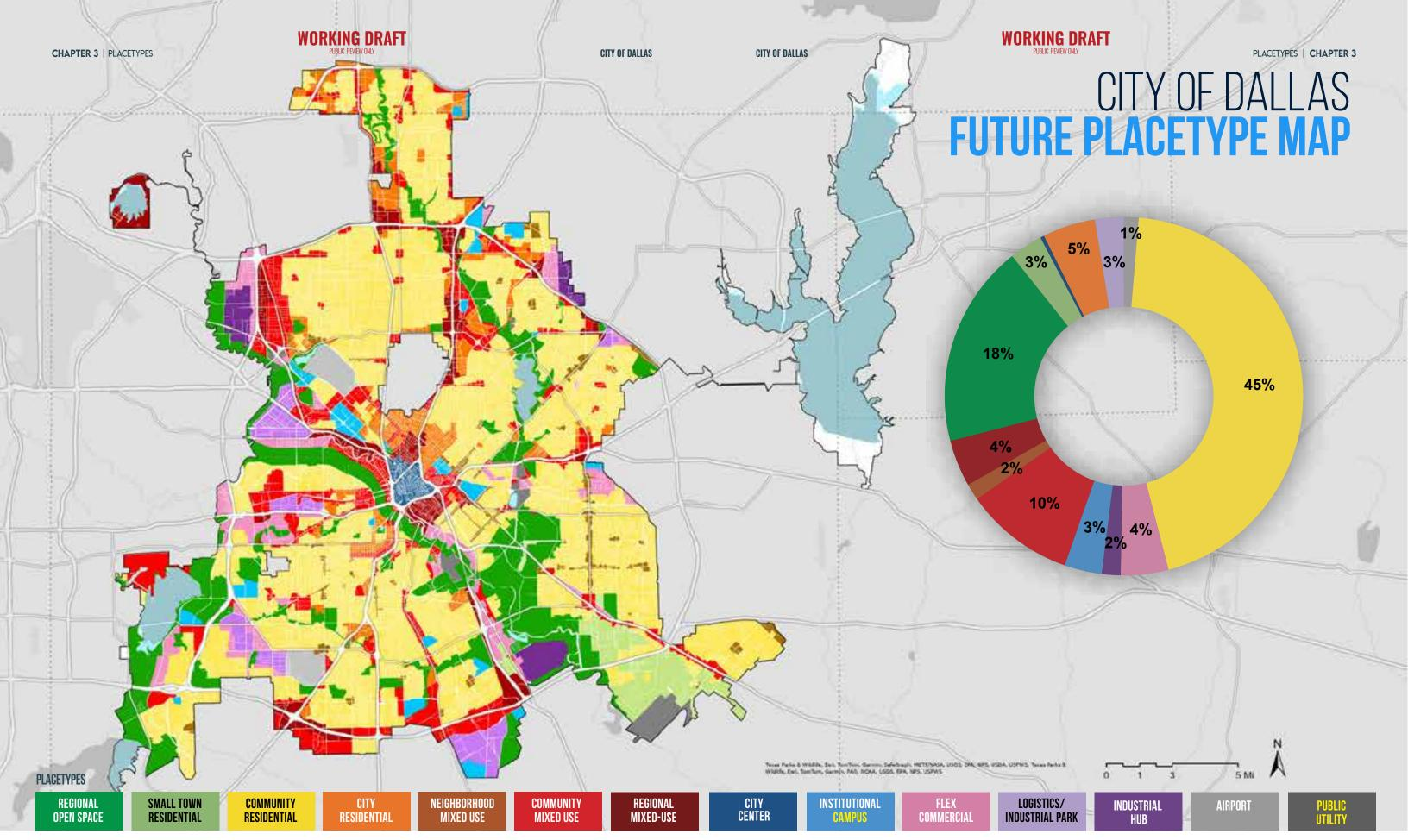


Figure 1: Future Placetype Map A comprehensive plan shall not constitute zoning regulations or establish zoning district boundaries. *Texas Local Government Code, Section 219.*005.

Figure 2: Future Placetype Chart



Page Intentionally Left Blank







CHAPTER 4 IMPLEMENTATION




OVERVIEW

Comprehensive Plans are future-oriented guidance documents that lay out short, medium and long-range recommendations to incrementally advance plan goals and objectives.

The planning process does not end upon adoption of this plan.

The implementation matrices in this section provide action steps by plan theme that can be accomplished during the plan horizon. The action items vary and include regulatory changes, process updates, infrastructure improvements, future studies and plans, and policy changes.

The key to achieving the majority of the recommendations within this section is continued collaboration between various internal and external partners and annual monitoring to ensure accountability and relevancy.



The following tables identify short-term action items needed to implement the Plan's land use themes within the next one to five years. The table includes recommendations organized by goal, objective, suggested action steps, designated lead, key partner(s), and related crosstheme connections, if applicable.



Objective	#	Action Step	Lead	Key Partners**	Related Themes
	1	Develop key performance indicators six (6) months after plan adoption for all theme metrics identified in plan document, with an anticipated mid-year check-in or report to CPC or Council.	PDD	All key partners from subsequent themes.	

















CITY OF DALLAS

WORKING DRAFT

IMPLEMENTATION | CHAPTER 4



Theme Goal: Actively and equitably protect communities from the effects of environmental hazards, while enhancing environmental quality through proactive protection, conservation, and sustainable practices in both natural and built environments.

	in ommerical suser	CC .	Sustainability implementation rable			-
	Objective	#	Action Step	Lead	Key Partners**	Related Themes
		1	Develop a comprehensive land use strategy that addresses EJ issues and goals identified in the city's Comprehensive Environmental and Climate Action Plan (CECAP) and prioritize authorized hearings in areas with EJ concerns.	PDD	OEQS, Env Commission, EJ Cmte, OEI	5
A	Create and Support Citywide Environmental	2	Coordinate with city departments, local agencies, communities impacted by environmental justice issues, environmental justice organizations, and other appropriate experts to identify issues and help gather and track data to address EJ issues.	OEQS	OEQS, Env Commission, EJ Cmte, OEI, DART	
	Justice (EJ) Goals.	3	Utilize the ForwardDallas Environmental Justice Areas of Focus* analysis to tailor zoning implementation, neighborhood-planning efforts, and other investments for identified EJ areas.	PDD	OEQS, OEI	
		4	Consider the development of additional tools to address incompatible industrial uses in light of recent state law modifications to the city's amortization ordinance.	PDD		
		5	Prioritize environmental reviews in the development-review process, for projects within EJ and EPA focus areas that are also contributors of urban-heat-island effect, excessive storm-water runoff, and poor air and water quality.	OEQS, DWU	PDD	
		6	Create an EJ review tool in collaboration with community partners to consider EJ impacts in zoning cases heard at CPC	PDD	OEQS, Env Commission, EJ Cmte, OEI.	
	Mitigate Negative	7	Update the development code to review and increase the distance requirements between industrial land uses from sensitive land uses such as schools, homes, churches.	PDD	OEQS, Env Commission, EJ Cmte, OEI	
В	Environmental Impacts from New Development.	8	Update the Development Code to reduce the percentage of impervious surface areas, where appropriate.	PDD	OEQS, PDD, TPW	3
		9	Coordinate with TPW and DWU as updates to the existing Street Design Manual and Drainage Design Manual occur to support the alignment with CECAP Air Quality and Water Management / Quality Target Goals.	TPW, DWU	PDD	
		10	Update Development Code and Article X, to incorporate green-infrastructure practices into land use planning and development, such as rain gardens, native planting, green roofs, permeable pavements, bioswales, and vegetated swales, providing incentives where possible.	TPW	PDD, OEQS, PKR, DWU	

General Notes:

CITY OF DALLAS

* = Definition of ForwardDallas "Areas of Focus" can be found in the Glossary
** = Key Partners also include applicable community partners, including neighborhood based groups, non profit organizations, and advocacy groups, not shown on this list.

Objective	#	Action Step	Lead	Key Partners**	Relate Theme
Mitigate Negative	11	Update Development Code to incorporate Sustainable Low Impact Development Strategies that encourage compact, mixed-land-use patterns that minimize negative environmental impacts, such as requiring more tree plantings and greenspace on large-yard industrial and heavy commercial sites to lessen heat-island effect in these areas.	TPW	PDD, DWU, OEQS	
Environmental Impacts	12	Coordinate with partner agencies and departments to incentivize the design and development of Brownfield sites.	OEQS	PDD	
from New Development. (Continued)	13	Monitor commercial activities emitting air pollution throughout the city and conduct inspections to advance EJ Goals	OEQS	PDD	
	14	Update the Industrial Zoning classifications in the Development Code where applicable to differenciate between warehouse types and sizes and explore options for incorporating performance standards into the zones.	PDD	OEQS	
	15	Update Development Code & Article X to prioritize the protection of mature trees, the city's tree-canopy coverage, provisions for canopy removal, reduced mitigation costs, and when replanting to encourage native planting of drought-tolerant tree and plant species, reducing artificial-irrigation dependencies.	PDD	Texas Trees Foundation; DWU, PBW, PKR	
Support the	16	Explore the creation of a Watershed District Overlay to help mitigate existing and projected stormwater impacts from new development.	DWU	PDD, NCTCOG	
Environmental Protection of Key Natural Resources	17	Support the development of an Environmental Justice Areas of Focus* to protect Environmentally Sensitive Areas, including the 100-year floodplain, creeks, areas with mature tree canopies, the Escarpment, and other water bodies.	TPW, DWU, OEQS,	PDD, NCTCOG,	
	18	Inventory underutilized, city-owned land, surplus rights-of-way, and vacant properties for opportunities of repurposing into environmentally protective land uses such as programmed green spaces, urban agriculture, and opportunities for urban-wildlife protection.	PKR, TPW Real Estate	PDD, HOU, DWU, OEQS	
	19	Partner with housing agencies and advocates to create a more expansive anti-displacement toolkit.	HOU	PDD	

METRICS + MONITORING

Decrease % of industrial uses/zones near residential uses/zones.















WORKING DRAFT CITY OF DALLAS







Theme Goal: Advance safe, compact, and walkable mixed-use development around DART stations and other transportation nodes to further increase accessible connectivity to housing, job opportunities, and neighborhood amenities for all residents.

General Notes:

CITY OF DALLAS

* = Definition of ForwardDallas "Areas of Focus" can be found in the Glossary
** = Key Partners also include applicable community partners, including neighborhood based groups, non profit organizations, and advocacy groups, not shown on this list.

Objective	#	Action Step	Lead	Key Partners**	Related Them
	1	Prioritize appropriate increased density and zoning around DART stations, high-frequency transit nodes, commercial and mixed-use complete streets corridors, trails, neighborhood centers, and potential ForwardDallas TOD Areas of Focus.	PDD	DART, HOU, OED, TPW	8
ncourage nore Housing,	2	Right-size and reduce parking regulations within parking-code amendments to allow increased development opportunity for TOD projects and investigate integrating such reductions in exchange for additional affordable housing units and increased green space within these projects.	PDD	TPW, DART	(5)
mployment, ervices and menities round Transit tations.	3	Explore potential development-code amendments that would further incentivize equitable development at transit stations including allowing density bonuses if affordable housing is provided, minimizing business displacement by including existing businesses in redevelopment opportunities, designing future spaces to minimize impact on, for example, lower density areas, and providing enhanced public and green spaces to support both internal and surrounding development.	PDD	TPW, DART	
	4	Explore creating a TOD-overlay zone with development regulations that support transit ridership, equitable mixed-use development, mixed housing options, and a vibrant pedestrian environment within 1/2 mile around the station.	PDD	TPW, DART	
	5	Incorporate comprehensive TOD Design guidance within the future citywide urban design framework to emphasize safe access, site-design excellence, enhanced connectivity, and high-quality public spaces.	PDD	DART, TPW, OED, HOU	0
ign ansportation anning,	6	Utilize an accessibility analysis to equitably develop corridor and station area plans that prioritize areas with poor access to essential services.	PDD	DART, TPW, NCTCOG, TXDOT	3788
nd Use anning, and evelopment	7	Support assessments of existing transit infrastructure, exploring multi-modal options for last-mile connections to essential land uses and community services.	PDD	DART, TPW	
ocesses.	8	Initiate a Thoroughfare and Freight Master Plan Update that aligns future placetypes, Dallas' Complete Street typologies, and urban design guidelines.	TPW	PDD	0
	9	Coordinate with DART on future ROW changes that support or affect transit service, including but not limited to creating a dedicated process for requesting the removal of parking meters.	TPW	DART, NCTCOG, TXDOT, PDD	
omote a ulti-modal	10	As neighborhood, corridor, and station area plans are developed, prioritize assessments of the land use mix and available infrastructure in TOD areas of focus to improve linkages to employment, education, parks, food, and health services.	PDD	TPW, OED	3788
nsportation twork at is Highly	11	Establish place-specific criteria for "Complete Communities" to provide safe, convenient, and equitable proximity to daily goods and services.	PDD	HOU, OED, DART, TPW	
cessible d Well-	12	Coordinate and build out city's bike and trail networks.	PKR, TPW	PKR	
nnected.	13	Provide last-mile transit options like scooters and e-bikes in all areas of the city during times that residents need them.	TPW	DART, PDD	

METRICS + MONITORING

Increase % of land use mix within TOD centers













Revised Draft #5 (CPC Final) July 2024

CITY OF DALLAS

WORKING DRAFT

IMPLEMENTATION | CHAPTER 4



Theme Goal: Equitably increase attainable housing options throughout the city, particularly near job centers and transit-oriented locations, to meet the diverse housing needs of all people in Dallas

Housing Cho	oice + Access	Implementa	tion Table

	Objective	#	Action Step	Lead	Key Partners**	Related Themes
		1	To ensure that different housing types that may be added into neighborhoods are compatible with existing homes, consider implementing design standards into the Development Code and strengthening the Neighborhood Stabilization Overlay ordinance, to address, among other things including: height, roof design, garage/parking placement, impervious surfaces, lot coverage and maximum lot size, location of front door(s), and setbacks. (Note: In some instances, design standards for different housing types may need to be more stringent than those imposed on the established housing type(s) in a neighborhood. For example, consider requiring parking at duplexes in the rear of the lot, while continuing to allow (but not encourage) front-loaded parking for single-family homes.)	PDD	HOU, OED, DCC, DFP, SAN	
		2	Explore updating the development code to allow Accessory Dwelling Units, tiny homes, and cottage courts in residential districts and incorporate design standards to ensure neighborhood compatibility.	PDD	ZOAC, CPC	
	Provide a Mix of Housing	3	Explore the creation of an infill-residential zoning district that include built-in design standards such as setbacks, garage placement, roof types, etc to allow appropriately scaled infill housing.	PDD	HOU	
A	types and affordabilities across all neighborhoods	4	Promote diverse and affordable mix of housing types within neighborhoods, especially along TOD sites, to provide housing choices for all stages of life.	PDD	HOU, OED	
	to meet diverse needs.	5	Pilot targeted incentives, such as expedited rezoning and permitting applications, when developing alternative owner-occupied housing, such as co-ops, condos, and Tenancy in Common (TIC) agreements	PDD	HOU, OED	
		6	Increase partnerships with Community Development Corporations (CDC) and Community Land Trusts (CLT) to provide affordable housing by removing land cost from housing prices.	HOU	OED, PDD	
		7	Explore updating the standards for Manufactured Housing as part of the Development Code Update.	PDD	HOU	
		8	Prioritize the development of a displacement-mitigation overlay for use in areas facing significant risk of residential displacement, as identified through appropriate metrics. In contrast to the Neighborhood Stabilization Overlay, which often takes significant time to implement because it is highly customizable, the potential displacement-mitigation overlay should be "turnkey" and may have design standards applicable to new construction that draw from existing residential development in the area. (E.g., square footage of new development in overlay limited to 150% of avg square footage of existing residences on block)	PDD	OEI	

General Notes:

CITY OF DALLAS

* = Definition of ForwardDallas "Areas of Focus" can be found in the Glossary
** = Key Partners also include applicable community partners, including neighborhood based groups, non profit organizations, and advocacy groups, not shown on this list.

Housi	ing C	hoice ·	+ Acces	s Impl	lement	tation	Tab	le

		Objective	#	Action Step	Lead	Key Partners**	Related Themes
	A	Provide a Mix of Housing types and affordabilities across all neighborhoods to meet diverse needs.	9	Consider implementing criteria that facilitates the development of different housing types, such as single-family detached and multiplexes, in locations well suited for such development, such as near transit stations and along corridors, in transition areas between non-residential and existing residential areas, on former civic/institutional properties, and possibly on corner lots.	PDD	TPW, DART	
		(continued)	10	Work with city departments to identify and plan for areas in which surplus city and other public agency-owned land is purchased for	Real Estate	HOU, OHS, OED,	
				the development of affordable housing to address gentrification, homelessness, and displacement.		PDD	
	В	Prioritize Housing	11	Encourage the addition of diverse housing types within land controlled or owned by the city or other public agencies.	HOU	PDD, Real Estate	1
	В	Investments for the Most Vulnerable	12	Incorporate displacement-risk assessments and community discussions as part of future smaller area planning efforts.	PDD	HOU	0
		Populations, Especially the Unhoused and those at	13	Prioritize the preservation and planning of neighborhoods identified most at risk of displacement through city-initiated rezoning efforts including conservation districts, neighborhood stabilization overlays, historic districts, and other yet-to-be established tools.	ervation and planning of neighborhoods identified PDD HOU splacement through city-initiated rezoning efforts ation districts, neighborhood stabilization overlays, and other yet-to-be established tools. Using agencies and advocates to create a more HOU PDD	HOU	
	and thos High Risl	High Risk of Displacement	14	Partner with housing agencies and advocates to create a more expansive anti-displacement toolkit.	HOU	PDD	
			15	Explore creating incentives available to owners of older, market- rate multiple unit rental properties, such as garden apartments, to maintain and improve their properties while preserving affordability of their existing units and avoiding displacement of residents.	HOU	PDD, OED	
			16	Streamline the development review and rezoning process for affordable housing projects.	PDD	HOU	0
		Align Land	17	Develop an integrated housing infill policy that provides an expedited rezoning and permitting process, housing pattern books for different housing types, and pre-vetted and approved housing plans.	PDD	HOU	
	С	Use Policy & Process with Housing Strategies,	18	Establish urban design guidelines for the city's Notice of Funding Availability (NOFA) procurement, selection, and review process for multifamily, single family, and other residential projects.	PDD	HOU	0
	C with Str	Plans, and Programs	19	Provide land use and zoning data to support city-recommended changes to state law that remove barriers to affordable-housing options.	PDD	OGA, HOU	
			20	Update development code to allow more flexibility in subdivision and zoning regulations, such as reduced built-to lines, setbacks and the community retail zoning classification.	PDD		

METRICS + MONITORING

Increase # of housing units in areas of displacement risk, TOD areas, and commercial corridors













Revised Draft #5 (CPC Final) July 2024

CITY OF DALLAS CITY OF DALLAS



IMPLEMENTATION | CHAPTER 4



Theme Goal: Promote equitable development of Dallas' diverse communities across the city, through the revitalization of neighborhood centers, commercial corridors, employment centers, and transit areas.

General Notes:

* = Definition of ForwardDallas "Areas of Focus" can be found in the Glossary
** = Key Partners also include applicable community partners, including neighborhood based groups, non profit organizations, and advocacy groups, not shown on this list.

Objective	#	Action Step	Lead	Key Partners**	Related Themes
mplement Transformative	1	In coordination with DART's strategic plan, identify surplus or vacant land in key areas, particularly in TOD areas of focus, to transform into vibrant spaces that support greater economic outcomes for those areas.	PDD	OED, DDI, OAC, TPW, COD EDC	12
Placemaking" trategies o Revitalize	2	Facilitate collaborative-placemaking initiatives to reimagine the adaptive reuse of historically and culturally significant structures and places.	PDD	OED, OAC, Historic Preservation	10 11
commercial corridors, ransit Nodes, nd Employment	3	Initiate detailed land use and zoning planning assessments of commercial corridors and centers identified through ForwardDallas to outline specific opportunities and strategies for revitalization.	PDD	OED, TPW, DART, HOU	5 8
Centers	4	Incentivize projects near TOD sites to conform to urban design standards specified within the Complete Streets Manual	OED	TPW	
Prioritize Equitable	5	Prioritize neighborhood and corridor planning efforts and/or zoning reviews in areas transitioning away from industrial uses or for former brownfield areas, utilizing updated infill zoning categories that preserve compatible industrial and commercial uses.	PDD	TPW, OEQS, OGA	1
Growth by Targeting Investment in Underserved	6	Coordinate future land use with infrastructure investment in Southern Dallas to ensure adequate public facilities, housing, and mobility options (such as sidewalks) for existing and future businesses and their employees.	PDD	OED, TPW, PBW	
Communities.	7	Coordinate with OED to direct economic-development resources to areas through ForwardDallas and other neighborhood planning and corridor efforts.	PDD	OED	5 8
oster	8	Work with city departments to support investment and development in "Economic Development + Revitalization" focus areas including new TOD areas, existing commercial nodes, and Economic Development Policy Target Areas to provide a sustainable mix of employment, mixed-income housing, and services to the community.	OED	PDD, HOU, TPW	1 2 5
Economically Resilient Communities	9	Coordinate with city departments to create and implement anti-displacement policies for small business owners and homeowners.	OED	PDD, HOU	
That Are Regionally Connected and Locally	10	Ensure appropriate land use and zoning in designated areas throughout the city to support emerging creative and technology industries to supplement the expansion of logistics-related jobs and targeted industry clusters.	PDD	OED	
upported	11	Coordinate planning and economic-development initiatives with surrounding jurisdictions to ensure mutually beneficial development, equitable cost-sharing, and integrated infrastructure investment.	PDD	OED, TPW, HOU	
emove Land se and Zoning arriers That linder Small	12	Investigate the reduction or removal of restrictive parking requirements which can serve as a barrier to small business project or development feasibility, while ensuring that such reductions do not adversely impact surrounding residential areas.	PDD	OED	
usiness Pevelopment	13	Encourage increased development of mixed-use live/work spaces in commercial centers and corridors.	PDD	OED, HOU	

METRICS + MONITORING

Increase % of land use mix along strategic commercial corridors













CITY OF DALLAS CITY OF DALLAS



IMPLEMENTATION | CHAPTER 4



Theme Goal: Adopt and implement context-sensitive design and development guidance to help shape Dallas' streets, sidewalks, buildings, and open spaces, ensuring functional, safe, sustainable, and vibrant spaces that not only reflect but also enhance Dallas' distinct places and diverse communities.

General Notes:

* = Definition of ForwardDallas "Areas of Focus" can be found in the Glossary
** = Key Partners also include applicable community partners, including neighborhood based groups, non profit organizations, and advocacy groups, not shown on this list.

Objective	#	Action Step	Lead	Key Partners**	Related Themes
Establish a Citywide Urban Design Framework	1	Develop citywide urban design guidelines that build upon Forward Dallas principles and illustrate how different communities and places will grow or be preserved in the future	PDD	PKR, HOU, ECO, TPW, DART	4 7 13
	2	Utilize the ForwardDallas urban design principles and elements as the foundation for integrating urban design standards into the development-code update.	PDD		
	3	Incorporate the future citywide urban design guidelines as a component of the development-review process including for all rezoning projects.	PDD		
Integrate	4	Expand the purview of the Urban Design Peer Review Panel (UDPRP) to include the review of urban design criteria for bond projects.	PDD		
Urban Design Standards and Guidance	5	Provide urban design support to CECAP's recommendation to implement green-infrastructure programs that treat the Right of way (ROW) as both a mobility and green-infrastructure asset.	PDD	TPW	13
into the Development Review Process and Future	6	Work with Park and Recreation planning staff to increase public access from new development to parks, trails and open space including potential for accessibility standards in the development code.	PKR	PDD, TPW	
Planning Efforts.	7	Coordinate with Park and Recreation planning staff on future updates to Dallas Park and Recreation Master Plan. Include policy that increases public access to existing and future parks as it relates to land use and urban design changes over time.	PKR	PDD	
	8	Incorporate place-specific, urban design guidelines within neighborhood and corridor plans.	PDD	TPW	5 8
	9	Work with DWU and Public Works to re-evaluate design standards for retention and detention ponds.	PDD	TPW, DWU	
	10	Explore updating the development code to require below grade parking within the City Center.	PDD		
Promote Quality Design	11	Establish a neighborhood-planning program through which community stakeholders envision, evaluate, and establish the desired vision and form of their community.	PDD		
Principles to Foster More Inclusive and Equitable	12	Incorporate a community's people, history, culture, and identity into neighborhood planning and urban design processes to sensitively shape the relationship between new and existing buildings, parks, streets, and other open spaces.	PDD	OAC, TPW, PKR	2
Neighborhoods and Spaces Throughout Dallas.	13	Expand the suite of context-sensitive design and preservation tools including historic and conservation districts and neighborhood stabilization overlay programs and update applicable ordinances to better respond to rapidly changing conditions in established neighborhoods.	PDD	HOU	8 9 2

METRICS + MONITORING

Metrics to be developed in a future citywide urban design guidelines















Page Intentionally Left Blank



Page Intentionally Left Blank

FORWARDALLAS





