



CPC Workshop #1
Placetype Map +
Descriptions Review

City Plan Commission Mar 28, 2024

Lawrence Agu, III, AICP, Chief Planner Patrick Blaydes, Chief Planner Department of Planning & Urban Design

Workshop Agenda



- Welcome/Overview---- 9-930a 30min
- Map Review ----- 930-1130a 2hrs
- Get Lunch ----- 1130a-1145p 15min
- Description Review----- 1145-145p 2hrs (Working Lunch)
- Next Steps ------ 145-2p 15min



Major Plan Components



Apr 11 Workshop Mar 28 Workshop Apr 11 Workshop Placetype Map **Land Use** Placetype Descriptions Implementation Plan **Themes** Theme Regional Open Space Environmental Justice **Objectives Small Town Residential Actions Steps Community Residential** Housing Accessibility City / Urban Residential Implementing Partner / Neighborhood Mixed Use Economic Development + Revitalization Agency Community Mixed Use Regional Mixed Use Timeframe City Center / Urban Core Transit Oriented Development + Connectivity Metrics Institutional / Special Purpose Flex Commercial Community + Urban Design Logistics / Industrial Park **Industrial Hub**

MAP REVIEW: RECENT COMMUNITY INPUT + SUGGESTED **UPDATES**



Map Review: Community Input



COMMUNITY CONCERNS + INPUT

The maps should do a better job emphasizing conservation, historic, and TOD districts/areas



CURRENT DRAFT

Identification of historic, conservation districts, & other contextual info not shown on placetype maps.



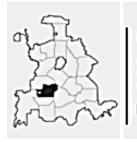
Incorporate
contextual references
on placetype map
and document to help
clarify relationship
between placetypes
and established
areas.



Map Review: Suggested Update







DISTRICTS

HISTORIC AND CONSERVATION DISTRICTS

LANDMARKS

FEATURE GATEWAY

PATHS

DART TRANSIT 00000

RAILWAY

COMPLETE STREETS

MIXED USE

PARKWAY

RESIDENTIAL

NODES



NATURAL FEATURES

FLOODPLAIN

PARK (ALL PARKS ABOVE 5 AC.)

ESCARPMENT







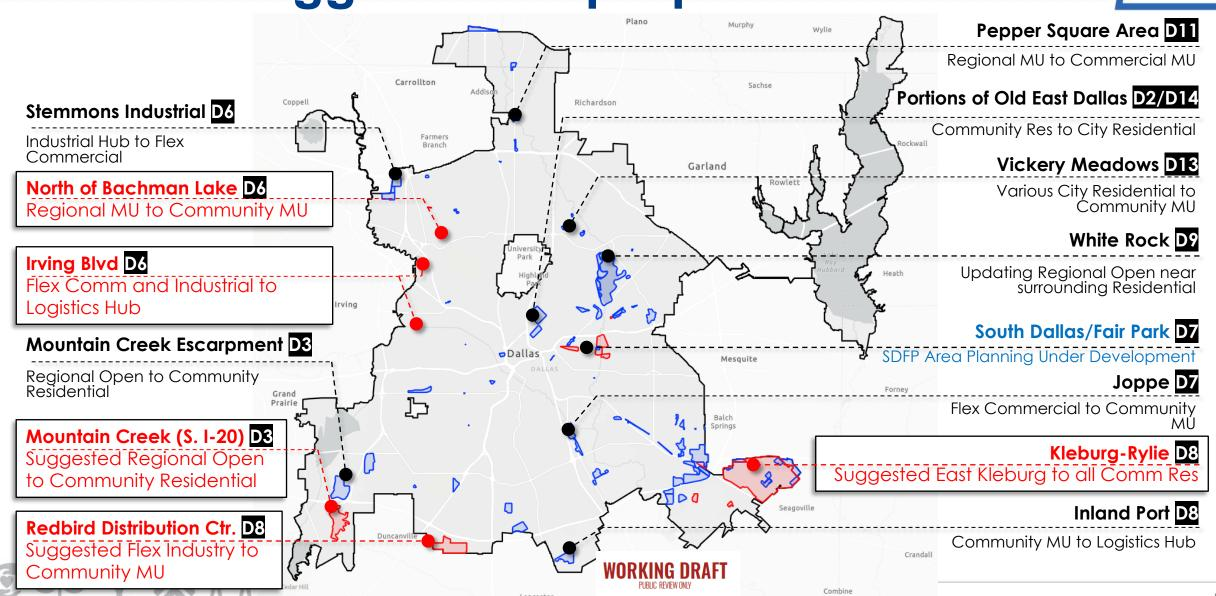


MAP REVIEW:
NOTABLE
SUGGESTED
MAP
UPDATES





Notable Suggested Map Updates

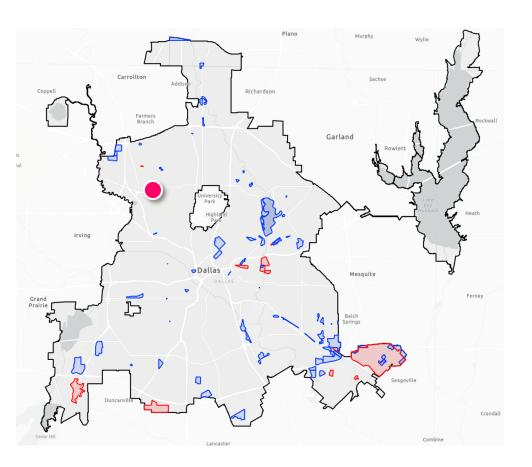


Key Placetype Map Updates



Bachman Lake: Suggested Regional MU to Community MU







PLACETYPE DESCRIPTIONS REVIEW (SWITCH TO PDF DOC)



WHAT'S NEXT?



CPC FwdDallas Review Schedule Revised March 21, 2024





	March		April			May			June
	Thur, Mar 21	Thur, Mar 28	Thur, Apr 4	Thur, Apr 11	Thur, Apr 18	Thur, May 2	Thur, May 9	Thur, May 16	TBD
Briefing	Approx 1 hr Schedule Discussion		Approx 1 hr Follow-up Discussion (if needed)			Approx 1 hr Follow-up Discussion (if needed)		Approx 1 hr Follow-up Discussion (if needed)	
Workshop Only		(9a-2p) Placetype Descrp.+ Map		(9a-2p) Implementation Plan + Other Doc Edits					
Public Hearing (Time Certain)					(6p-9p) Public Comments		(6p-9p) Public Comments		

Deliverable (Tentative)

Mar 29 - Revised Map

Apr 26 - CPC Rev Draft (Opt 1)

May 10 - CPC Rev Draft (Opt 2)





