

AGENDA:

Guiding Principles

Planning Process

What we have heard

Master Plan Update Recommendations

Community Park

Next Steps



LET'S MAKE BIGGER THINGS HAPPEN.

FAIR PARK FIRST: FOUR PILLARS

History

It is our duty to uphold and promote the historic integrity of Fair Park, a National Historic Landmark. We are diligent to preserve and build upon that rich legacy and create something meaningful for future generations.

Community

Community shows a deep appreciation for those directly impacted by the work being done, as well as sensitivity towards the wants, needs, and concerns of the surrounding South Dallas neighborhood and DFW metroplex.

Activation

Activation speaks to your mission to restore the energy of Fair Park outside of the State Fair and bring events year-round to the Fairgrounds.

Culture

Cultural institutions have always called Fair Park home. We are sensitive to the needs of existing institutions, but are looking to bring in more innovative partnership opportunities.











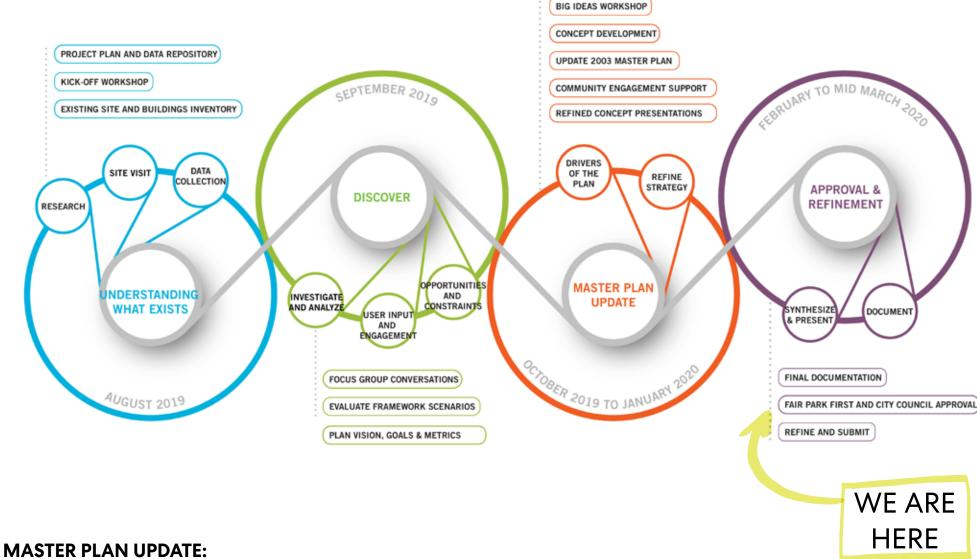
Guiding Principles

- Design, manage, and operate a holistic campus focused on influencing social and civic engagement.
- 2. Create a premier year-round destination.
- The concept and design of the 1936 Texas Centennial Exposition shall continue to guide the development of Fair Park.
- Recognize the inherent value of existing buildings, resident institutions, assets, and surrounding neighborhoods.
- Reflect the Four Pillars of Fair Park First in a manner that brings people of all backgrounds and incomes to the Fair Park Campus.
- 6. Welcome everyone and create opportunities for shared experiences.
- Reflect core recommendations of the 2014 Mayor's Task Force Report: Putting the Park Back in Fair Park.



Process and Schedule

Fair Park Master Plan Update



June 2020: Public Presentations

June 2020: Park Board and Council Approvals

June 2020: RFQ for Community Park Design

Process





Kick-Off Meetings

PURPOSE: Meet with users and stakeholders to collect

feedback, data, and information on use

DATE: 08.13.2019-08.15.2019

ATTENDEES: 12+ Meetings with over 25 individuals

Discovery Informational Open House

PURPOSE: Share progress and gain feedback and insight

into analysis work

DATE: 09.26.19

ATTENDEES: +/- 10 user group representatives

Big Ideas Informational Open House

PURPOSE: Upcoming meeting to share initial concepts and

big picture ideas to gain feedback and input

DATE: 11.20.19

ATTENDEES: 16+ attendees







DALLAS SUMMER MUSICALS

TEXAS DISCOVERY GARDENS

STATE FAIR OF TEXAS

IRISH FEST

EARTH X

FRIENDS OF FAIR PARK

DAR

AFRICAN AMERICAN MUSEUM

DOS EQUIS-LIVE NATION

SPECTRA

WRR RADIO

DALLAS HISTORICAL SOCIETY

DALLAS PARKS AND RECREATION

DALLAS PRIDE



Community Conversation Kick-Off

PURPOSE: Introduce Project Team and Collect Feedback

on priorities

DATE: 08.13.2019

ATTENDEES: 150+

Community Leader Community Park Discovery Workshop

PURPOSE: Engage Neighborhood Leaders in

Community Park Planning Process

DATE: 09.25.19

ATTENDEES: 14 leaders from Bertrand, Park Row/S. Blvd,

Dolphin Heights and Fair Park

Community Park Discovery Workshop

PURPOSE: Engage Fair Park and South Dallas Residents in

Community Park Planning Process

DATE: 10.14.19 ATTENDEES: 30+

Initial Concepts Community Conversation

PURPOSE: Presentation meeting to share initial concepts &

big picture ideas to gain feedback and input

DATE: 11.20.19

ATTENDEES: Over 110 attendees









Initial Concepts Community Conversation: Feedback from Meeting

"This is our community's ONLY family-friendly park and it has the infrastructure to be a safe haven daily, weekly for individuals and family. I'd like to see it become more livable."

"I like this plan"

"Bring down the fences, open it up. Learn lessons from Klyde Warren Park especially as a catalyst for economic development"

"Park option B – affordable healthy food trucks, designated relaxation area to help with mental health, trail with education of park plants"

> "Parks A, B, D – the more green space the better"

"D would bring more foot traffic to the existing family-friendly building (aquarium) but otherwise would be too limited in size, create parking and traffic issues.

A or B - yes!"

"Food options please – no more fried fast foods. Think healthy";

"Café"

"Sensory area"

"Dog Park"

Initial Concepts Community Conversation: Online Survey

- Survey asked questions about priorities based on master plan recommendations as well as preferences for Community Park locations
- 556 responses
- Provided in English and Spanish





Neighborhood Meetings (BRV and In The City for Good)

PURPOSE: Engage the 24 neighborhoods and schools adjacent to Fair Park to share information and gather feedback related to the master plan update and the Community Park plan.

Over 541 Participants at 24 events!

NEIGHBORHOOD ASSOCIATION MEETINGS SCHEDULE:

October 8: Park Row + South Boulevard Neighborhood Meeting

October 17: Mill City Community Meeting

October 24: St. Philips Community Meeting (cancelled due to inclement weather)

October 26: Queen City Neighborhood Association (cancelled due to inclement weather)

November 6: OM Roberts Elementary (Parents) November 7: Bertrand Neighborhood Association

November 12: Frazier - Zan Wesley Holmes Jr Outreach Center

November 16: Dolphin Heights Neighborhood

November 21: St. Phillip's School and Community Center Meeting November 23: Jubilee - East Dallas Church of Christ Feeding Event

November 26: Buckner Terrace Neighborhood

December 2: Owenwood Neighborhood Association

December 7 Colonial Hill Neighborhood Meeting

December 10 Wheatley Place Neighborhood Meeting

December 15 St. Luke's Concert (Owenwood)

December 17 Bonton Neighborhood Meeting (cancelled due to DISD public meeting)

December 17 South Dallas/Fair Park Coalition Meeting

December 18 Frazier Focus Group

December 19 Cedars Neighborhood Association

December 19 Christmas Dinner at Juanita Craft Recreation Center (Frazier and Mill City)

December 20 Noble Coyote Pop-Up (Expo Park) January 8 Noble Coyote Pop-Up (Expo Park)

January 14 Deep Ellum Neighborhood Association

February 4 Greater Dallas Planning Council February 5 CitySquare All-Staff Meeting

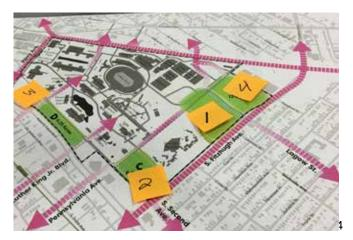
February 6 Fair Park Estates Neighborhood Meeting

February 18 Bonton Neighborhood Meeting

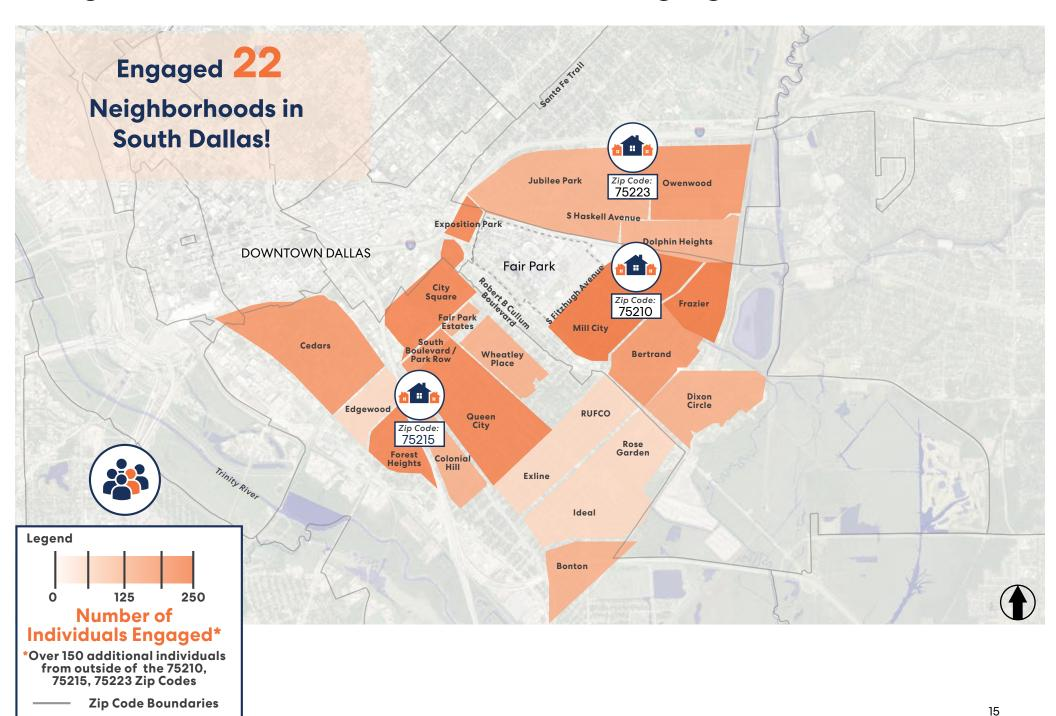








Neighborhoods and Individuals Engaged



Ongoing Conversation & Research

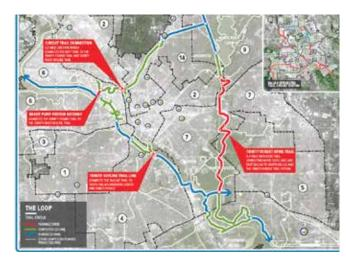
OTHERS

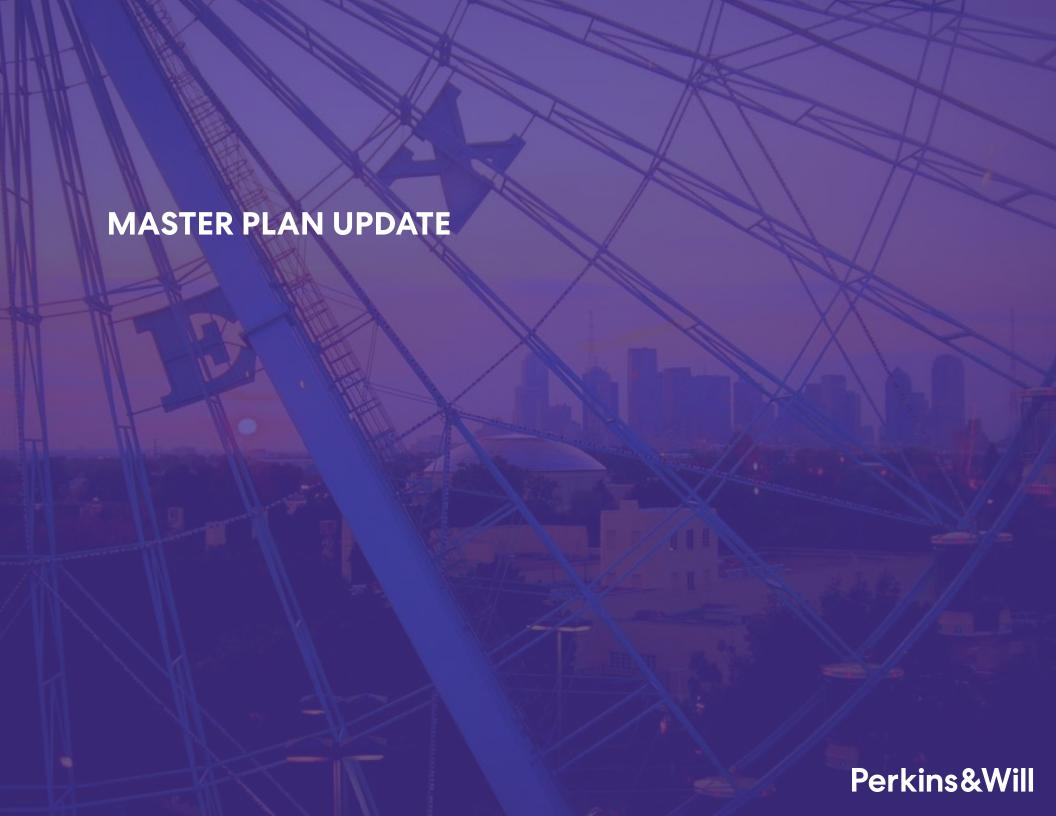
- "A NEW DALLAS" 1345/130
 Planning
- "THE LOOP" Dallas Trails and Connectivity
- Mill Creek Drainage Relief Tunnel Project
- · Preservation Dallas
- Landmark Commission
- Dallas Historical Society
- Dallas Park Board and Dallas Parks and Recreation
- · Dallas Pride
- DISD Schools
- Dallas Innovation Alliance
- Texas Trees Foundation
- Coalition for A New Dallas
- Southfair Community
 Development Corporation
- East Dallas Chamber of Commerce
- · Meadows Foundation
- Summerlee Foundation
- Communities Foundation of Texas
- SMU, Meadows School of the Arts
- Inspire Art Dallas

- Fair Park First
- BRV
- In the City For Good
- AIA/ADEX
- Greater Dallas Planning Council
- Dallas Black Chamber of Commerce
- DART
- City of Dallas Planning & Urban Design
- The Deep Ellum Foundation
- Texas Historical Commission
- Revitalize South Dallas Coalition
- Trinity Park Conservancy
- Big Thought
- · Hoblitzelle Foundation
- Texas Commission on the Arts
- OAC
- · City Manager's Office
- Visit Dallas
- TREC
- · The Dallas Citizens Council
- Trust for Public Land
- The Dallas Sports Commission
- TTIA
- Dallas Council Members and Appointees

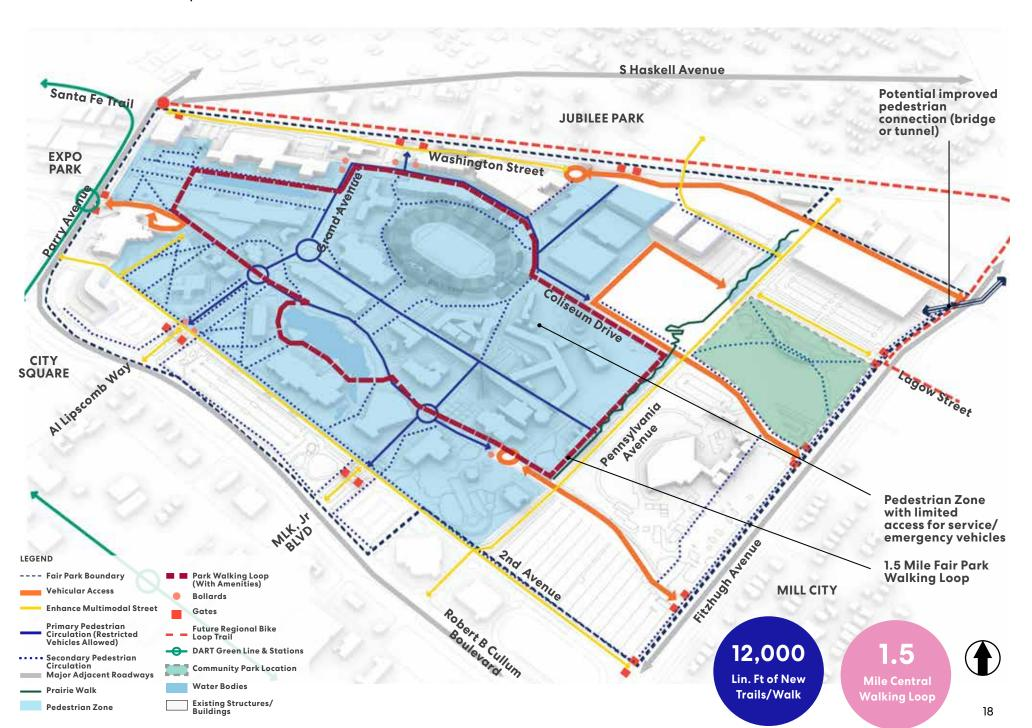








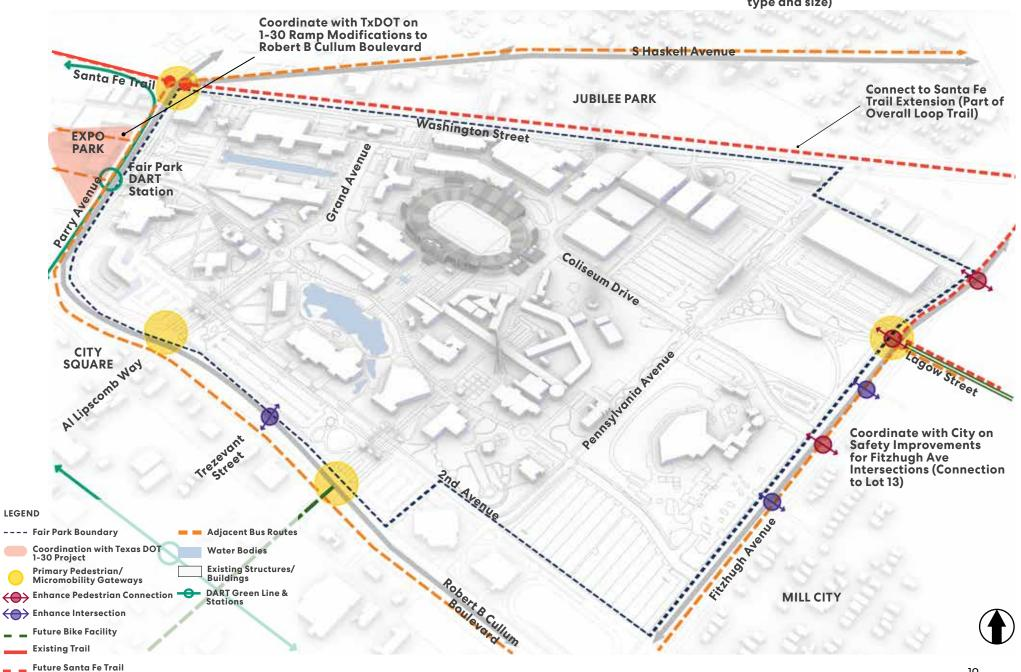
Access and Circulation



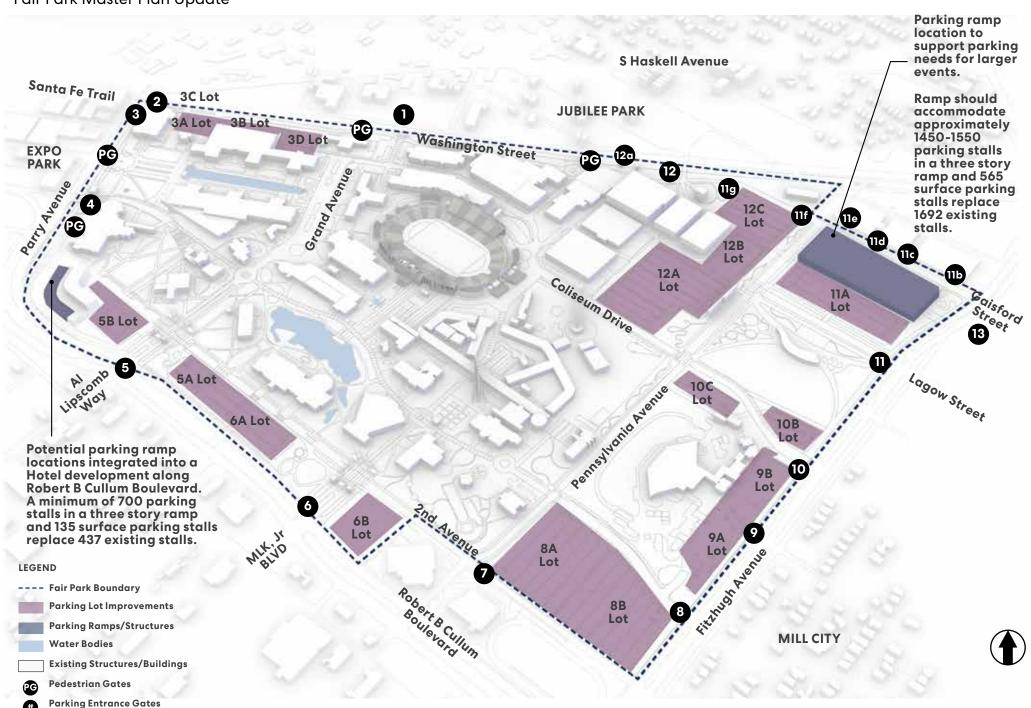
Transit and Mobility

Fair Park Master Plan Update

Consider event-specific Transportation Network Company (TNC) pickup/drop-off coordination (TNC zones will vary by event type and size)



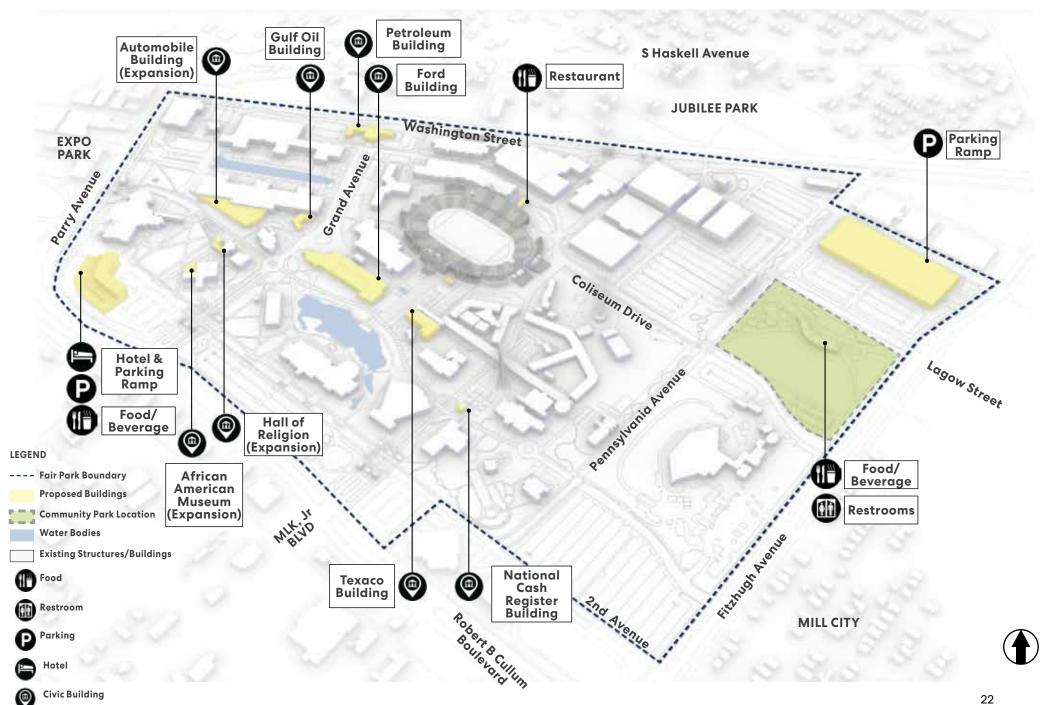
Parking Improvements



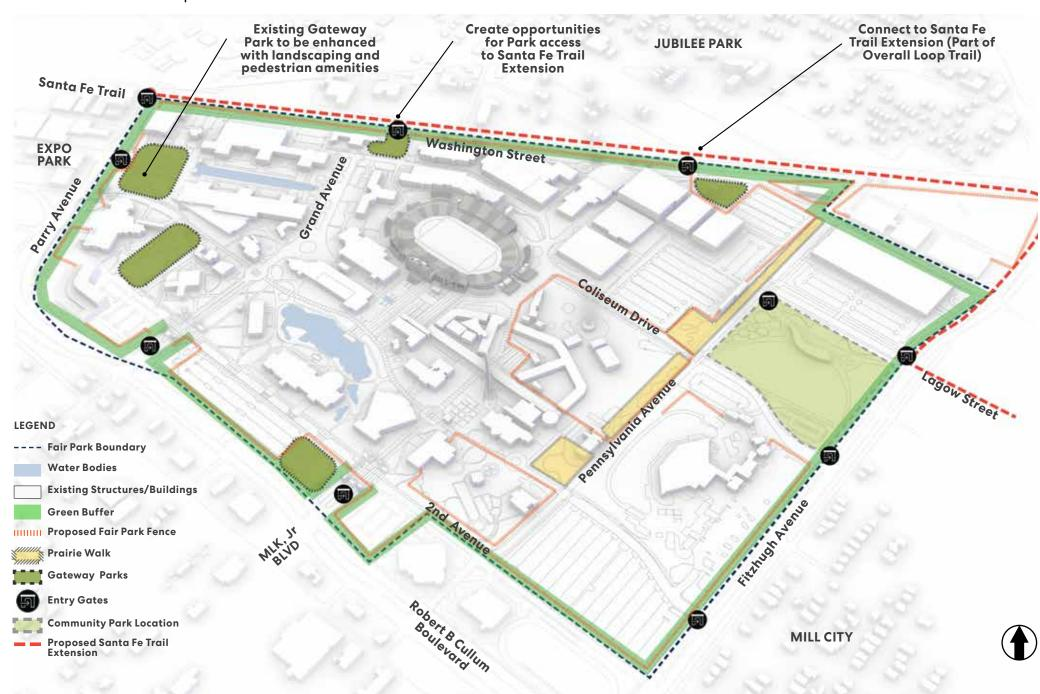
Blue Green Infrastructure



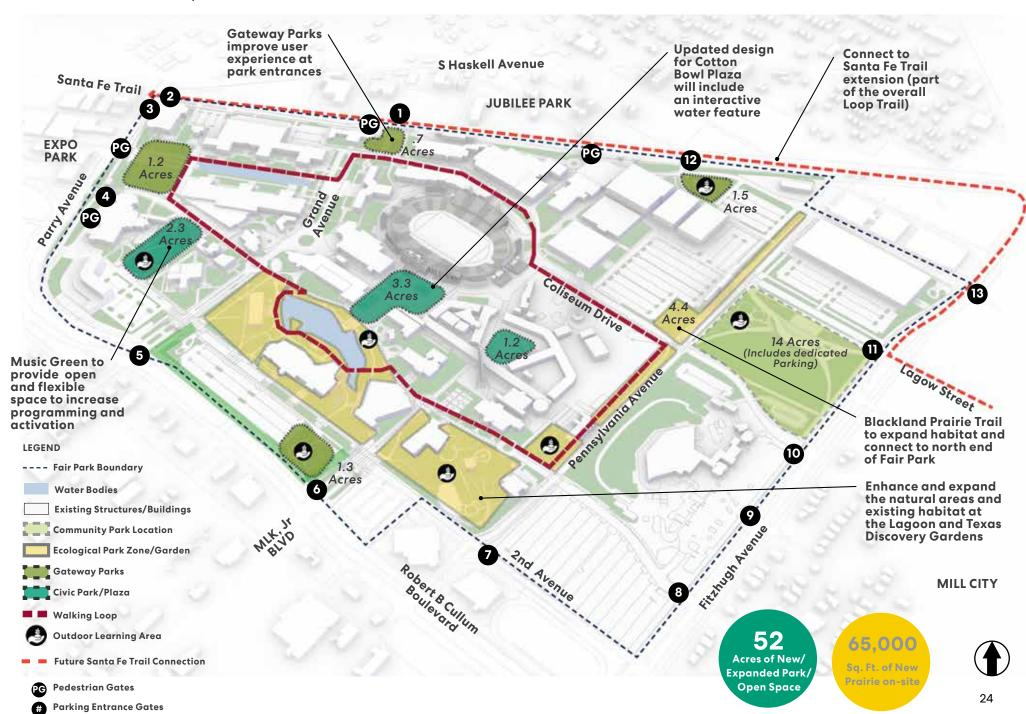
Proposed Buildings



Park Edges



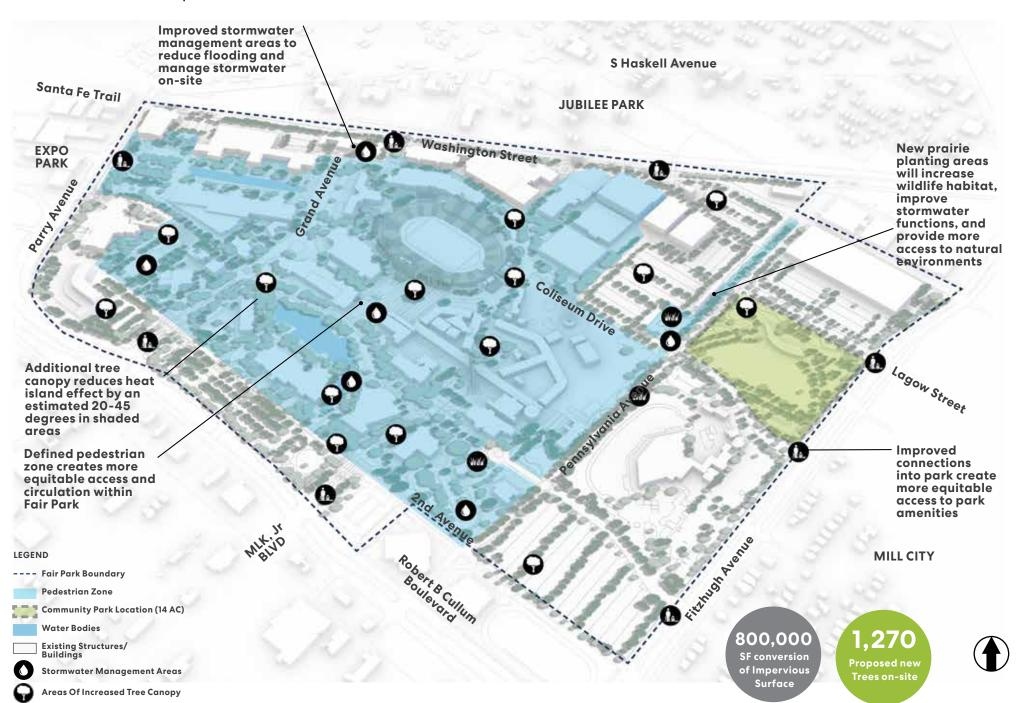
Parks and Open Spaces



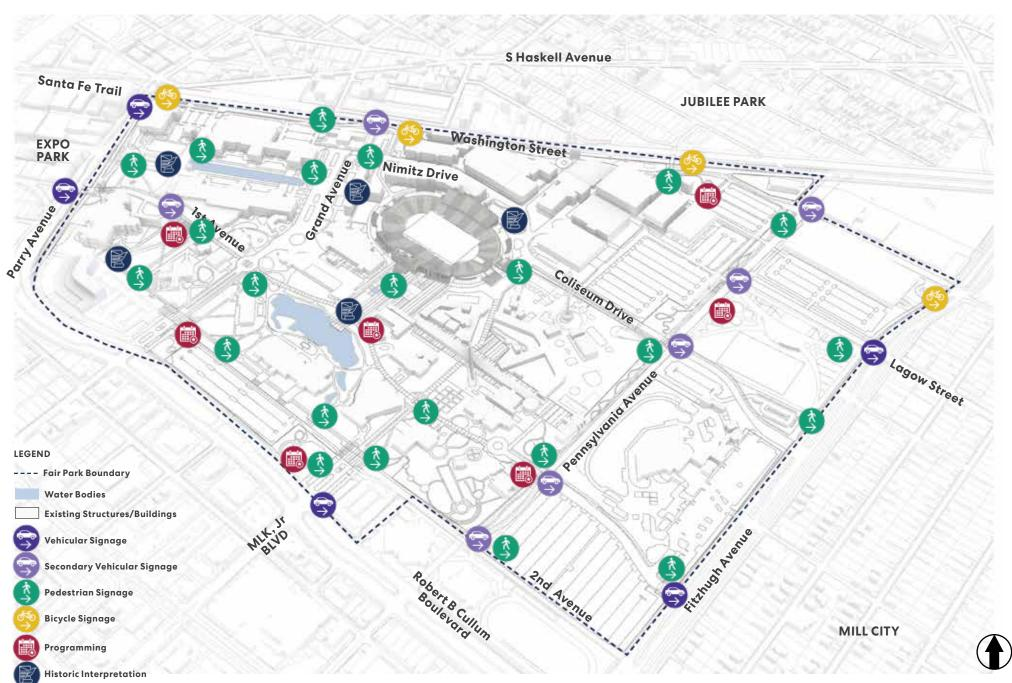
Park Resilience

Fair Park Master Plan Update

Improved Pedestrian Access



Park Wayfinding and Signage



LightingFair Park Master Plan Update





Master Plan Update Project Areas



Museum Area



Museum Area: Music Green

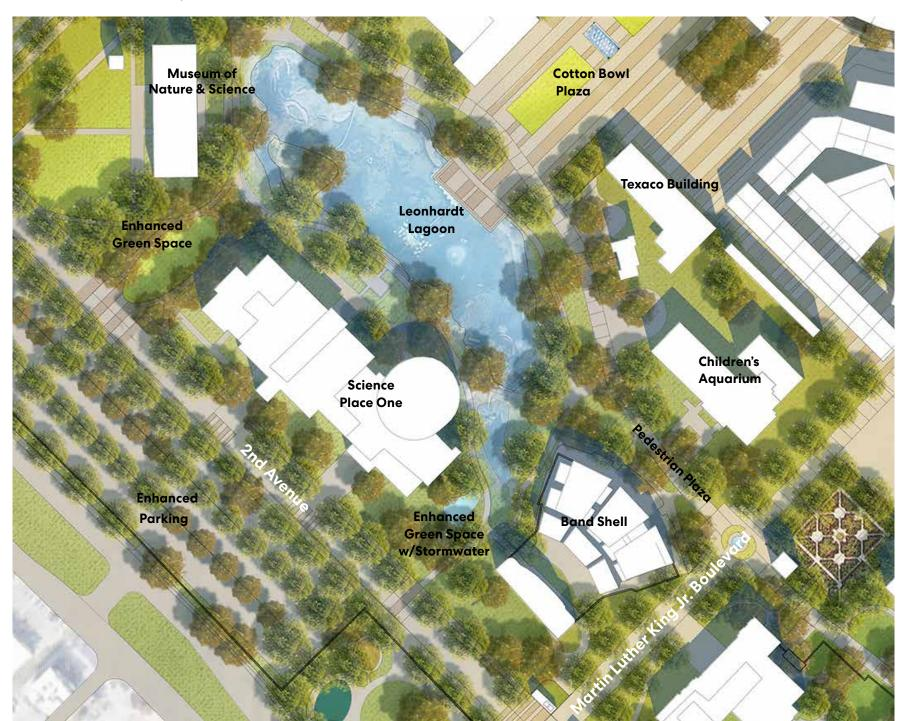




Music Green



Museum Area: Lagoon and Cotton Bowl Plaza






Museum Area: MLK Gateway Park



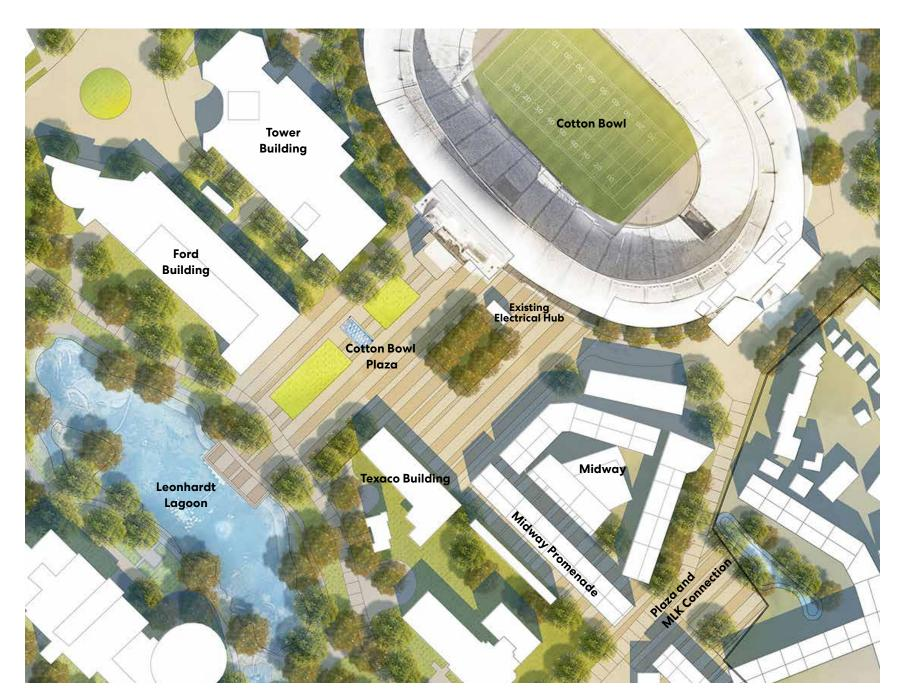
MLK Gateway Park Fair Park Master Plan Update



Festival Area



Festival Area: Cotton Bowl Plaza





Festival Area: Cotton Bowl Plaza





Esplanade Area Fair Park Master Plan Update



Esplanade Area Recommendations



Agrarian Area Fair Park Master Plan Update



Agrarian Area Recommendations



Community Park Area Fair Park Master Plan Update



Community Engagement - The Community Park

Fair Park Master Plan Update

Over 858 conversations in three community workshops and twenty four neighborhood meetings

Top desired park programs include:

splash pad, picnic shelter, accessible play. performance stage. game tables,

& WiFi

Top park location votegetters for park site is "B"

see park map to the right for park locations





15.71%

65.42%

.09%

14.21%

4.58%

- Votes tally based on individual table groups at meetings completed so for in the process; additional meetings
- · Several groups voted to combine lots A and B (points were split between the two)
- One group voted to include the Music Green with Lot D (points allocated to Site D)

"...would like to

have a park that is



NEIGHBORHOOD PARK COMMUNITY WORKSHOP #T **SEPTEMBER 25, 2019**













NEIGHBORHOOD ASSOCIATION MEETING





NEIGHBORHOOD ASSOCIATION MEETING



NEIGHBORHOOD ASSOCIATION MEETING



NEIGHBORHOOD ASSOCIATION MEETING



"post on multiple social

media sites to spread the

word better to make more

appreciate the fact that the eedback is being listened to

NEIGHBORHOOD ASSOCIATION MEETINGS SCHEDULE:

October 8: Park Row + South Boulevard Neighborhood

October 17: Mill City Community Meeting

October 24: St. Philips Community Meeting (cancelled due to inclement weather)

October 26: Queen City Neighborhood Association (cancelled due to inclement weather)

November 6: OM Roberts Elementary (Parents)

November 7: Bertrand Neighborhood Association

November 12: Frazier - Zan Wesley Holmes Jr Outreach Center

November 23: Jubilee Feeding Event

December 2: Owenwood

December 7 Colonial Hill Neighborhood Meeting December 10 Wheatley Place Neighborhood Meeting

December 15 St. Luke's Concert (Owenwood)

December 17 Bonton Neighborhood Meeting (cancelled

due to DISD public meeting)

December 17 South Dallas/Fair Park Coalition Meeting

December 18 Frazier Focus Group

December 19 Cedars Neighborhood Association

December 19 Christmas Dinner at Juanita Craft Recreation Center (Frazier and Mill City) December 20 Noble Coyote Pop-Up (Expo Park) January 8 Noble Coyote Pop-Up (Expo Park) January 14 Deep Ellum Neighborhood Association Feburary 4 Greater Dallas Planning Council Feburary 5 CitySquare All-Staff Meeting Feburary 6 Fair Park Estates Neighborhood Meeting Feburary 18 Bonton Neighborhood Meeting

Potential Community Park Programming

Fair Park Master Plan Update



Additional Desired Programming: Dog Park, Fitness Trail, Food and Beverage, Restrooms, Tot Lot

Community Park Design Principles

Fair Park Master Plan Update

LOCATION:

- Community Park preferred location needs to allow for 365 day/year access (outside of the "pay" fence during the State Fair of Texas)
- Location should create a new activity anchor/node within Fair Park to draw more people to the park on a daily basis
- · Location should energize portions of Fair Park that are currently underutilized
- Park should bring green space to portions of Fair Park that are currently lacking green space
- Community Park should complement and enhance other green spaces and connections being developed as part of the Master Plan Update
- Community Park needs to be located close to the adjacent residential neighborhoods to allow for easy access
- · Community Park should be located in close to proximity to dedicated public parking
- Multi-modal connectivity to the Park should be accessible and attractive
- Entry to Park should provide for safe and welcoming access
- Park should complement and enhance other institutions on site to the extent possible
- To the extent that the Community Park removes parking for other site institutional uses or events, the parking that is removed will need to be mitigated
- Park should complement and work together with other improvements included in the Master Plan
 Update

PROGRAMMING:

- Community Park needs to provide daily programming and activation to ensure diversity in use and users (neighborhood/City residents to children/adults/seniors)
- Park should be designed to allow for flexible programming, pop-up events and neighborhood activities to support a wide variety of different user groups
- Programming should extend the use of the Park to create a safe environment all day/night and throughout the year
- Community Park should meet the recreational and leisure needs of the surrounding community

DESIGN:

- Community Park needs to be a sized appropriately to accommodate the desired program elements of the park (playgrounds, flex lawn/field, performance venue/area, naturalized areas, picnic shelter(s), walking trail/loop, game tables, splash pad, dog park, restrooms and food/beverage)
- · Community Park should be appropriately sized to feel active, vibrant, and inhabited
- Park program elements need to create synergy between uses/activities
- Park needs to meet (and/or exceed) any City of Dallas requirements for neighborhood parks and regulatory requirements for stormwater, lighting, etc.
- Community Park should be designed to improve quality and quantity of tree canopy coverage and stormwater/naturalized areas
- Park needs enhanced park "edges" to improve pedestrian experience and create a "welcoming" environment
- Park design should reinforce the desired values and characteristics of the residents of adjacent neighborhoods to create an authentic City of Dallas experience. (area should be most attractive to East and South Dallas but should not ignore capability to be Citywide and regional draw this is necessary for daily use and philanthropy).

Community Park Decision Matrix

Fair Park Master Plan Update

Selection Criteria	Park Site A	Park Site B	Park Site C	Park Site D	Other Park Site
(Points 5-yes definitely, 4 - yes somewhat, 3 - somewhat, 2 - mayb Park creates enhanced park "edges" to	e, 1 - very little, 0 -no)				
	4	5	3	3	
improve pedestrian experience and create a	4	5	3	3	
"welcoming" environment					
Park located near adjacent residential	4	5	2	3	
neighborhoods to allow for easy access					
Park located near area of greatest needs	_	_	_	_	
(underserved neighborhoods with large	4	5	2	3	
density of housing)					
Park location allows for flexible programming,					
pop-up events and neighborhood activities to	4	4	2	3	
support a wide variety of different user					
groups					
Park location will receive highest intensity of					
use (located near neighborhoods with high	4	5	2	3	
populations of school aged children)					
Park location provides for safe and welcoming	3	4	3	4	
access to the Park					
Park location will reinforce the desired values					
and characteristics of the residents of	3	5	3	4	
adjacent neighborhoods to create an					
authentic City of Dallas experience					
Park location to improve the recreational and					
leisure needs of the surrounding community	4	5	3	4	
icisure needs of the surrounding confindinty					
Park brings (surface) porosity to area of Fair					
Park with greatest current extent of	4	5	2	0	
impervious surface					
·					
Immediate adjacency to Santa Fe trail	5	5	3	0	
extension					
Location allows for 365 day/year access	4	5	4	2	
Location creates a new activity anchor/node	_	_	_	_	
within Fair Park to draw more people to the	3	5	2	0	
park on a daily basis					
Location should be in close proximity to	5	5	3	2	
ample dedicated public parking			_	_	
Location should complement and enhance					
other institutions on site to the extent	2	3	1	5	
possible					
Location should complement other master	2	2	2	2	
plan improvements	3	3	2	3	
Location should be in close proximity to other					
park amenities	0	1	2	3	
para amendes					
Location should be close to accessible transit	0	0	1	3	
<u></u>					
Park size accommodates the desired program	4	5	3	1	
elements of the park		-	-		
Park sized to feel active, vibrant, and	4	5	2	2	
inhabited		,			
Park size allows synergy between	2		_	_	
uses/program/activities	3	4	2	2	
Park size allows it to meet (and/or exceed)					
any City of Dallas requirements for	4	5	3	2	
neighborhood parks					
Park size allows it to meet (and/or exceed)		-		_	
stormwater regulatory requirements	5	5	4	3	
Park size will allow for improved quality and					
quantity of tree canopy coverage	4	5	3	2	
ENGAGEMENT	16%	65%	0%	14%	5%
Preferred Park location based on pubic input	10/0	03/0	070	1+/0	3/0
(points based on percentage of preference out	16	65	0	14	5
of 100 total points)	10	0.5		14	,
or for foral boluts)					

FINAL POINTS 96 164 57 71 5

48

Community Park



Community Park

Fair Park Master Plan Update



The rendering represents a Community Park concept that was developed based on community input. A final Community Park design will be developed in a separate design process.

Community Park

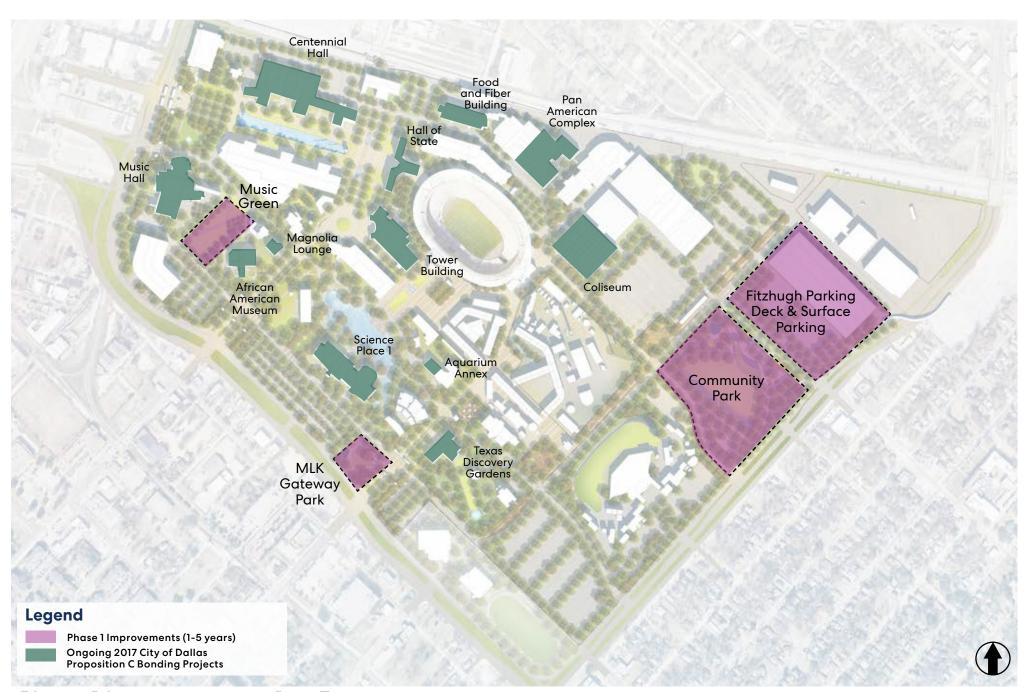
Fair Park Master Plan Update



The rendering represents a Community Park concept that was developed based on community input. A final Community Park design will be developed in a separate design process.



Master Plan Update: Preliminary Phasing



Master Plan Update: Preliminary Phasing

