



2018 City of Dallas DirectionFinder® Survey

Appendix B – GIS Maps by Council District

Submitted to

The City of Dallas, TX



725 W. Frontier Circle
Olathe, KS 66061
(913) 829- 1215
April 2018



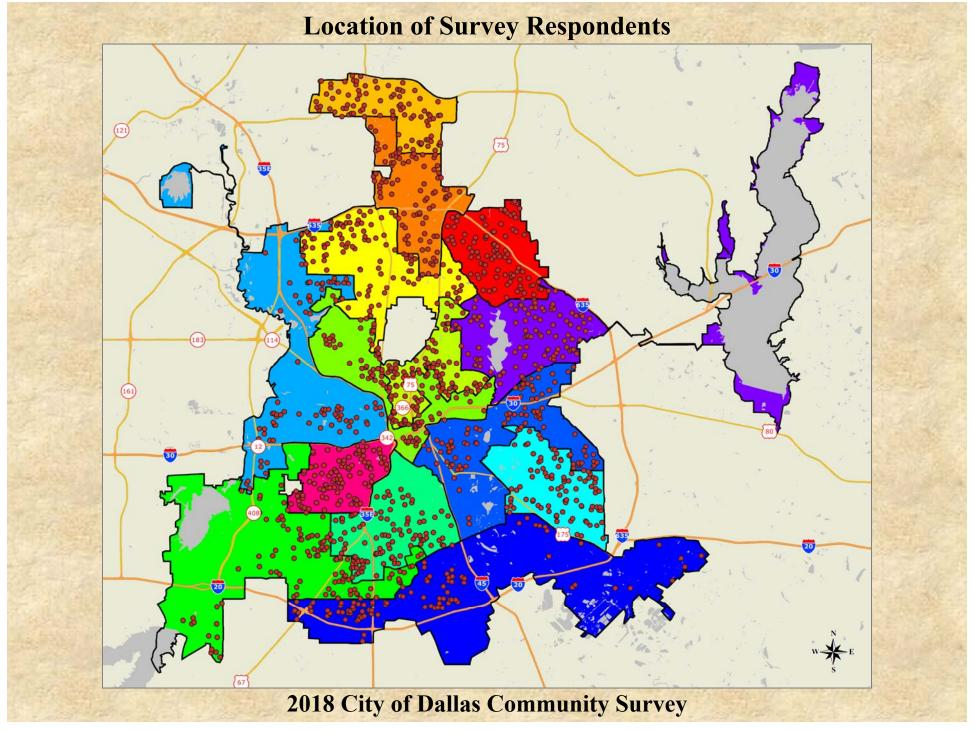
Interpreting the Maps

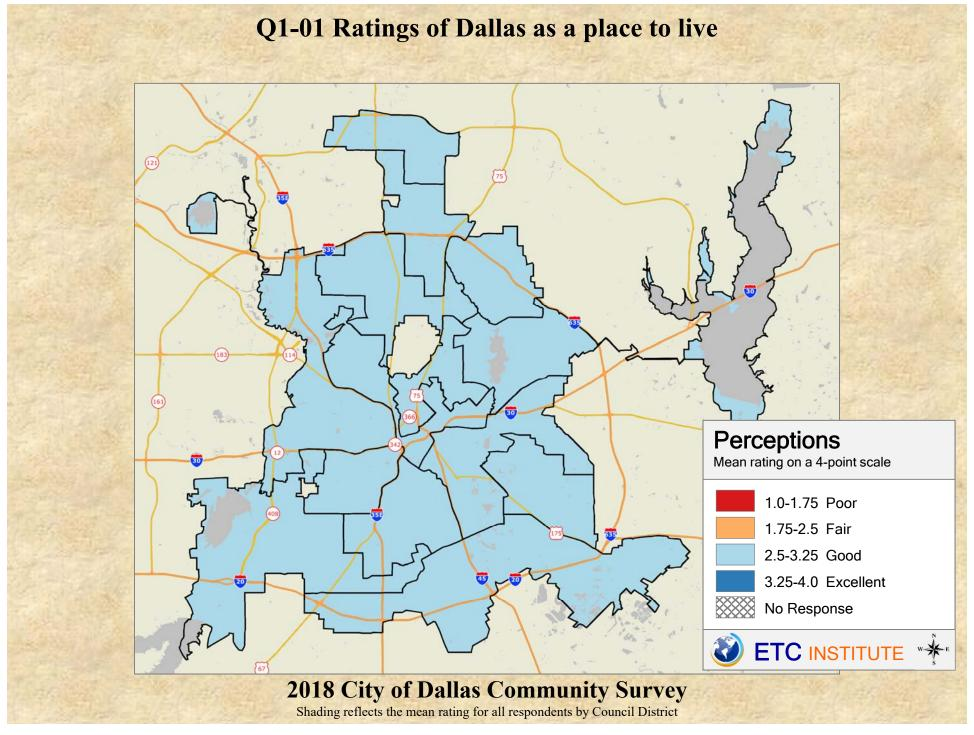
The maps on the following pages show the mean ratings for several questions on the survey by Council District. If all areas on a map are the same color, then residents generally feel the same about that issue regardless of the location of their home.

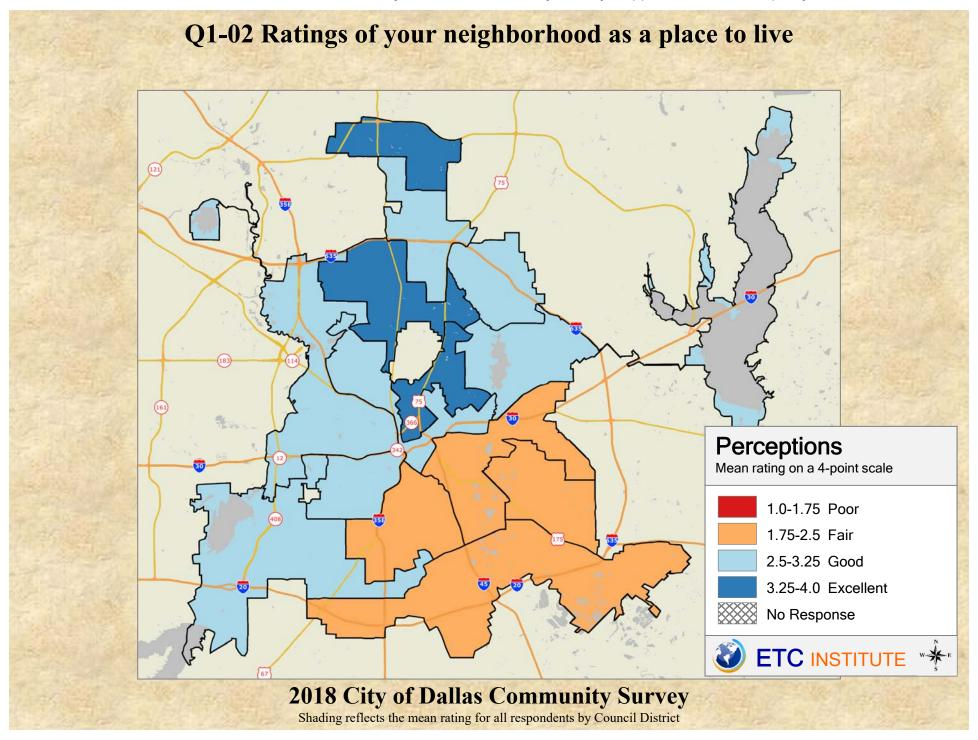
When reading the maps, please use the following color scheme as a guide:

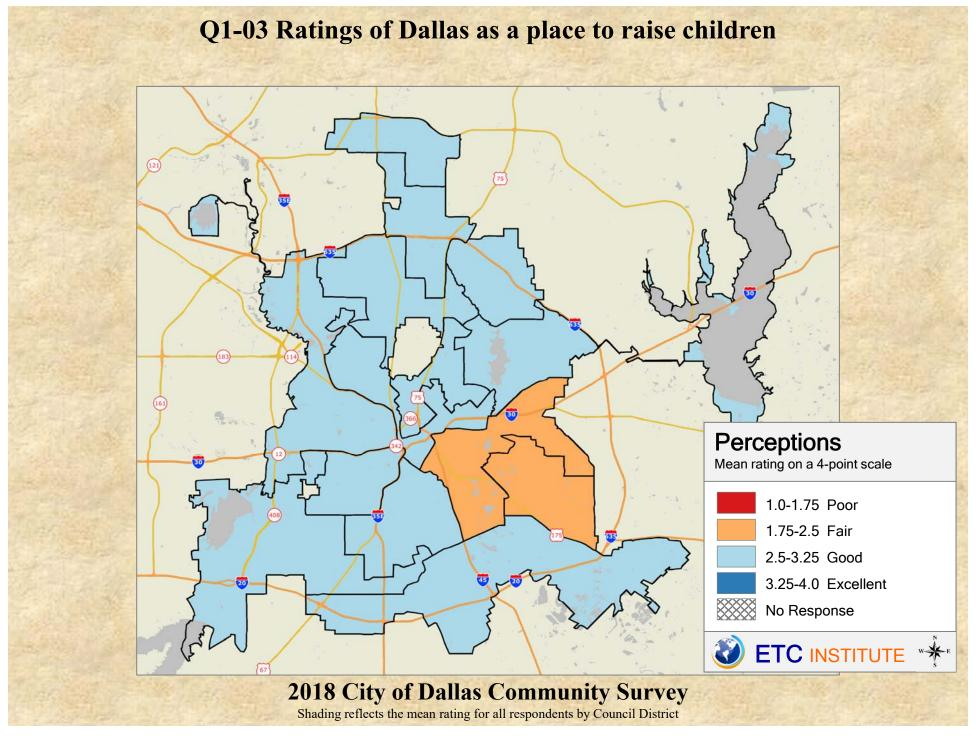
- DARK/LIGHT BLUE shades indicate <u>POSITIVE</u> ratings. Shades of blue generally indicate satisfaction with a service, ratings of "excellent" or "good" and ratings of "very safe" or "safe."
- OFF-WHITE shades indicate <u>NEUTRAL</u> ratings. Shades of neutral generally indicate that residents thought the quality of service delivery is adequate.
- ORANGE/RED shades indicate <u>NEGATIVE</u> ratings. Shades of orange/red generally indicate dissatisfaction with a service, ratings of "below average" or "poor" and ratings of "unsafe" or "very unsafe."

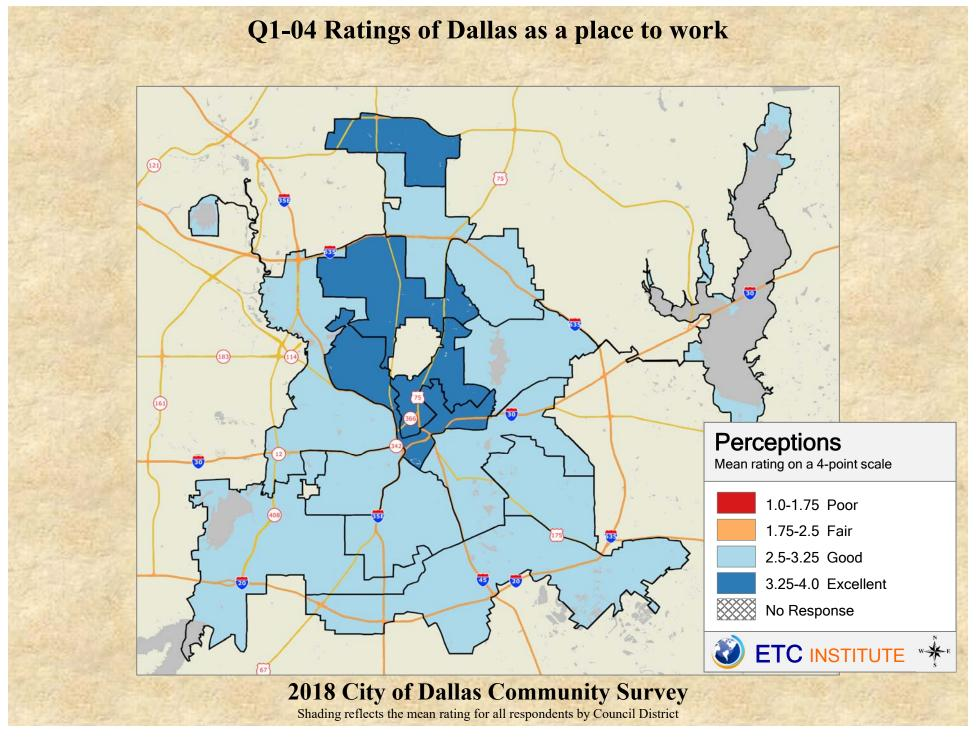
Source: ETC Institute (2018) B - 1

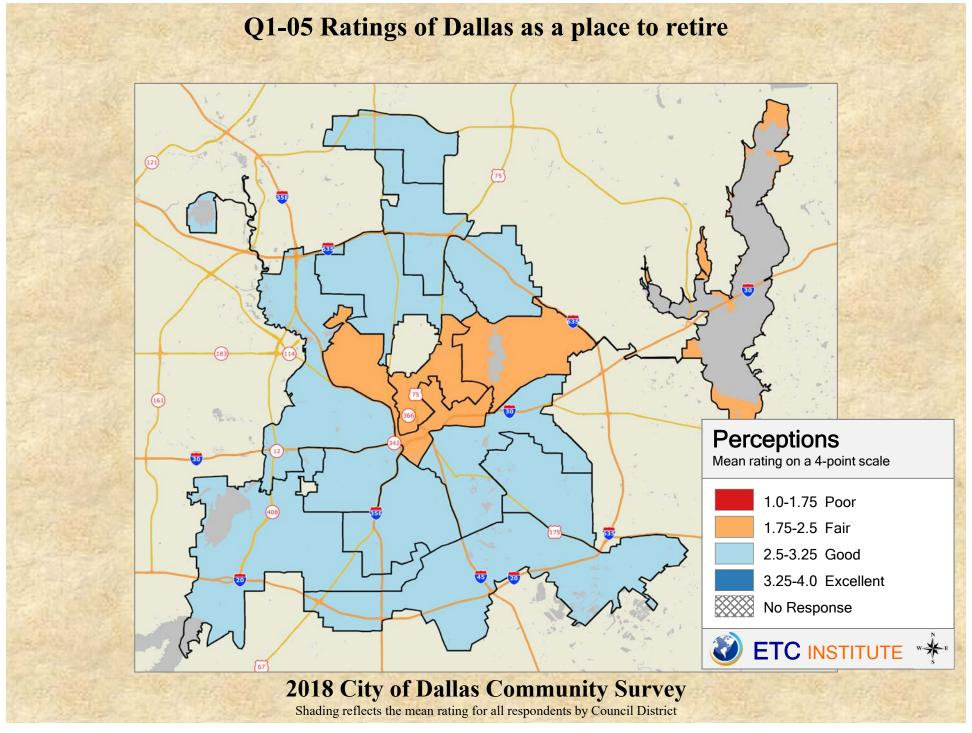


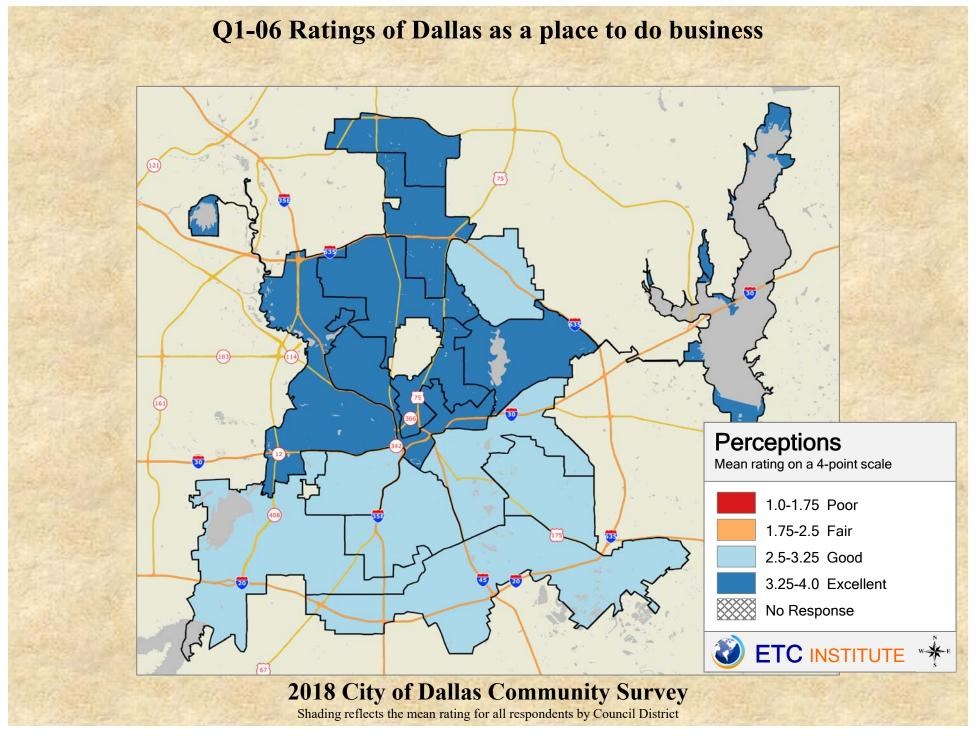


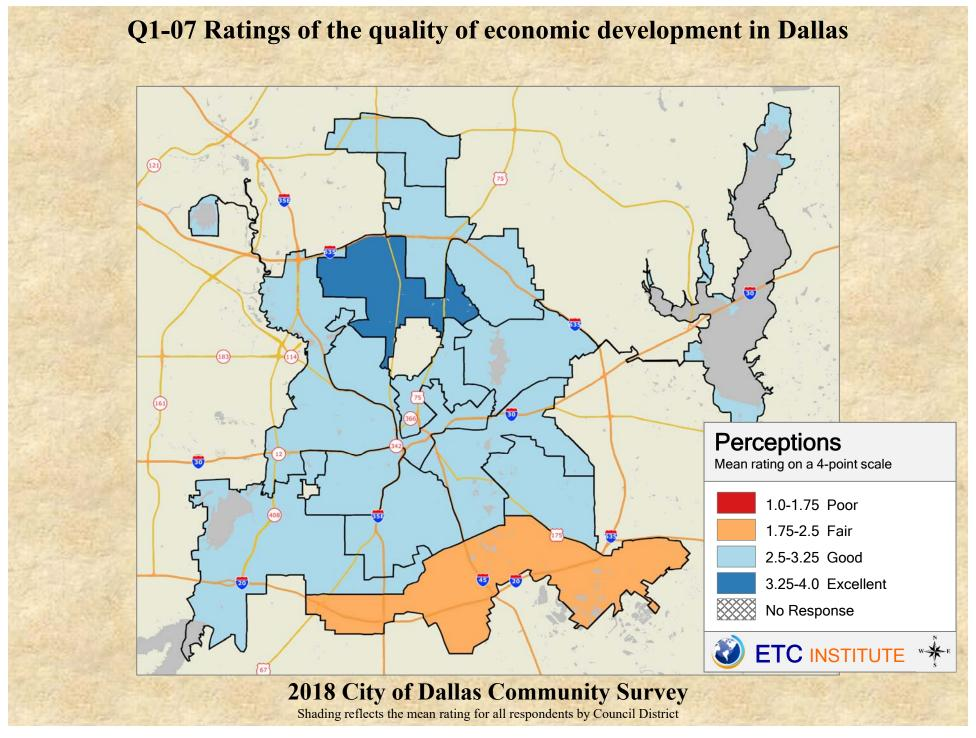


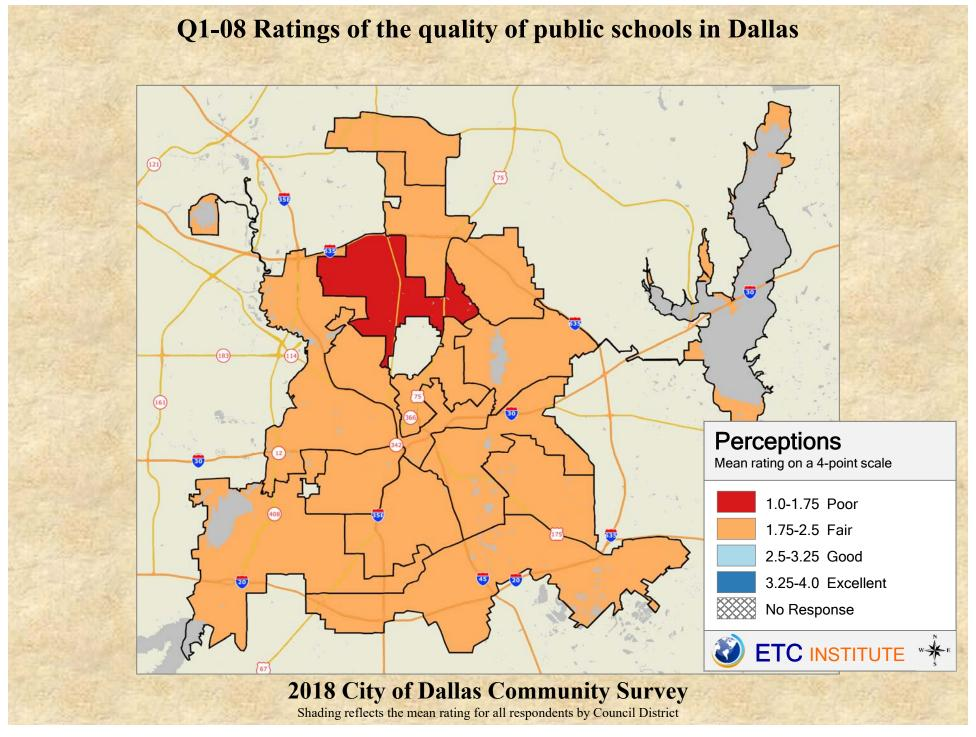


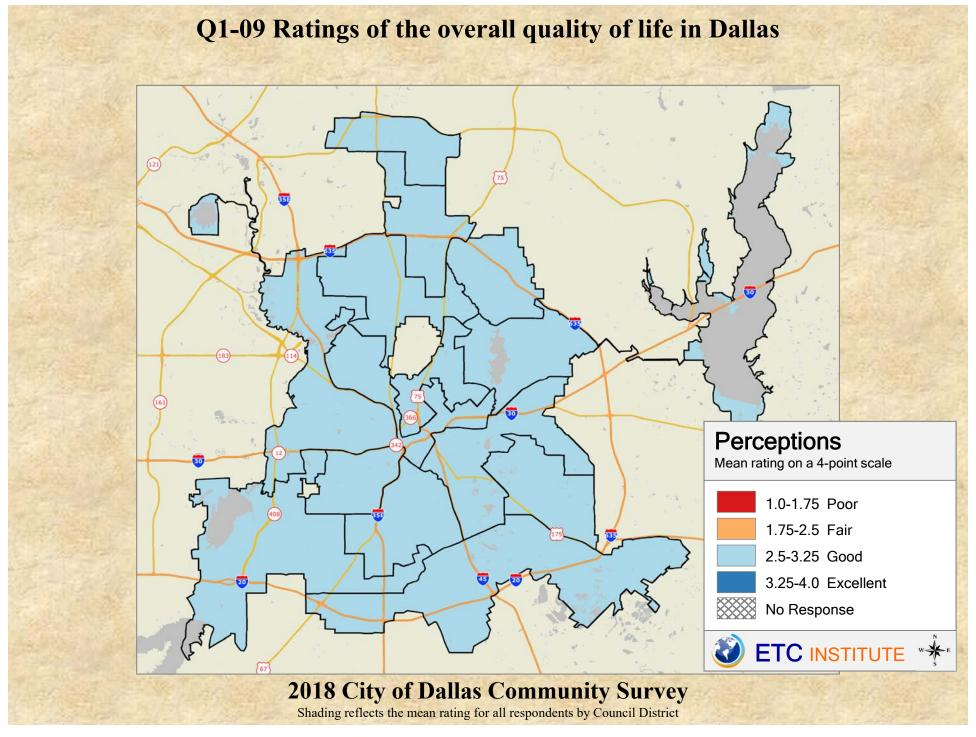


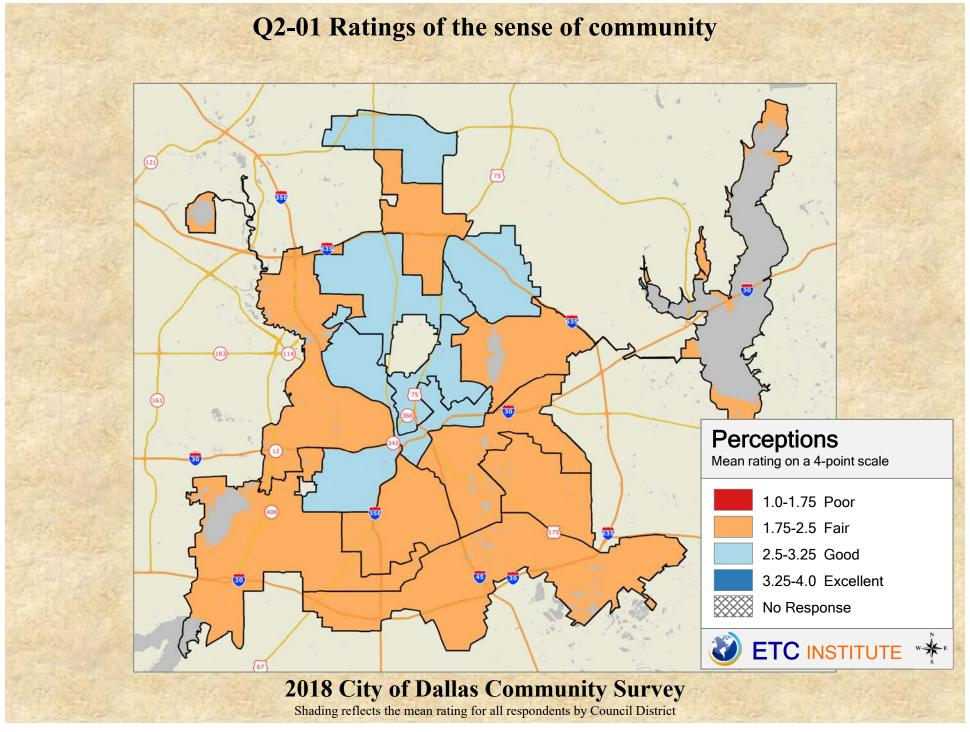


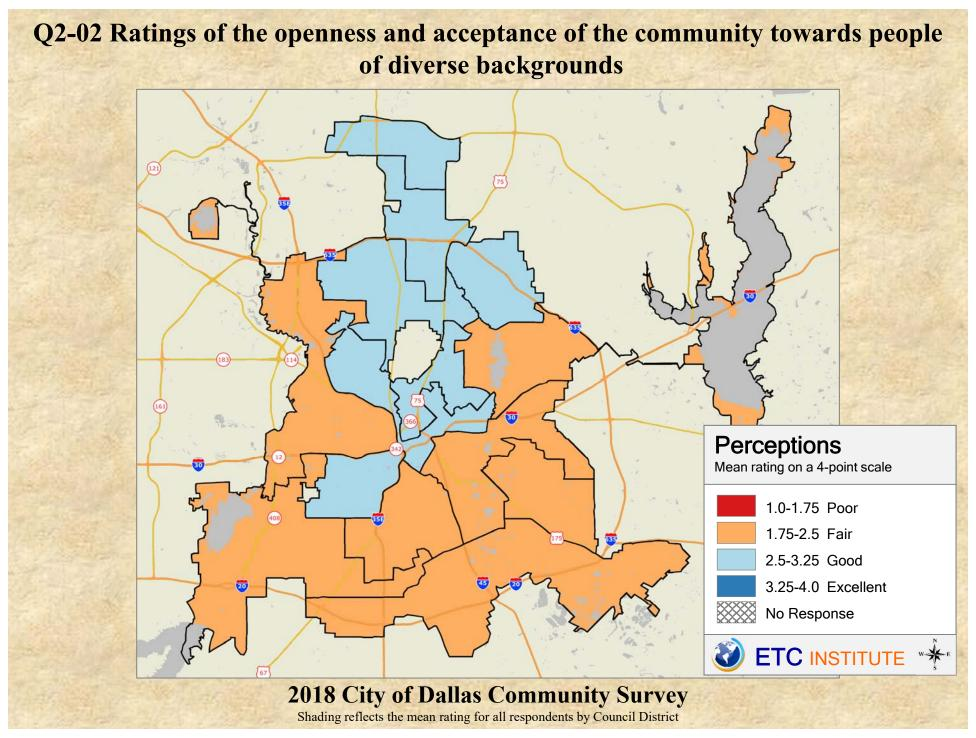




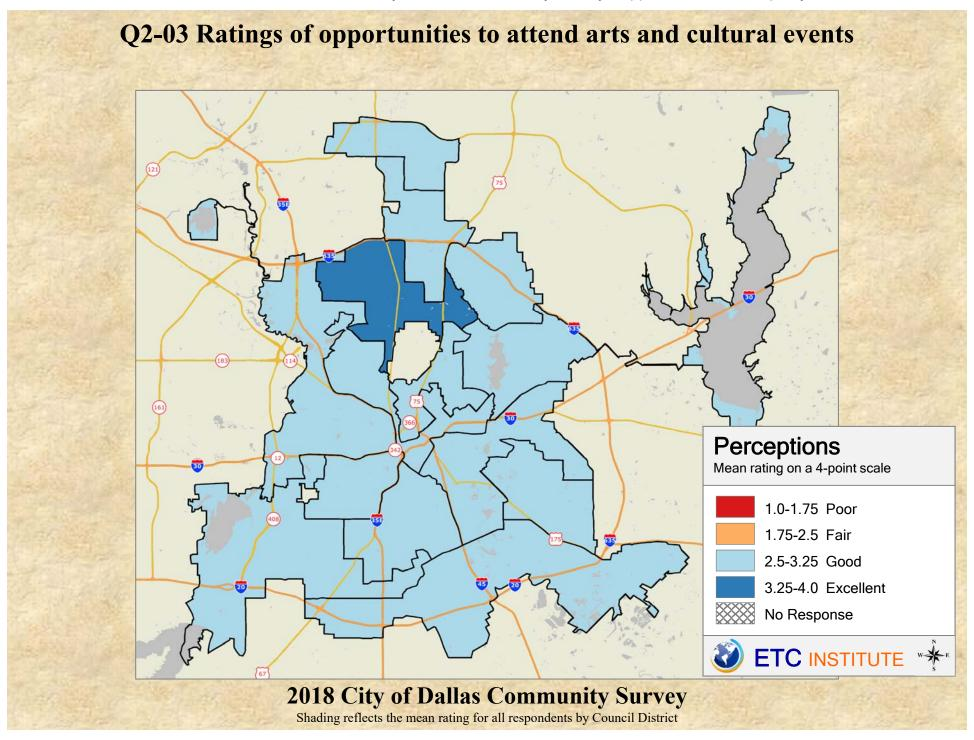


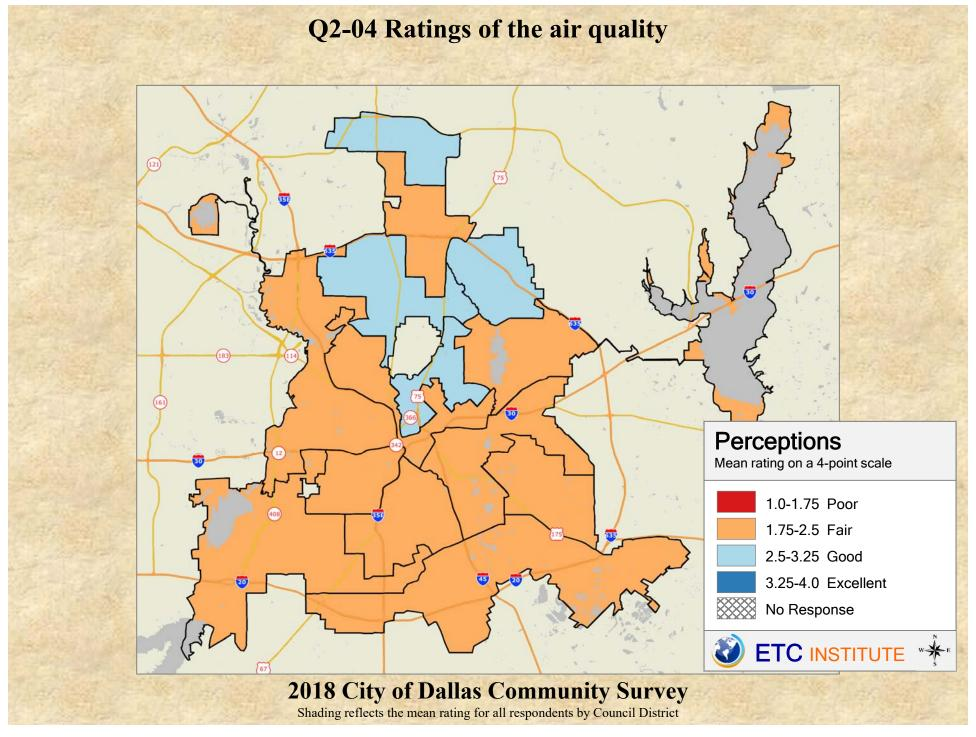


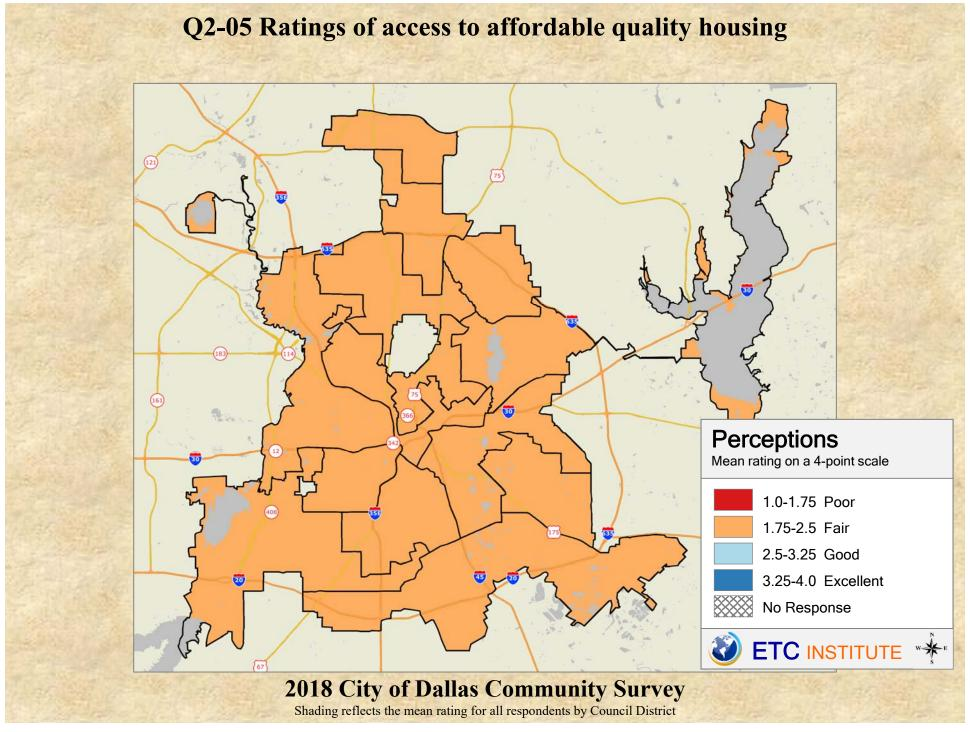


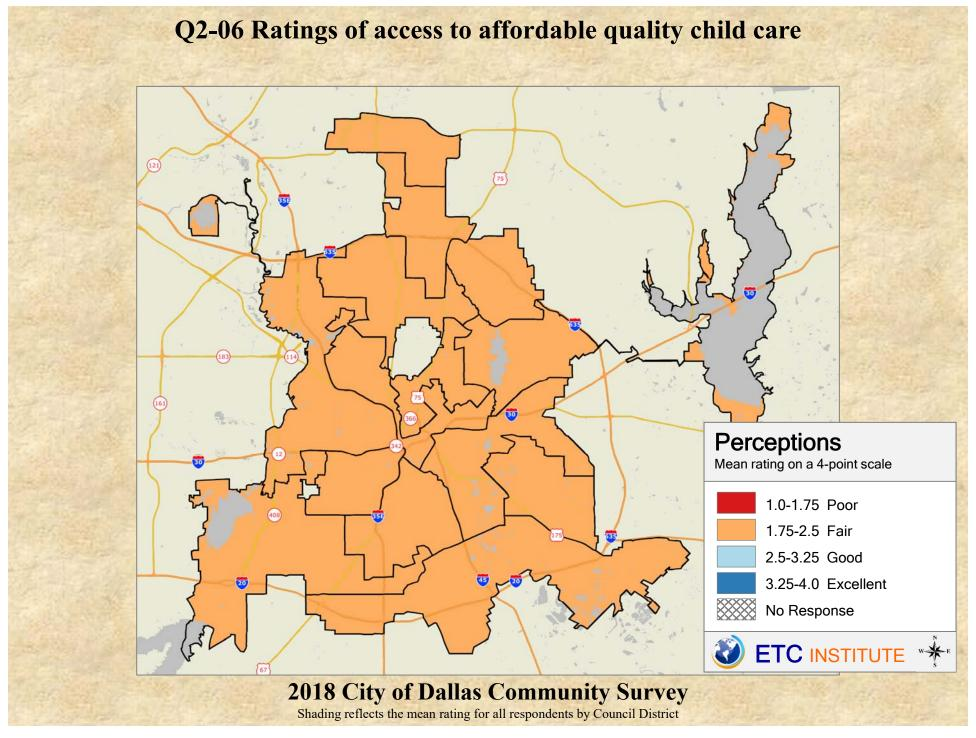


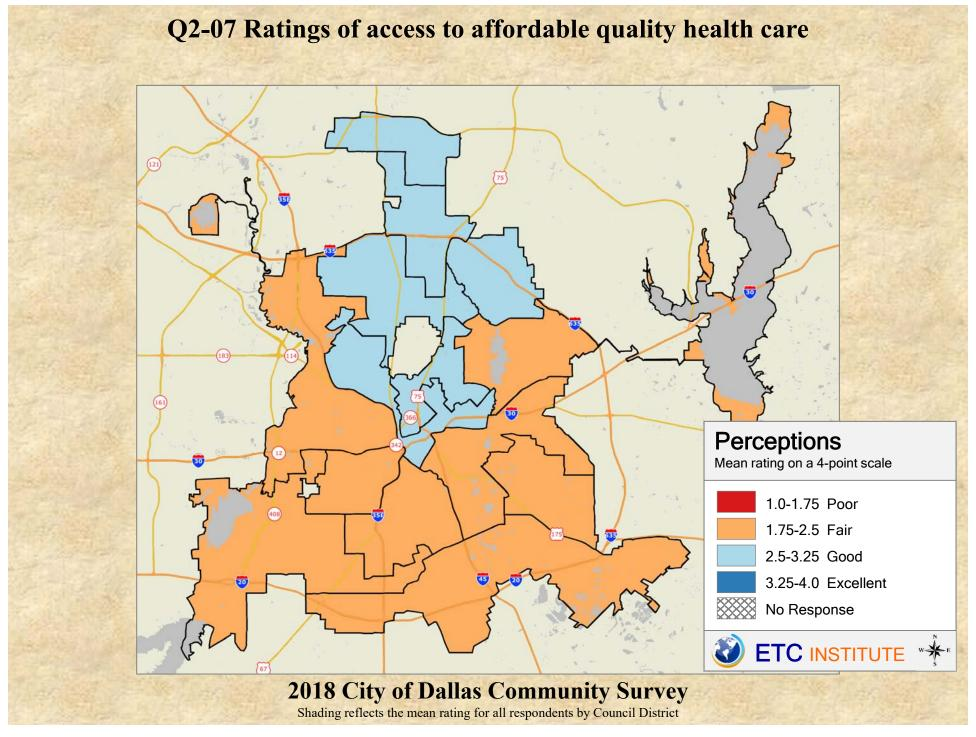
Source: ETC Institute (2018)

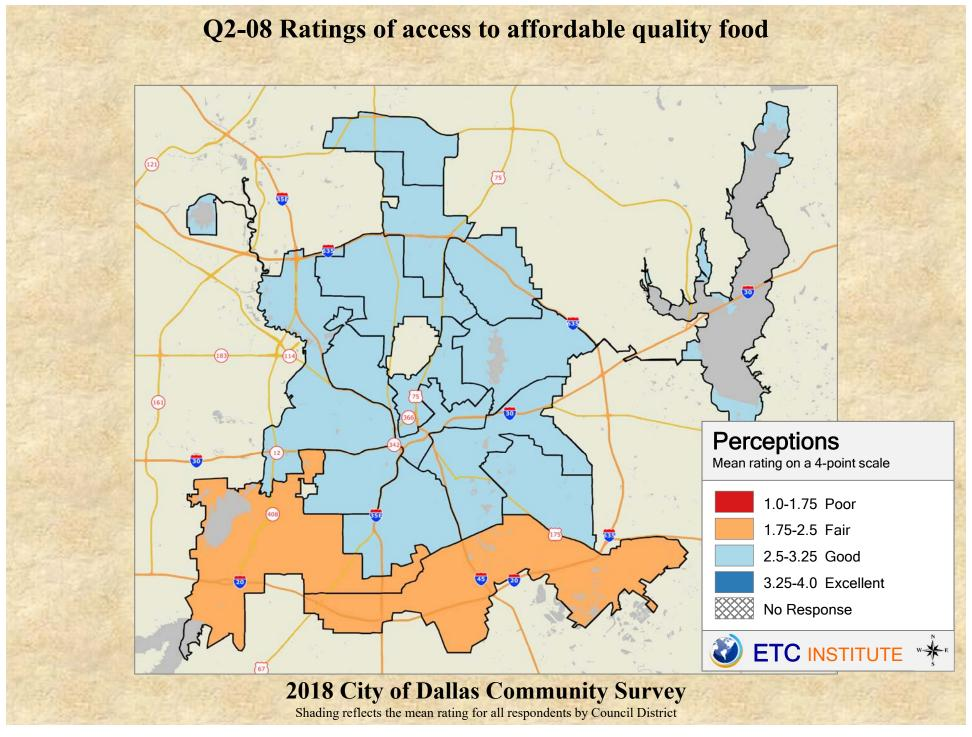


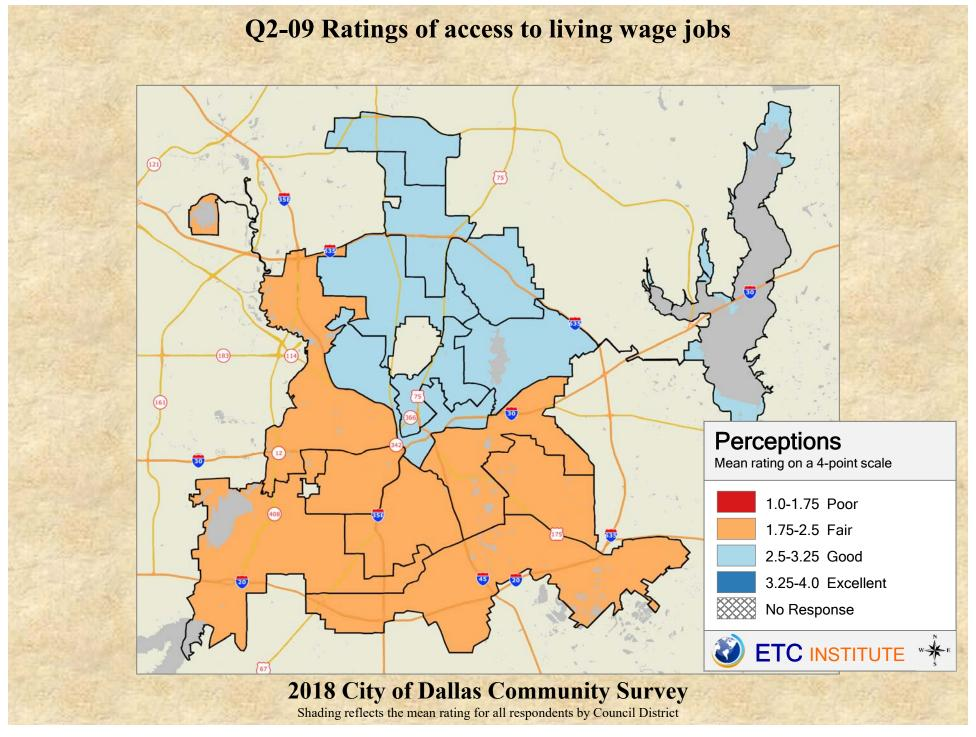


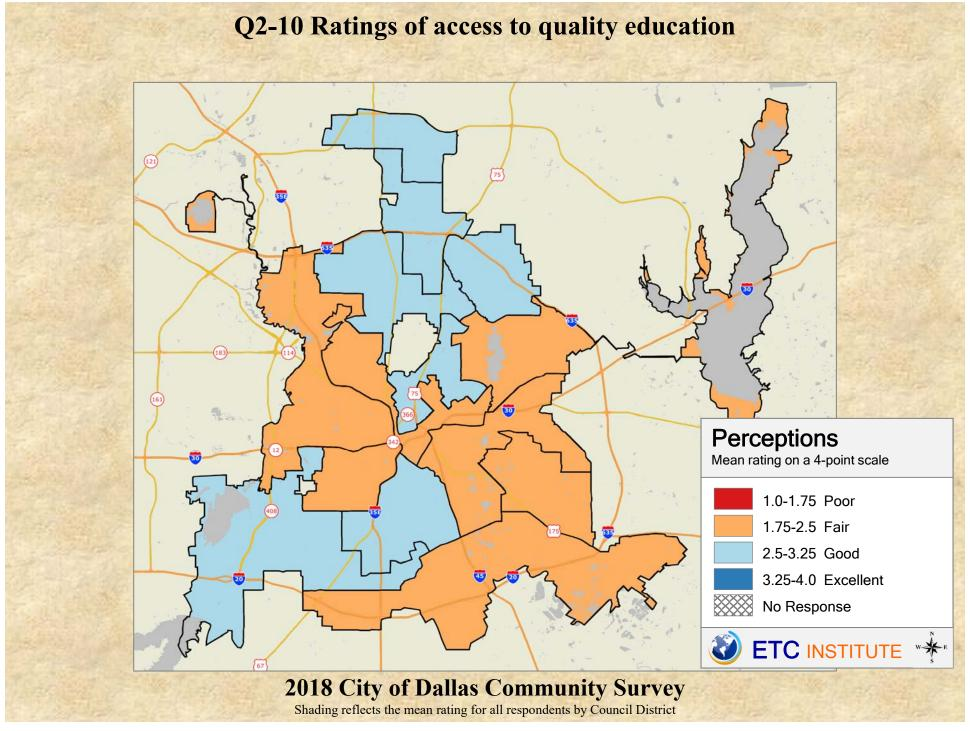


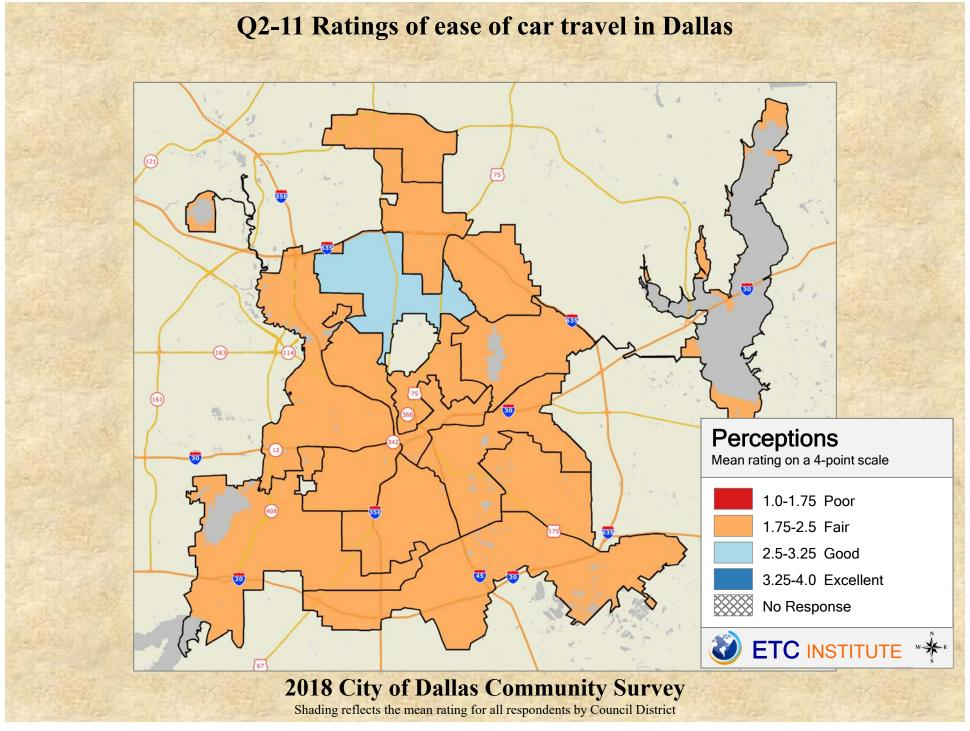


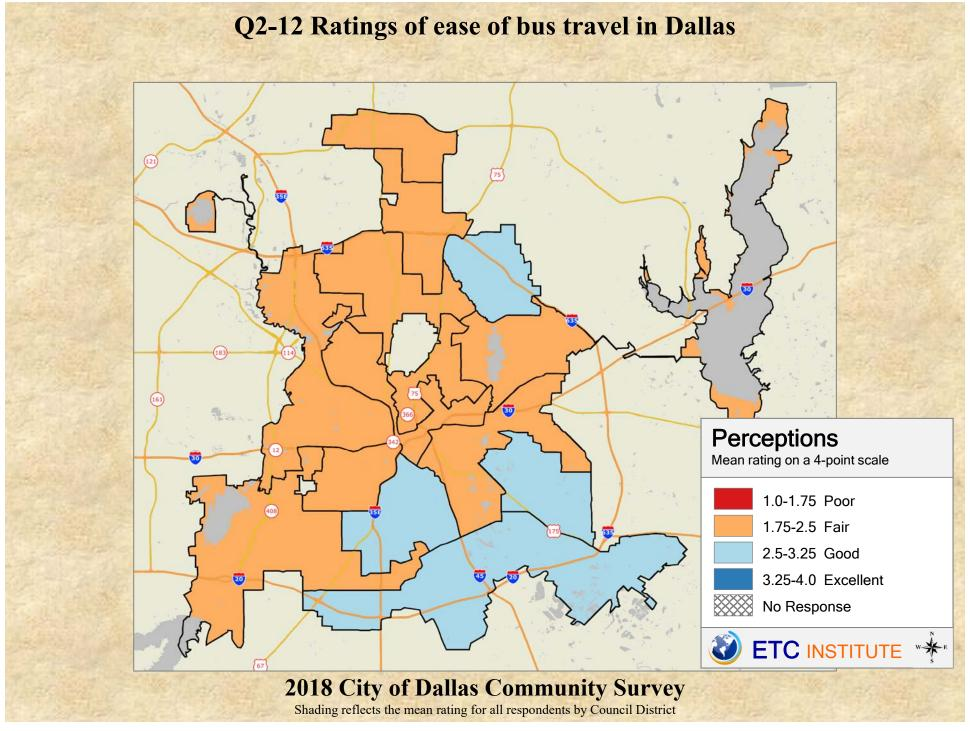


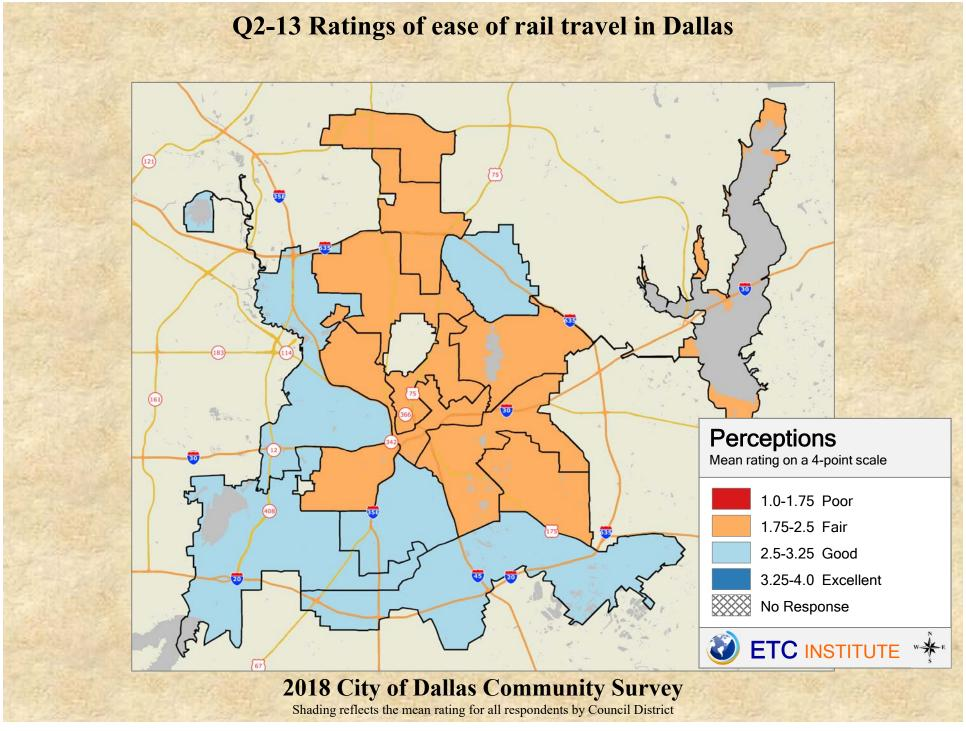


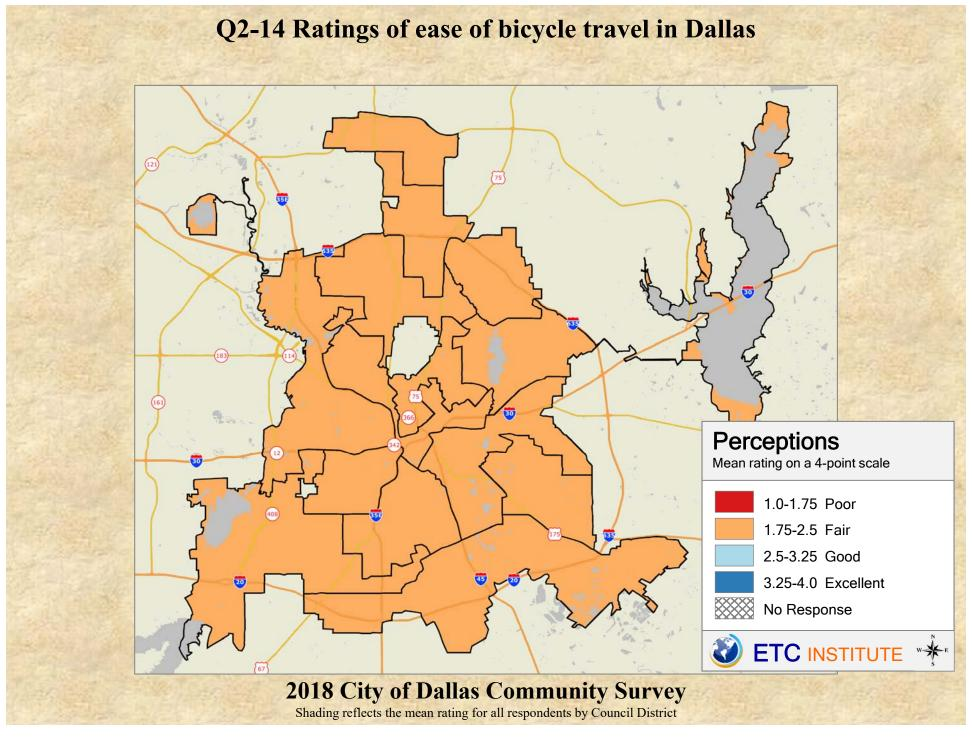


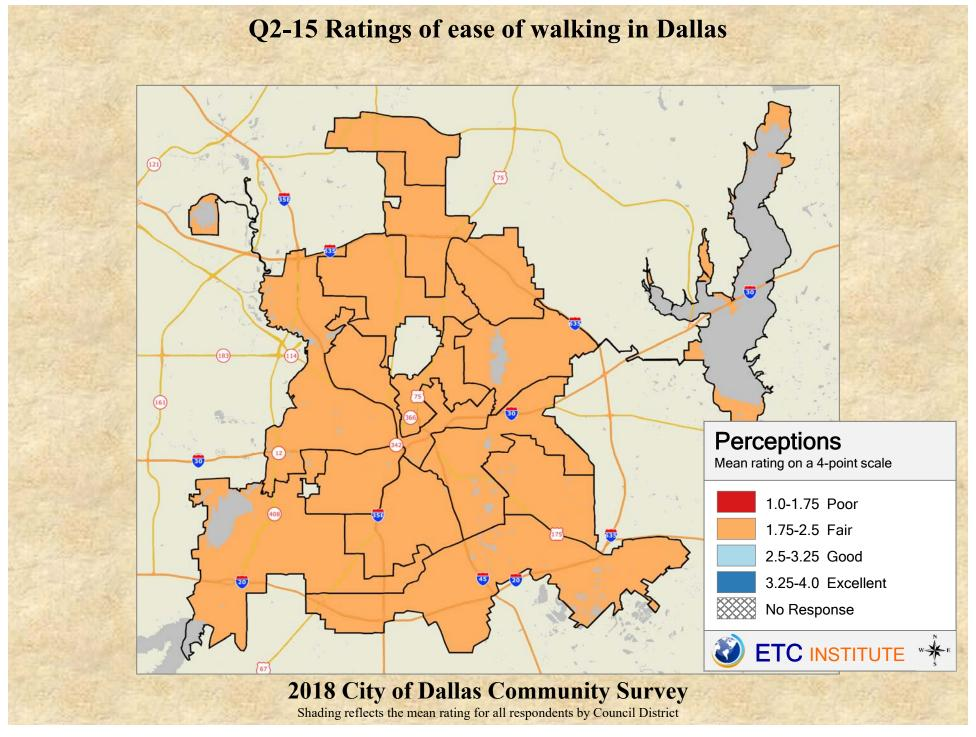


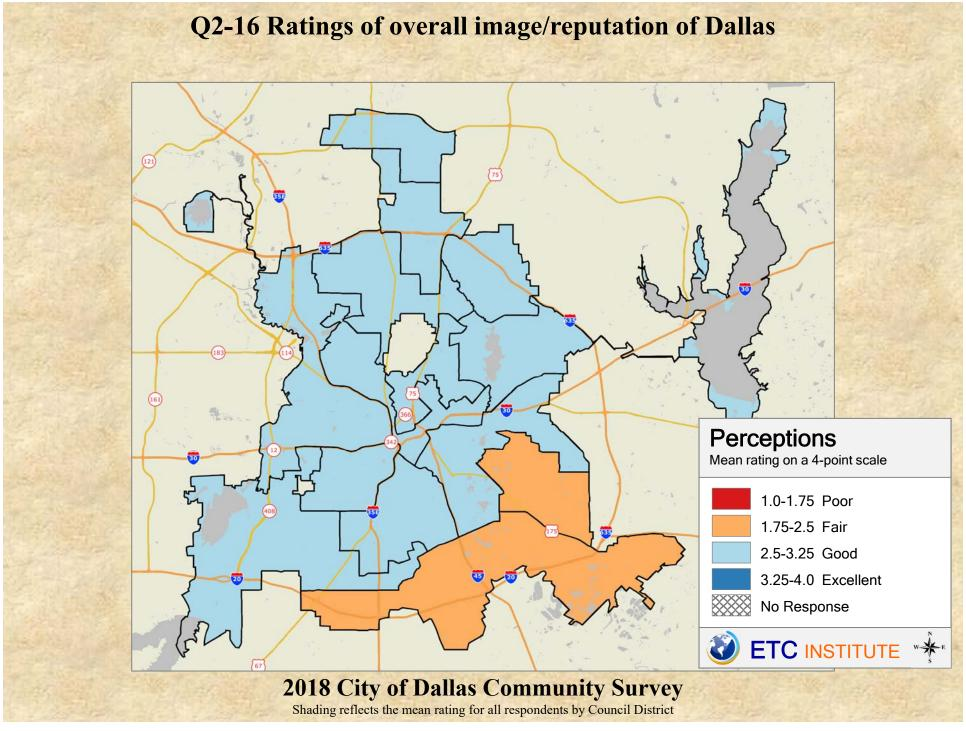


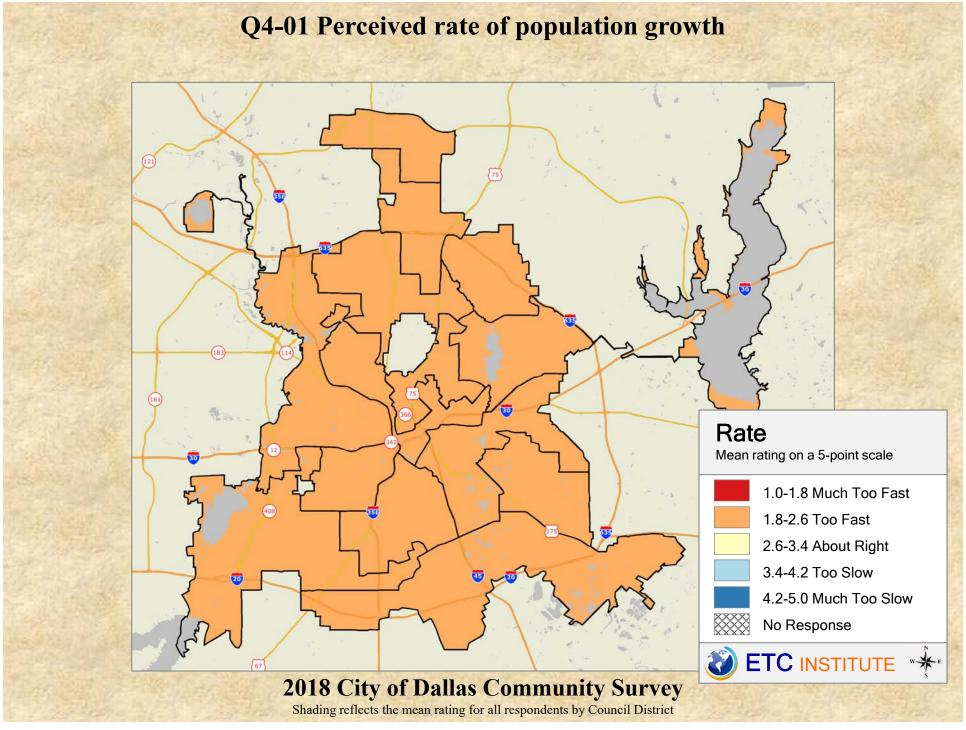


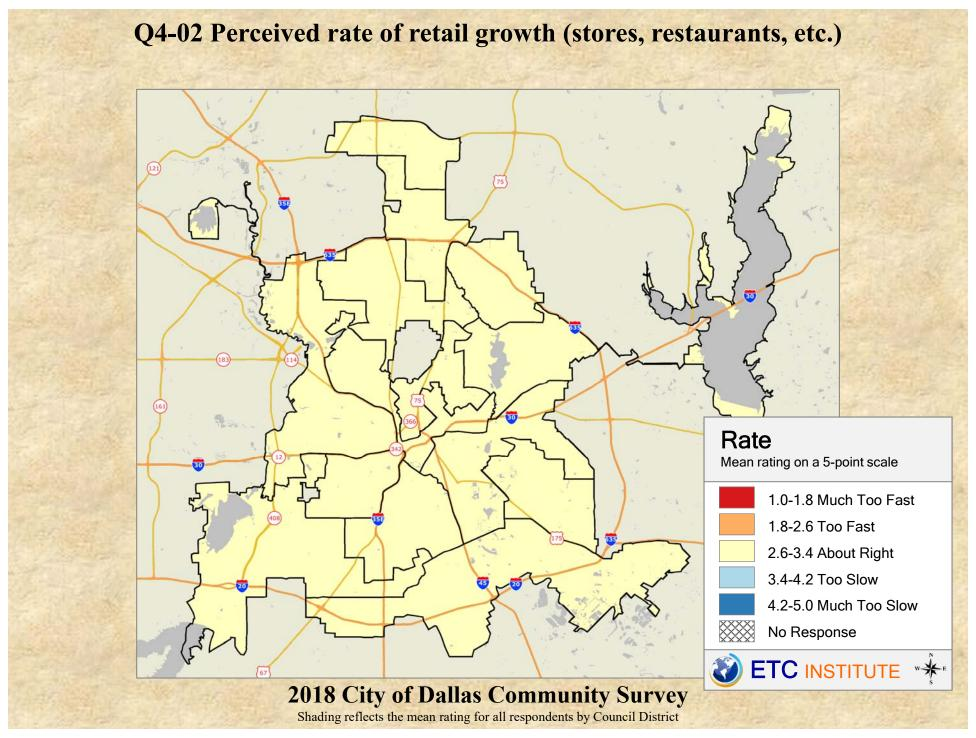


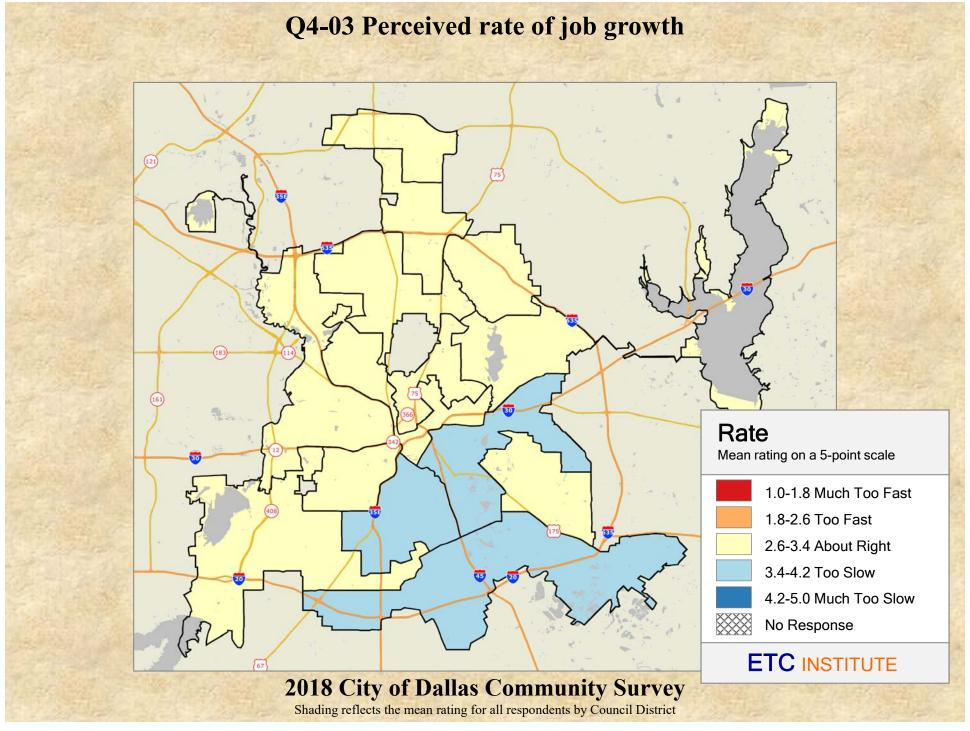


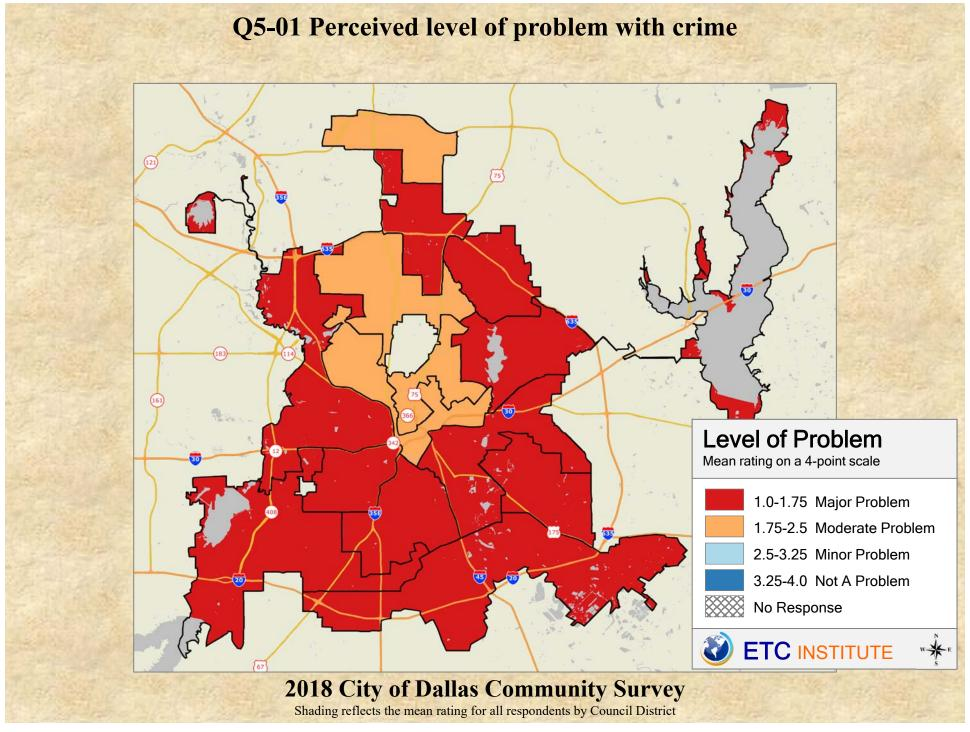


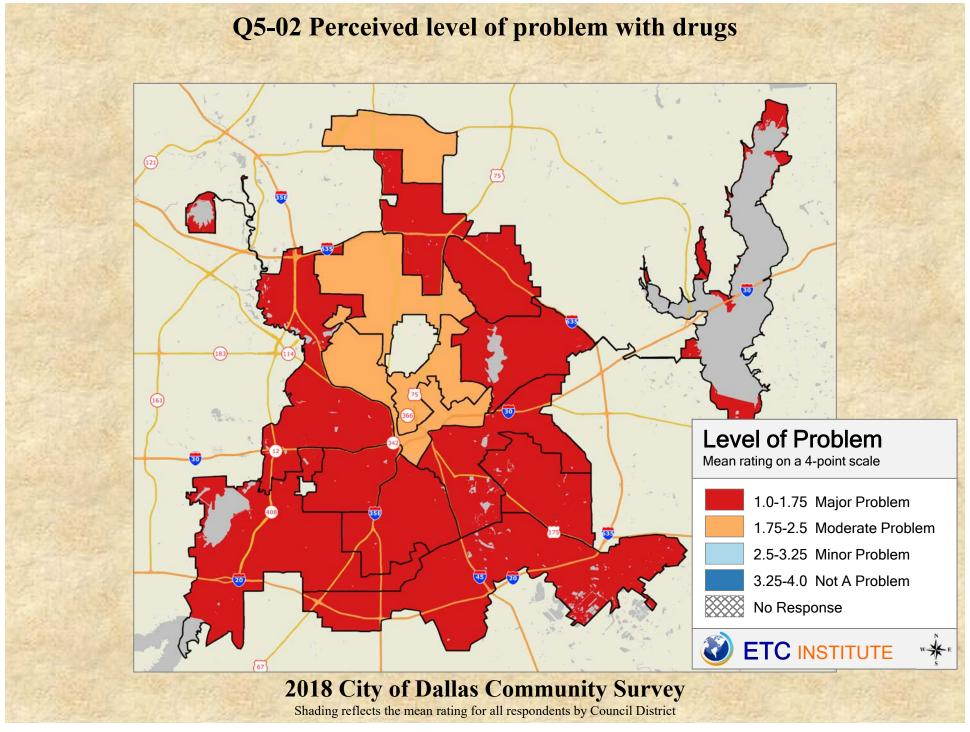


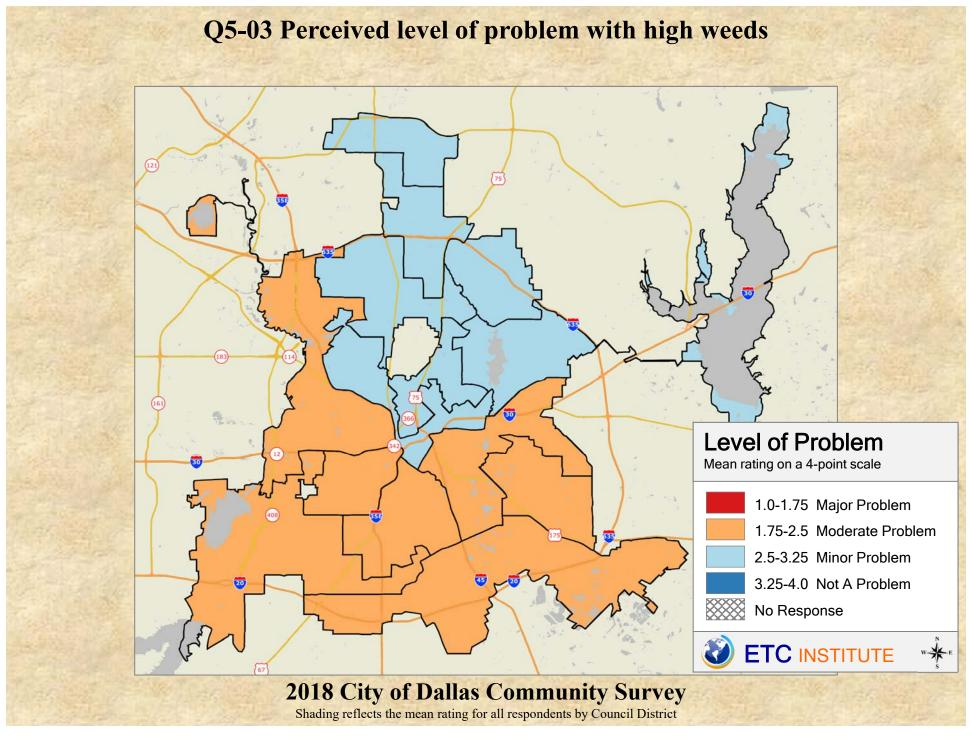


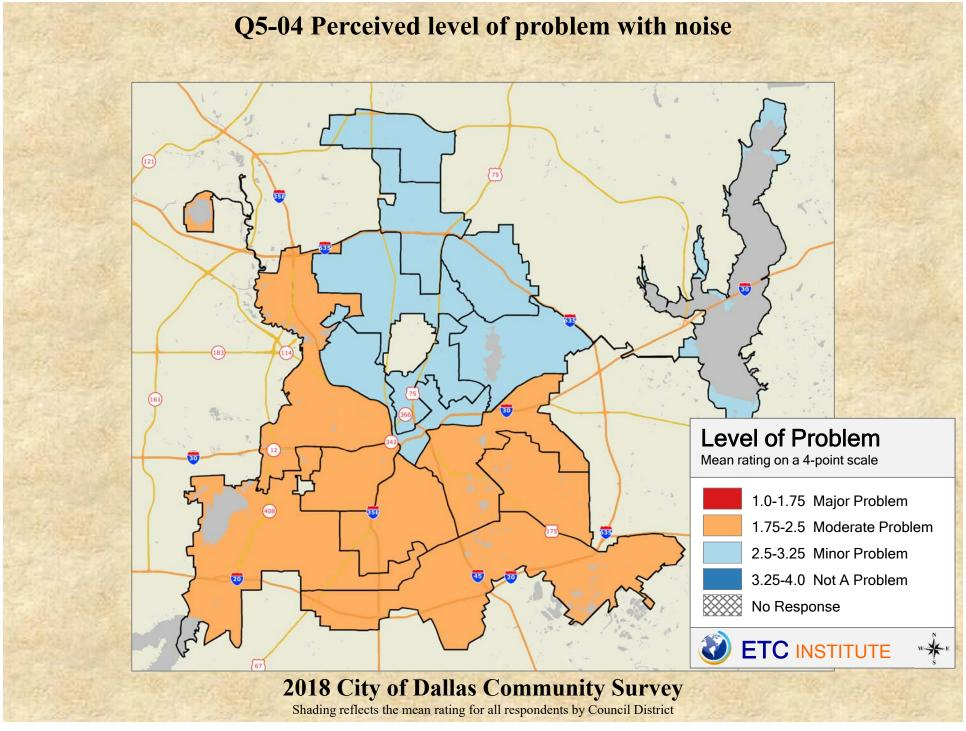


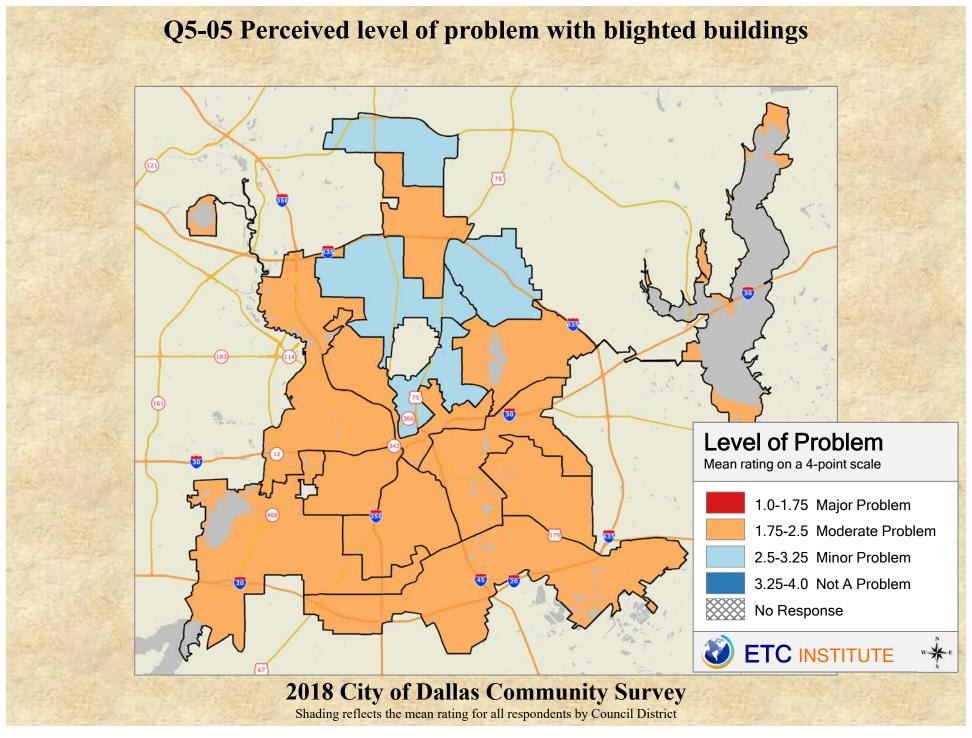


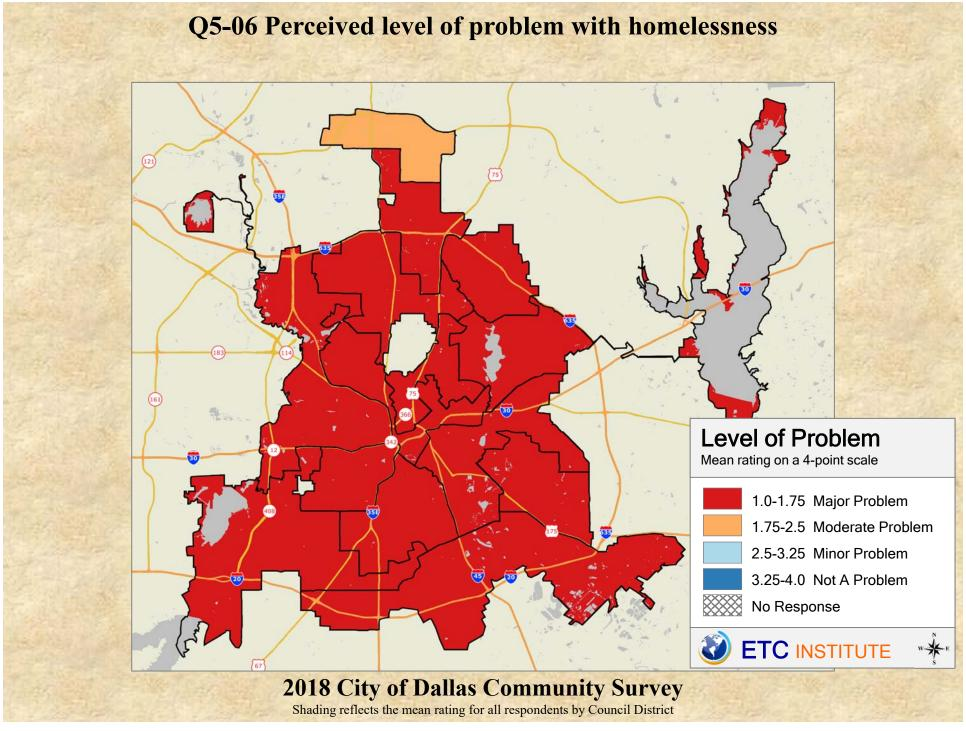


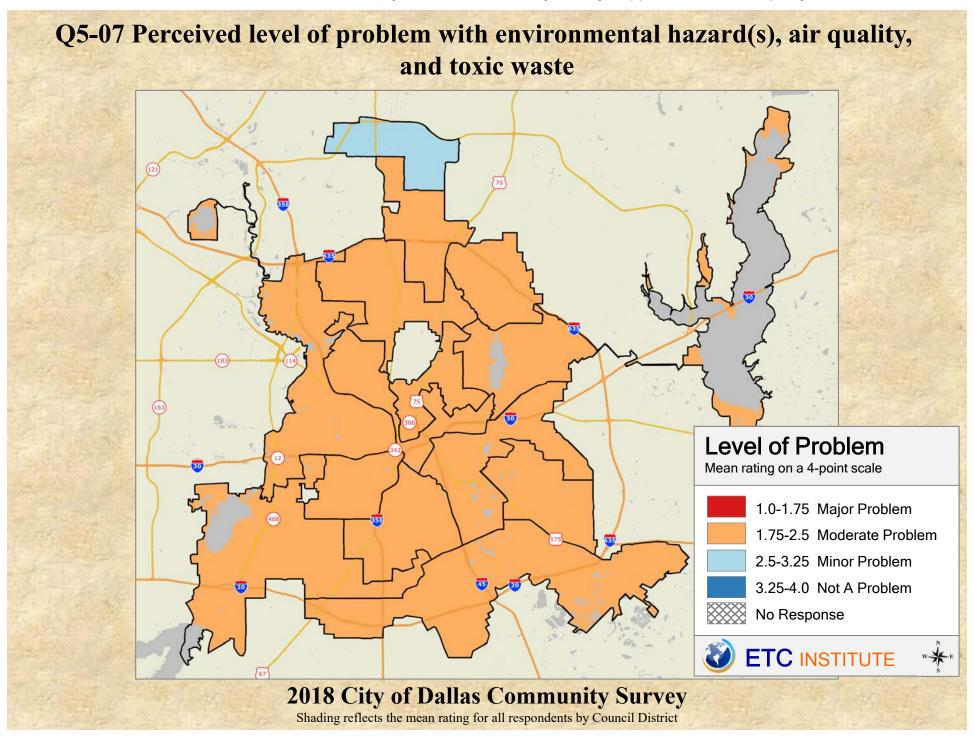


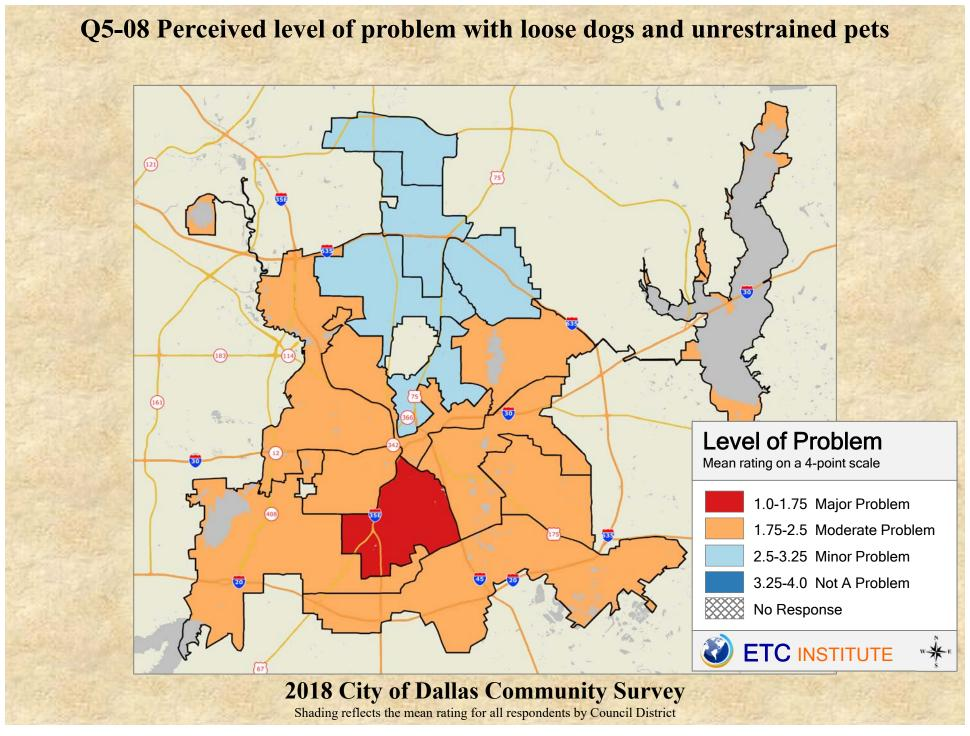


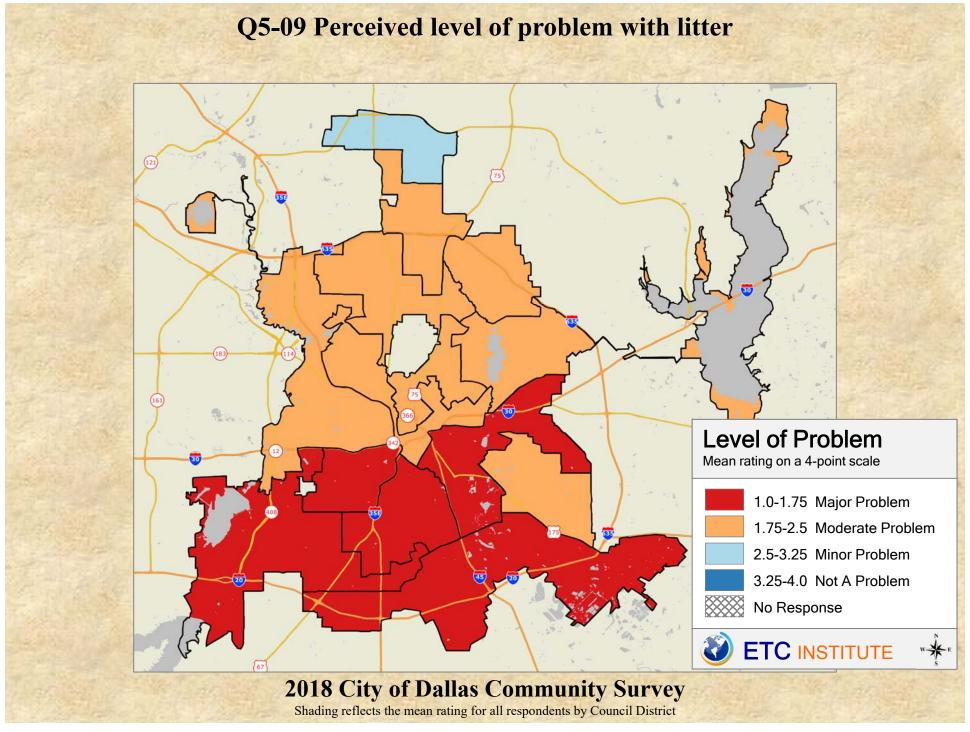


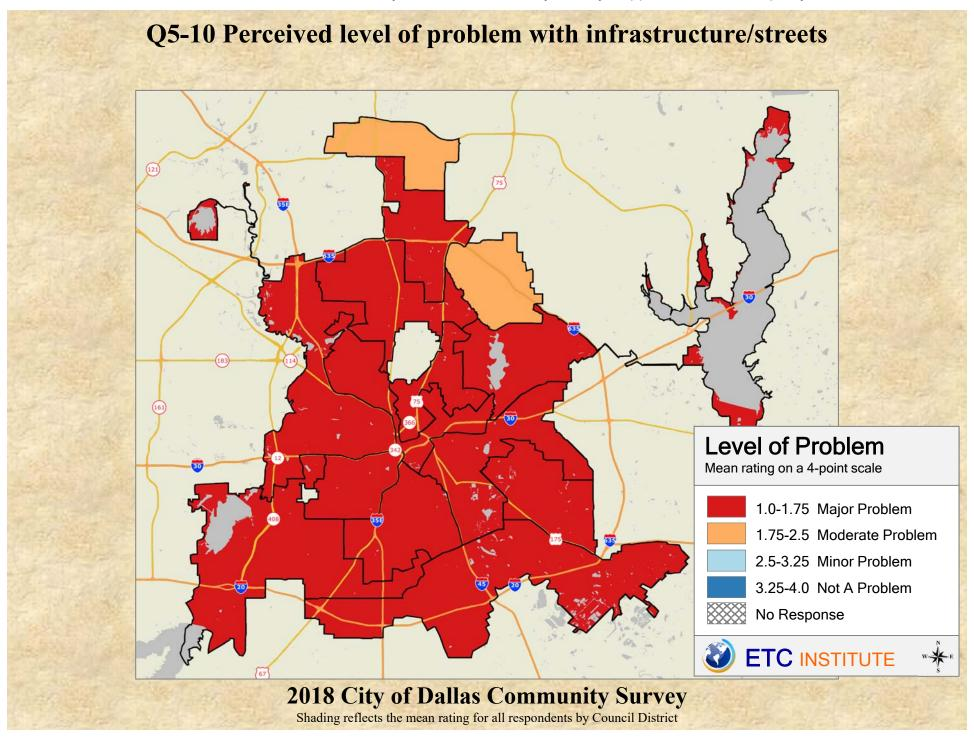


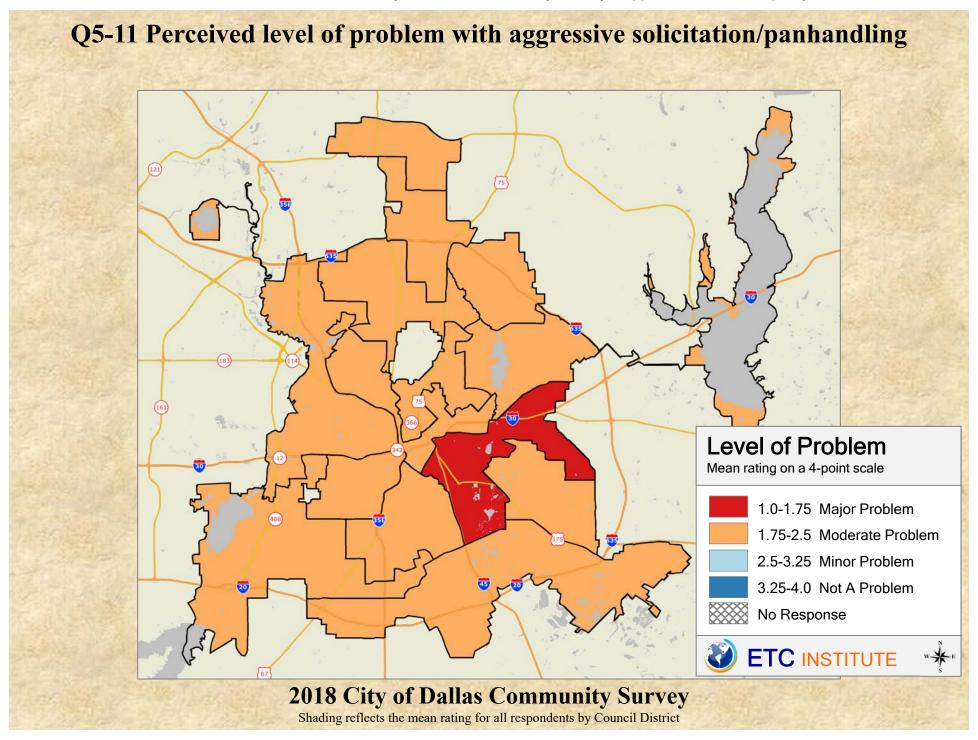


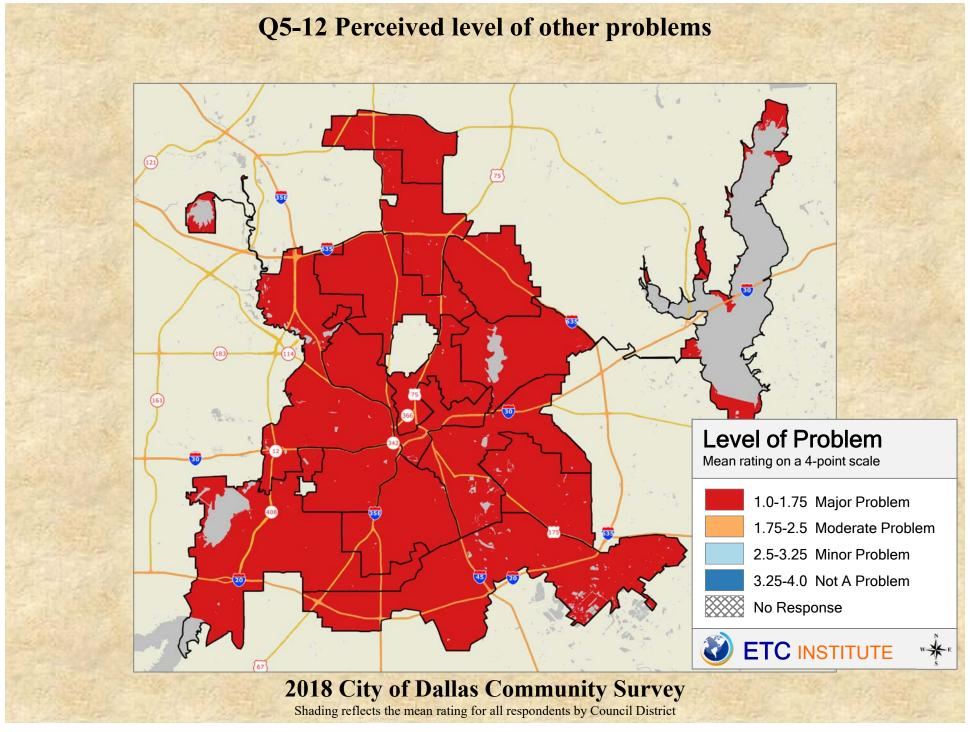


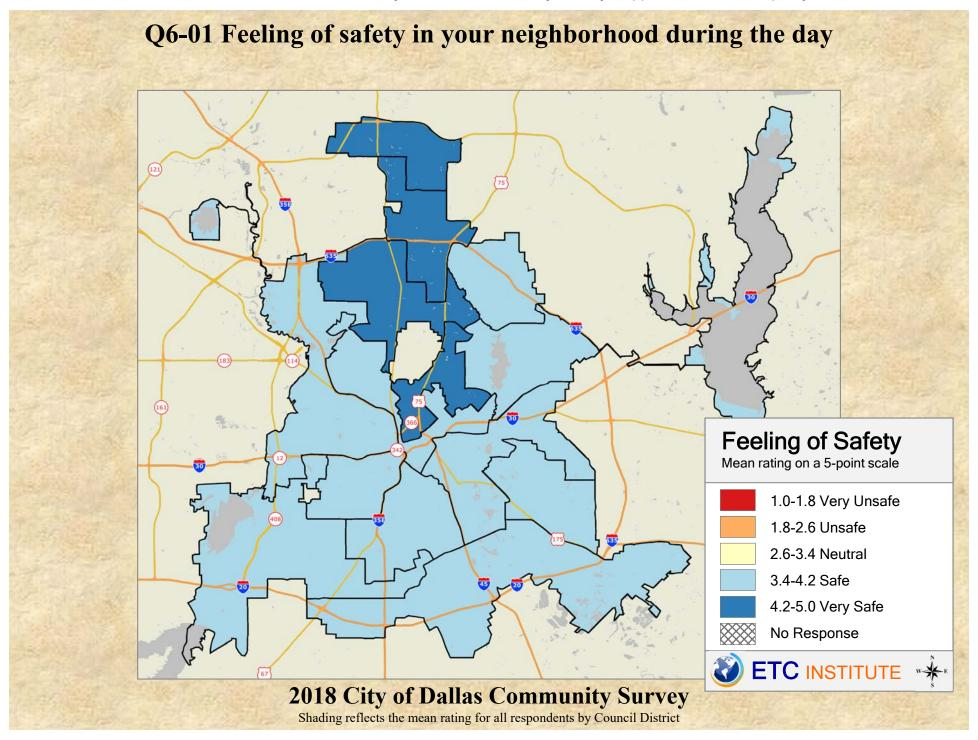


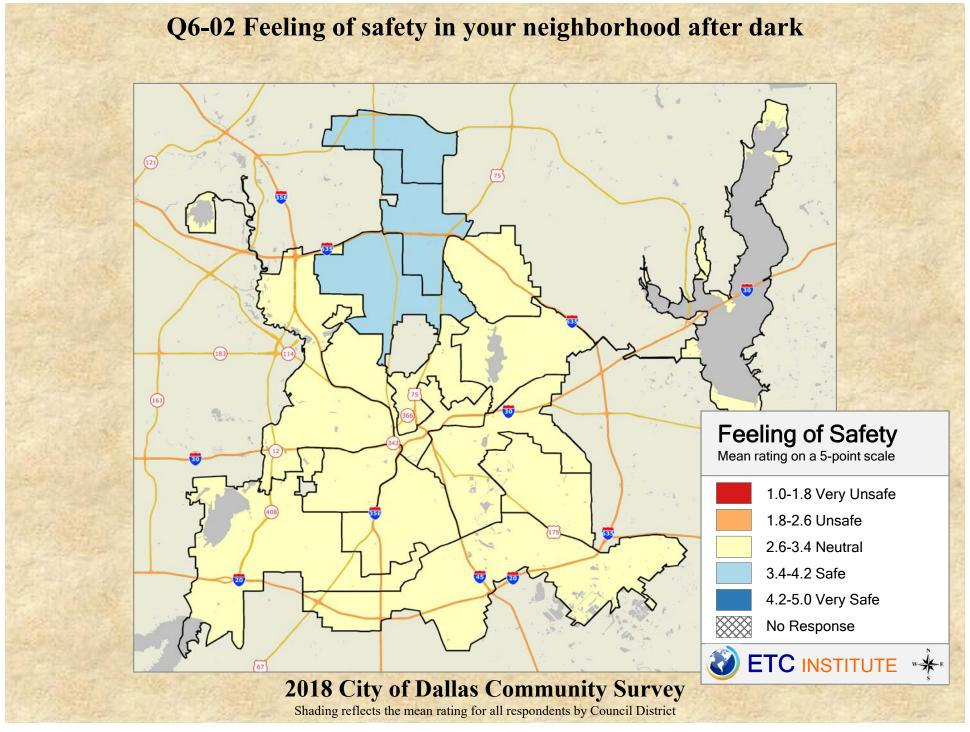


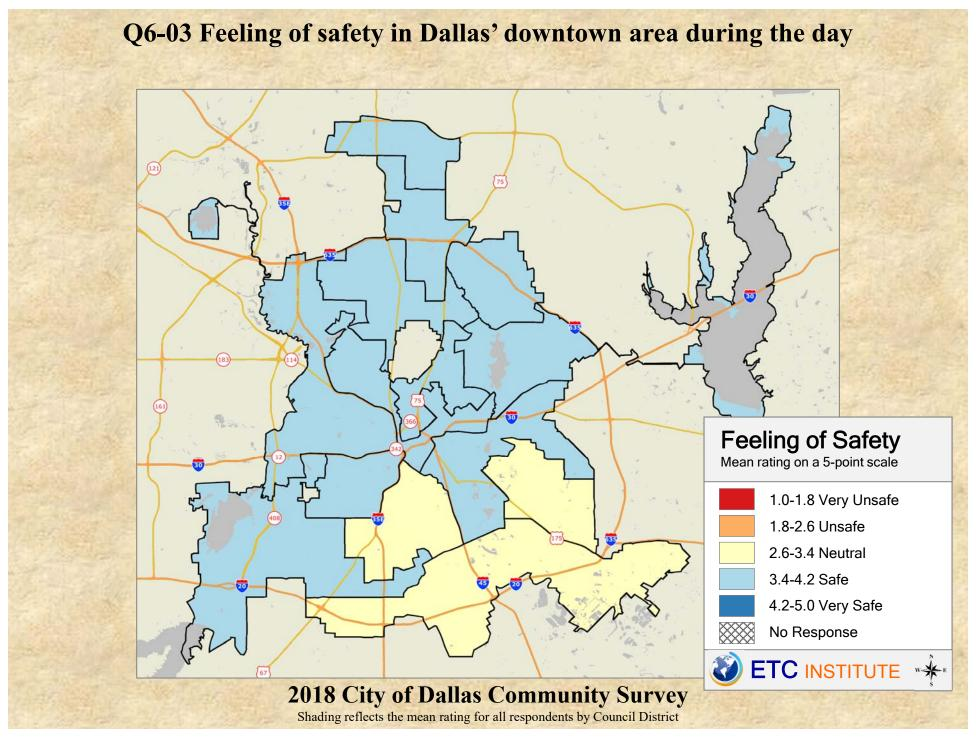


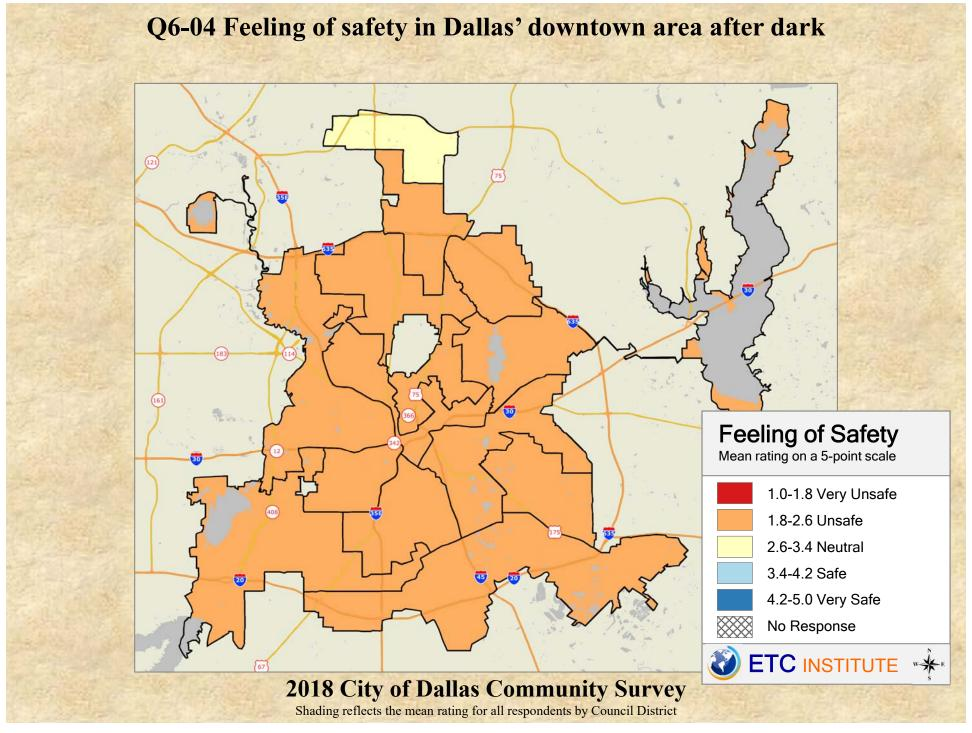


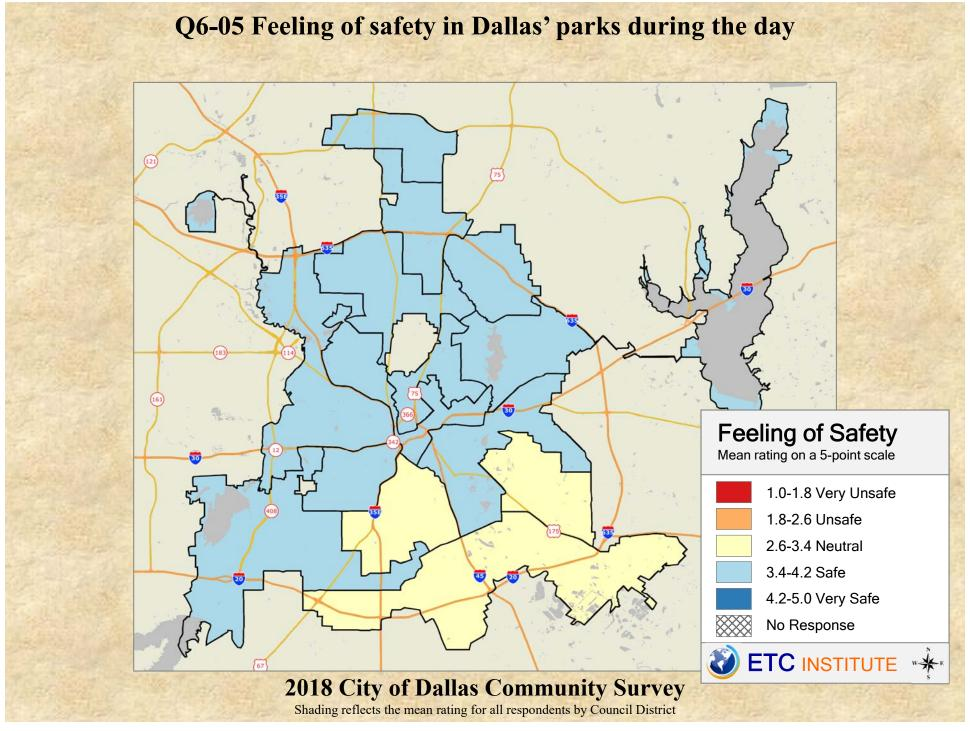


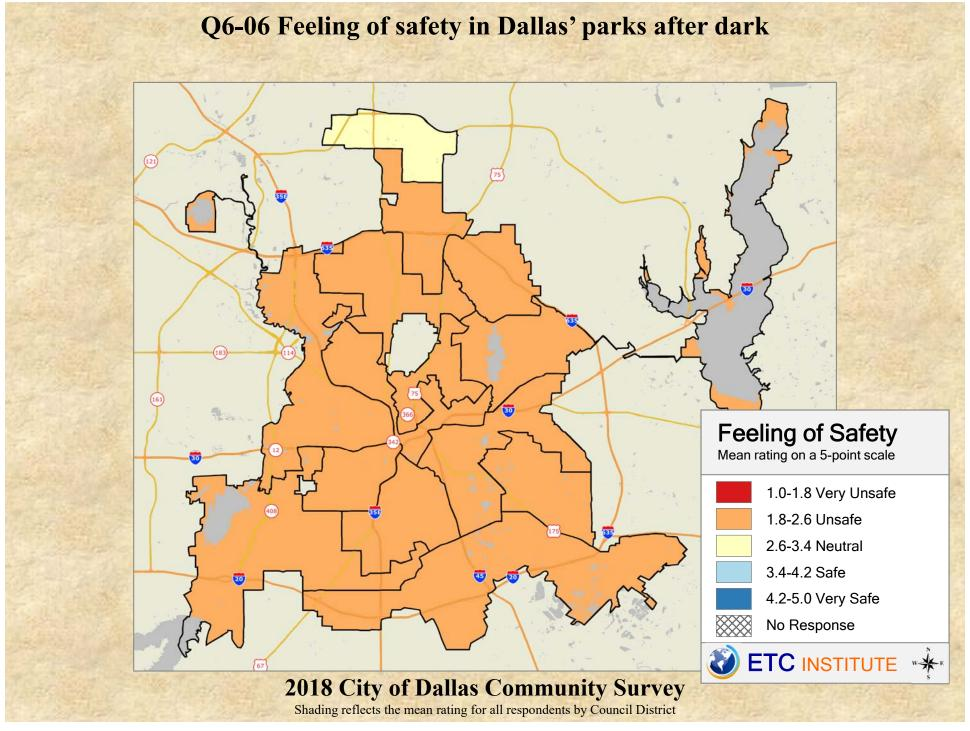


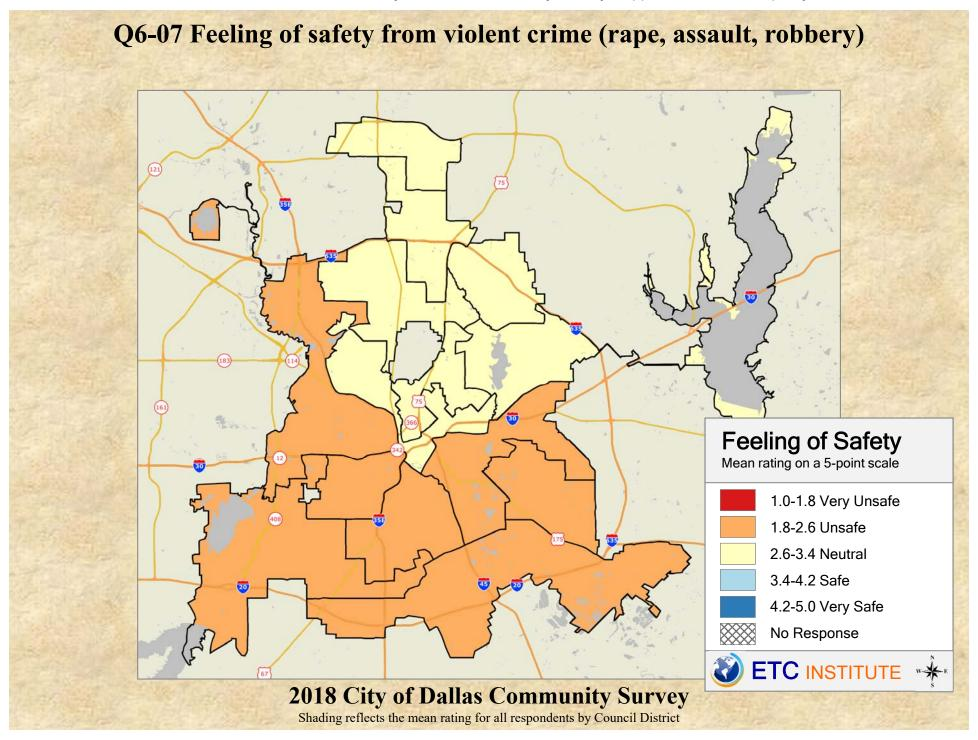


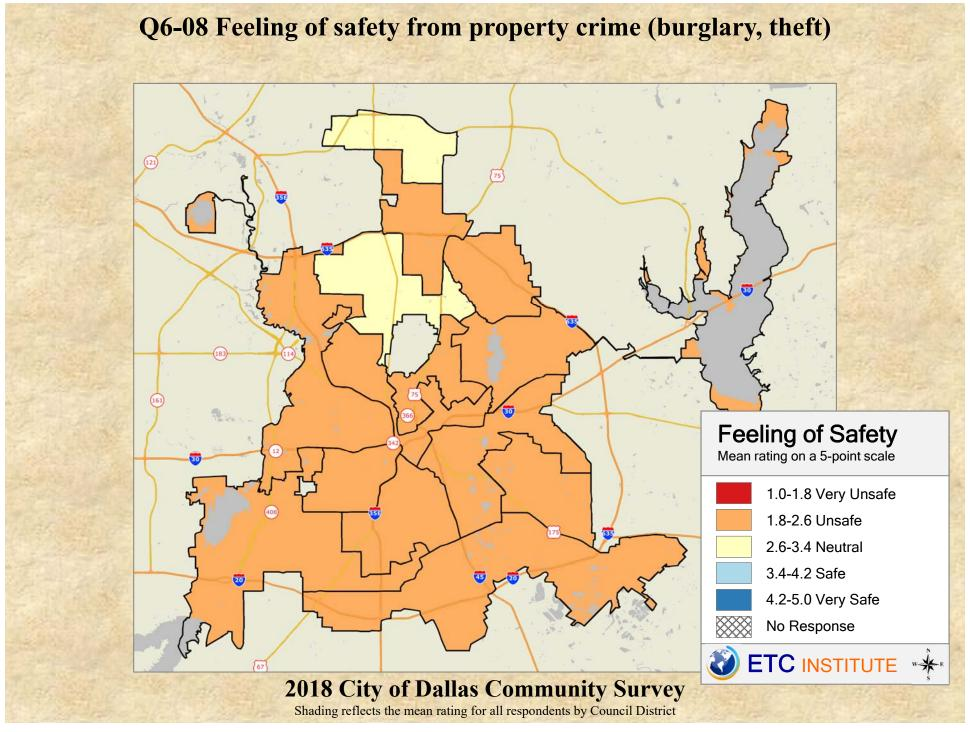


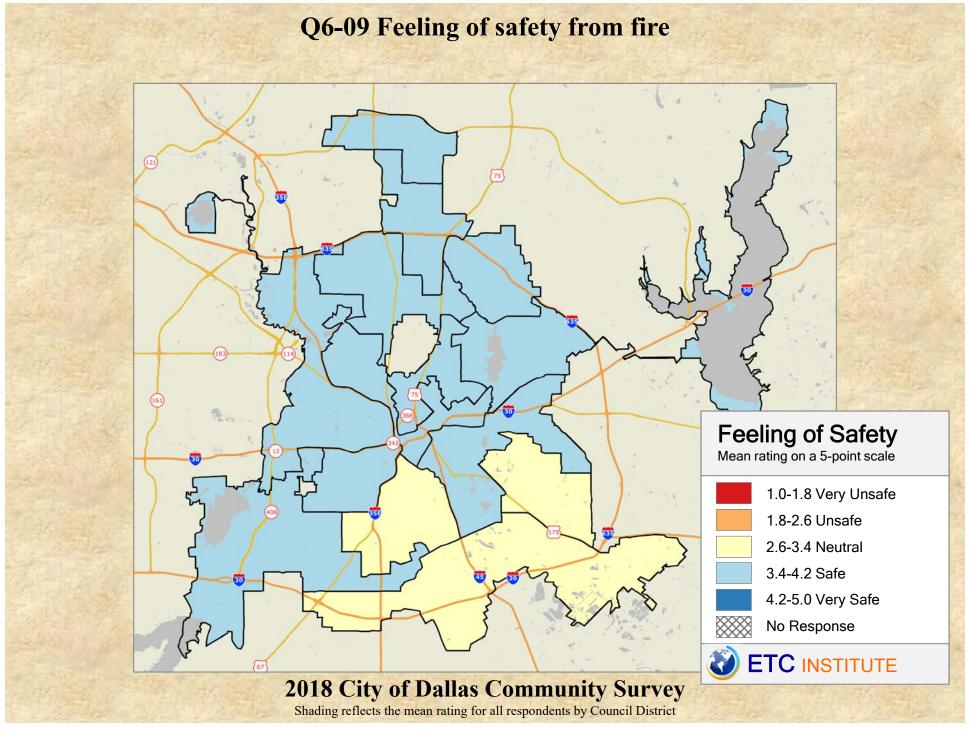


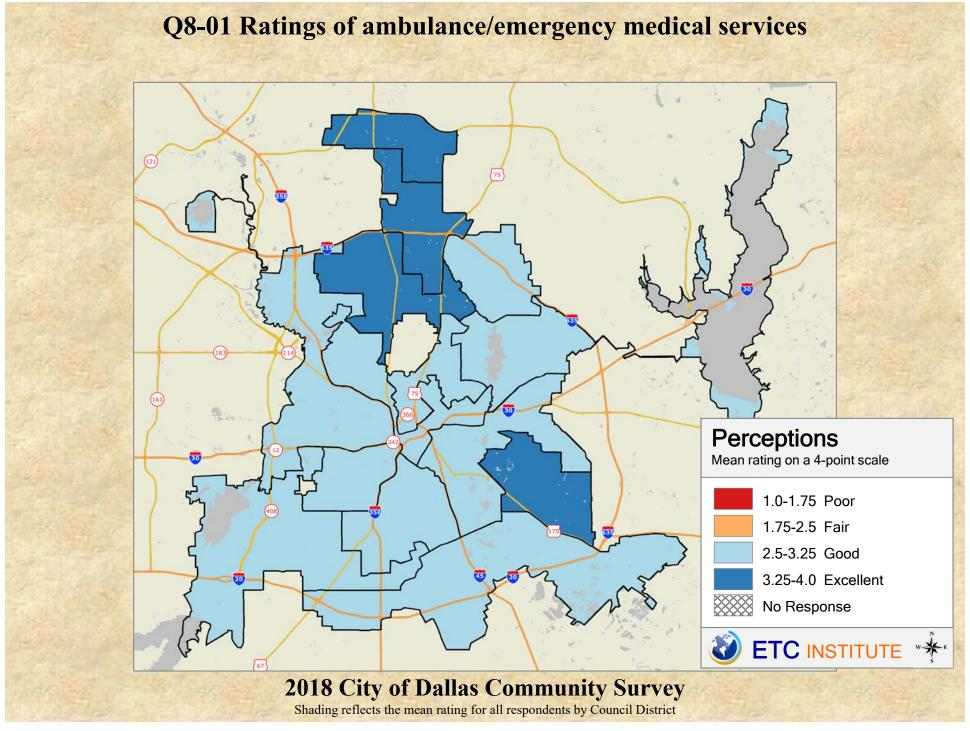


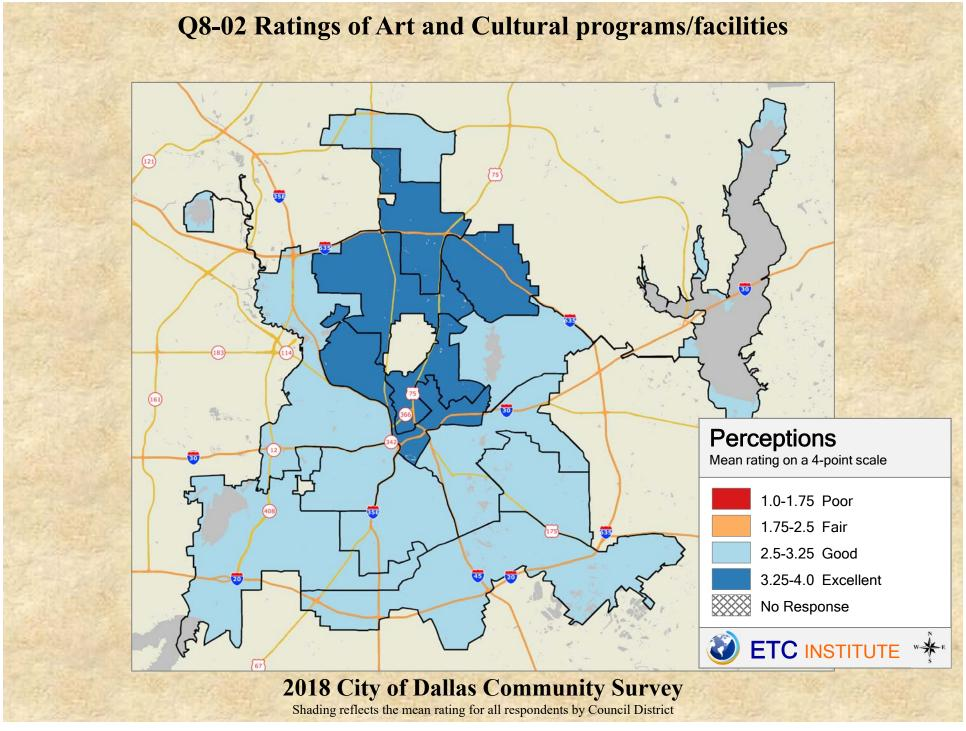


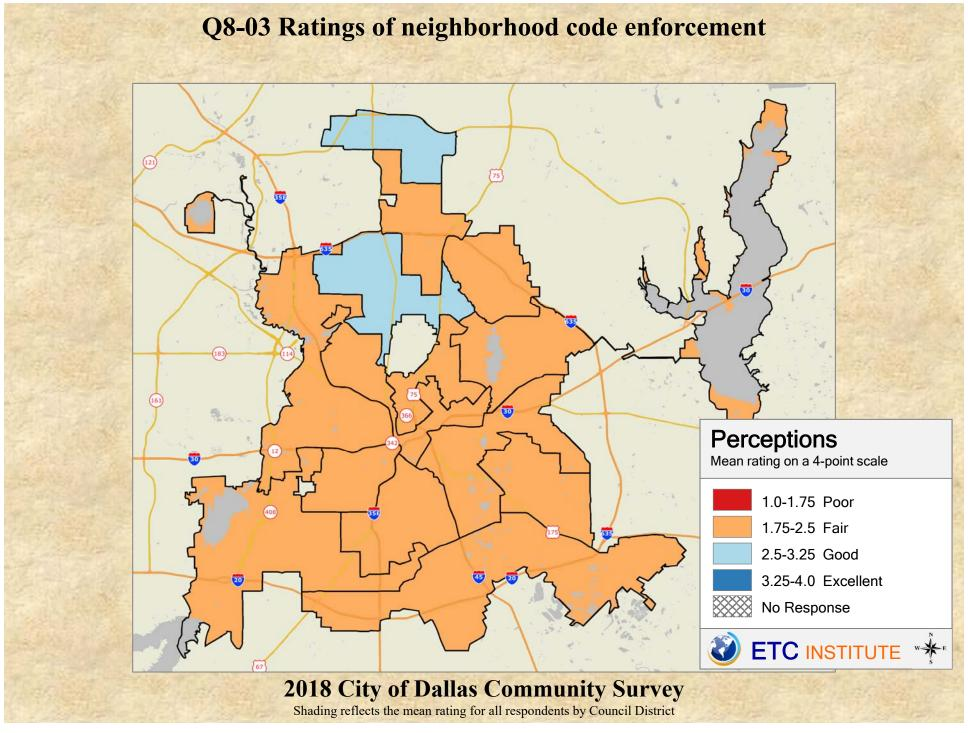


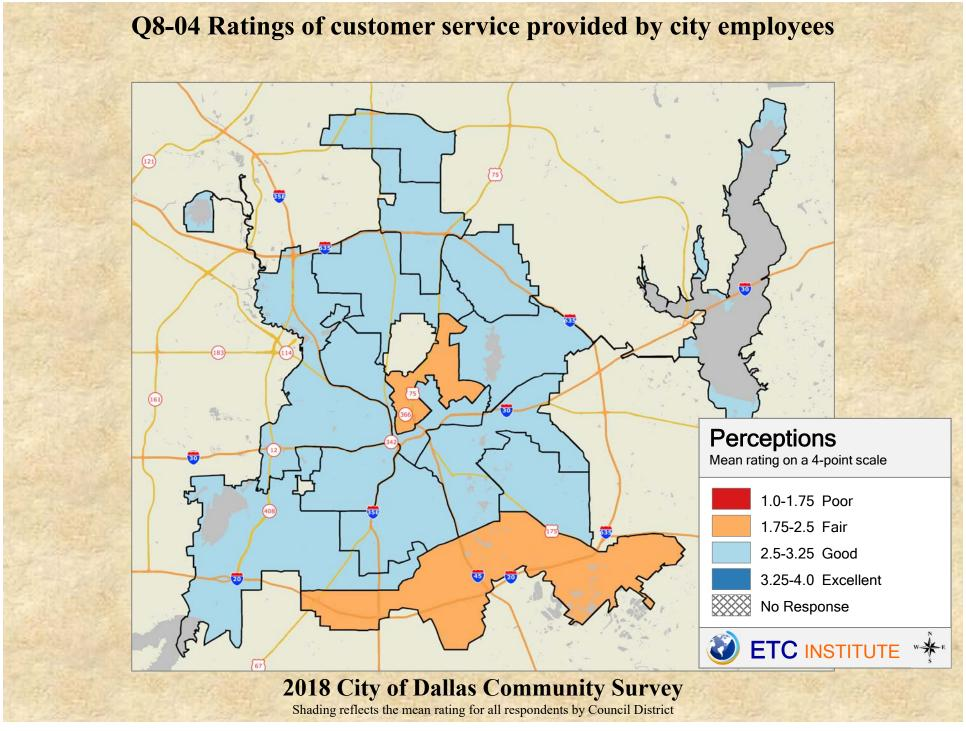


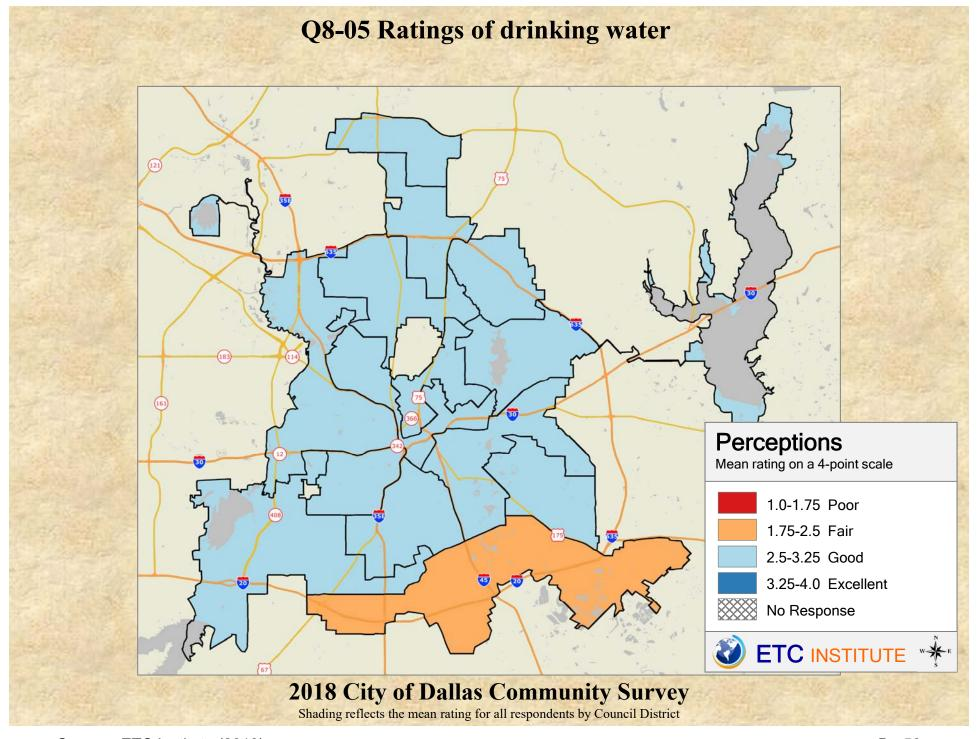


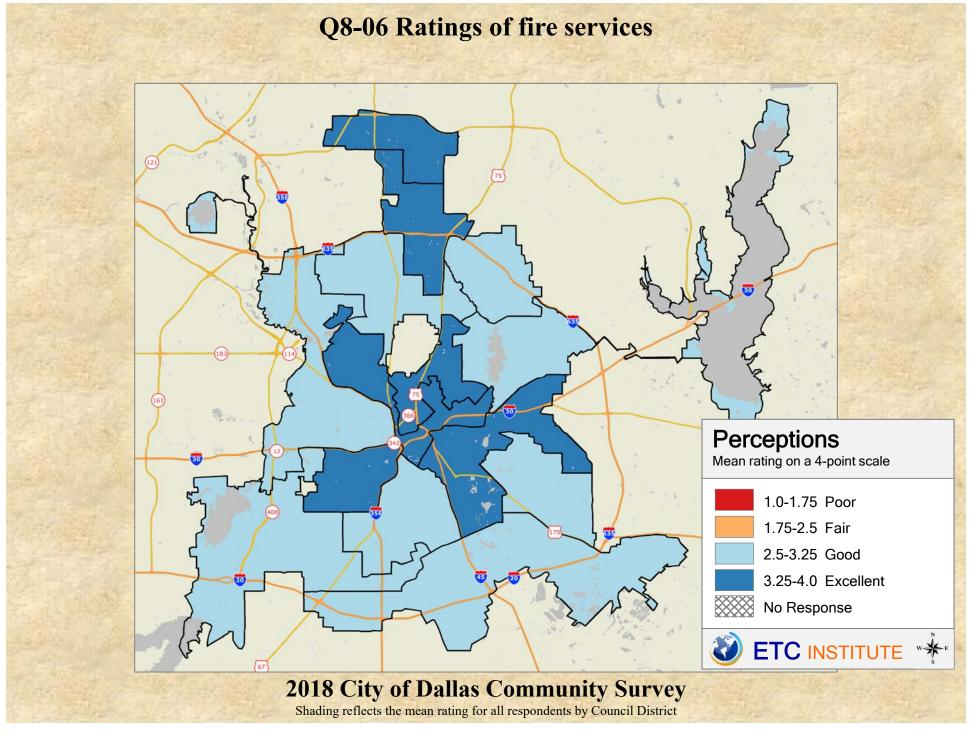


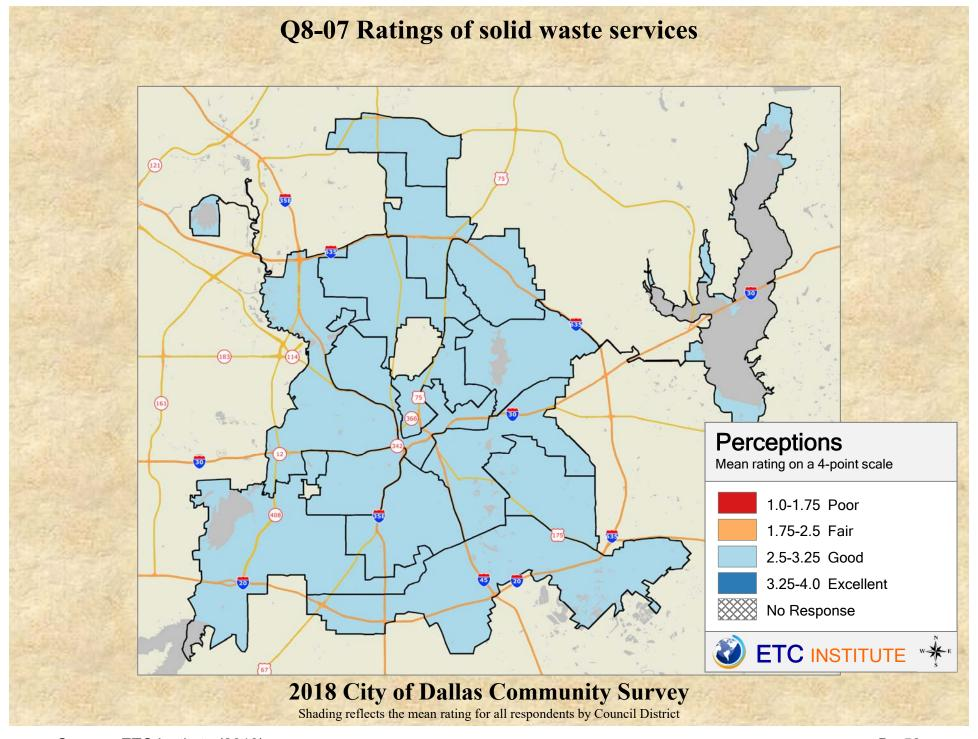


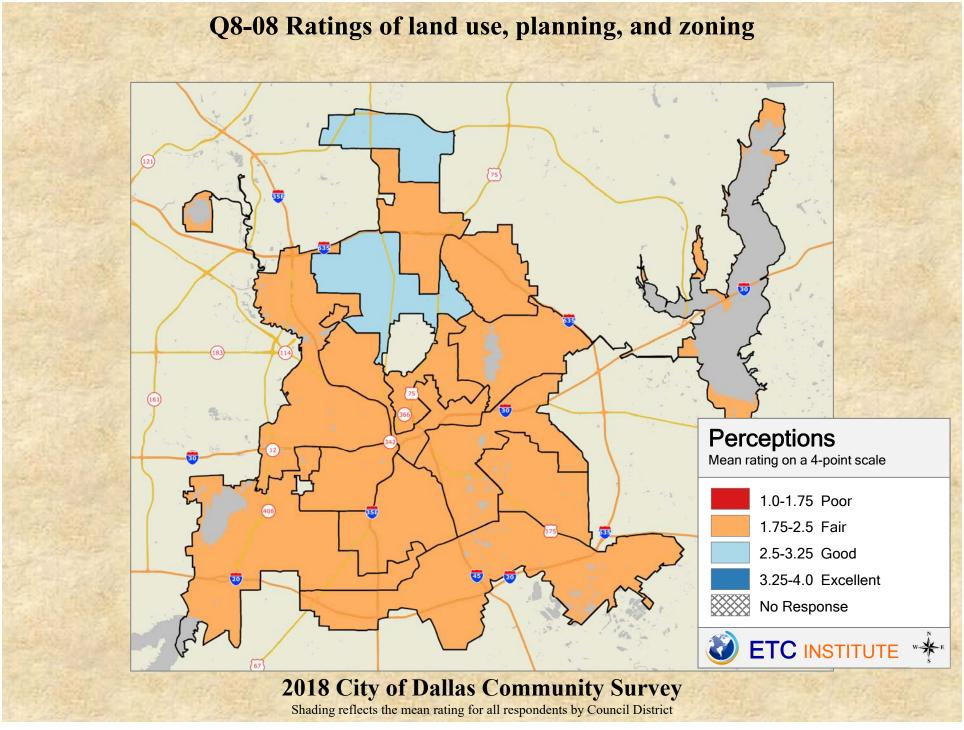


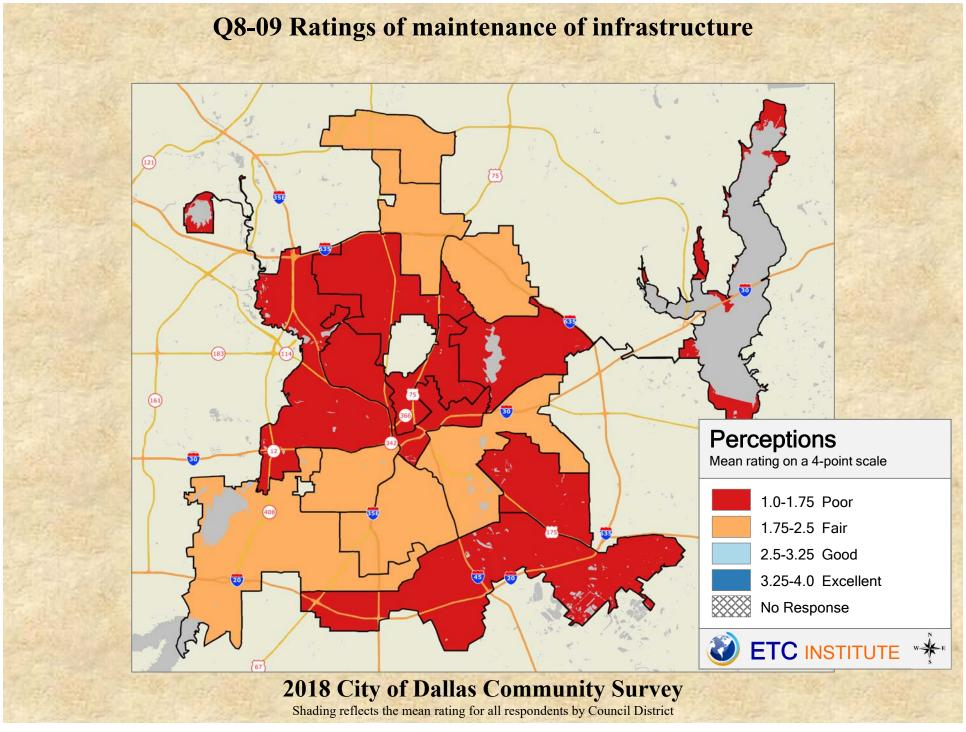


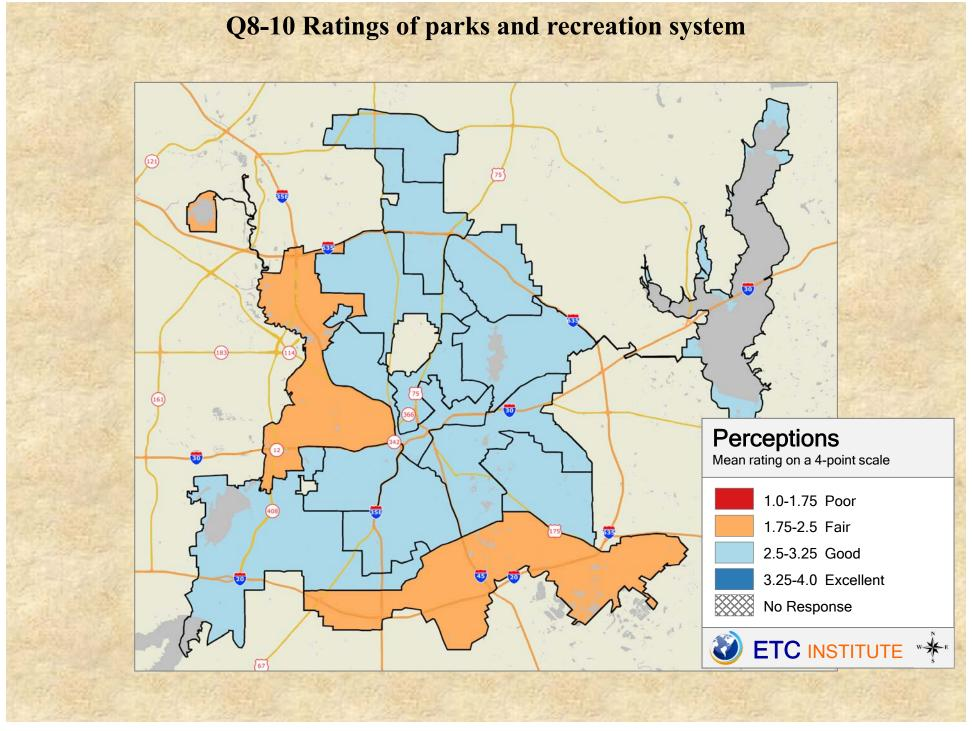


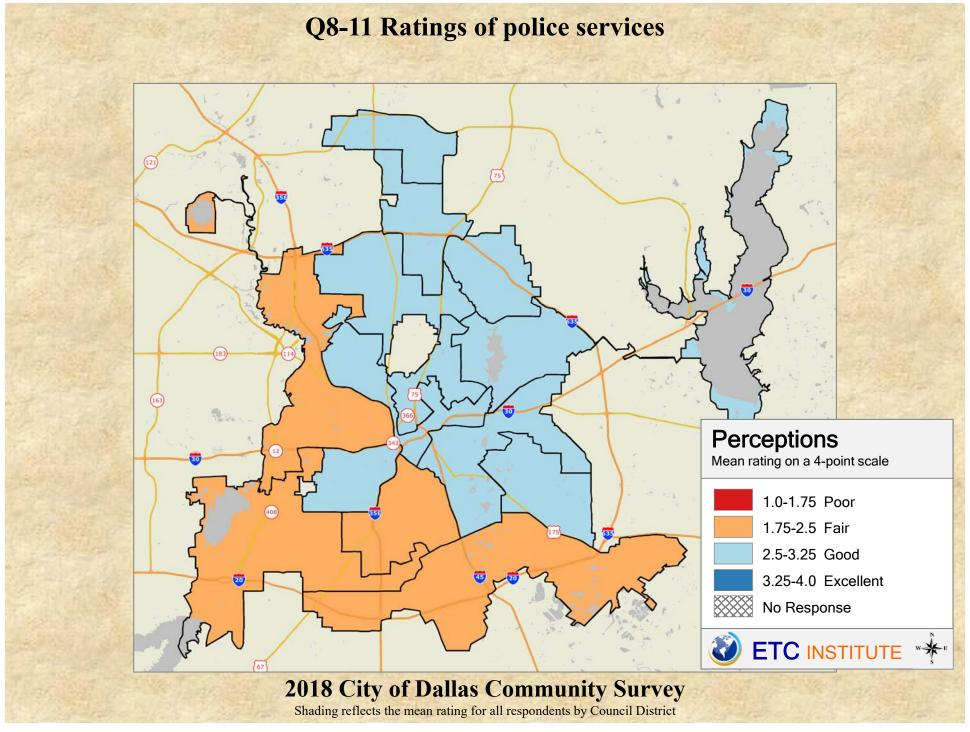


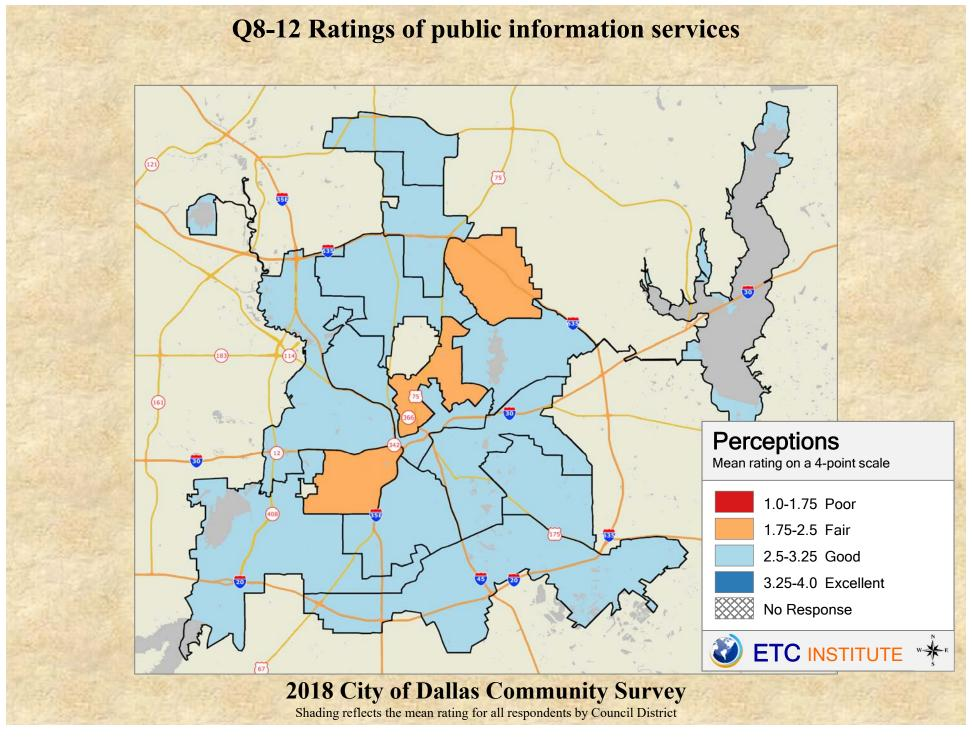


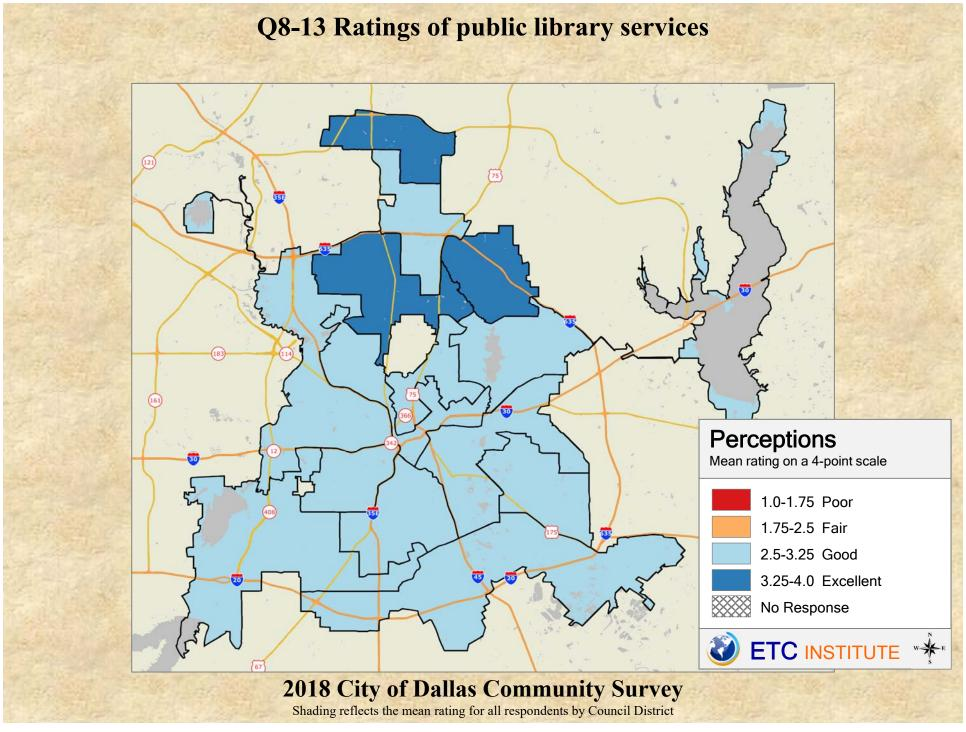


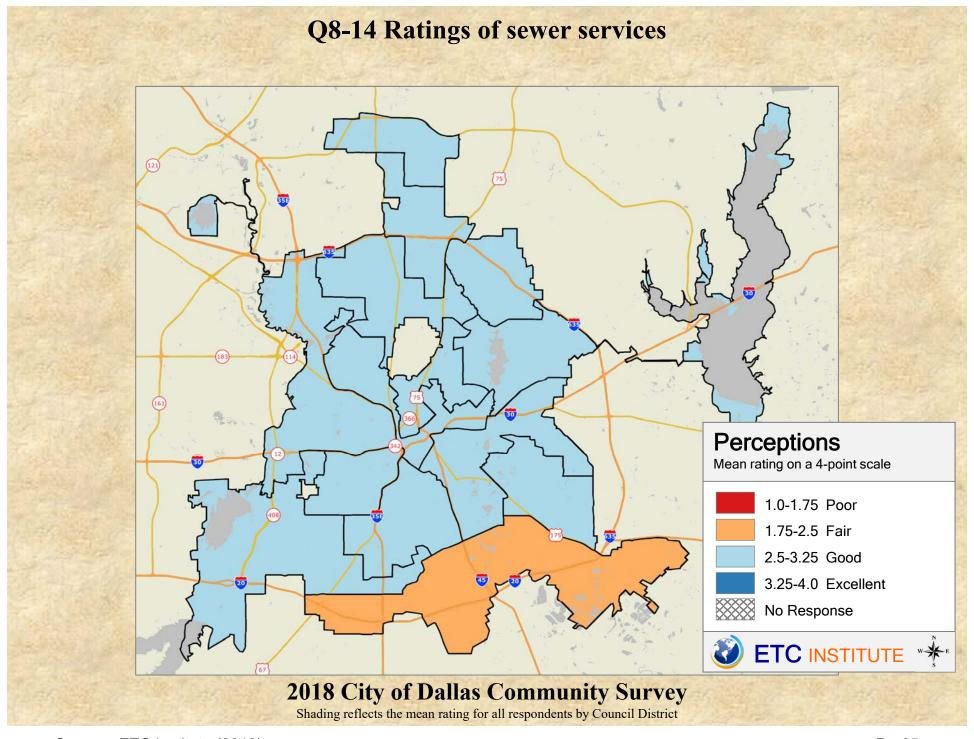


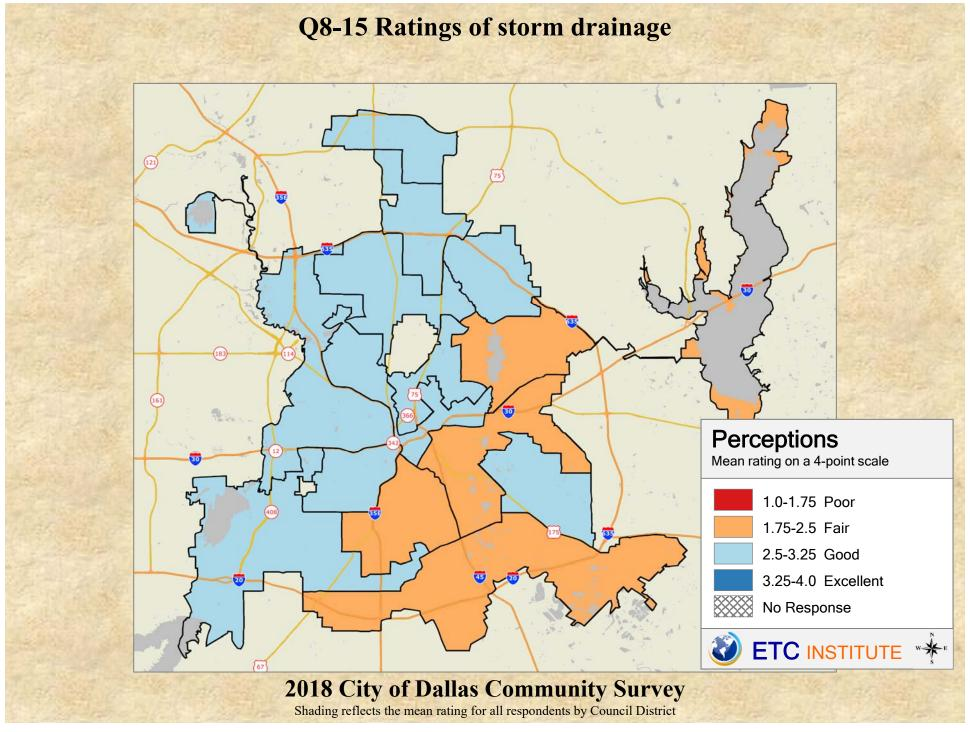


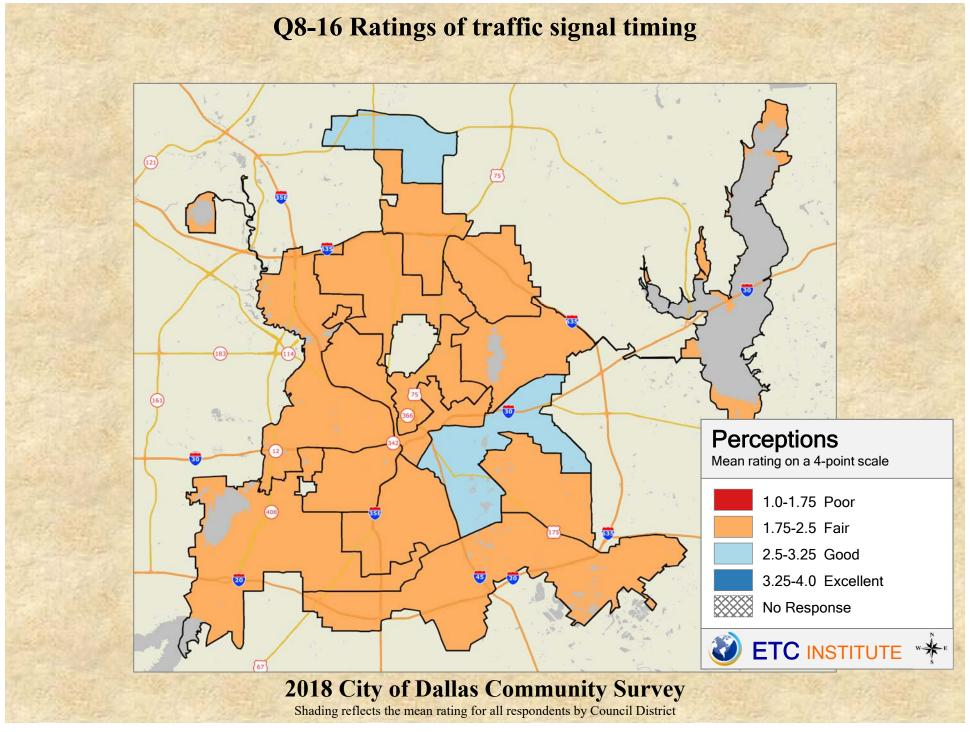


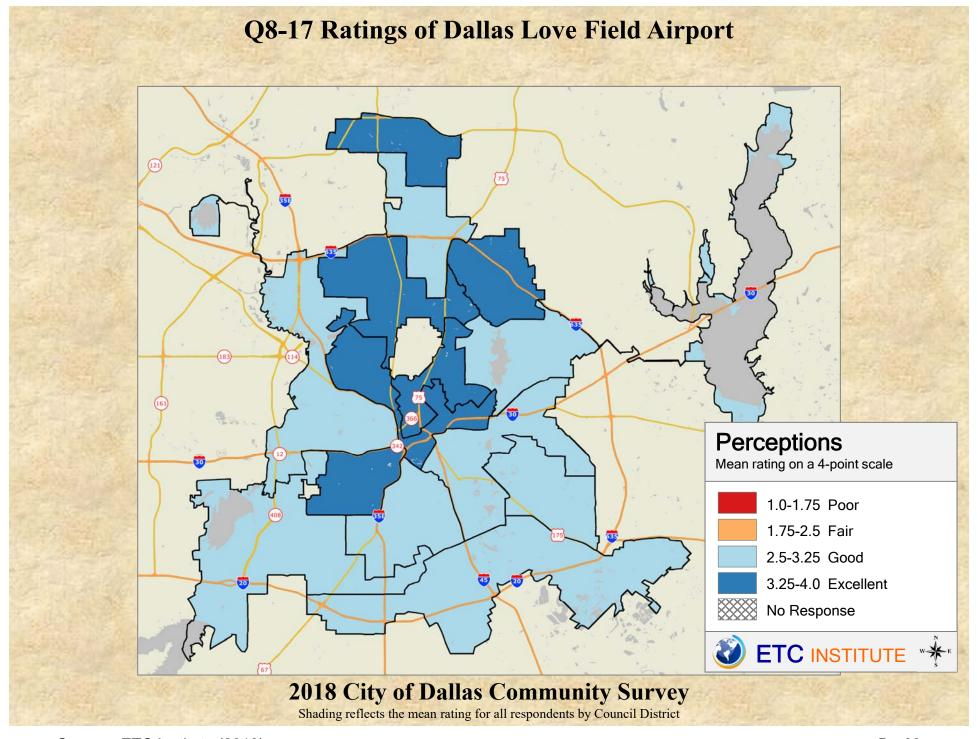


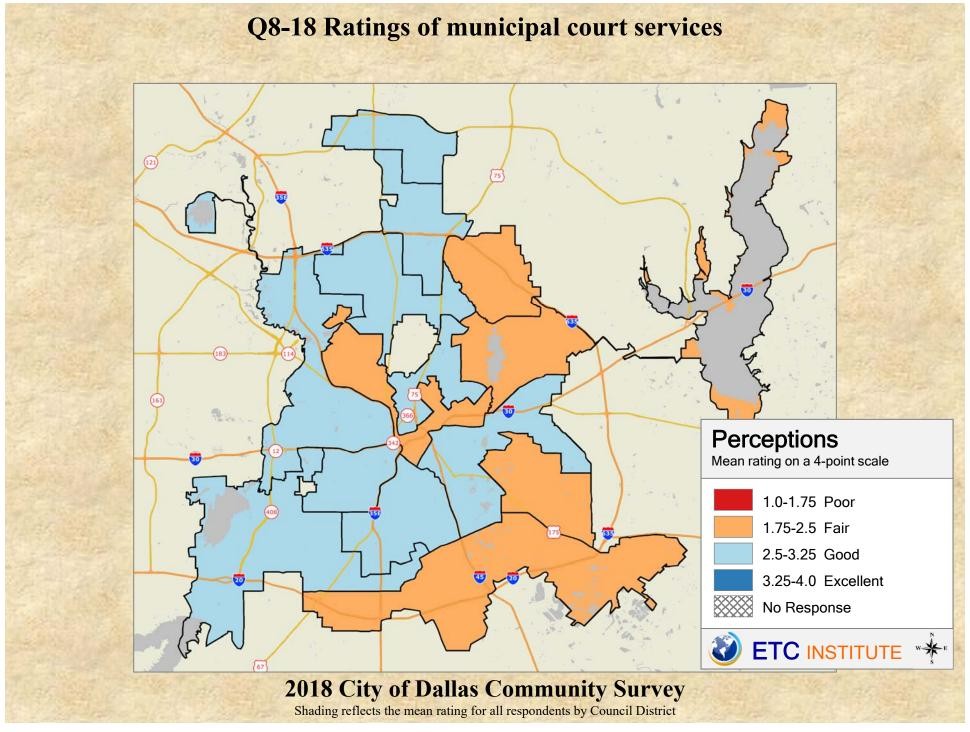


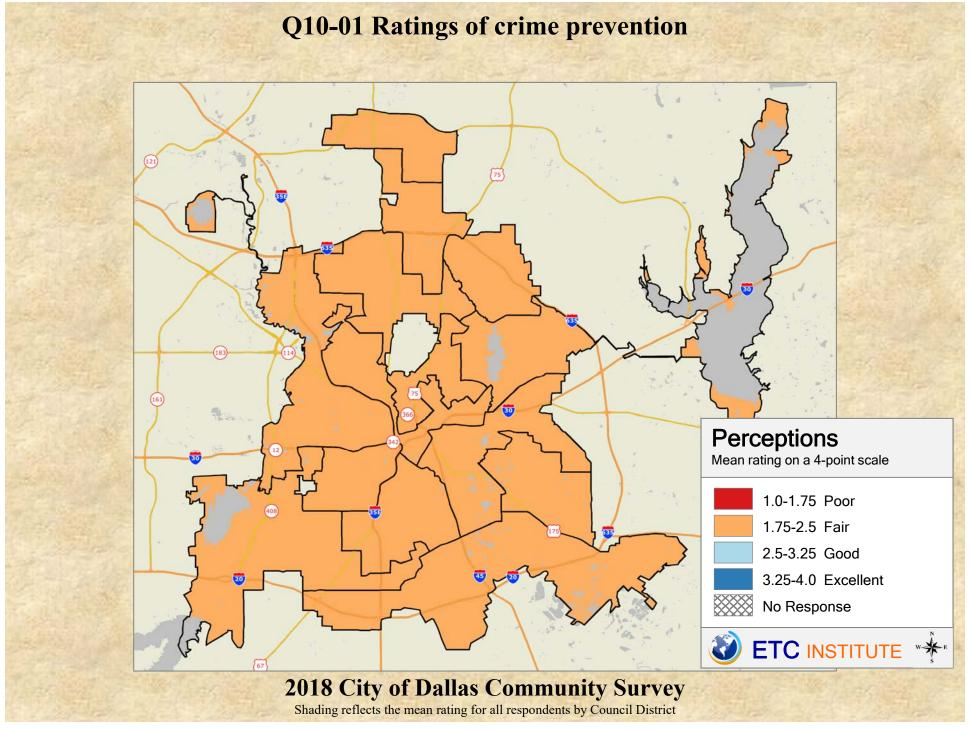


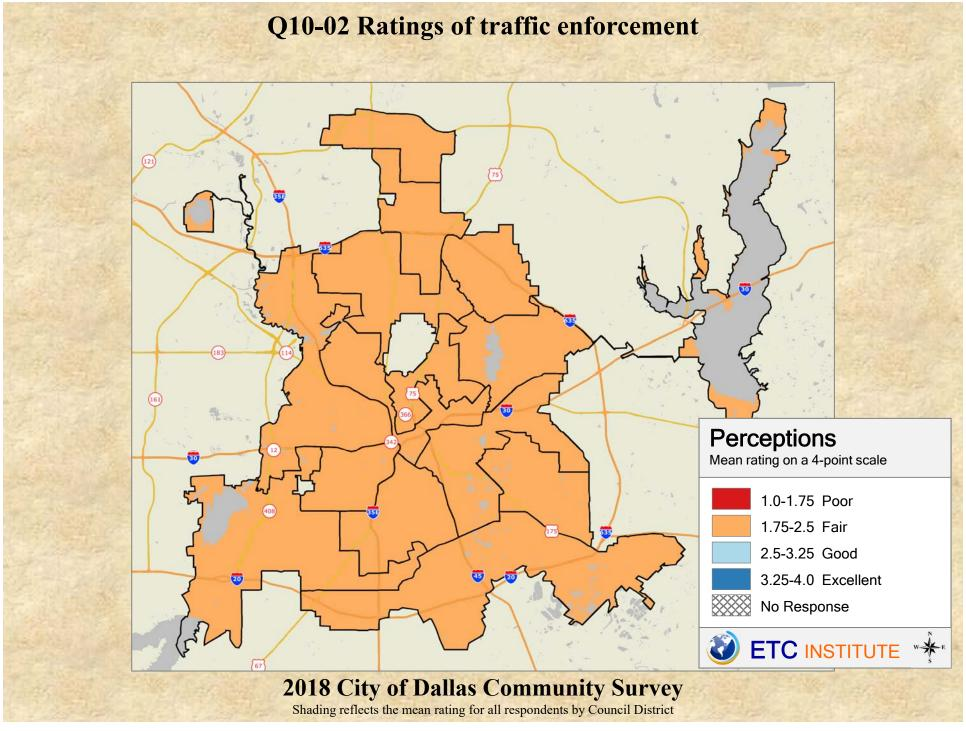


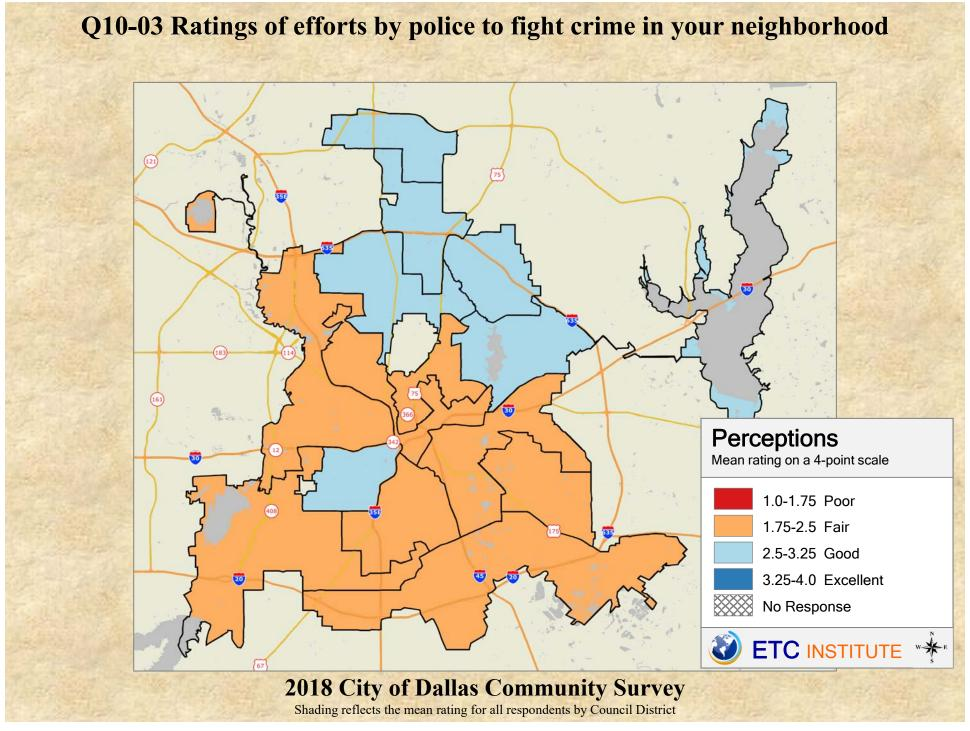


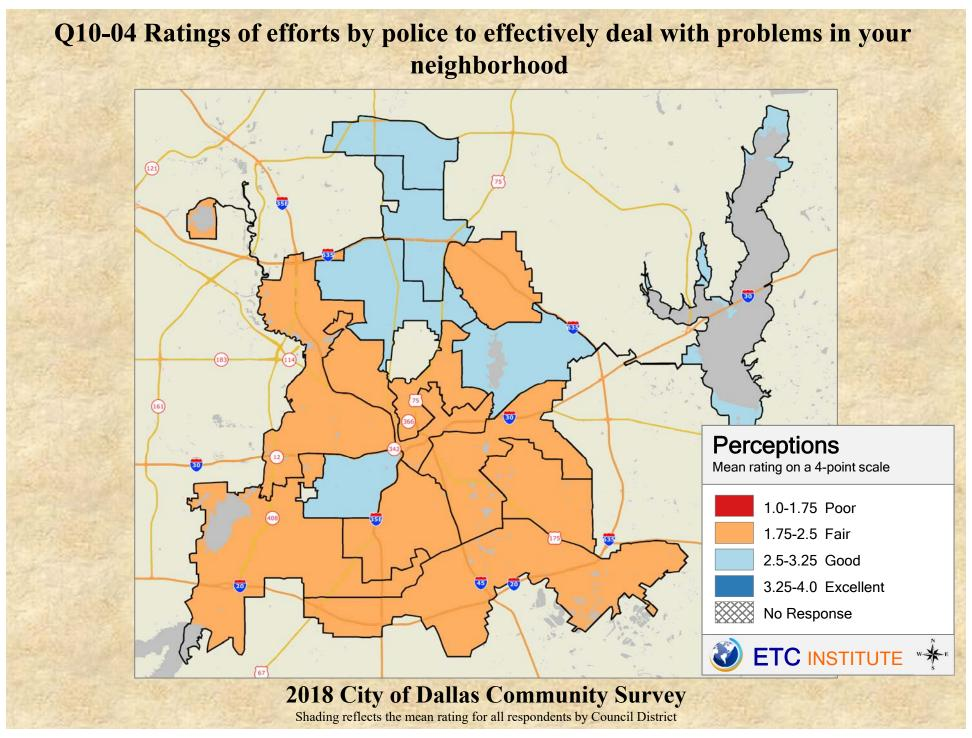


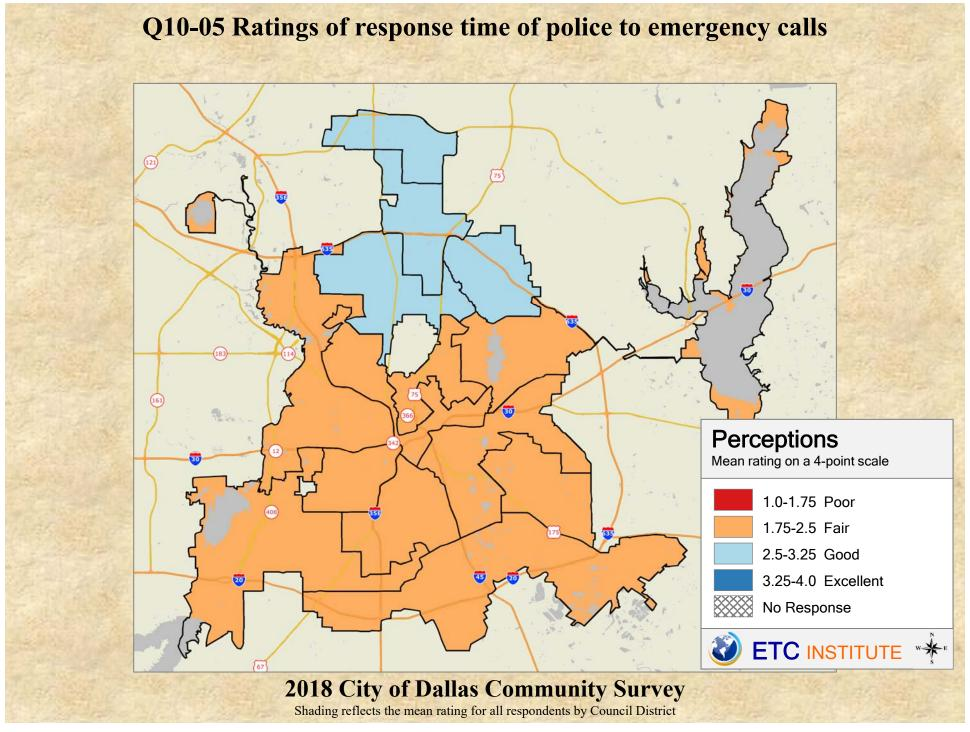


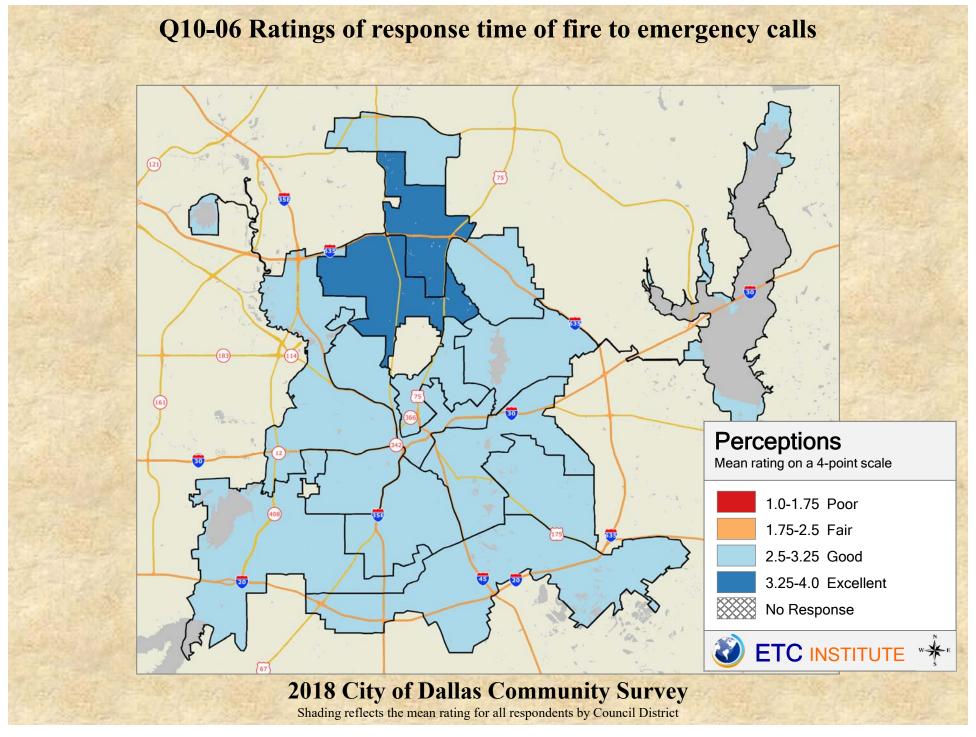


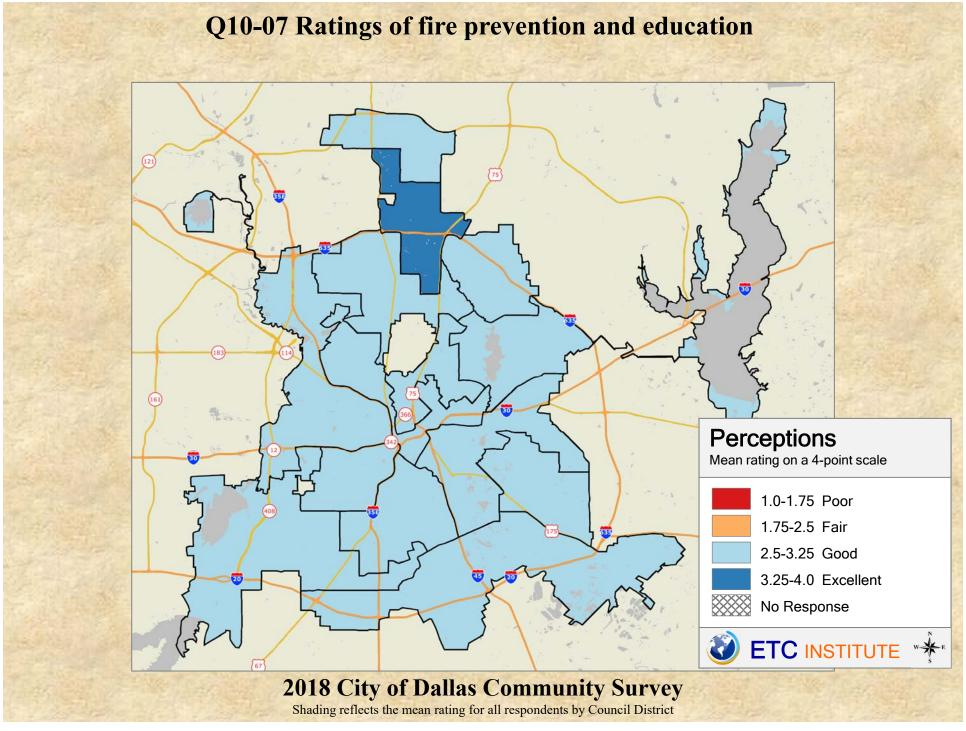


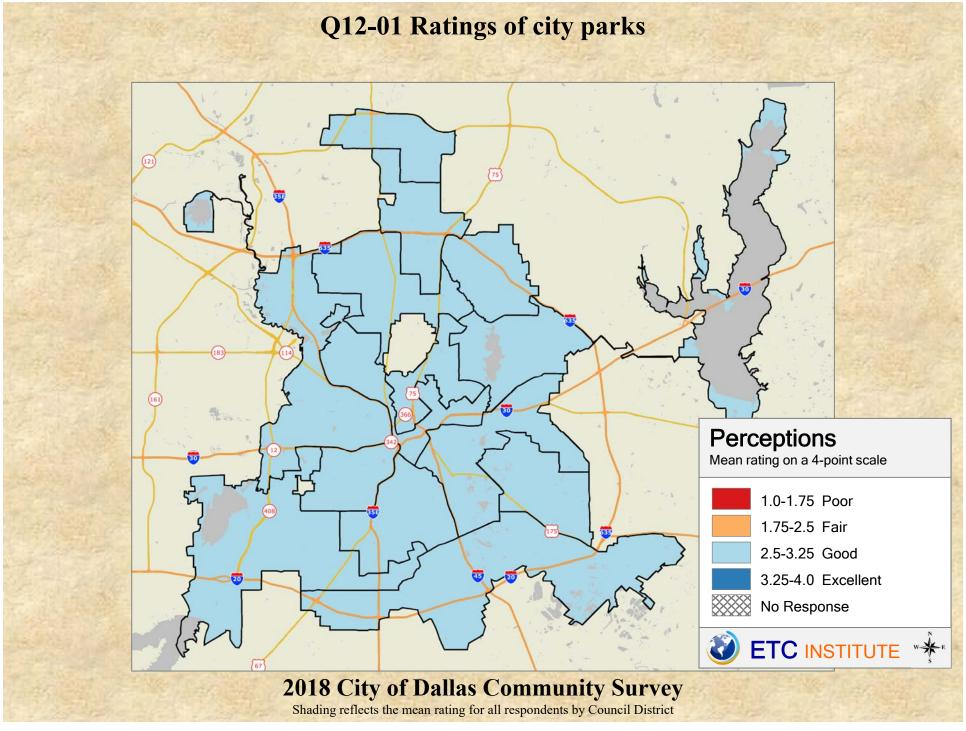


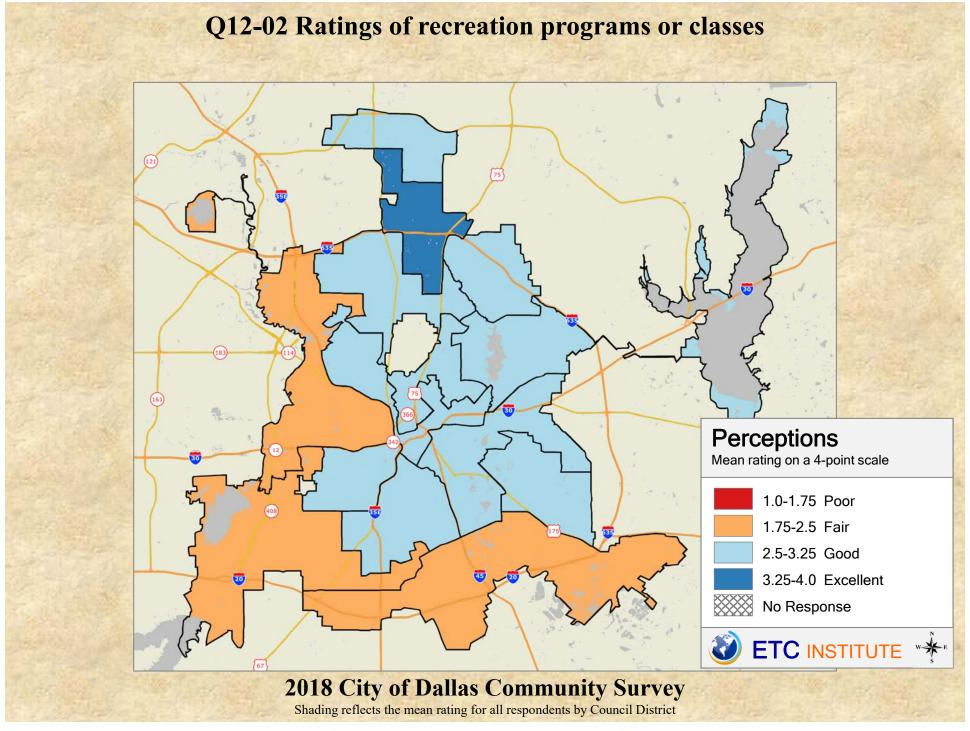


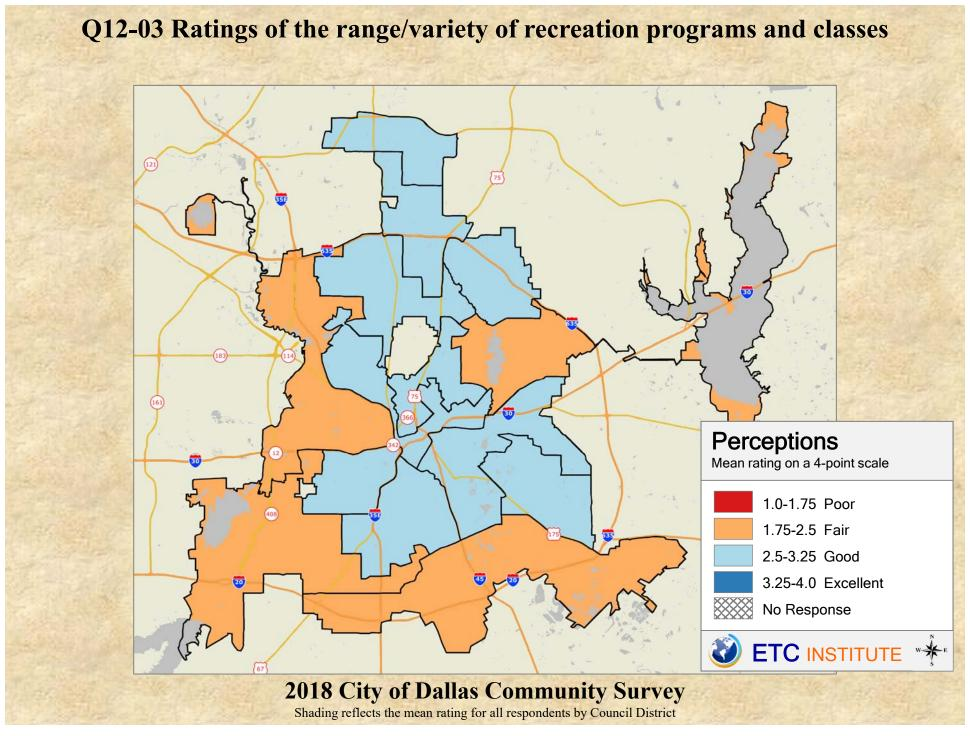


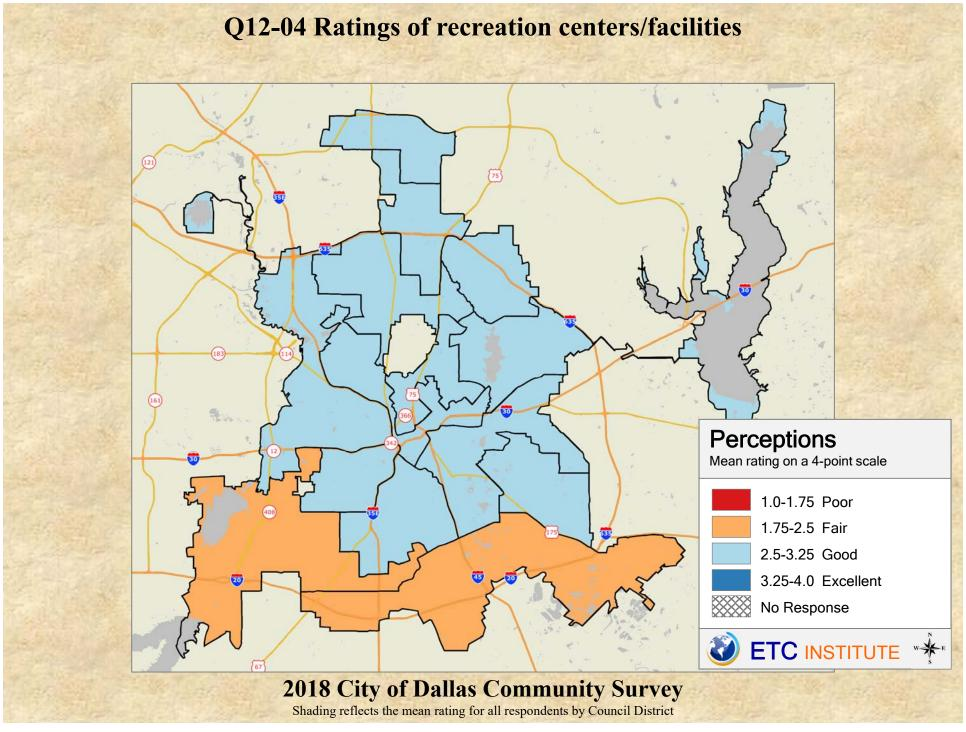


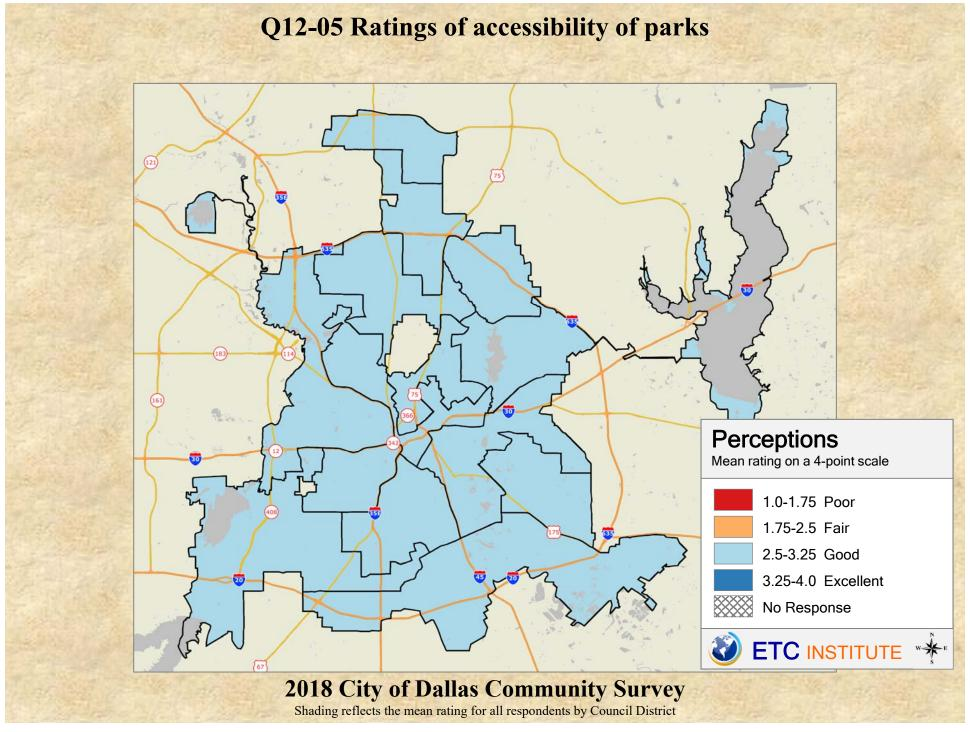


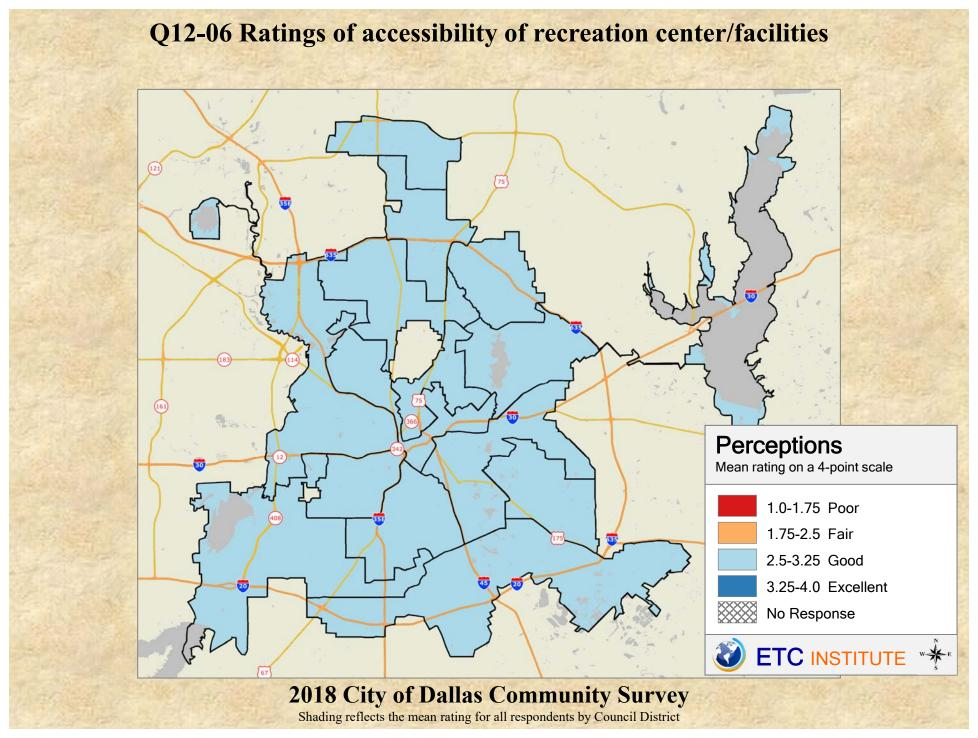


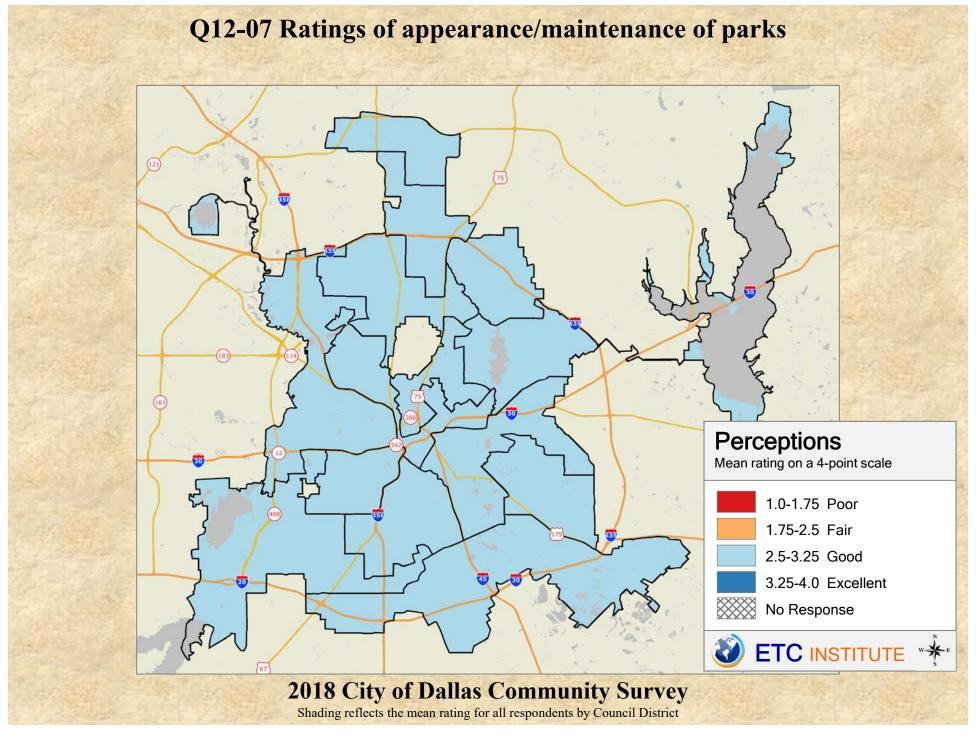


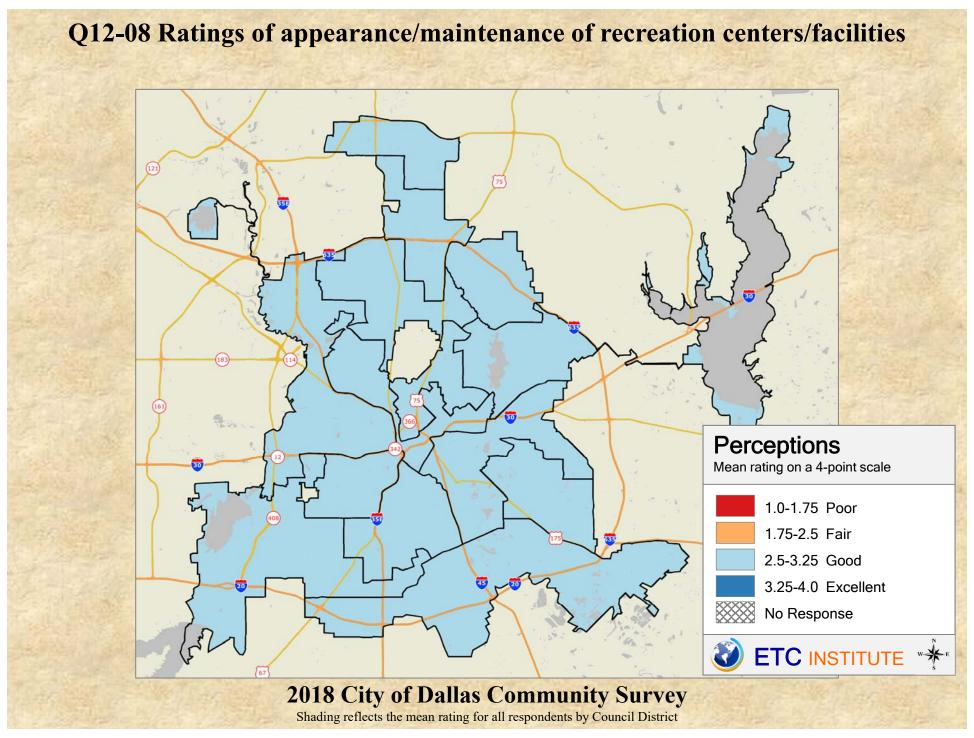


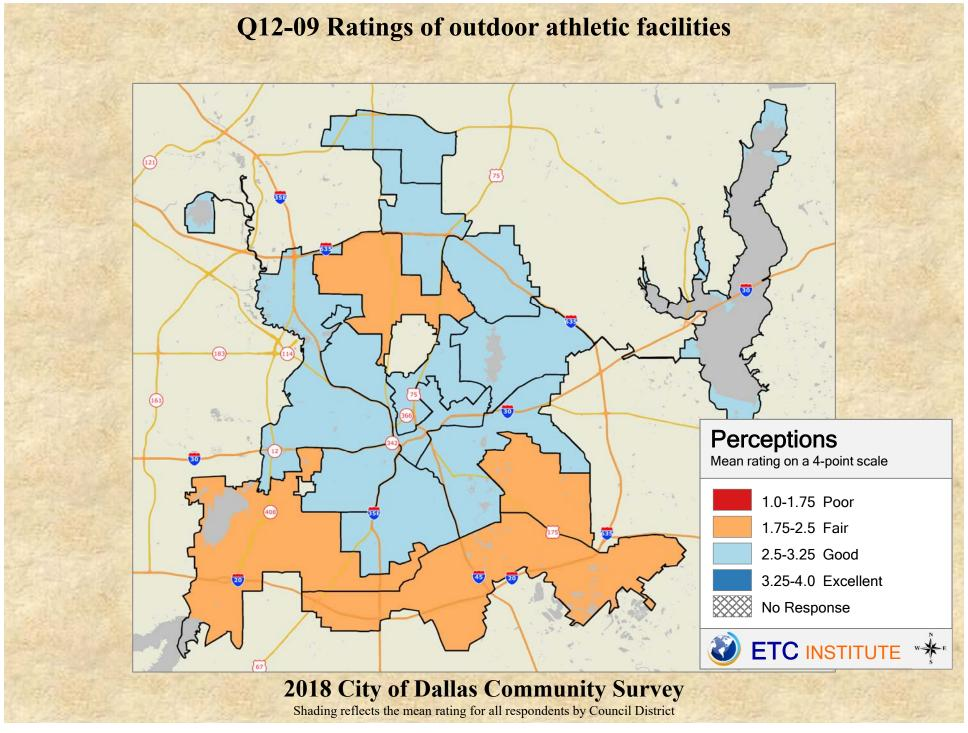


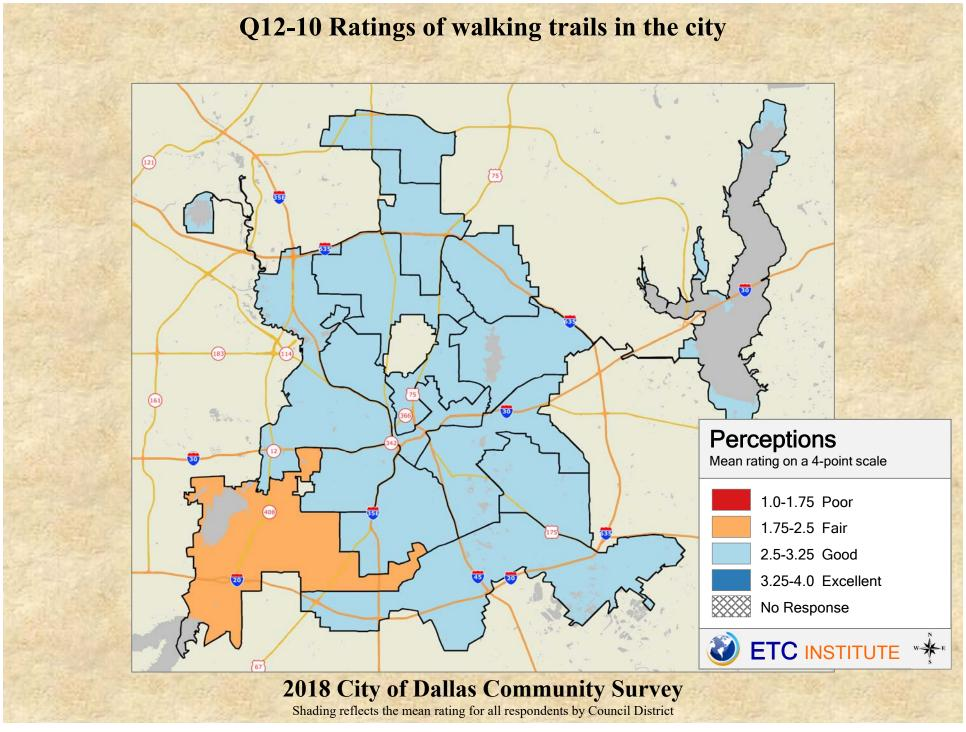


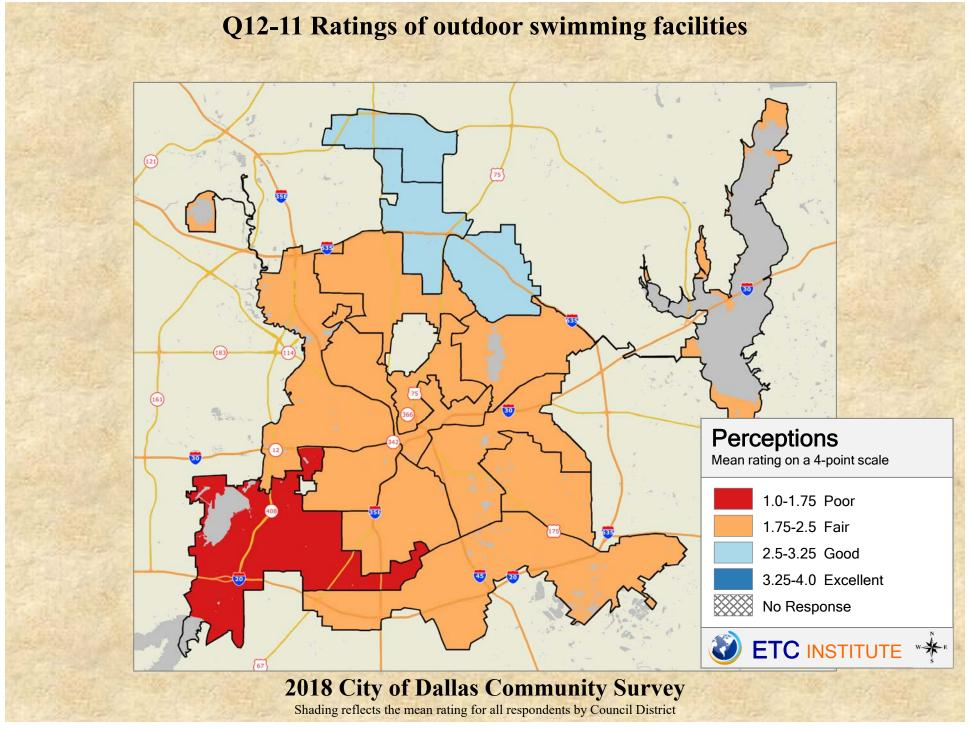


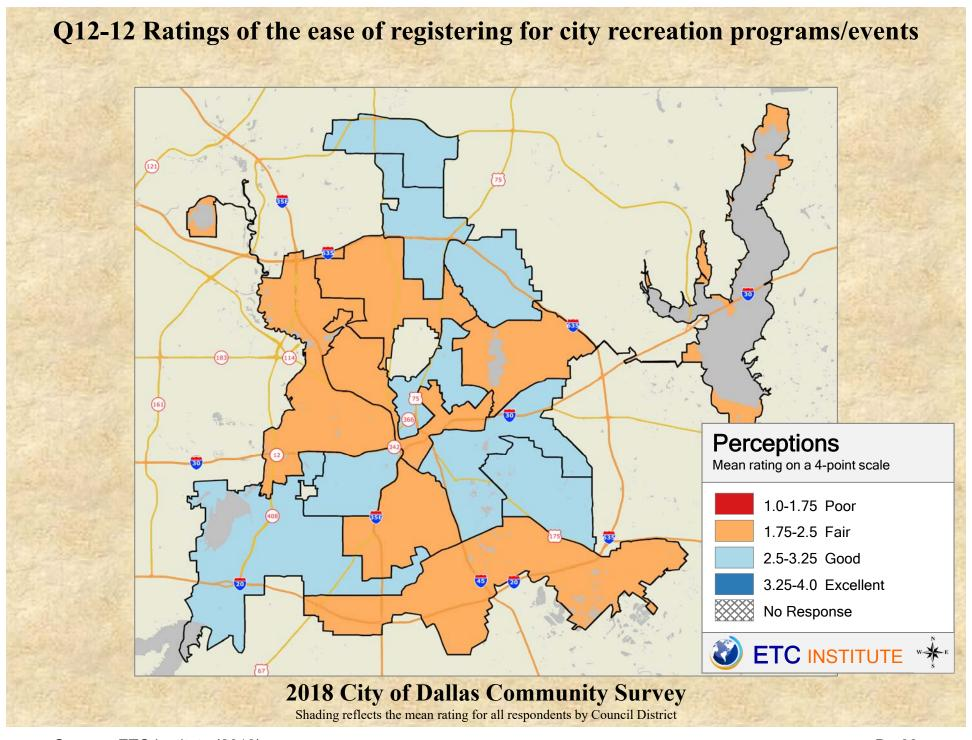


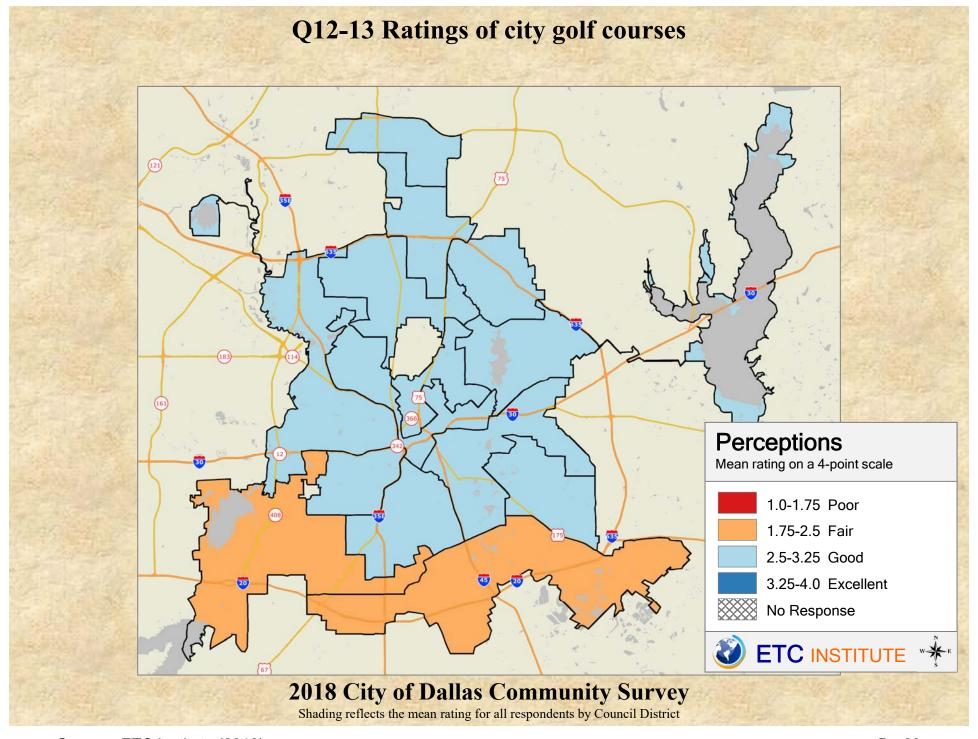


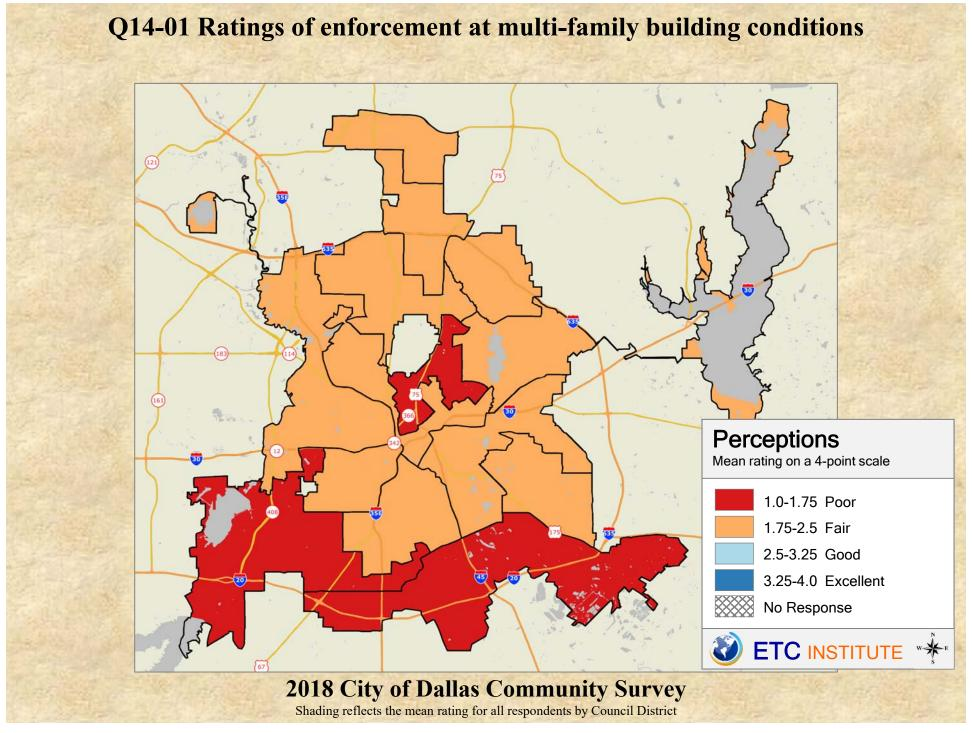


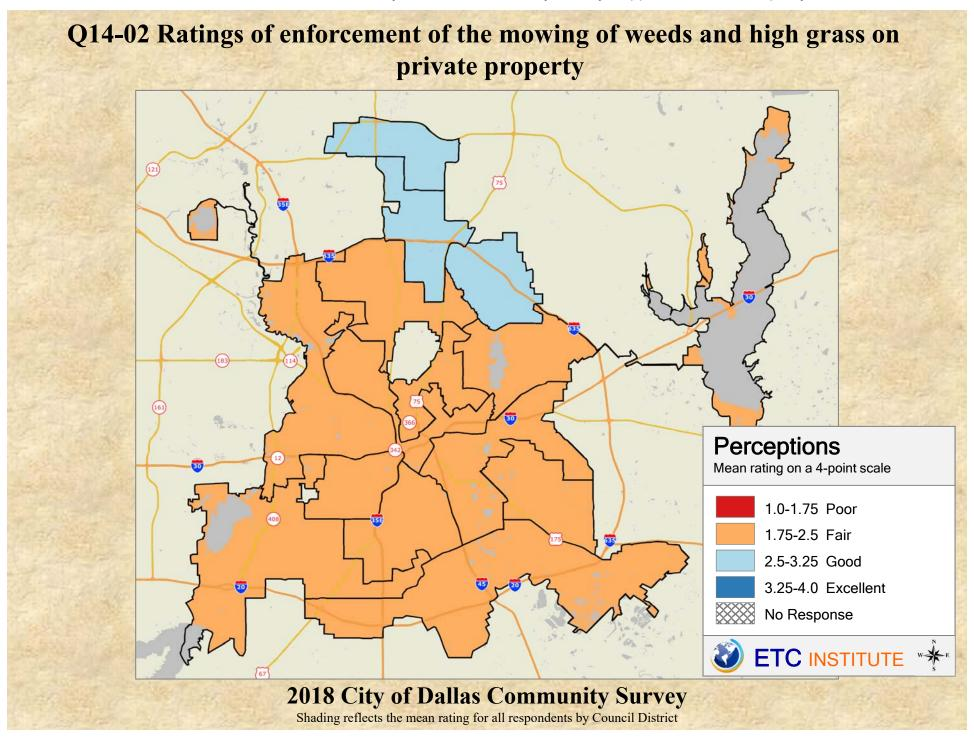


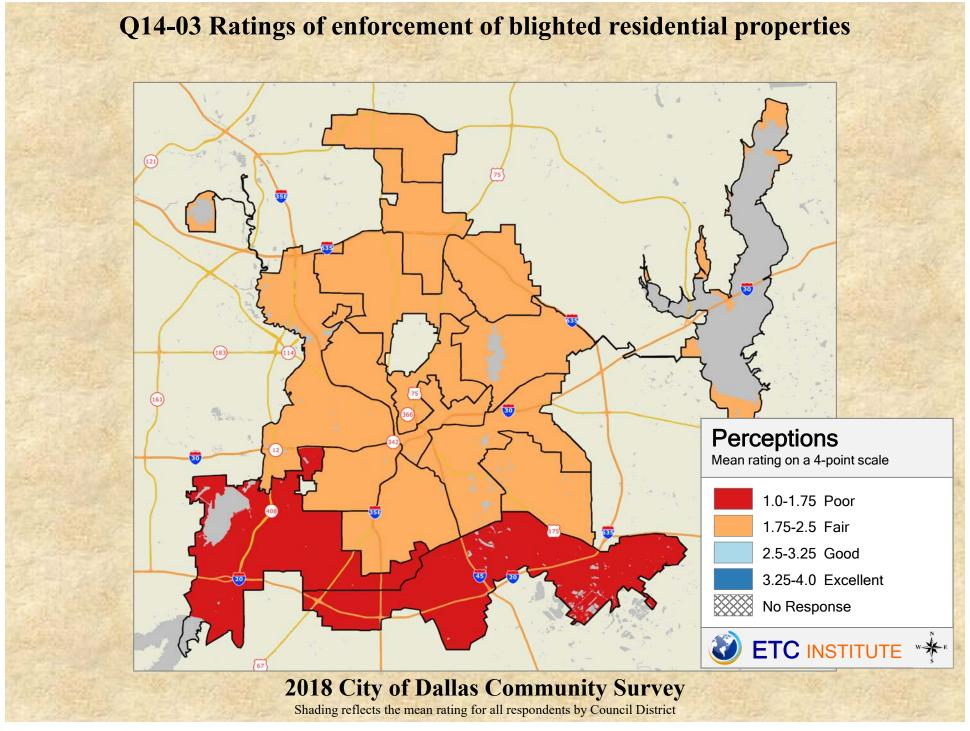


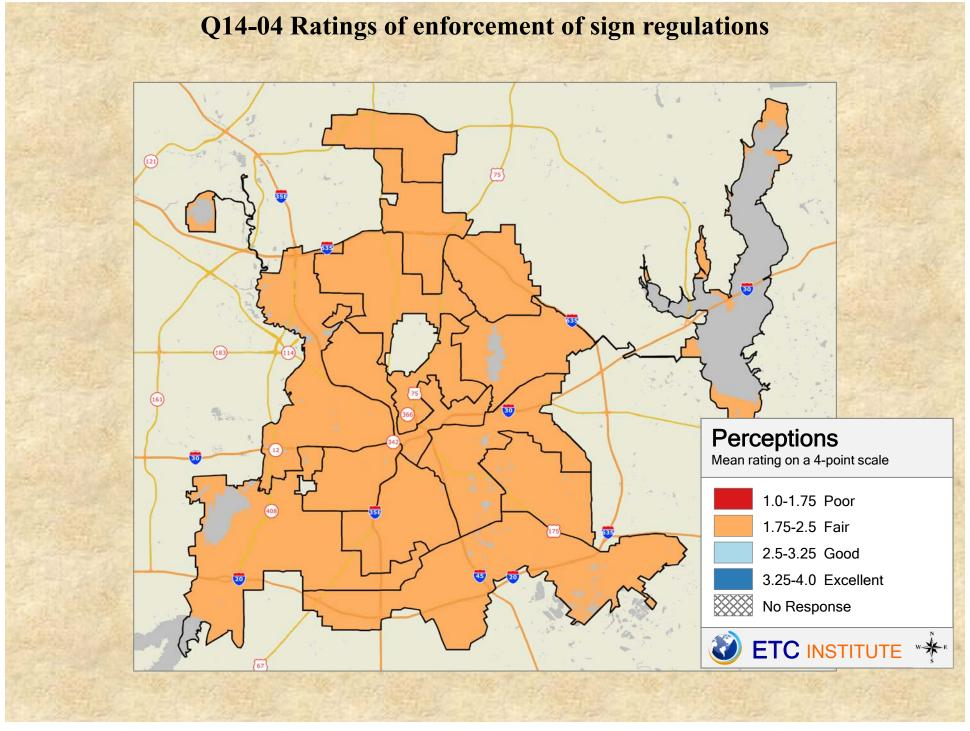


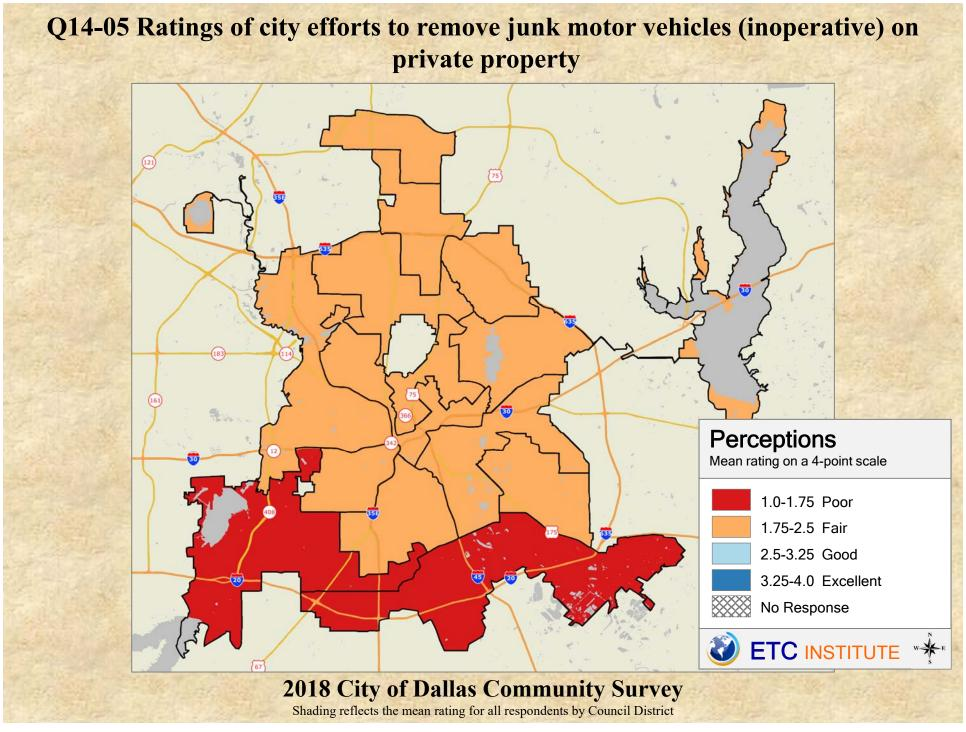


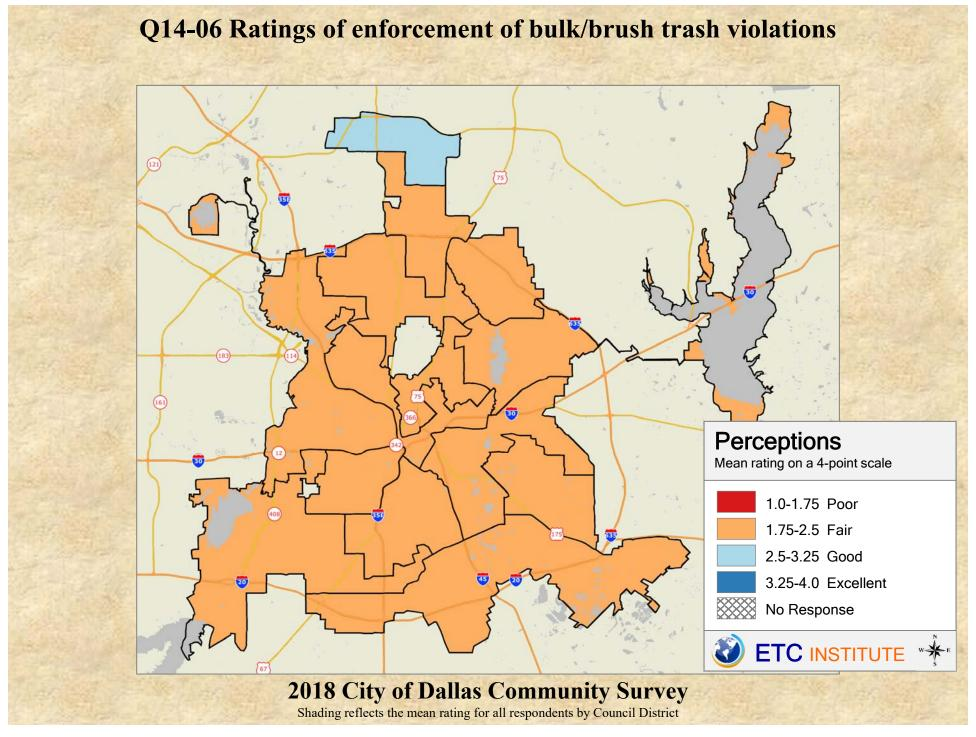


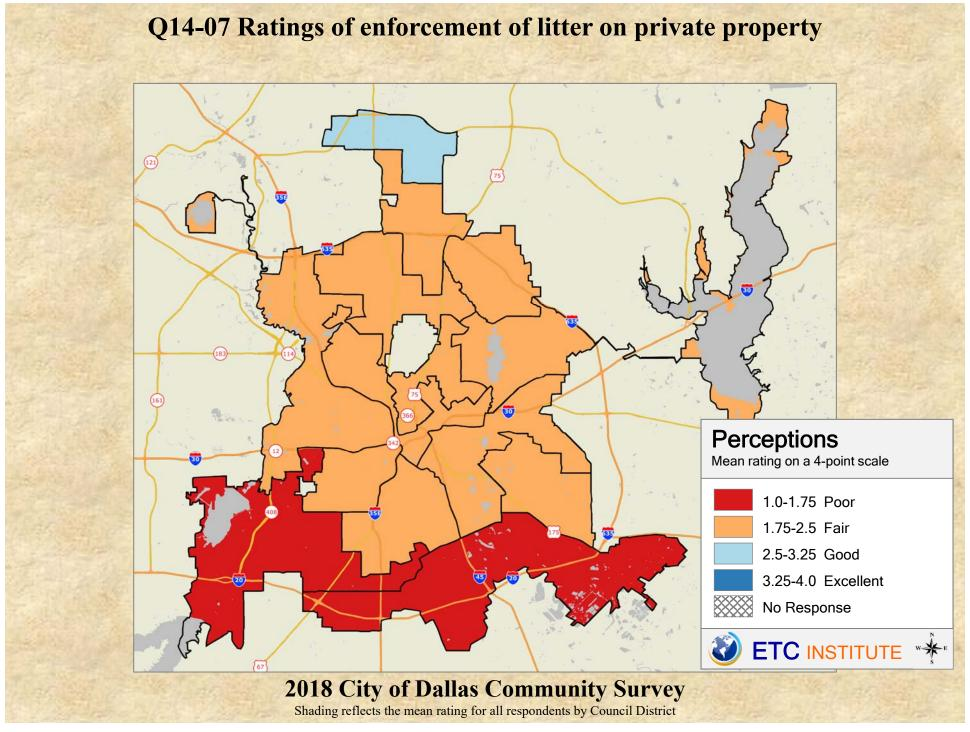


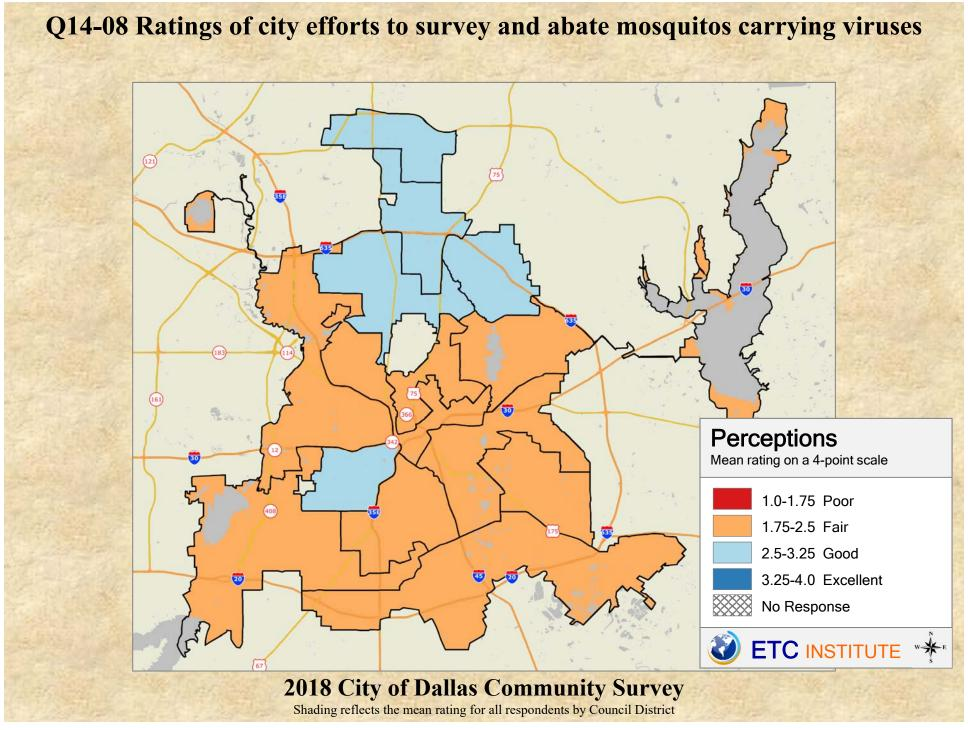


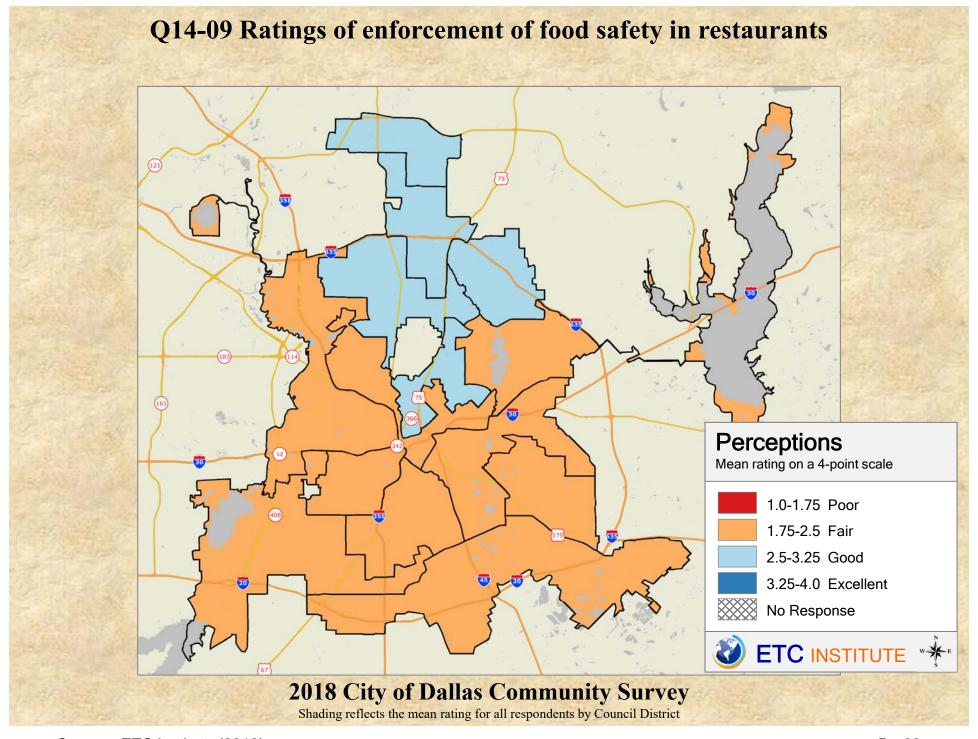


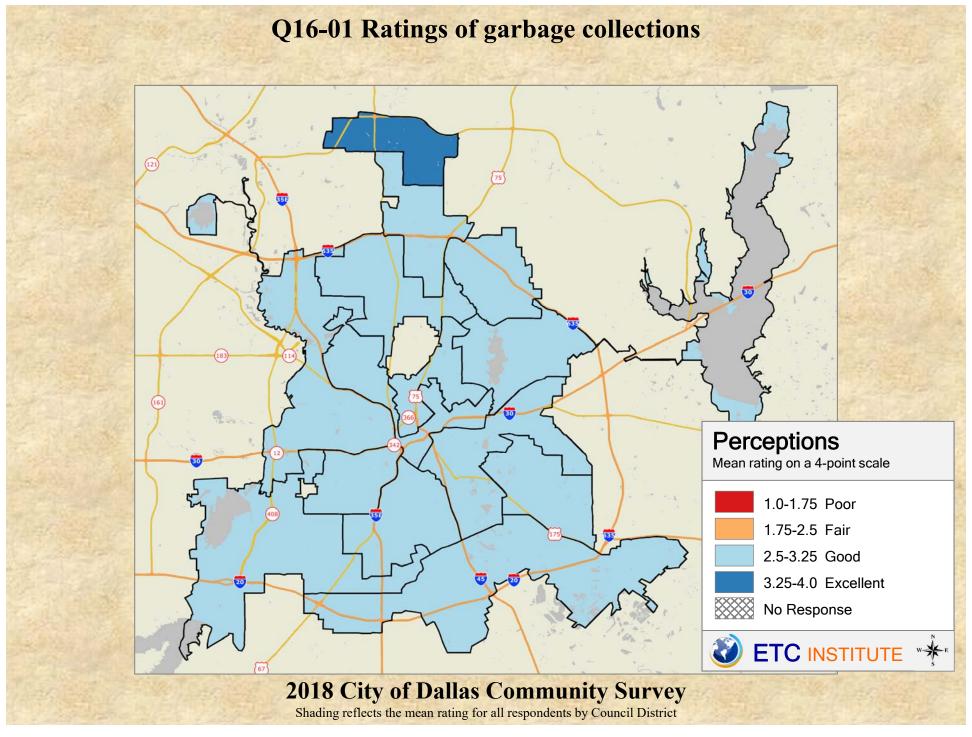


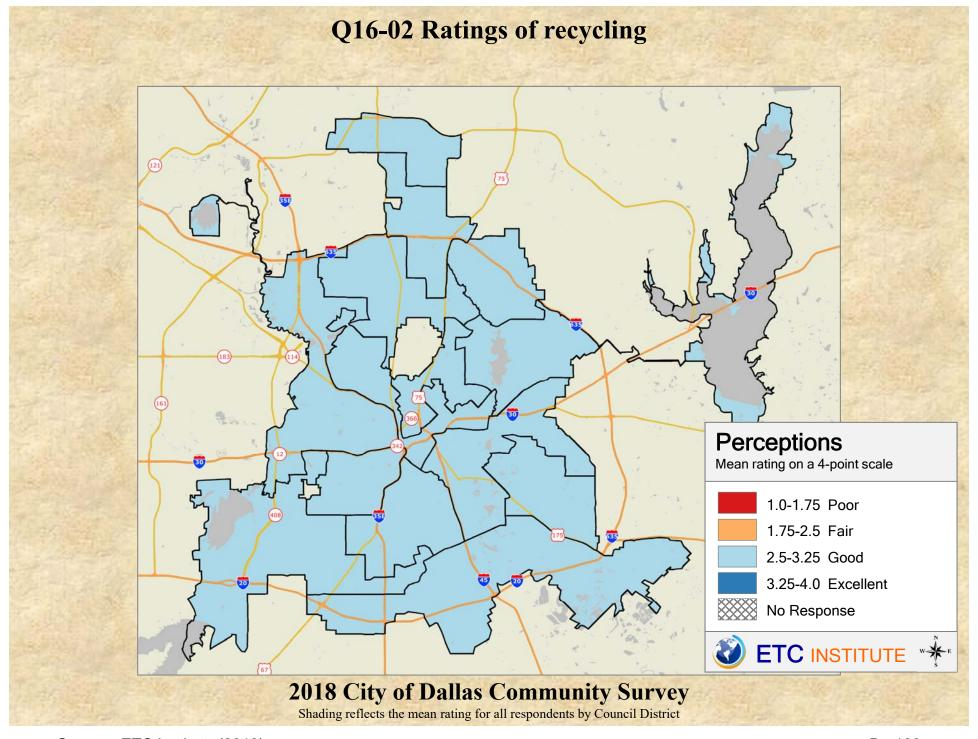


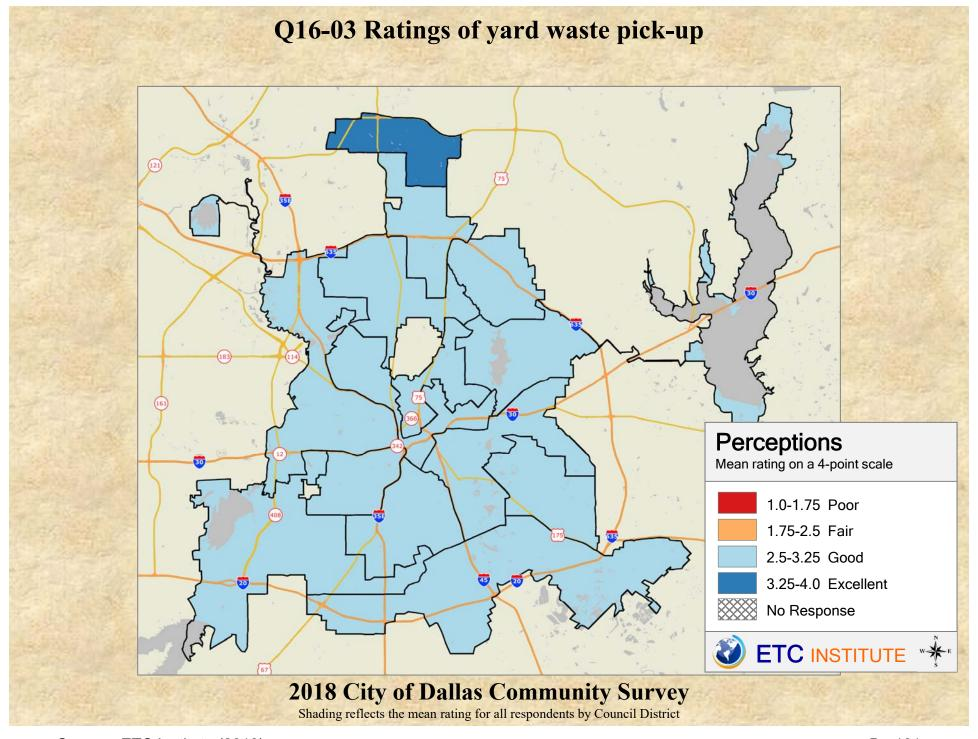


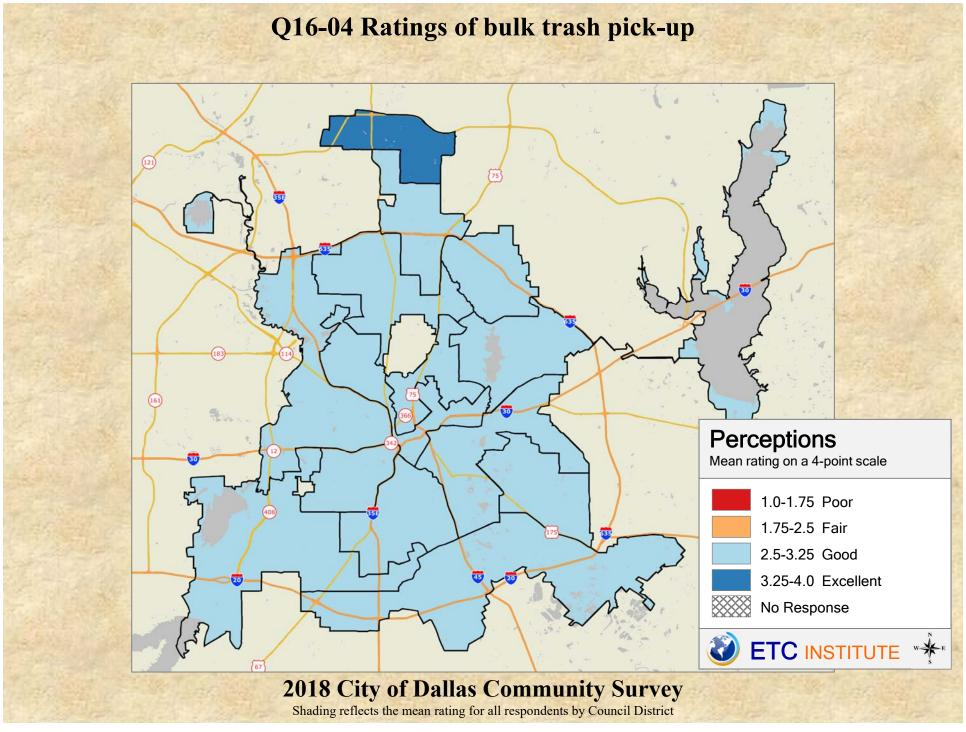


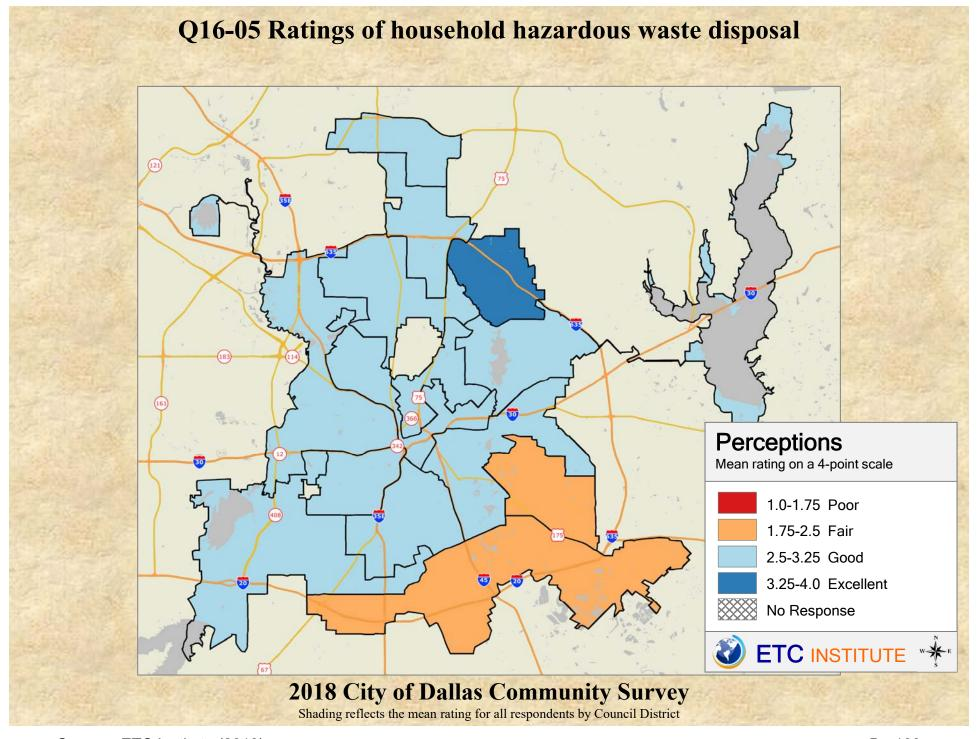


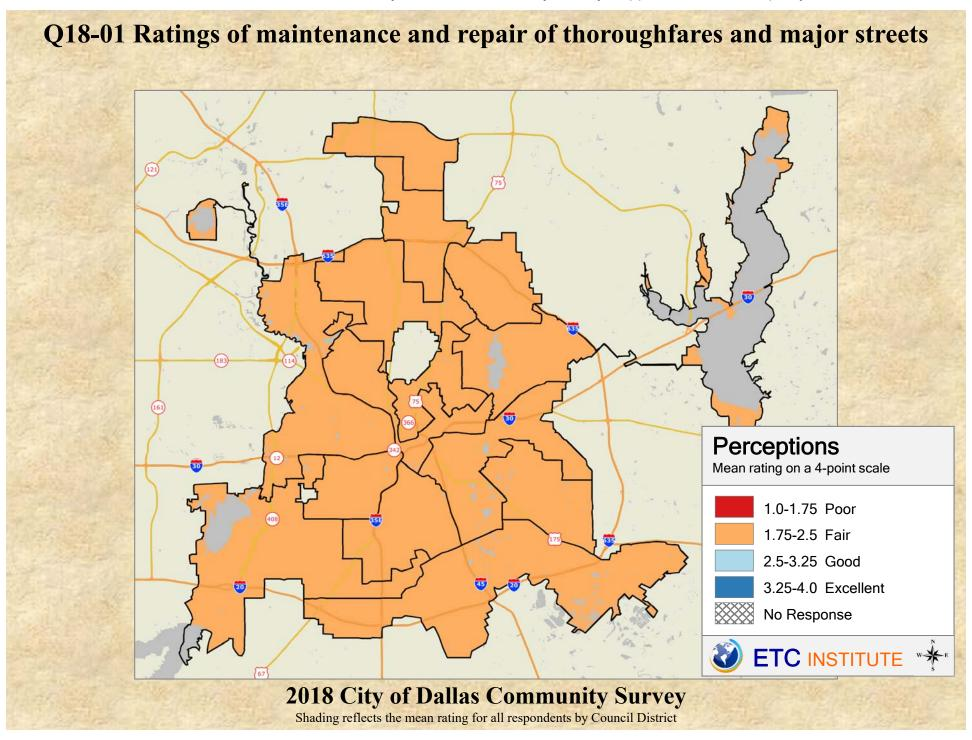


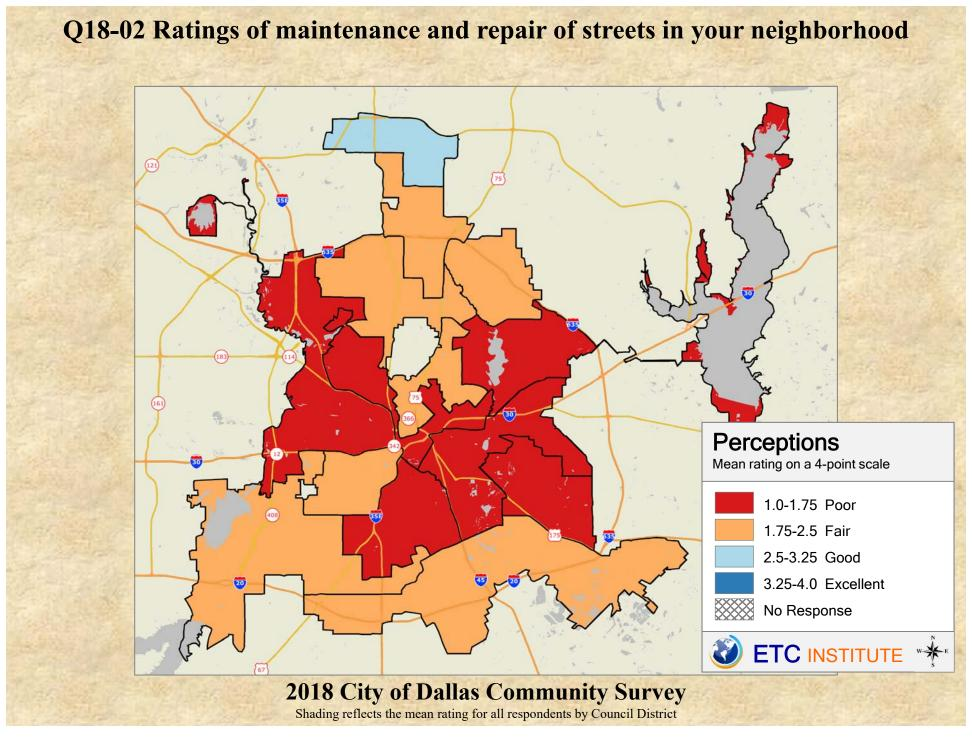


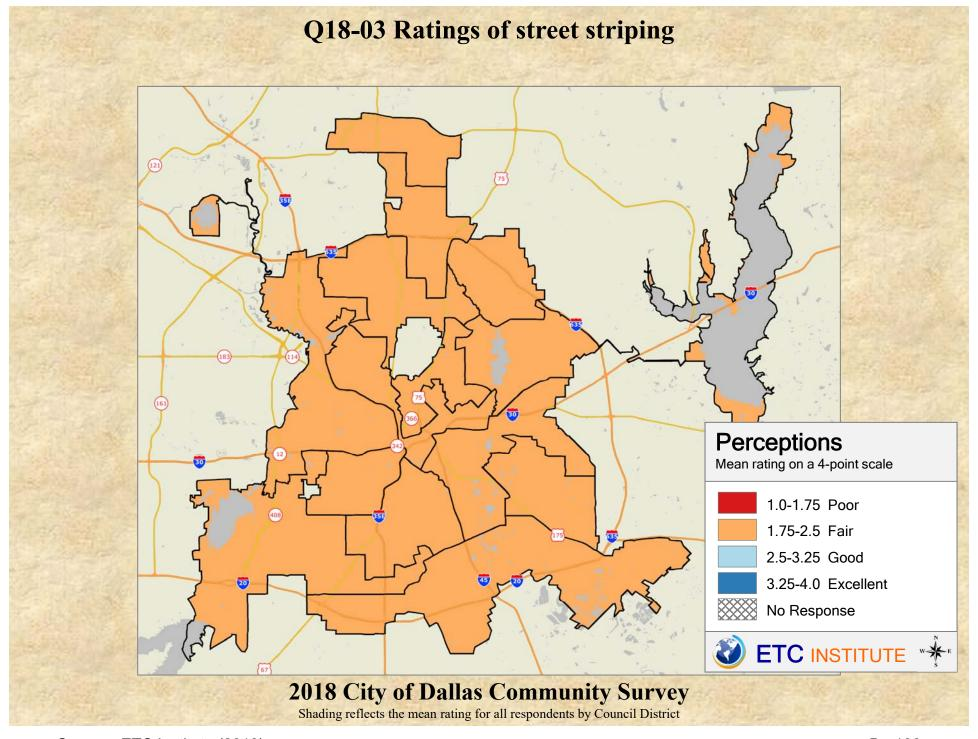


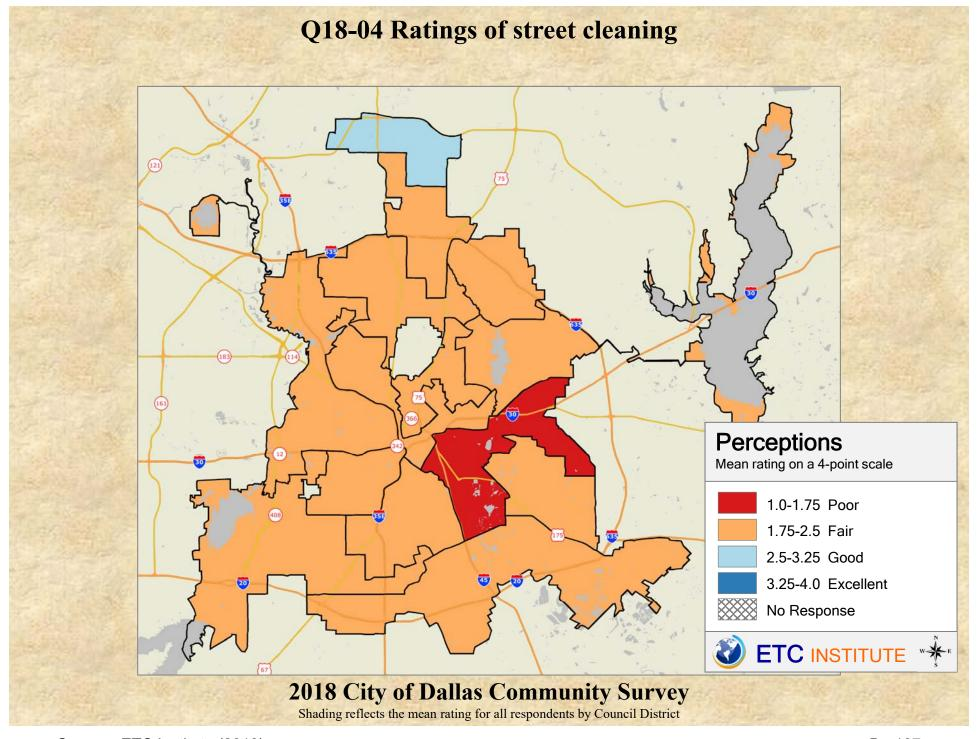


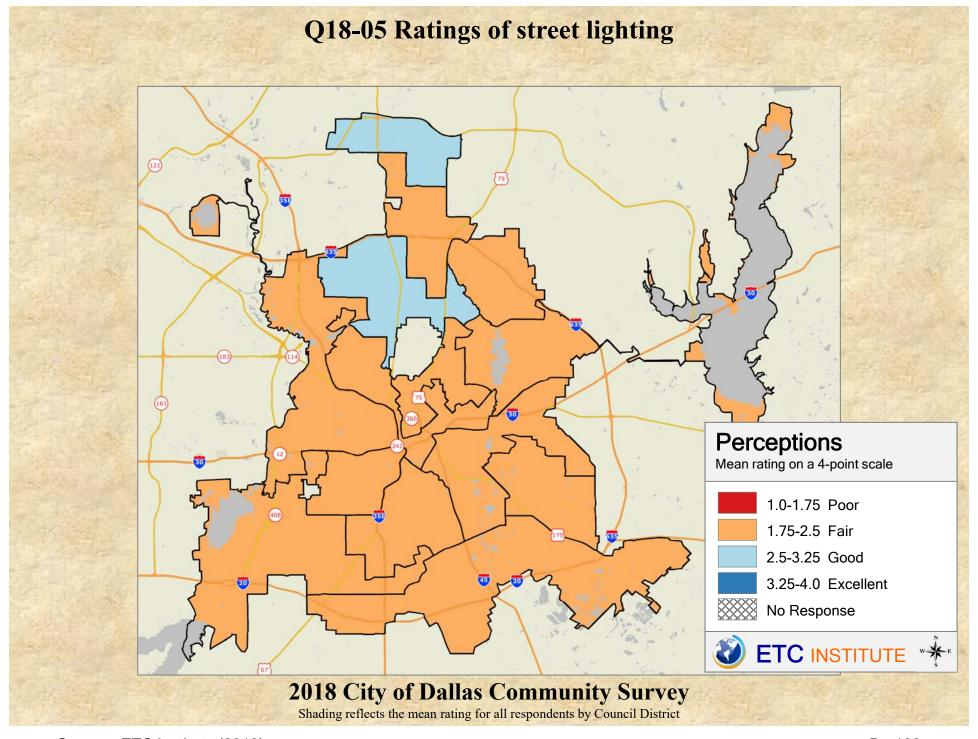


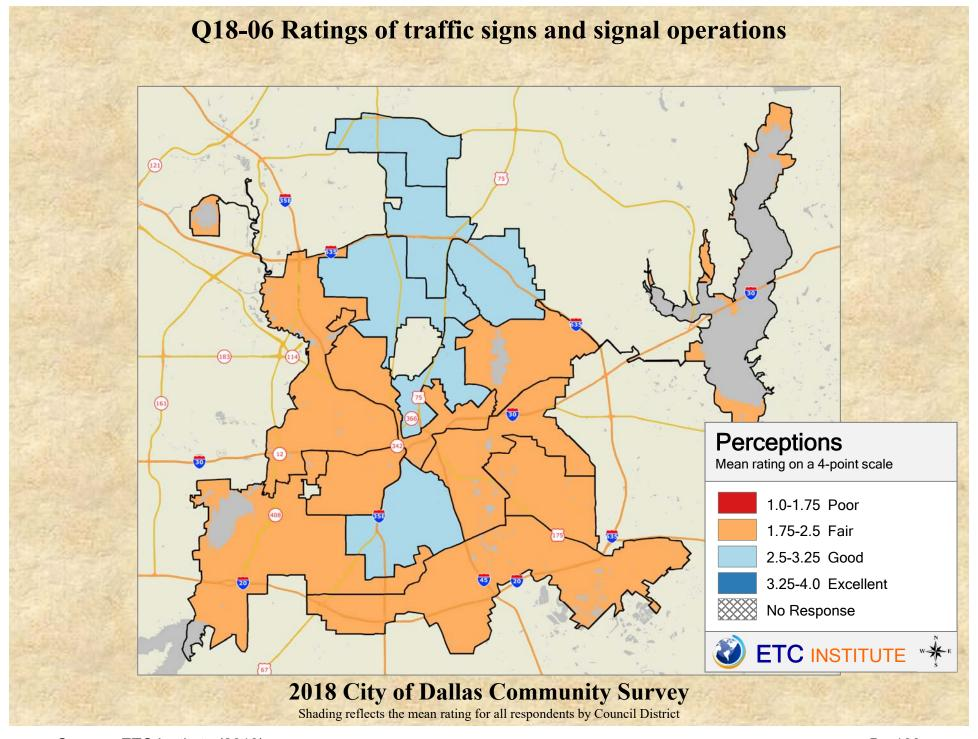


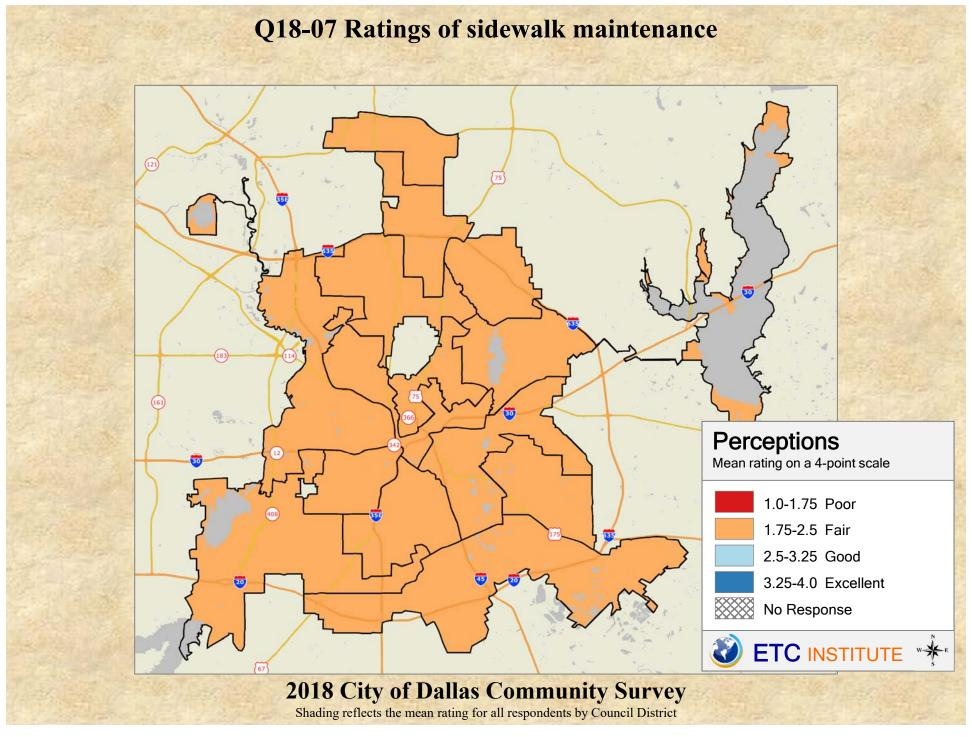


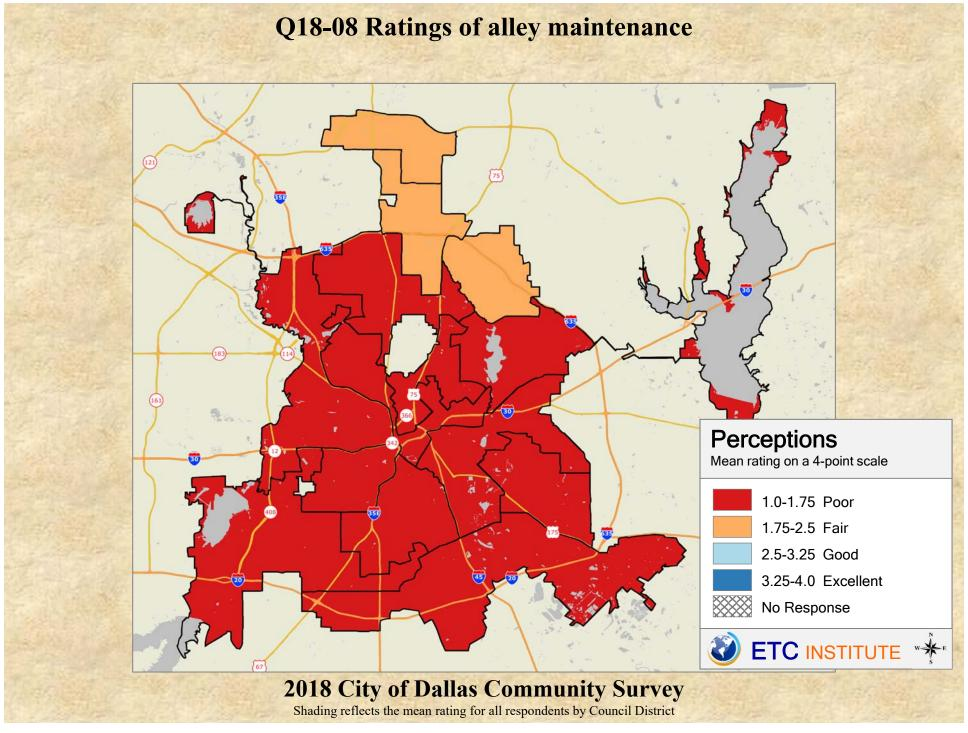


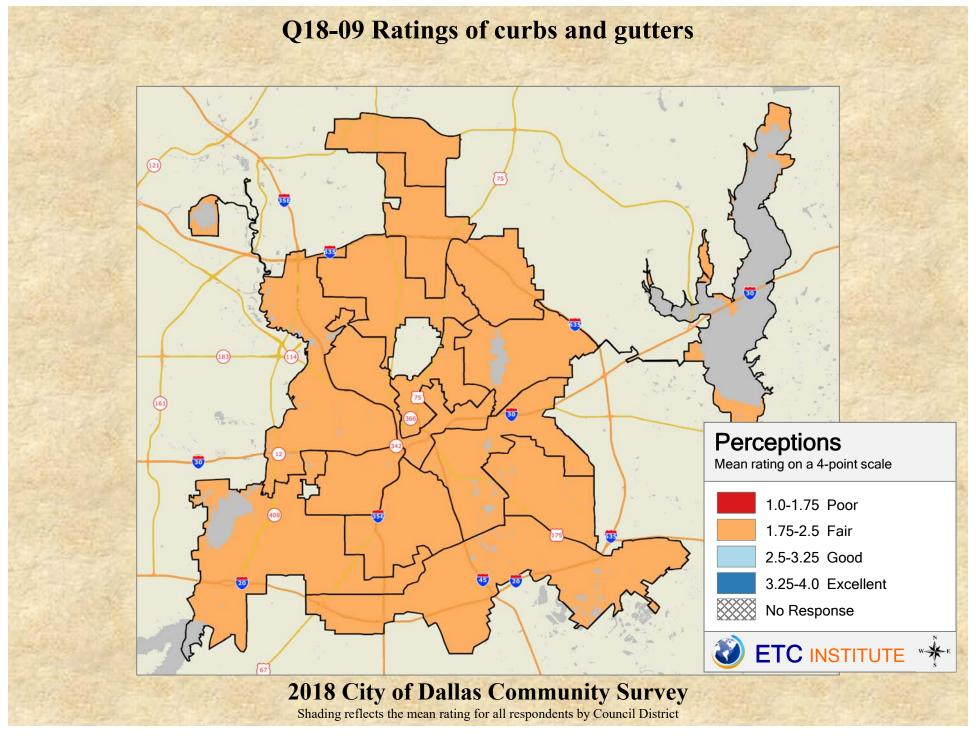


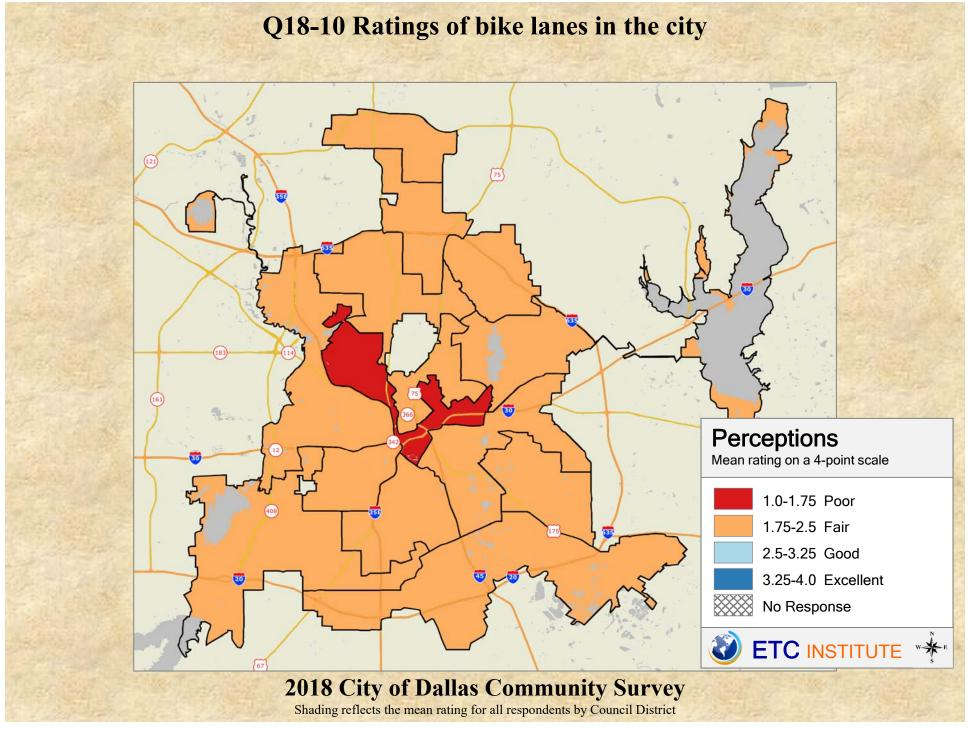


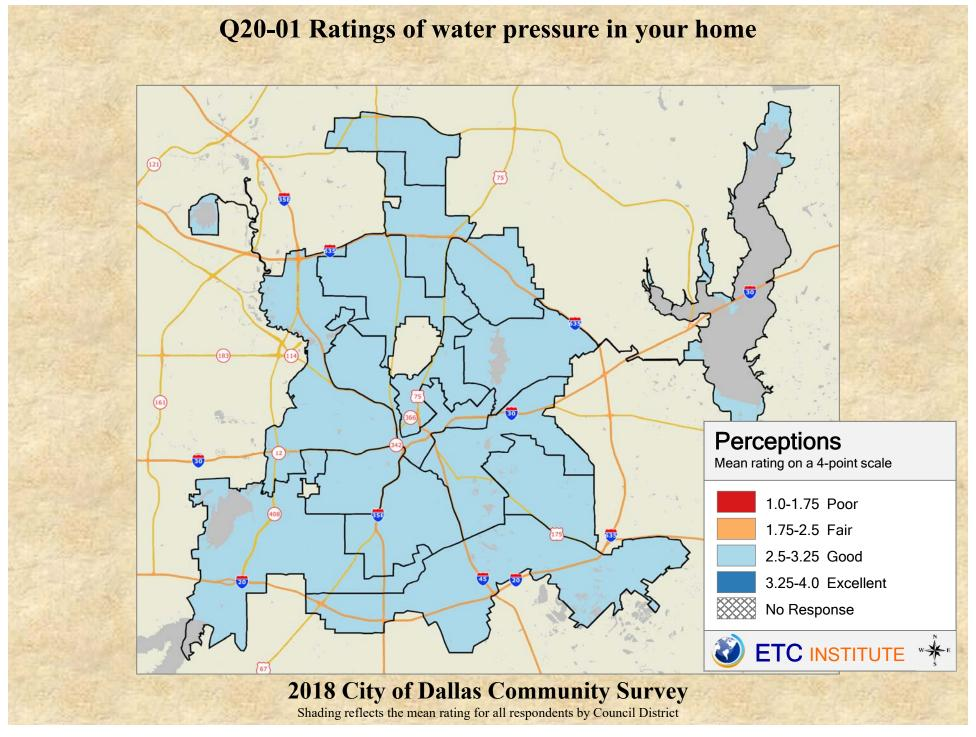


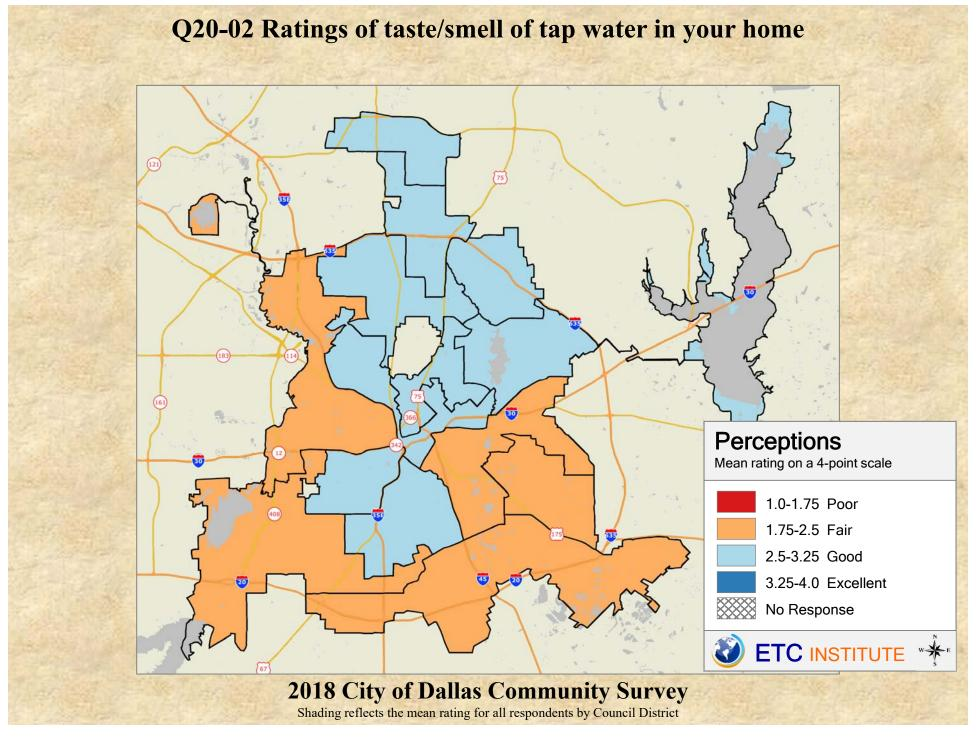


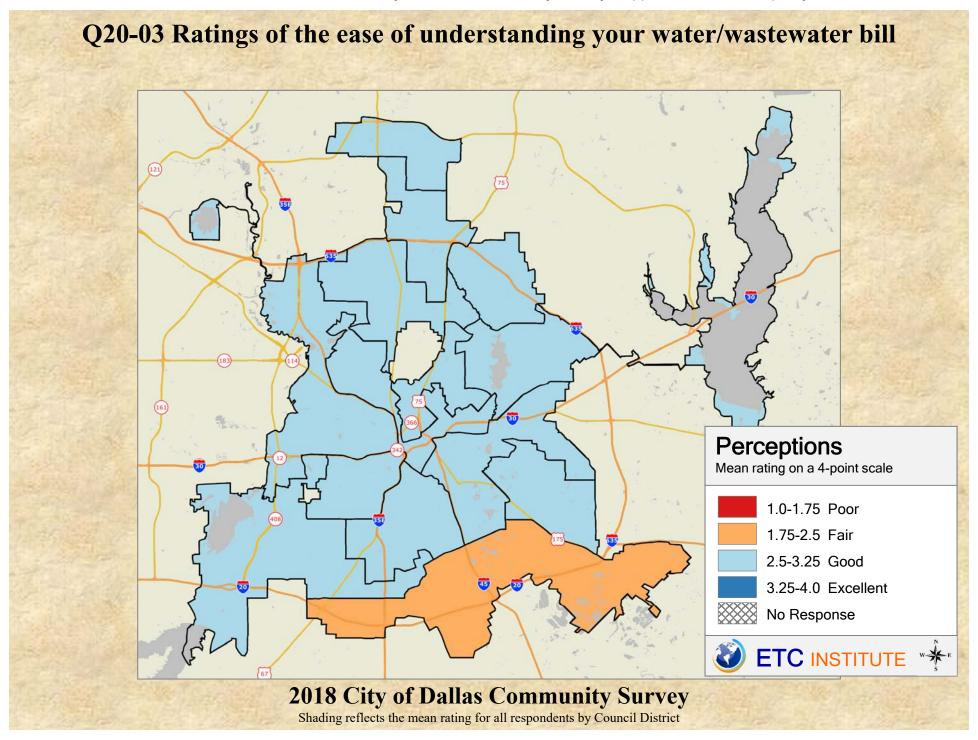


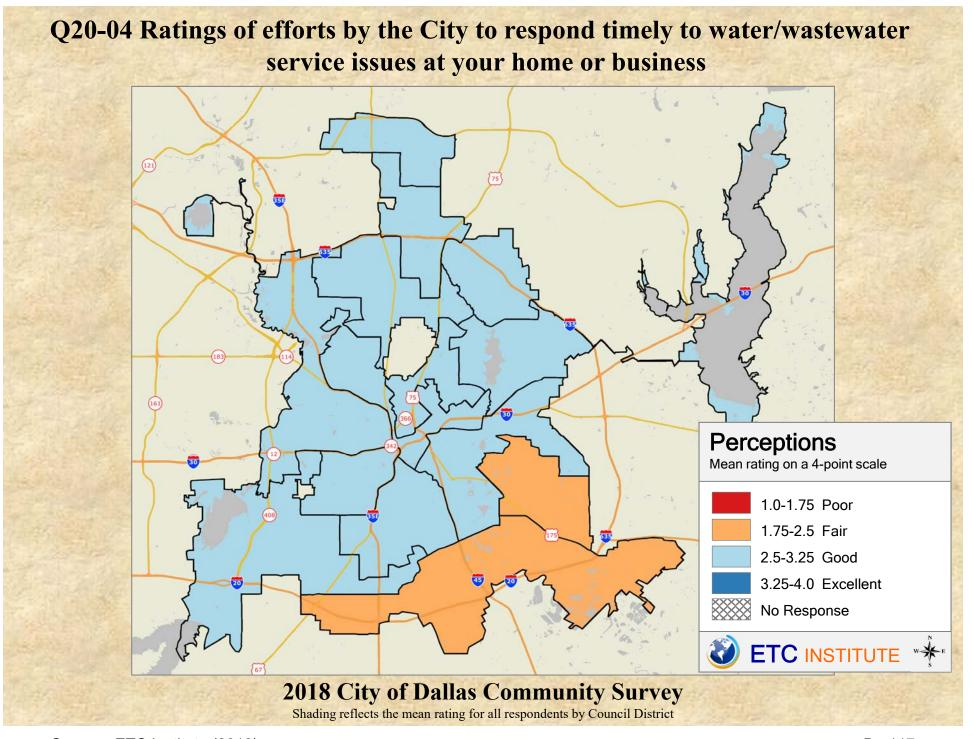


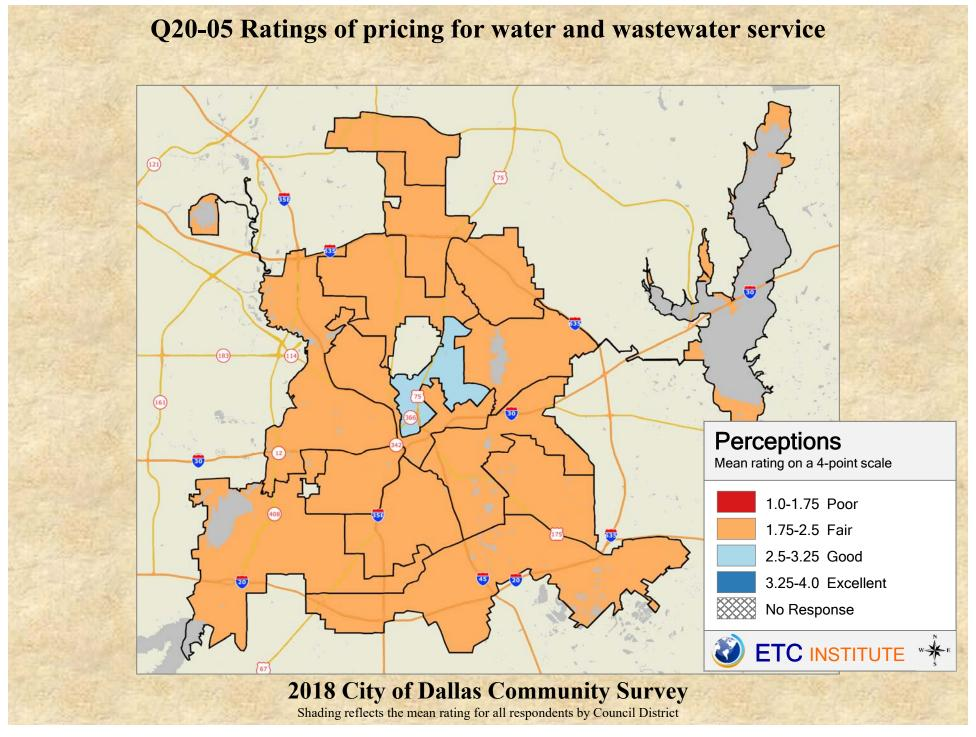


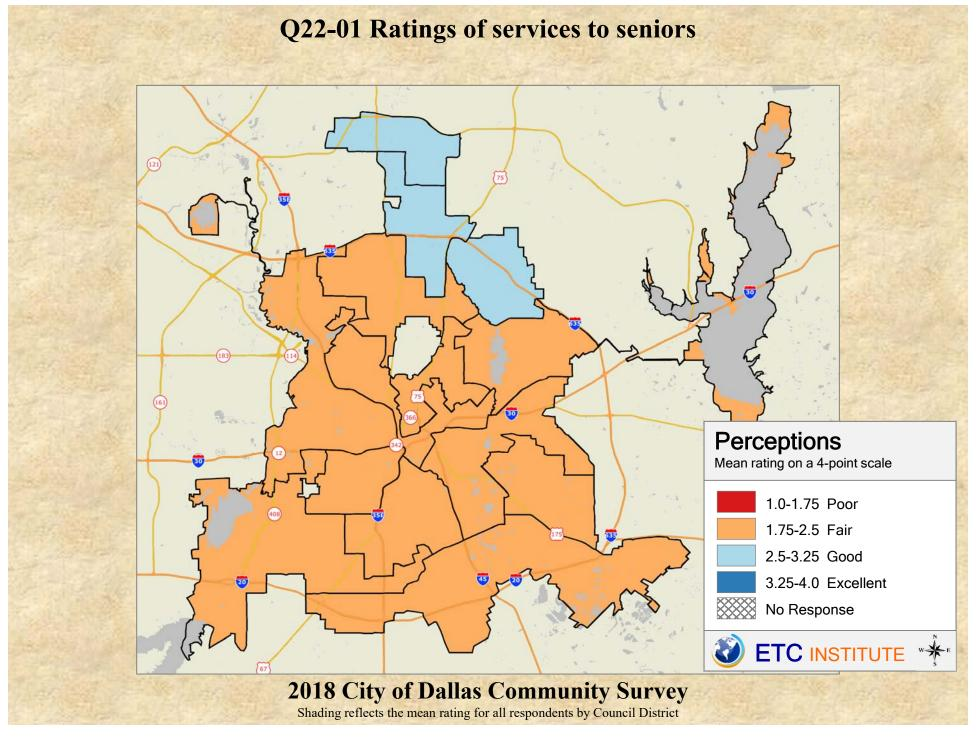


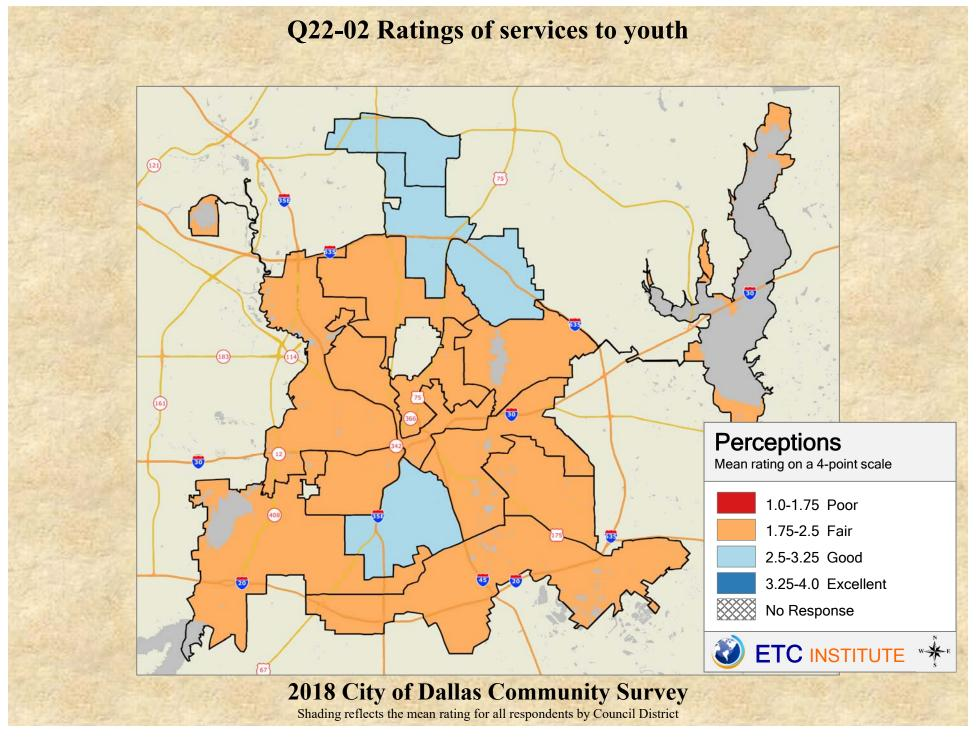


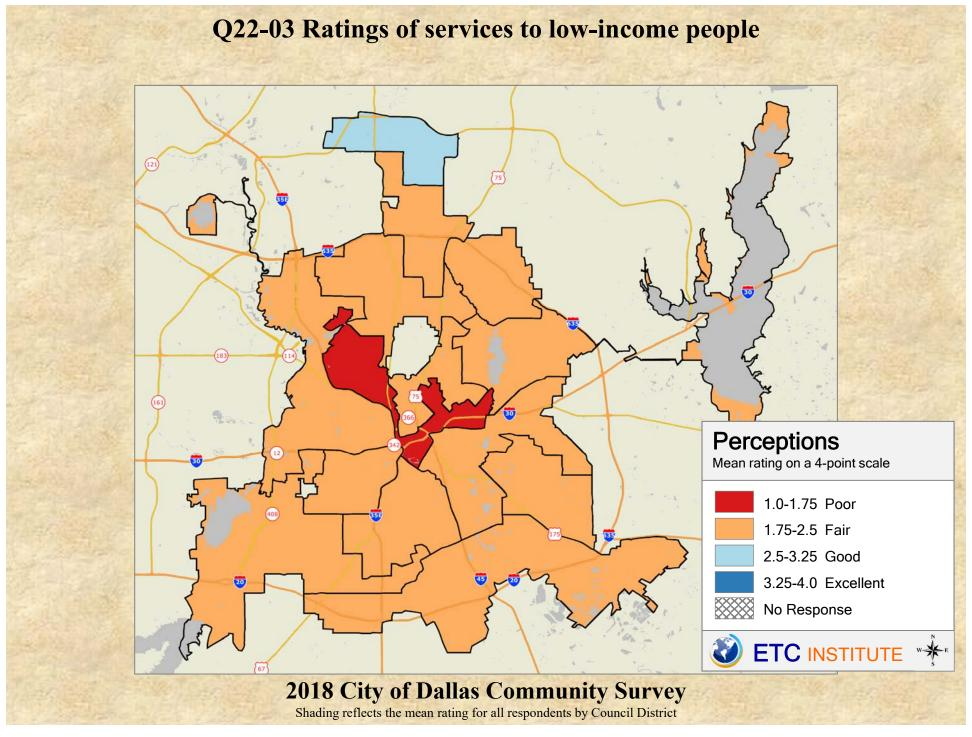


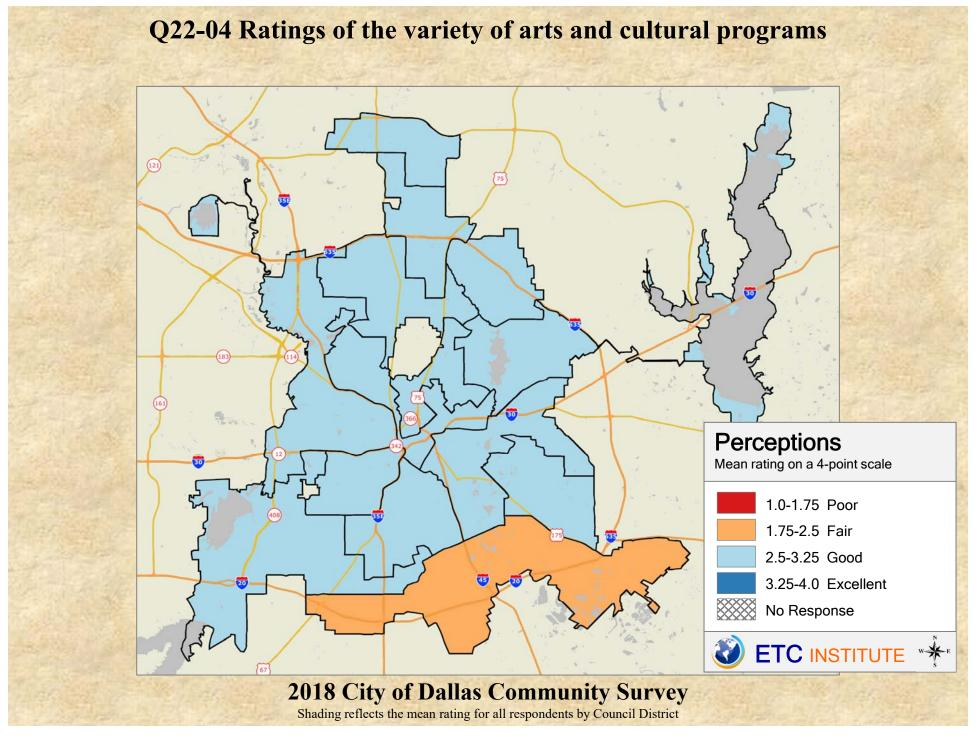


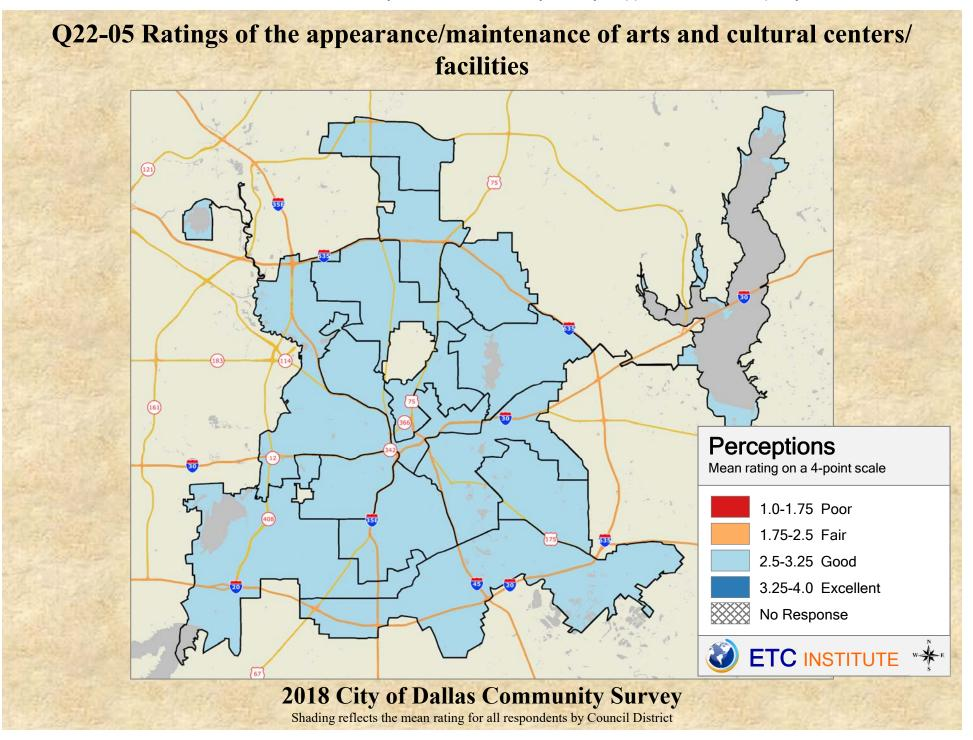


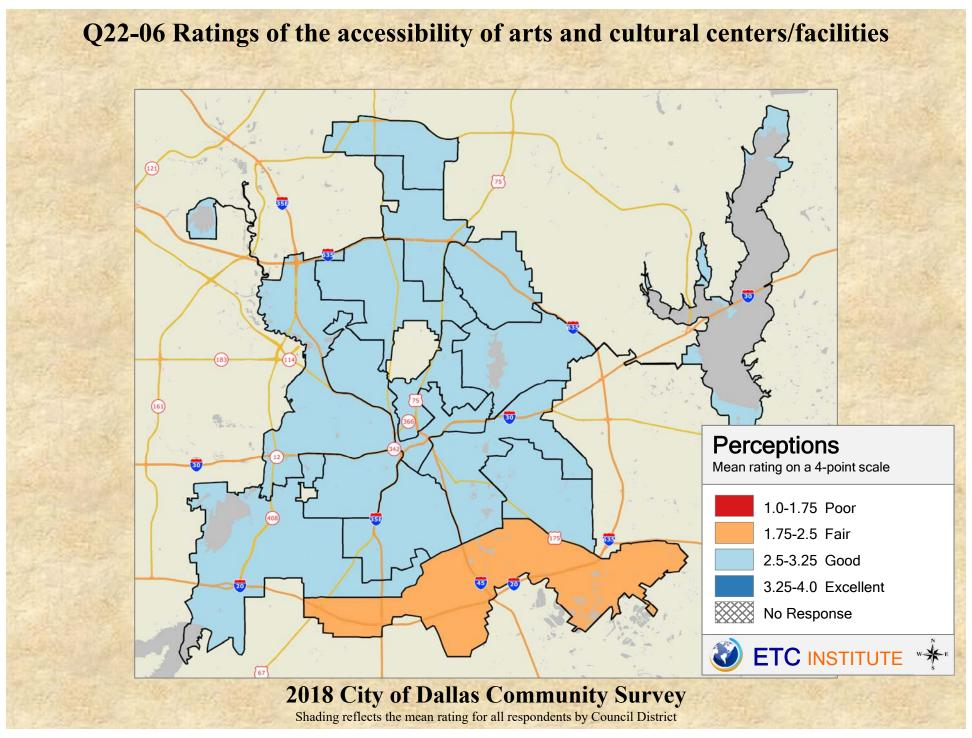


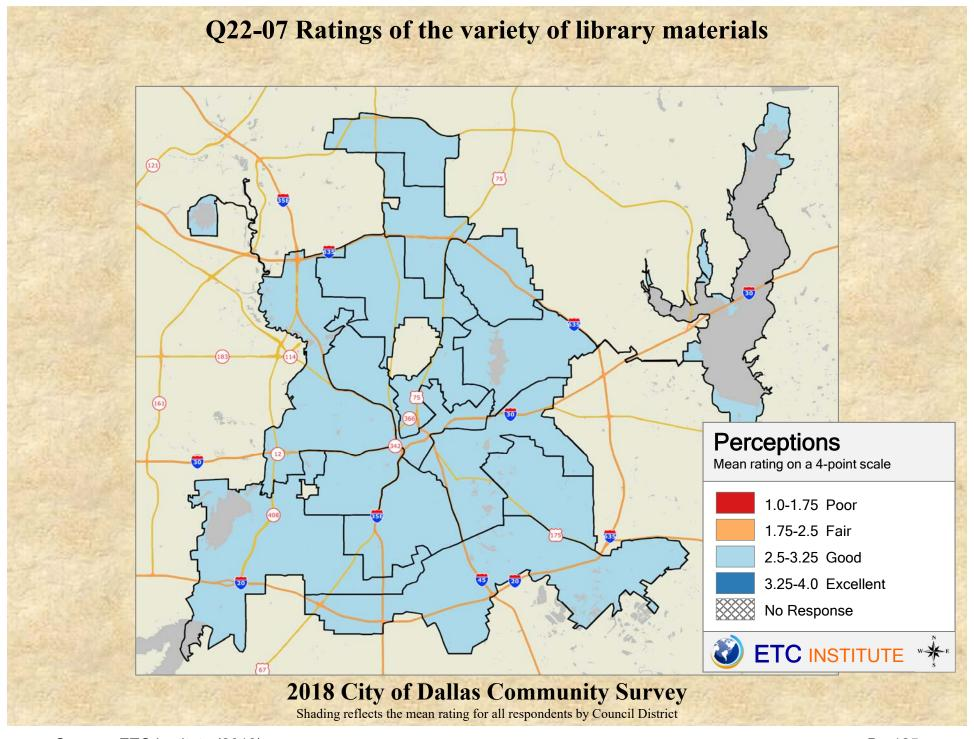


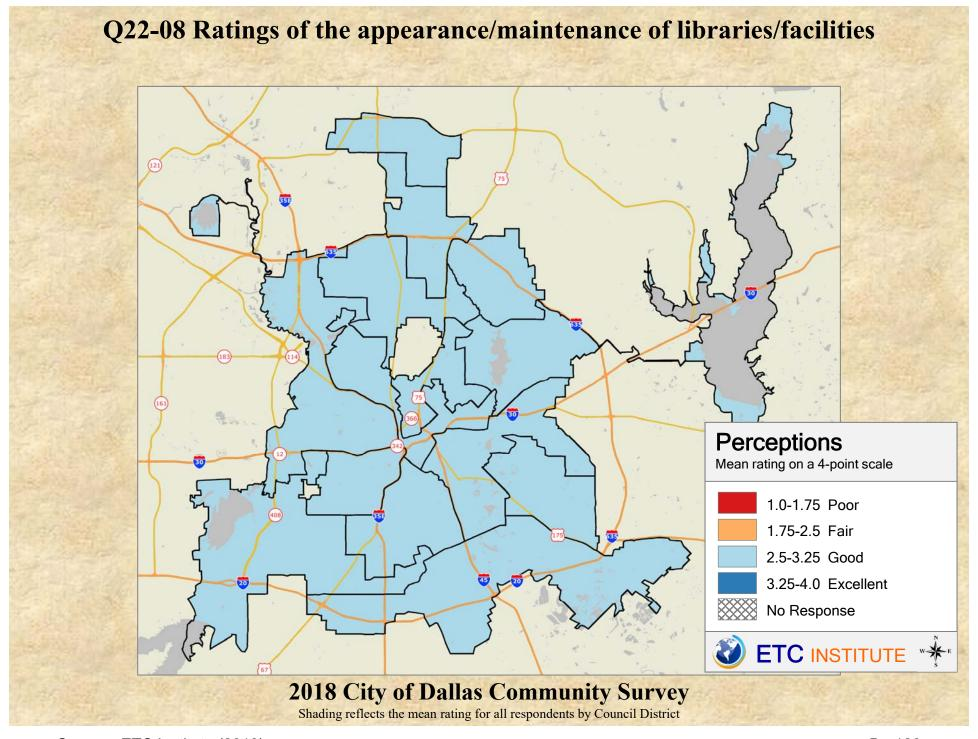


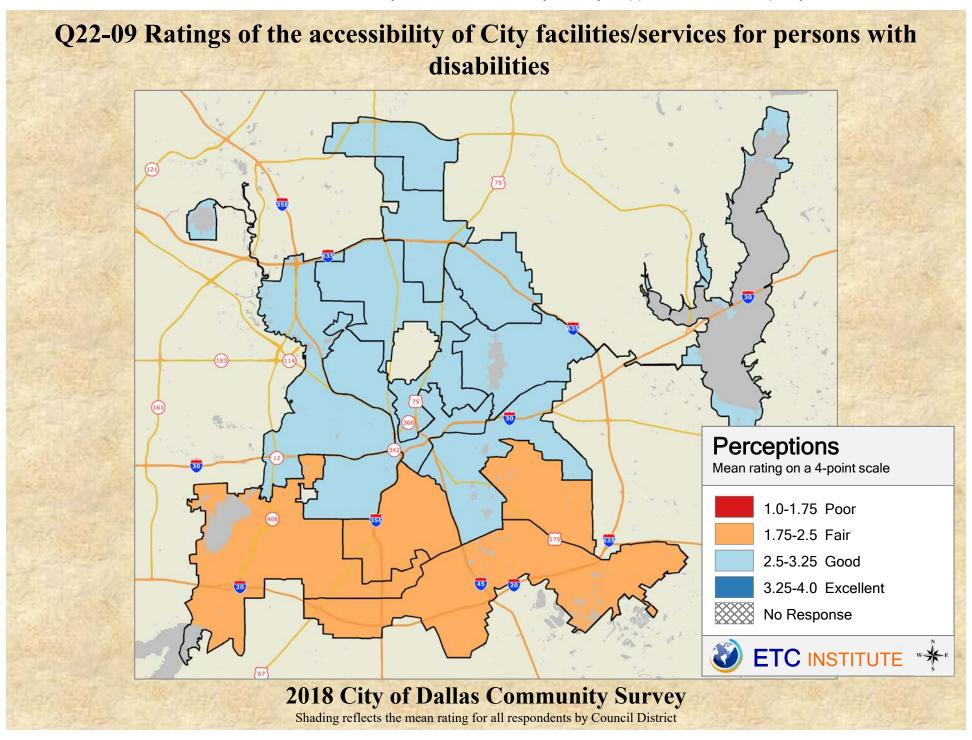


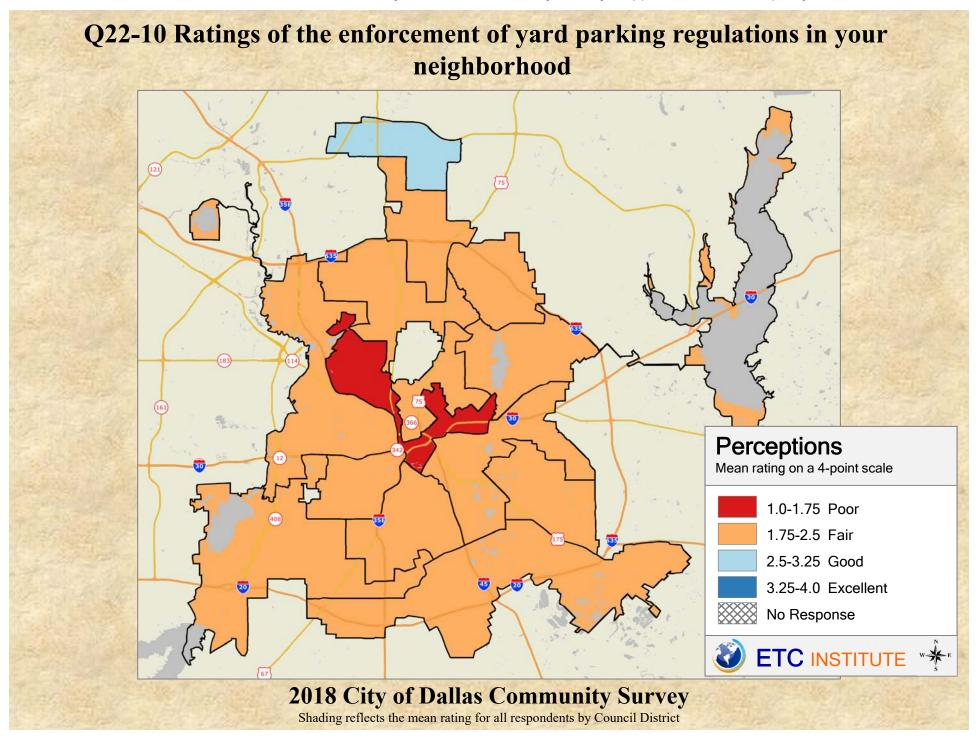


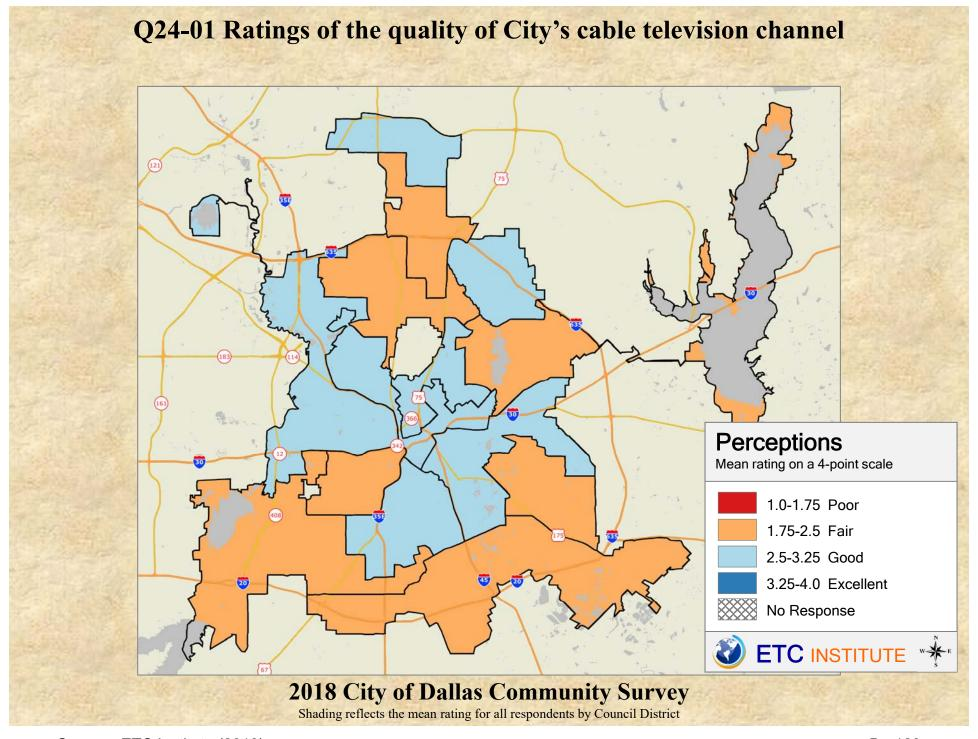


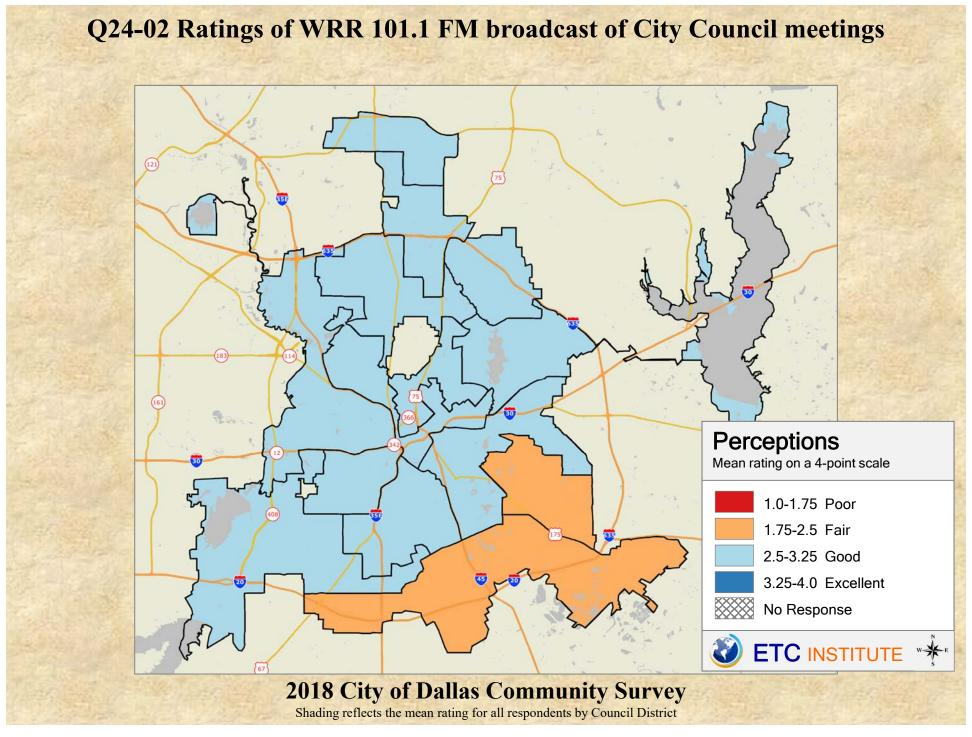


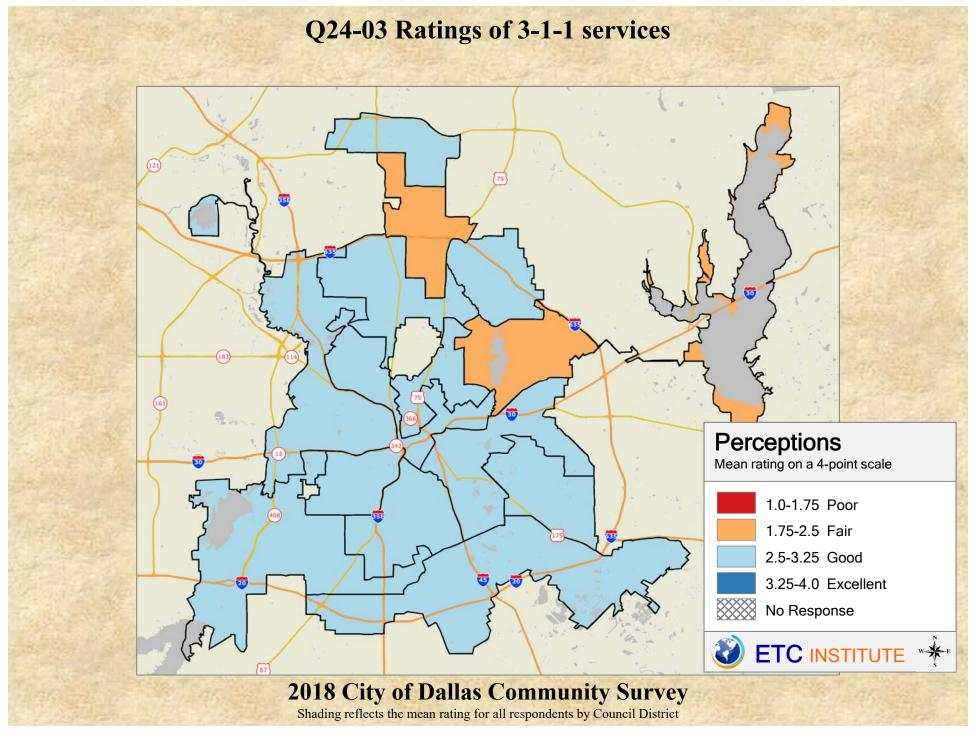


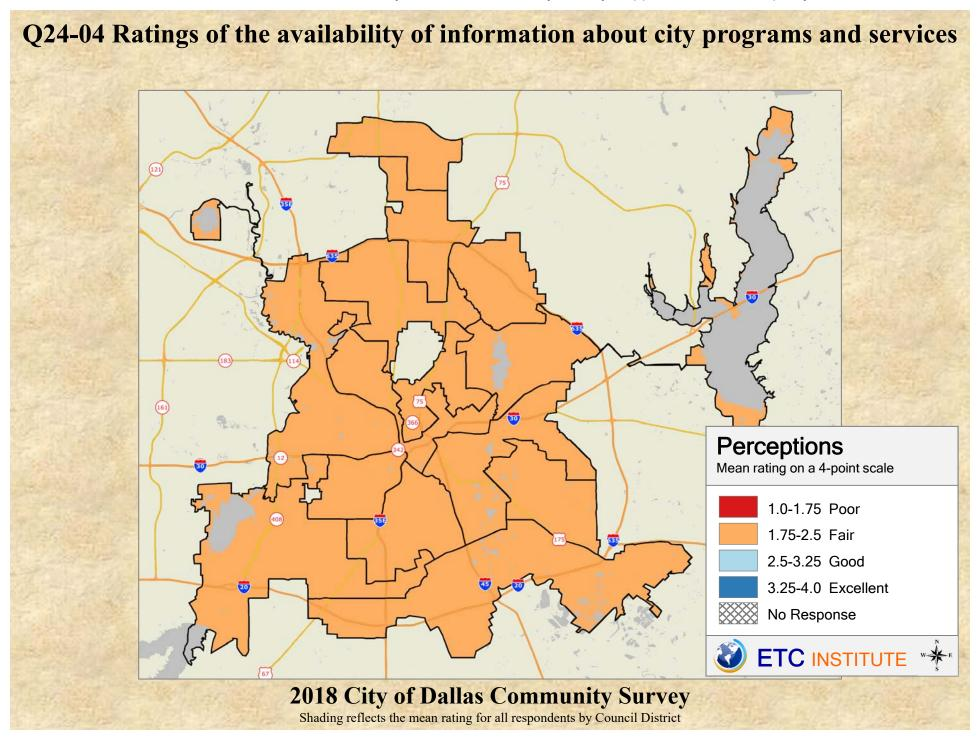


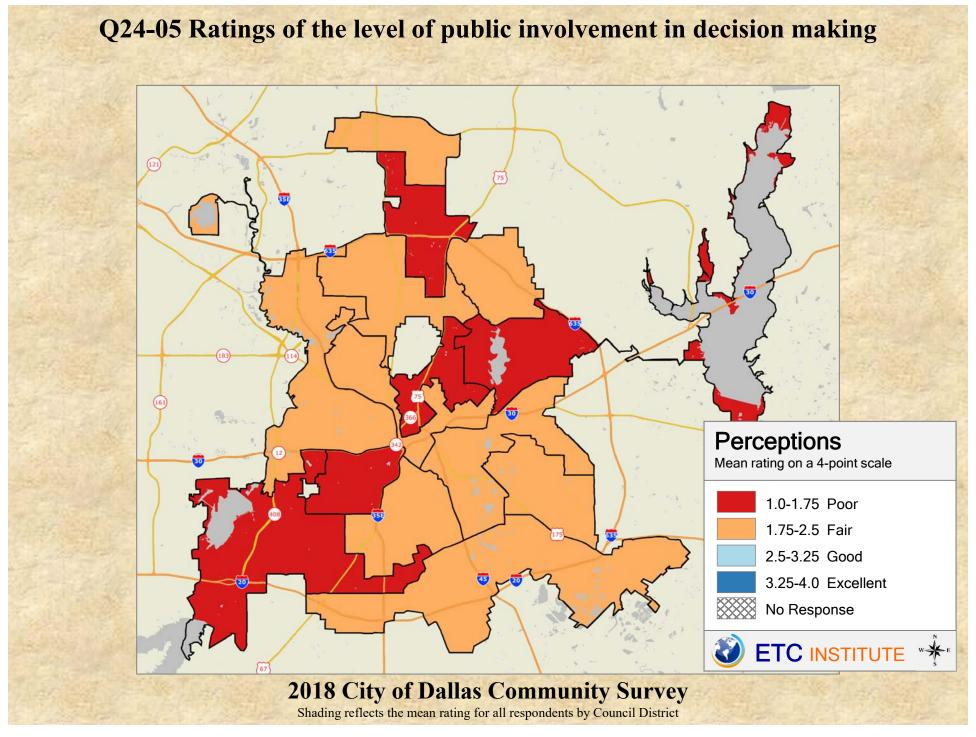


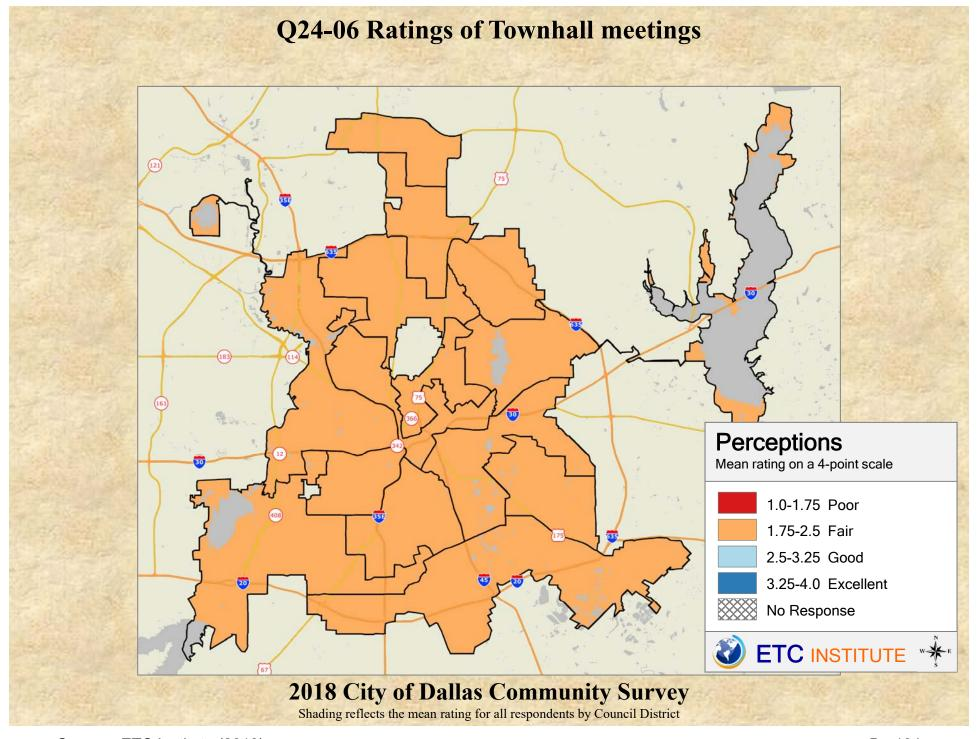


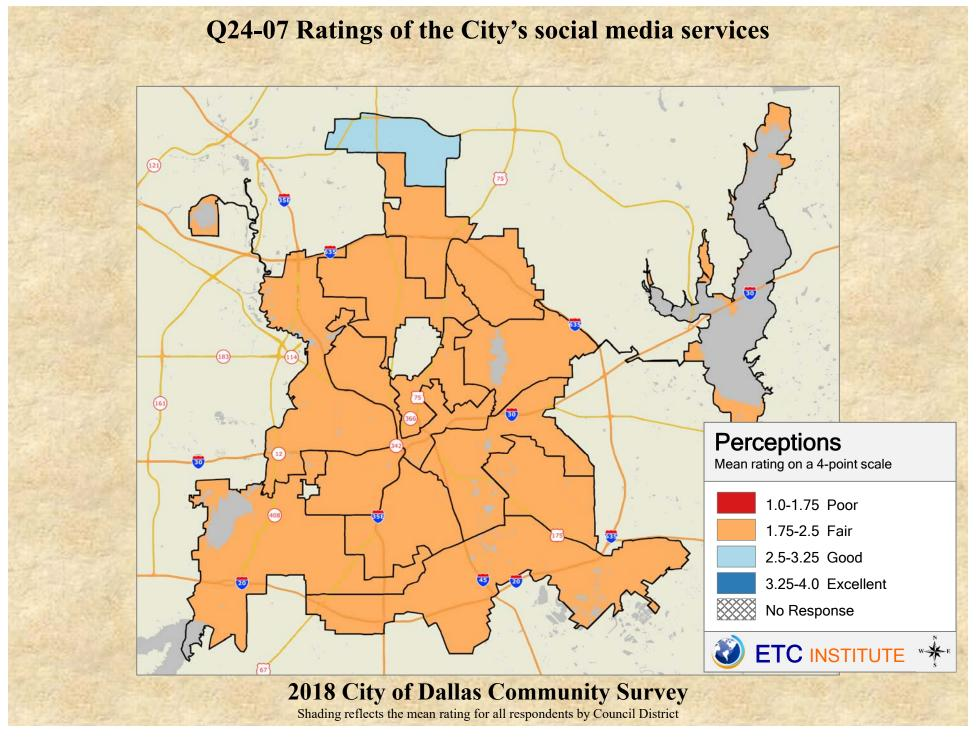


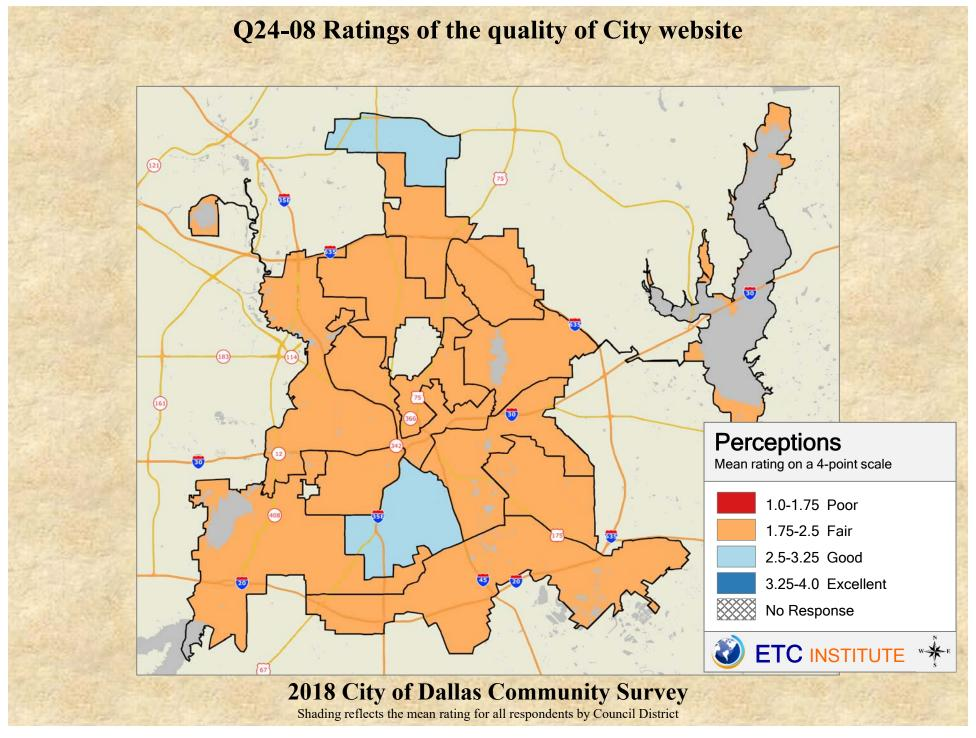


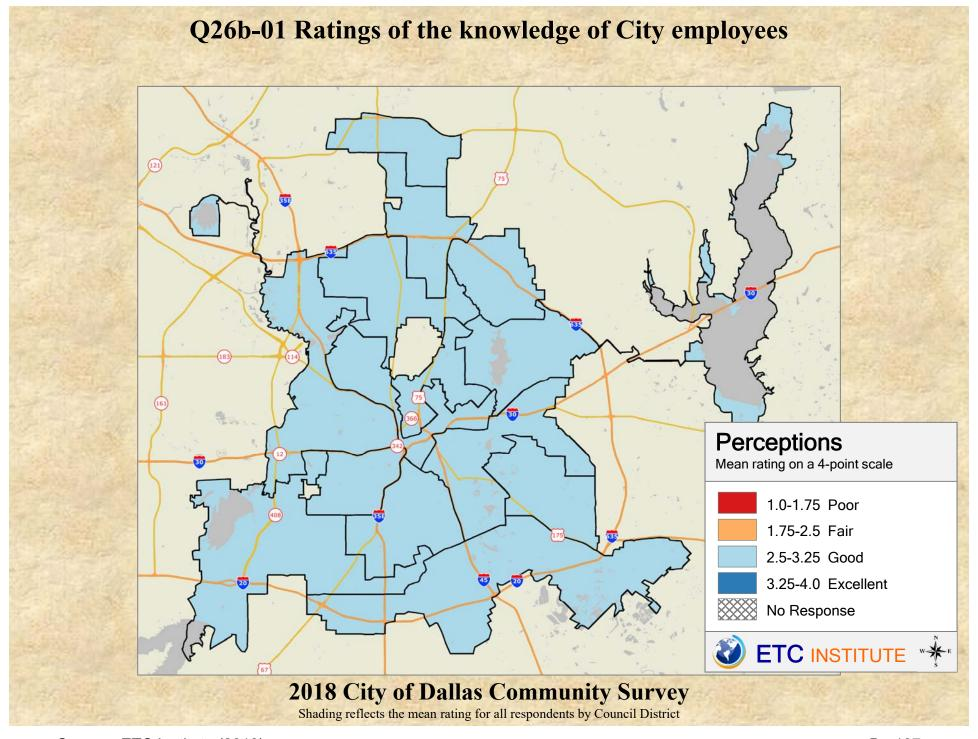


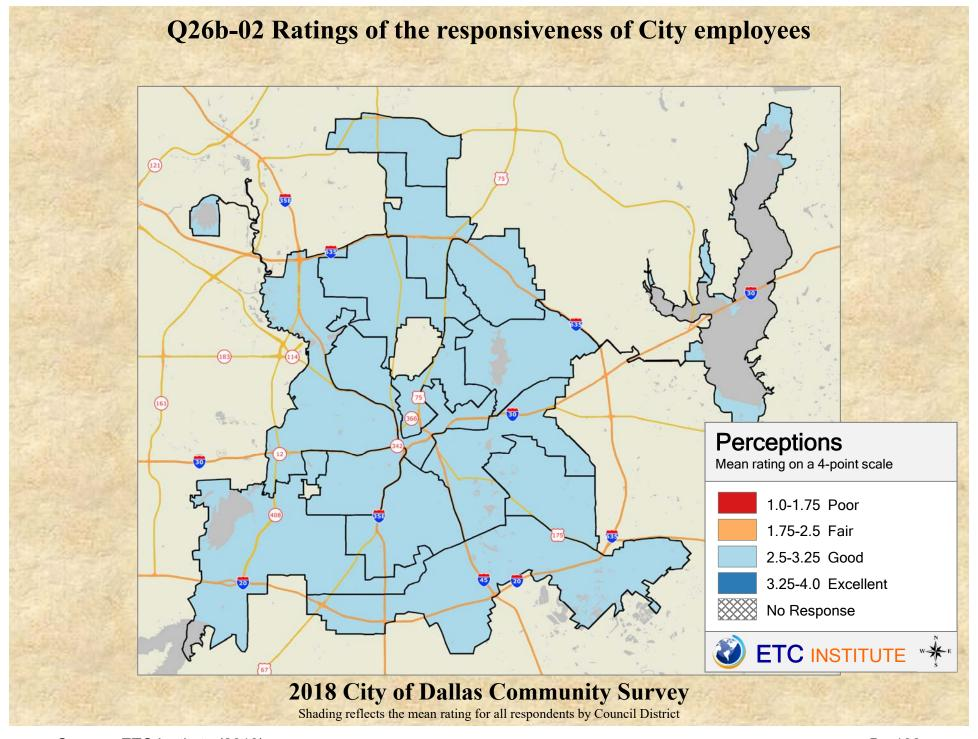


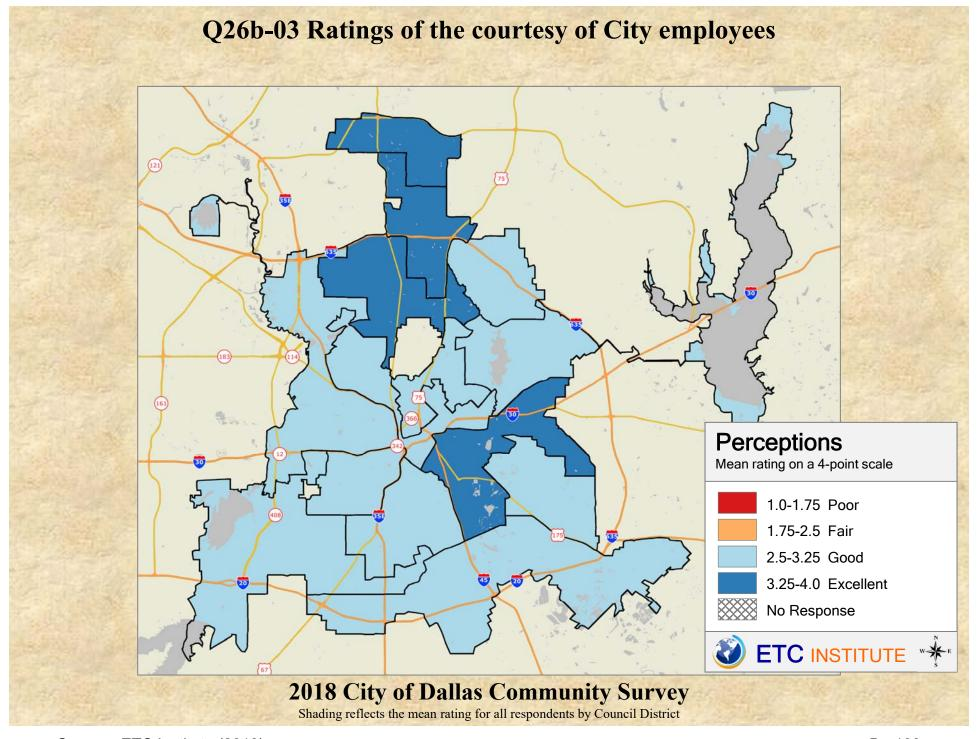


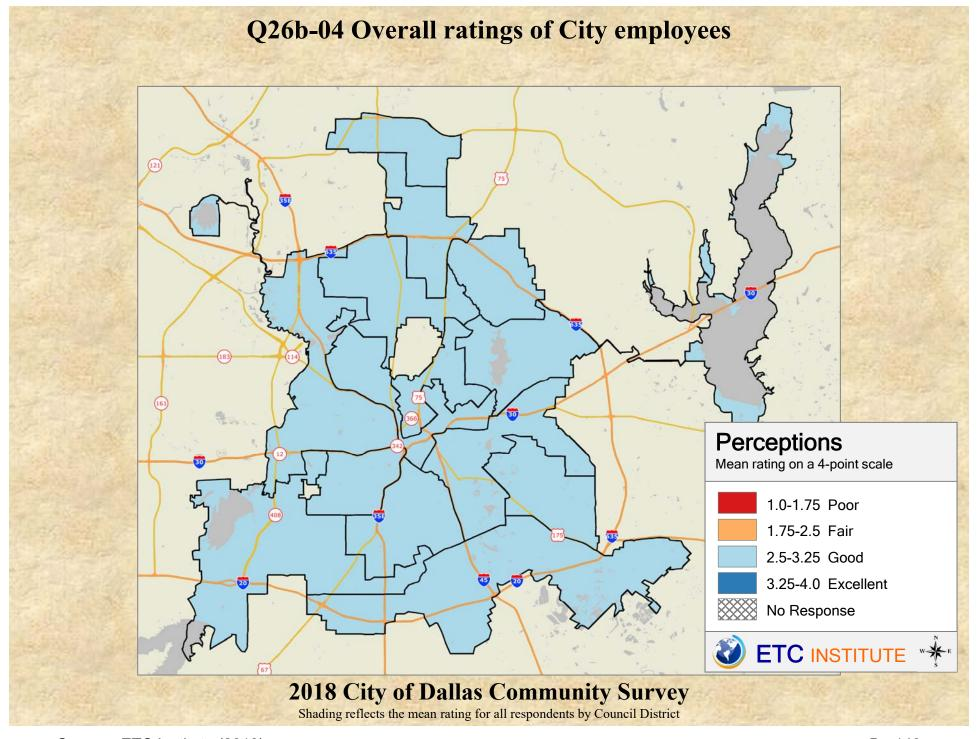












B - 141

