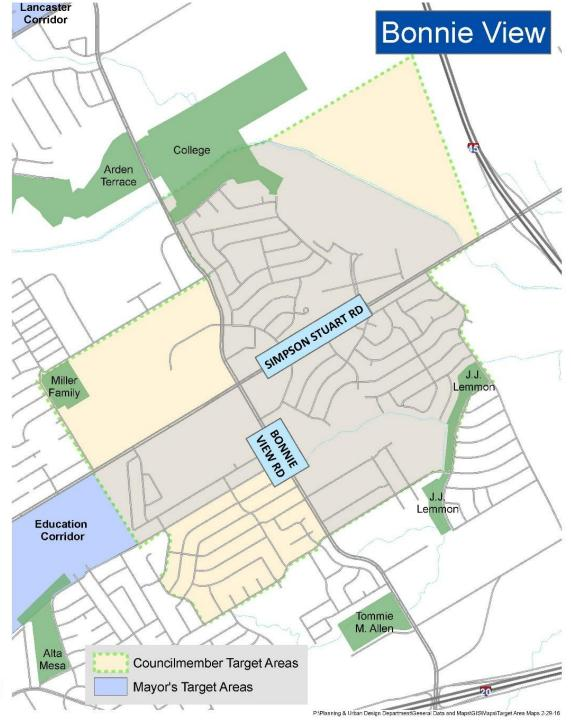
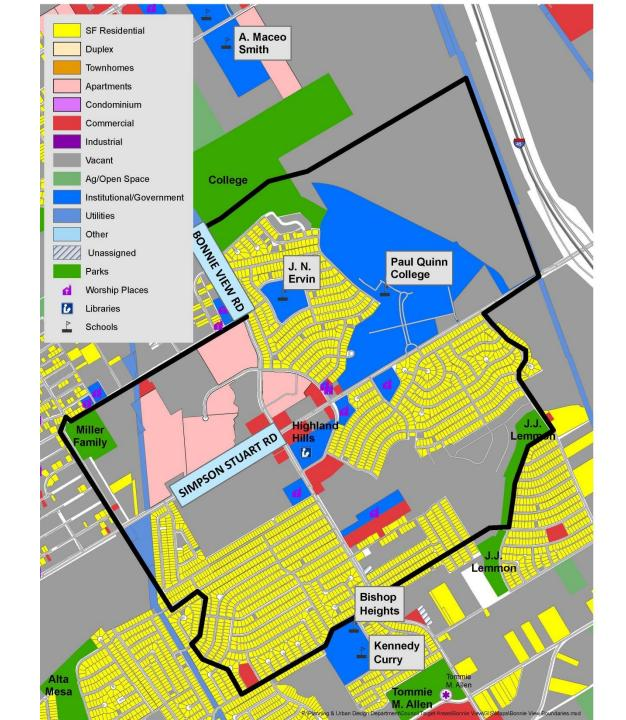


Bonnie View Target Area Boundary Map





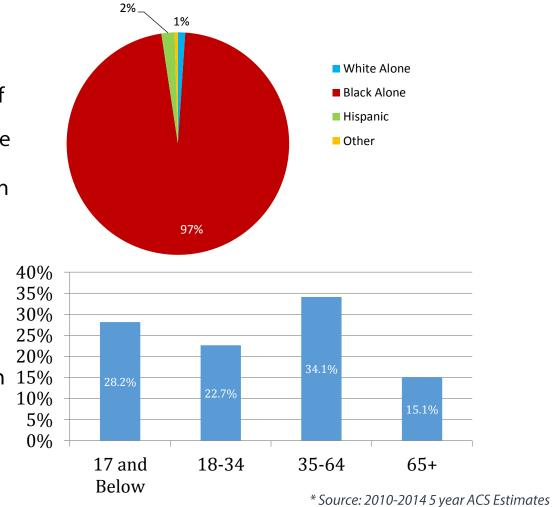
Bonnie View Neighborhood Target Area Land Use Map





Bonnie View Demographics

- Total Population: 6,979
- Age
 - Relatively even distribution of age categories, generally consistent with city as a whole
 - Children primarily concentrated in apartments in northwest corner of target area
- Race/Ethnicity
 - Predominantly African American (97%)
- Educational Attainment
 - 83.4% high school graduation rate (74% for city)
 - 7% bachelors degree or higher (32% for city)



Housing Overview

- Housing Type
 - Single family throughout except for apartments located northwest of Bonnie view and Simpson Stuart
- Housing Tenure/Occupancy
 - Balance of Owner (53%) and Renter (47%)
 - SF rental scattered throughout as well as concentrated in a few areas
 - 15% vacancy rate
- Housing Conditions
 - SF units primarily average condition, lower percent of units above average than city as a whole
- Property Value
 - Decrease throughout with slight increases in south and north east block groups
- New Construction/Improvement Activity
 - A few new SF homes constructed, scattered home improvement permits of low value compared to city BG mean.