





INTRODUCTIONS

Councilmember Adam Bazaluda Council Liaison Yesenia Valdez

Plan Commissioner Timothy Jackson

City Staff

Peer Chacko – Director of Planning and Urban Design Carnell Brame – Area Planning Manager Sandra Bowie – Area Engagement Manager Samuel Oviedo – Community Outreach Specialist



5

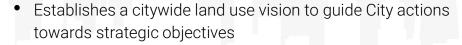
5

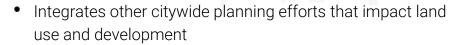


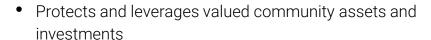


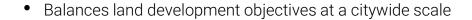


CITYWIDE PLAN UPDATE APPROACH











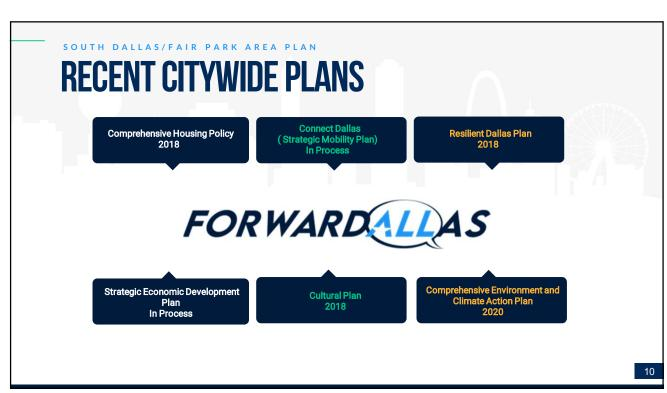






9

Q



ROLE OF CITYWIDE PLAN UPDATE

- Refresh the general land development vision, policies and growth targets at citywide, planning district and subdistrict scales
- Review, replace, incorporate existing area plans as appropriate
- Prioritize future area planning in targeted areas to support proactive City initiatives designed to advance the citywide land development vision



11

11

SOUTH DALLAS /FAIR PARK AREA PLAN

TOOLS FOR EVALUATING GROWTH

- Define land use and development growth targets and performance metrics.
- Establish tools to explore and evaluate alternative growth and land development scenarios.
- Create reporting tools to monitor the cumulative impacts of land development over time.



12



SOUTH DALLAS/FAIR PARK ARFA PLAN

AREA PLANNING PURPOSE

In the context of the Citywide Comprehensive Land Use planning process, establish a detailed land development vision and implementation program based on community input, for targeted areas identified for strategic City action



14

ROLE OF AREA PLANNING

- Establish a detailed land development vision to inform and support proactive City initiatives prioritized through the citywide plan
- Define a coordinated implementation program of well-defined City actions to advance the land development vision over a 3 to 5-year time frame
- Align/nest within citywide policies to enable consistent incorporation into the Citywide plan



15

15

SOUTH DALLAS /FAIR PARK AREA PLAN

AREA PLANNING SCOPE: WHAT IS INCLUDED

- · Review existing conditions and plans relevant to land development
- Land development opportunities/challenges in context of the citywide Comprehensive Land Use Plan
- Detailed land development vision to promote economic vitality, environmental sustainability and equity
- An implementation program focused on:
 - Proactive zoning/other regulatory actions
 - · Infrastructure investments
 - Financial incentive programs
 - Other actions to support the land development vision

16

AREA PLANNING SCOPE: WHAT IS NOT INCLUDED

- Crime issues will be referred to Neighborhood Police Officers
- Code enforcement issues will be referred to Neighborhood Code Representatives
- Animal issues will be referred to Animal Services
- Sanitation issues will be referred to Sanitation Department
- Homeless encampment issues will be referred to Office of Homeless Solutions

OIPSS and Council member will support coordination of issues related to City service delivery

17

17

SOUTH DALLAS/FAIR PARK ARFA PLAN

IMPETUS FOR PLANNING

- Authorized Hearing for PD No. 595*
- Citywide Transit Oriented
 Development Initiative three DART stations impacting South Dallas (two existing Station Area Plans)
- Single Family Housing NOFA
- Fair Park Master Plan (Adopted 10/2020)
- Major impacts from highway projects (I-30, I-45/US 175, I-345)
- Growing private investment



PD 595

- PD 595 ranks high in authorized hearing prioritization
- Area Plan will guide scope of PD 595 Authorized Hearing
- Other Zoning Considerations:
 - Parking Code Amendments
 - Transit Oriented Development Strategy



19

19

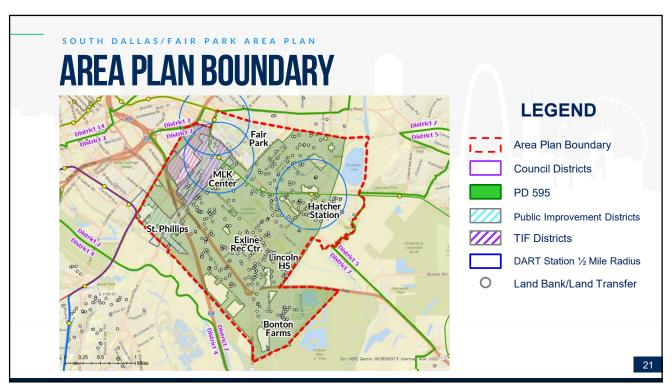
SOUTH DALLAS/FAIR PARK ARFA PLAN

BURNING ISSUES

- Vacant Lots
- Abandoned Structures
- Housing Investment
- Economic Development
- Homelessness
- Displacement
- Digital Inclusion
- Crime
- Quality of Life (Safety, Public Health)



20



WHAT IS YOUR ROLE? Community **Task Force** Provide guidance on Actively participate in Facilitate task Area Planning scope and priorities for force meetings and the plan community meetings public engagement • Provide feedback on Assist with community • Draft plan guided by engagement and proposed goals and task force and objectives outreach community priorities Provide input/feedback Help promote Area Plan Provide data/resources throughout the planning to network and Support plan adoption stakeholders process process Participate in ongoing planning efforts

AD-HOC TECHNICAL COMMITTEE

City Departments:

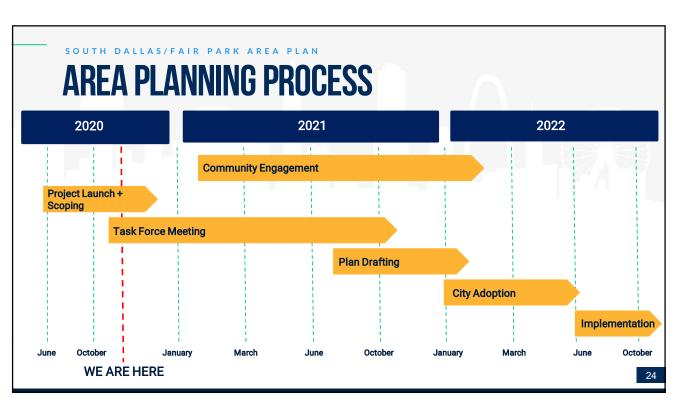
- Integrated Public Safety Solutions
- Economic Development
- Housing & Neighborhood Revitalization
- Transportation
- Arts and Culture
- Bond Dept

- MLKJ Center
- South Dallas Cultural Center
- Resiliency
- Park and Recreation
- Environmental Quality & Sustainability

External Agencies:

- DART
- TXDOT
- NCTCOG
- DHA Housing Solutions
- EPA
- DISD

23







DISCUSSION

- Q&A
- **Discussion Topics**
 - Selection of Task Force Chair
 - Broad-based Community Engagement



27

NEXT STEPS

- **Next Meeting**
 - Preliminary Analysis
 - Focus Issues
 - Planning Scope
- Walking Tours

TASK FORCE MEETING #2: December 17, 2020

