WEST OAK CLIFF

AREA PLAN COMMUNITY MEETING NOVEMBER 19, 2020

0

- 💶 -



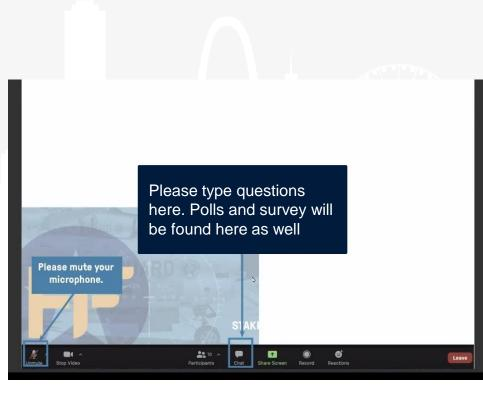
PRESENTACIÓN EN ESPANOL

- Si desea una versión en español de esta presentación, se ha publicado una versión en PDF en el chat y se puede descargar para su referencia.
- Aunque no tendremos traducción completa para esta reunión, por favor envíenos un mensaje y avísenos si desea una reunión en español y la organizaremos. Por favor envíe un correo electrónico a <u>monique.ward@dallascityhall.com</u>
- Haga preguntas en el chat en español. Tenemos traductores disponibles



GETTING STARTED

- Please keep your microphone muted.
- Ask questions via the chat function.
- **Polling:** We will conduct a poll of the planning goals midway through the presentation. The poll will be shared via the Chat at the appropriate time.
- Survey: We will share a survey at the end of the meeting that we encourage folks to complete and share with your neighbors.



AGENDA

- Introductions / Introducciones
- Area Planning Overview / Resumen de Planificación de Area
- Study Area Analysis / Análisis del Area de Estudio
- Planning Goals / Objetivos de Planificacion
- Questions / Preguntas
- Next Steps / Próximos Pasos

15 Minutes / Minutos
10 Minutes / Minutos
10 Minutes / Minutos
20 Minutes / Minutos
30 Minutes / Minutos
5 Minutes / Minutos

INTRODUCTIONS

Councilmember Chad West Plan Commissioner Enrique Macgregor

City Staff

Peer Chacko – Director of Planning and Urban Design Daniel Church – Service Area Planning Manager Monique Ward – Service Area Engagement Manager Sam Oviedo – Outreach Specialist Ashley Guevara – Outreach Specialist Brian Martinez – Dallas Police Department Dennis Broadnax – Code Compliance

Planning Taskforce

Mike Anglin* Greg Gerbig Tre Black Mary Lou Paras Joshua Ramsey Mark Register Barbara Barbee Elena Stephens

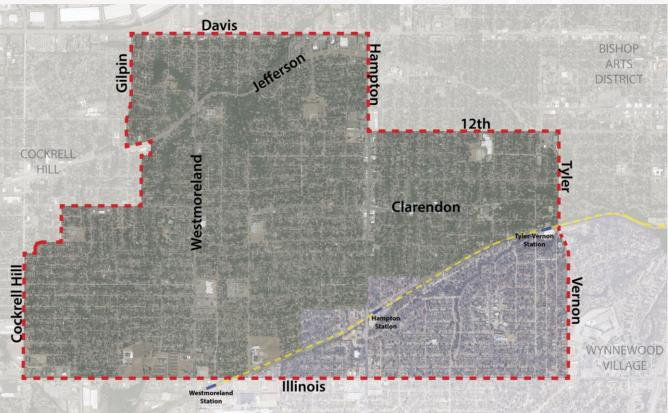
Bob Stimson Rebecca Acuna Alicia Quintans Nick Dean Michael Nazerian Bennett Bark Kristen Hensley

* Taskforce Chair

AREA PLANNING OVERVIEW

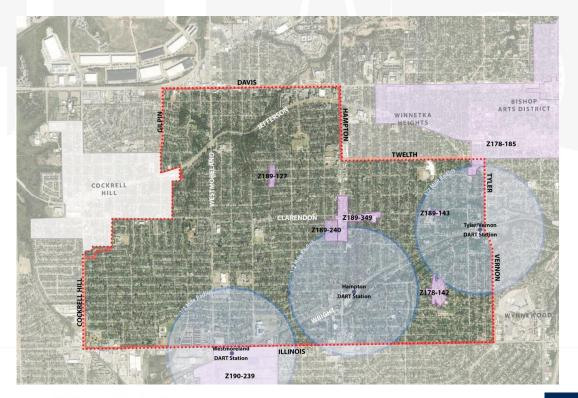
COMMUNITY MEETING

WEST OAK CLIFF AREA PLANNING STUDY AREA



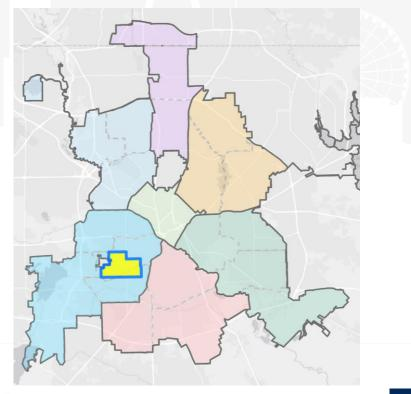
INITIAL IMPETUS

- 6 authorized hearings for rezoning are currently on the City's waiting list.
- Citywide Transit-oriented development initiative – 3 existing DART stations in the West Oak Cliff area.



ROLE OF AREA PLANNING

- Establish a detailed land development vision to inform and support proactive initiatives prioritized through the citywide plan.
- Define a coordinate implementation program of City actions to advance the land development vision.
- Coordinate with citywide policies and actions to enable consistent incorporation into the Citywide plan.



COMPREHENSIVE LAND USE PLAN UPDATE

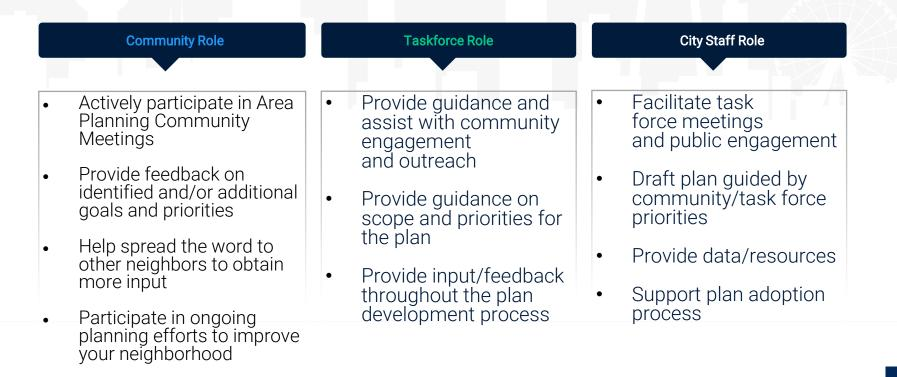
- ForwardDallas adopted in 2006.
- Forward Dallas update will focus on land use and land development.
- The update will provide the City tools for evaluating growth.
- The update will also provide ways for the City to better plan at different scales.
- Area plans, including the West Oak Cliff Area Plan, will help provide a detailed land development vision for this area of the City.

FORWARDALLAS

Foster Mixed Income Neighborhoods	Incentivize Transit Oriented Development	Put Vacant Land to Productive Use	Revitalize Neighborhood Commercial Corridors
Promote Regional Mixed-Use Job Centers	Mitigate Land Use/Zoning Inequity	Promote Green Land Development Practices	Promote Placemaking



WEST OAK CLIFF AREA PLANNING WHAT IS YOUR ROLE?

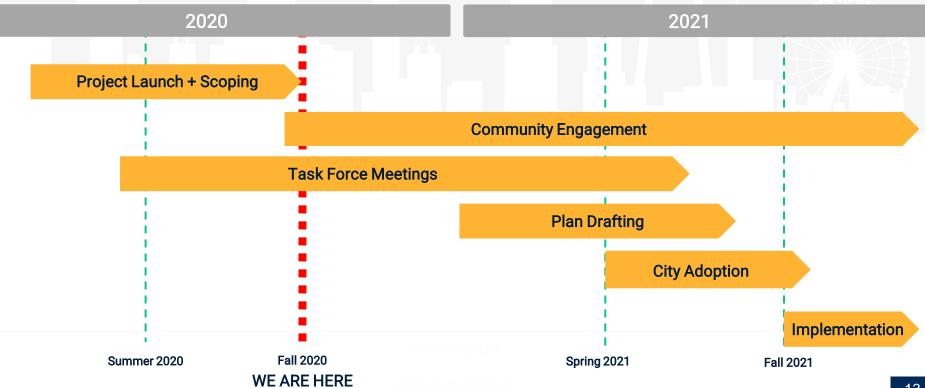


DESIRED OUTCOMES / PRODUCTS

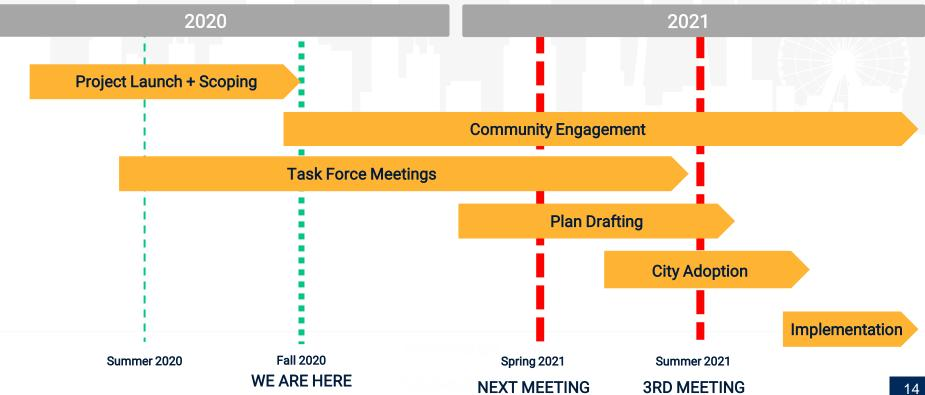
- Land development vision for the study area to be integrated into the comprehensive plan update.
- This visioning and engagement will inform rezoning process for areas already slated for rezoning (authorized hearings)
- Visioning around streets and infrastructure can help inform roadway changes and future capital improvements.
- Help identify other priorities directly related to land development.



AREA PLANNING PROCESS



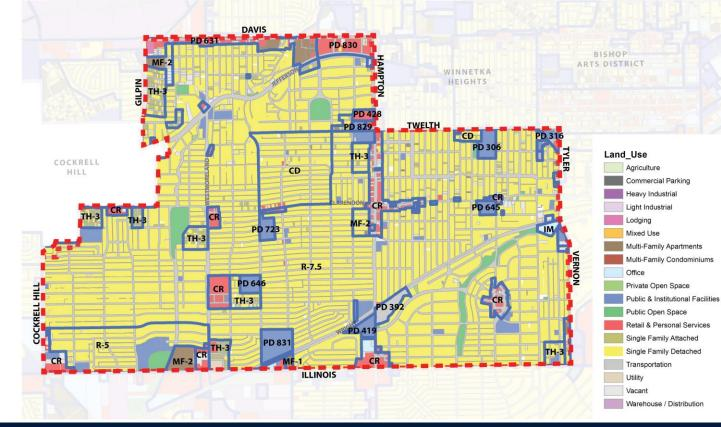
WEST OAK CLIFF AREA PLANNING **AREA PLANNING PROCESS**



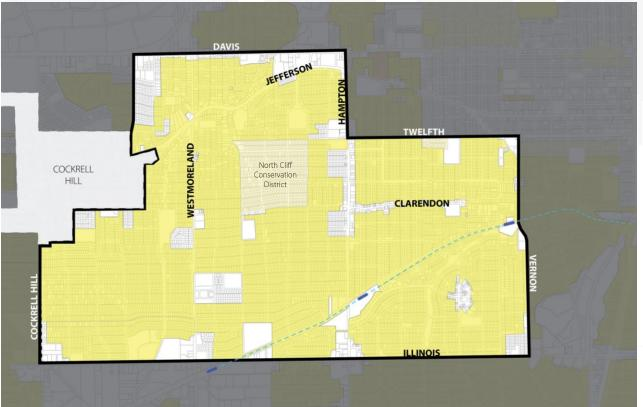
INITIAL ANALYSIS

COMMUNITY MEETING

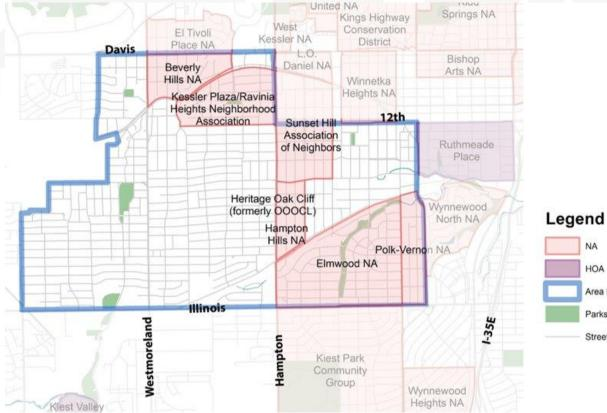
EXISTING LAND USE AND ZONING



EXISTING SINGLE-FAMILY ZONING



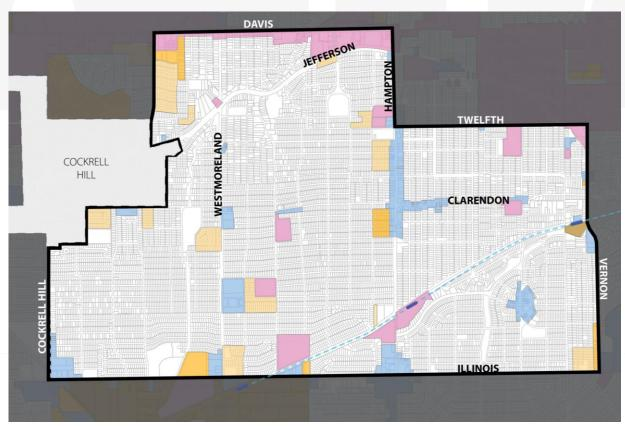
IDENTIFIED NEIGHBORHOOD ORGANIZATIONS





NA HOA Area Plan Boundary Parks Streets

EXISTING NON SINGLE-FAMILY RESIDENTIAL ZONING



Existing Non Single-Family Residential Zoning



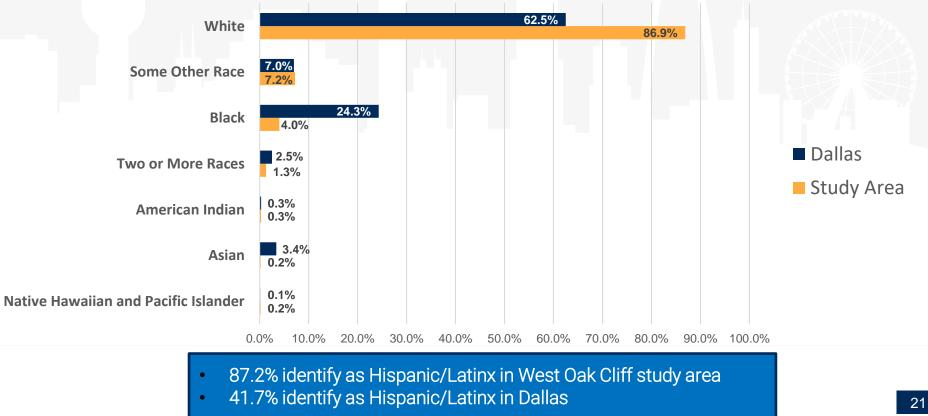
THOROUGHFAREA PLANNING



Locations where current road is constructed to Thoroughfare Plan

 Locations where
 current road does not match Thoroughfare Plan

DEMOGRAPHICS: ETHNICITY AND RACE



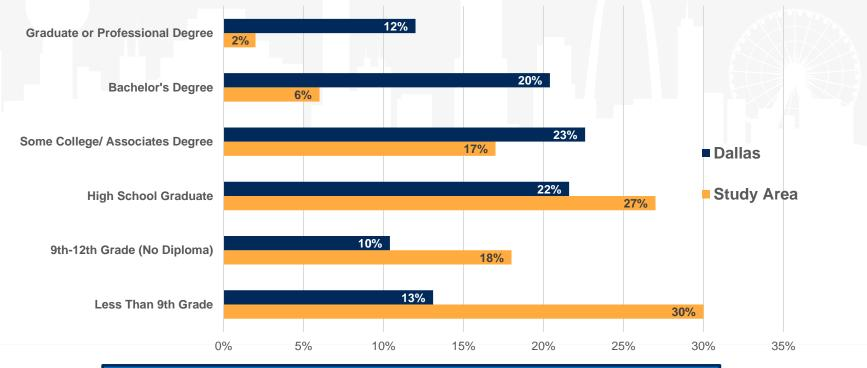
DEMOGRAPHICS: AGE

	Study Area	Dallas
Ages 0-17	30.4%	25.4%
Ages 18-24	11.1%	10.0%
Ages 25-34	14.5%	18.5%
Ages 35-44	11.5%	13.8%
Ages 45-54	13.4%	11.9%
Ages 55-64	10.4%	10.2%
Ages 65-74	5.6%	6.0%
Ages 75+	3.2%	4.1%

Source: US Census Bureau, American Community Survey 5-Year Estimate, 2018

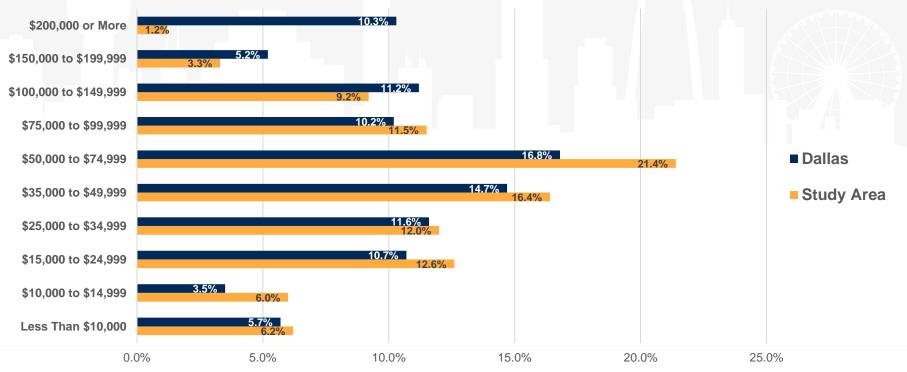
• Study area has a much larger young population than rest of city

DEMOGRAPHICS: EDUCATION



• Study area has much lower educational attainment than rest of City

DEMOGRAPHICS: INCOME



• Study area has a large and stable middle class but also has larger population living in poverty

WEST OAK CLIFF AREA PLAN PLANNING GOALS

COMMUNITY MEETING

INITIAL OPPORTUNITIES AND CHALLENGES

Opportunities:

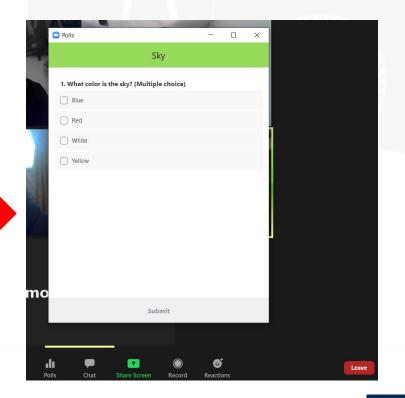
- Young population
- Strong public transit access
- Publicly-owned land near DART stations
- Commercial corridors ripe for redevelopment

Challenges:

- Low transit usage and poor multimodal connectivity
- Weak residential housing markets in large portions of area
- Limited public open space

GIVE US YOUR THOUGHTS!

- We will present 7 Initial Planning Goals
- After we present the goals, we will ask for your feedback on each.
- A poll will pop up in a window on your screen
- Please tell us if it the goal is a priority to you: Yes (Si), No, or Don't Know (No Se)



Protect existing single-family neighborhoods



Retain current residents and attract new residents by encouraging new and affordable housing choices.



Create walkable neighborhood centers that provide a variety of work, cultural, shopping, and living opportunities.



Encourage businesses that are compatible with surrounding neighborhoods



Preserve historic buildings by encouraging renovation and reuse.



Improve transportation access through better street design and suitable development around DART light-rail stations.



Preserve natural areas and expand public parks and trails.







- 1. Protect existing single-family neighborhoods.
- 2. Retain current residents and attract new residents by encouraging new and affordable housing choices.
- 3. Create walkable neighborhood centers that provide a variety of work, cultural, shopping and living opportunities.
- 4. Encourage businesses that are compatible with surrounding neighborhoods.
- 5. Preserve historic buildings by encouraging renovation and reuse.
- 6. Improve transportation access through better street design and suitable development around DART light-rail stations.
- 7. Preserve natural areas and expand public parks and trails.

What other goals would you like to see?



HELP US SPREAD THE WORD!

Please complete the following SurveyMonkey survey (links in the chat): English: https://www.surveymonkey.com/r/LFQ2HT6 Spanish: https://www.surveymonkey.com/r/LNRQVZX

Share the survey with your neighbors!

Keep up to date via our website at: <u>https://dallascityhall.com/departments/pnv/Pages/West-Oak-Cliff-Area-</u> <u>Planning.aspx</u>

QUESTIONS? PREGUNTAS?

- We will take time to answer any questions you might have. Please type questions into the chat, and we will read them along and answer them in English and Spanish.
- Nos tomaremos el tiempo para responder cualquier pregunta que pueda tener. Escriba preguntas en el chat, las leeremos y las responderemos en inglés y español.

NEXT STEPS

COMMUNITY MEETING

HOW CAN YOU HELP?

- 1. Complete the survey (link in chat)
- 2. Share survey with neighbors and neighborhood leaders
- 3. Participate in future meetings
- 4. For special focus meetings and meetings in Spanish, please email us: monique.ward@dallascityhall.com



UPCOMING MEETINGS

Next Meeting Review Concepts and Focus Areas Spring 2021

Third Meeting Present Draft Area Plan Summer 2021



CITY SERVICE AREA REPRESENTATIVES

Dallas Police Department

Brian Martinez Southwest NPO Coordinator Brian.Martinez@dallascityhall.com 214-670-6795

Code Compliance

Dennis Broadnax Neighborhood Code Representative <u>Dennis.broadnax@dallascityhall.com</u> 469-515-0341

For specific neighborhood issues and concerns, Contact 311

By Phone Simply call 3-1-1 when inside Dallas' city limits or call (214) 670-3111 from any location.

Online

Visit - <u>https://dallascrm.force.com/public/servicetypes</u> OR Access your phone's app store, locate and download the **OurDallas** mobile app

GET IN TOUCH!

Daniel Church daniel.church@dallascityhall.com 214.671.5149 Service Area Planning Manager

Monique Ward <u>monique.ward@dallascityhall.com</u> 214.671.9564 Service Area Engagement Manager



