
NPS Form 10-900 (Oct. 1990)

\_\_ other (explain): \_\_

**United States Department of the Interior National Park Service** 

NATIONAL REGISTER OF HISTORIC PLACES REGISTRATION FORM



1. NAME OF PROPERTY	
HISTORIC NAME: Tenth Street Historic District OTHER NAME/SITE NUMBER: N/A	
2. LOCATION	
STREET & NUMBER: Roughly bounded by E. Clarendon, NOT FO S. Fleming, IH 35E, E. 8th, eastern end of Chur CITY OR TOWN: Dallas STATE: Texas CODE: TX COUNTY: Dallas	OR PUBLICATION: N/A rch, E. 9th, Plum VICINITY: N/A CODE:113 ZIP CODE:75203
3. STATE/FEDERAL AGENCY CERTIFICATION	
As the designated authority under the National Historic Preservation Act, as amended, I request for determination of eligibility meets the documentation standards for register Historic Places and meets the procedural and professional requirements set forth in 36 C x meets does not meet the National Register criteria. I recommend that this proper statewide _x locally. ( See continuation sheet for additional comments.)	ring properties in the National Register of FR Part 60. In my opinion, the property
(Milis Jural)	Way 1994
Signature of certifying official	Date /
State Historic Preservation Officer, Texas Historical Commission	
State or Federal agency and bureau  In my opinion, the propertymeetsdoes not meet the National Register criteria.  (See continuation sheet for additional comments.)	
Signature of commenting or other official	Date
State or Federal agency and bureau	
4. NATIONAL PARK SERVICE CERTIFICATION	
I hereby certify that this property is:  entered in the National Register See continuation sheet determined eligible for the National Register See continuation sheet determined not eligible for the National Register	Date of Action 6/17/94
removed from the National Register	

#### 5. CLASSIFICATION

OWNERSHIP OF PROPERTY: Private

**CATEGORY OF PROPERTY: District** 

Number of Resources within Property: Contributing Noncontributing

209 51 BUILDINGS
1 0 SITES
0 0 STRUCTURES
0 0 OBJECTS
210 51 TOTAL

NUMBER OF CONTRIBUTING RESOURCES PREVIOUSLY LISTED IN THE NATIONAL REGISTER: 0

NAME OF RELATED MULTIPLE PROPERTY LISTING: Historic and Architectural Resources of Oak Cliff, Dallas, Dallas County, Texas

#### 6. FUNCTION OR USE

HISTORIC FUNCTIONS: DOMESTIC: Single Dwelling

Multiple Dwelling

COMMERCE/TRADE: Specialty Store

**FUNERARY:** Cemetery

CURRENT FUNCTIONS: DOMESTIC: Single Dwelling

Multiple Dwelling

COMMERCE/TRADE: Specialty Store

**FUNERARY:** Cemetery

#### 7. DESCRIPTION

#### ARCHITECTURAL CLASSIFICATION:

OTHER: Two-room; Shotgun; L-plan; Pyramidal roof; One-part Commercial Block LATE 19TH AND 20TH CENTURY REVIVALS: Classical Revival; Gothic Revival LATE 19TH AND EARLY 20TH CENTURY AMERICAN MOVEMENTS: Bungalow

MATERIALS: FOUNDATION Brick

WALLS Wood: weatherboard

ROOF Asphalt OTHER Brick

NARRATIVE DESCRIPTION (see continuation sheets 7-1 through 7-8).

### 8. STATEMENT OF SIGNIFICANCE

BROAD PATTERNS OF OUR HISTO B PROPERTY IS ASSOCIATED WITH C PROPERTY EMBODIES THE DISTINCTION OR REPRESENTS REPRESENTS A SIGNIFICANT AND DISTINCTION. D PROPERTY HAS YIELDED, OR IS	EVENTS THAT HAVE MADE A SIGNIFICANT CONTRIBUTION TO THE DRY.  THE LIVES OF PERSONS SIGNIFICANT IN OUR PAST.  NCTIVE CHARACTERISTICS OF A TYPE, PERIOD, OR METHOD OF THE WORK OF A MASTER, OR POSSESSES HIGH ARTISTIC VALUE, OR D DISTINGUISHABLE ENTITY WHOSE COMPONENTS LACK INDIVIDUAL LIKELY TO YIELD, INFORMATION IMPORTANT IN PREHISTORY OR
HISTORY.  CRITERIA CONSIDERATIONS: D	
AREAS OF SIGNIFICANCE: Ethnic Heri	itage: Black
Period of Significance: 1890-1944	
SIGNIFICANT DATES: N/A	
SIGNIFICANT PERSON: N/A	
CULTURAL AFFILIATION: N/A	
ARCHITECT/BUILDER: unknown	
NARRATIVE STATEMENT OF SIGNIFIC	ANCE (see continuation sheets 8-9 through 8-13).
9. major bibliographic reference	
PREVIOUS DOCUMENTATION ON FILE  _ preliminary determination of ind	(NPS): N/A lividual listing (36 CFR 67) has been requested. Register y the National Register andmark Buildings Survey # Engineering Record # DATA:

#### 10. GEOGRAPHICAL DATA

ACREAGE OF PROPERTY: approximately 85 acres

UTM REFERENCES Zone Easting Northing Zone Easting Northing

1 ## ##### ###### 3 ## ###### ######

2 ## ##### ###### 4 ## ###### ( x see continuation sheet 10-14)

VERBAL BOUNDARY DESCRIPTION (see continuation sheet 10-14)

BOUNDARY JUSTIFICATION (see continuation sheet 10-14)

### 11. FORM PREPARED BY (with assistance from Dwayne Jones, THC Preservation Planner)

NAME/TITLE: Daniel Hardy, Preservation Consultant

ORGANIZATION: Hardy-Heck-Moore DATE: 7/90; 4/94

STREET & NUMBER: 2112 Rio Grande TELEPHONE: (512) 478-8014

CITY OR TOWN: Austin STATE: TX ZIP CODE: 78705

#### ADDITIONAL DOCUMENTATION

### **CONTINUATION SHEETS**

MAPS (see continuation sheet Map-15)

**PHOTOGRAPHS** (see continuation sheet Photos - 16,17,18)

**ADDITIONAL ITEMS** 

#### PROPERTY OWNER

NAME Multiple Owners

STREET & NUMBER TELEPHONE

CITY OR TOWN STATE ZIP CODE

Tenth Street Historic District (Oak

## **United States Department of the Interior**National Park Service

## National Register of Historic Places Continuation Sheet

Section number	7	Page1	Cliff MPS) Dallas, Dallas County, Texas

### **DESCRIPTION:**

The Tenth Street Historic District is a hilly, roughly triangular area on the southeastern edge of the original plat of Oak Cliff. The district sits high on the west bank of the Trinity River, overlooking downtown Dallas about one mile to the north. The regular grid found in the northern half of the district changes to curvilinear streets as it conforms to the terrain between 9th and 11th streets. A small creek between 10th Street and Betterton Circle runs through the neighborhood and provides for the collection of run-off and drainage. The district is roughly bounded by R.L. Thornton Freeway (Interstate 35E) on the west, East 8th Street on the north, and the former Interurban Railway right-of-way and Clarendon Drive on the southeast. The remaining historic district consists of housing surrounding the former Elizabeth Chapel African Methodist Episcopal Church (now vacant) and the Greater Bethel Baptist Church. The Oak Cliff Cemetery constitutes about 1/6th of the district's land area and lies adjacent to the N.W. Harllee Elementary School. Most of the properties within the district were built between 1890 and the early 1940s. Of the district's 261 properties, 210 are Contributing, and 51 are Noncontributing.

Interstate 35E physically separates the district from the rest of Oak Cliff, while an industrial complex south of the district and vacant lots to the north set the district apart from surrounding property. Houses are sited on small, narrow lots with fairly consistent setbacks on any given street. However, throughout the district, setbacks vary from street to street where rights-of-way have changed. North of 11th Street, properties face onto east-west streets along long blocks, while south of 11th, houses are oriented to north-south streets. No sign of early landscaping or improvements such as sidewalks is evident in the neighborhood and existing landscaping varies from carefully maintained yards to more typical untended yards and vacant lots. Small houses that face onto alleys are common, notably along Noah Street between 9th and 10th streets and Weaver Alley.

The modest vernacular dwellings that constitute most of the district's buildings include two-room, small L-plan and shotgun houses. Some bungalow plans are evident, and craftsman detailing is found throughout the district. The heaviest concentration of craftsman-inspired bungalows are found just east of the cemetery. All of the historic district's dwellings are wood frame construction and most are sheathed with weatherboard or 117 siding.

Non-residential buildings in the Tenth Street Historic District consist of five neighborhood landmarks. The Elizabeth Chapel, at 1026 E. 10th Street, remains a good expression of Gothic Revival details such as drop arches, a steeply pitched roof, and soaring

## National Register of Historic Places Continuation Sheet

•			Tenth Street Historic District (Oak
	7	2	Cliff MPS) Dallas, Dallas County, Texas
Section number .		Page	, ,

towers that lend verticality to the building (1911, 1926 Site No. L7-1798, Photo 1). The building was clad with brick after its initial construction in 1911. The Greater Bethel Baptist Church (1926, 1130 E. 9th Street, Site No. L7-1686, Photo 2), dominates its residential surroundings with Classical Revival detailing such as the symmetrical front facade and Doric columns supporting the 2-story high pedimented porch roof.

Bungalows with craftsman detailing, such as the exposed rafters and brackets on the house at 1119 E. 10th Street (1925, Site No. L7-1787, Photo 3) and Classical Revival details (Doric columns) on the house at 1121 E. 10th Street (1925, Site No. L7-1788, Photo 3) are indicative of much of the housing stock found within the district (See Photos 4-6). While many of these buildings remain intact, a number have been altered by the addition of unsympathetic screens, siding, or replacement porch columns (Photos 7-8).

The smaller, less elaborately detailed shotgun houses and pyramidal roof cottages at 207-211 Anthony Street (Site Nos. L7-7659, L7-7660, L7-7661, Photo 9) demonstrate the rich vocabulary evident in the district. Original porch columns remain on the shotgun house at 211 Anthony. While the three buildings have new composition roofing, all retain their original wood siding and windows and are Contributing. Modest L-plan houses such as the board and batten frame dwelling at 1220 North Street (Contributing, Site No. L7-1958A, Photo 10) are also found within the district.

The eclectic Harllee School, a 2-story brick building at 1216 E. 8th Street (1930, Site No. L7-1390, Photo 11) is a prominent landmark that anchors the north end of the district. The 2-story rear (south) addition of the building does not detract substantially from the building's architectural integrity. The 2-part commercial store at 102 Cliff (1925, Site No. L7-7625, Photo 12) is a 2-story brick building with three massive brick columns supporting its balcony and porch roof.

The Oak Cliff Cemetery, comprises about 1/6th of the district, between Harllee School to the west, E. 8th Street to the north, Moore Street to the east, and E. 10th Street to the south. Markers in the Oak Cliff Cemetery are traditional upright headstones of marble and limestone design and the memorial park is enclosed by an iron fence with an overhead entry sign on East 8th Street. Contributing houses are found adjacent to the cemetery grounds on three sides.

## National Register of Historic Places Continuation Sheet

Section number	Page	Page3	Tenth Street Historic District (Oak Cliff MPS) Dallas, Dallas County, Texas
Section number	Page		

The district retains a relatively high level of integrity as a concentrated collection of early 20th century vernacular domestic architecture. Synthetic siding or composition siding are applied infrequently, while composition shingle or roll roofing is common. Throughout the district, a substantial number of porches have been changed, usually by the addition of new, unsympathetic porch supports. There are a large number of vacant lots and very few outbuildings, demonstrating that the greatest threat to the integrity of the neighborhood has been through demolition, rather than unsympathetic alteration or replacement.

# **National Register of Historic Places Continuation Sheet**

		7		4
Section	number		Page	

Tenth Street Historic District (Oak Cliff MPS) Dallas, Dallas County, Texas

INVENTORY OF PROPERTIES - TENTH STREET HISTORIC DISTRICT

Map-ID No.		·SS ===================================	Category	Date	Property	
L7 -7657	115	Anthony	Contributing	1910	Residence	
L7 -7658	123	Anthony	Contributing	1930	Residence	
L7 -7659	207	Anthony	Contributing	1925	Residence	
L7 -7660	209	Anthony	Contributing	1925	Residence	
L7 -7661	211	Anthony	Contributing	1920	Residence	
L7 -7662	219	Anthony	Contributing	1925	Residence	
L7 -7663	227	Anthony	Contributing	1925	Residence	
L7 -1933	1012	Betterton Circle	Contributing	1930	Residence	
L7 -1934	1014 1015	Betterton Circle	Contributing	1930 1925	Residence Residence	
L7 -1917	1017	Betterton Circle	Contributing	1945	Residence	
L7 -1918 L7 -1936	1017	Betterton Circle Betterton Circle	Noncontributing Contributing	1930	Residence	
L7 -1938 L7 -1919	1023	Betterton Circle	Contributing	1930	Residence	
L7 -1937	1024	Betterton Circle	Contributing	1930	Residence	
L7 -1938	1026	Betterton Circle	Contributing	1930	Residence	
L7 -1920	1027	Betterton Circle	Noncontributing	1930	Residence	
L7 -1921	1029	Betterton Circle	Contributing	1930	Residence	
L7 -1939	1030	Betterton Circle	Contributing	1930	Residence	
L7 -1940	1034	Betterton Circle	Contributing	1940	Residence	
L7 -1941	1102	Betterton Circle	Contributing	1930	Residence	
L7 -1922	1103	Betterton Circle	Noncontributing	1945	Residence	
L7 -1942	1104	Betterton Circle	Contributing	1925	Residence	
L7 -1923	1105	Betterton Circle	Contributing	1930	Residence	
L7 -1943 L7 -1944	1106 1108	Betterton Circle	Contributing	1925 1925	Residence Residence	
L7 - 1944 L7 - 1924	1100	Betterton Circle Betterton Circle	Contributing Contributing	1925	Residence	
L7 -1924 L7 -1925	1113	Betterton Circle	Contributing	1930	Residence	
L7 -1946	1116	Betterton Circle	Contributing	1925	Residence	
L7 - 1926	1117	Betterton Circle	Contributing	1930	Residence	
L7 -1947	1120	Betterton Circle	Contributing	1925	Residence	
L7 -1928	1125	Betterton Circle	Contributing	1930	Residence	
L7 -1929	1127	Betterton Circle	Contributing	1930	Residence	
L7 -1930	1129	Betterton Circle	Contributing	1925	Residence	
L7 -1931	1131	Betterton Circle	Noncontributing	1905	Residence	
L7 -1948	1132	Betterton Circle	Contributing	1925	Residence	
L7 -1932	1145	Betterton Circle	Contributing	1925	Residence	
L7 -1711	1217	Boswell Street	Contributing	1925	Residence	
L7 -1712	1219 1222	Boswell Street	Contributing	1925 1930	Residence Residence	
L7 -1716 L7 -1713	1223	Boswell Street Boswell Street	Contributing Contributing	1930	Residence	
L7 -1714	1225	Boswell Street	Contributing	1935	Residence	
L7 -1717	1226	Boswell Street	Contributing	1920	Residence	
L7 -1715	1229	Boswell Street	Contributing	1935	Residence	
-N/A	1023	Church	Noncontributing	post-1944	Residence	
L7 -1415	1024	Church	Contributing	1920	Residence	
L7 -1416	1026	Church	Contributing	1930	Residence	
L7 -1417	1028	Church	Contributing	1930	Residence	
L7 -1397	1029	Church	Contributing	1925	Residence	
-N/A	1030	Church	Contributing			
L7 -1398	1031	Church	Contributing	1925	Residence	
-N/A	1033	Church	Contributing	4070	ni	
L7 -1400	1101	Church	Contributing	1930 1930	Residence	
L7 -1418	1102	Church	Contributing	1930	Residence Residence	
L7 -1419	1104	Church	Contributing Contributing	1920	Residence	
L7 -1420 L7 -1421	1106 1108	Church	Contributing	1925	Residence	
L7 -1421 L7 -1402	1117	Church Church	Contributing	1925	Residence	
L1 170L	,	with All		.,		

# **National Register of Historic Places Continuation Sheet**

	7	5	Tenth Street Historic District (Oak Cliff MPS) Dallas, Dallas County, Texas
Section number		Page	

	4400 51 1		4005	B
L7 -1422	1120 Church	Contributing	1925 1925	Residence Residence
L7 -1403 L7 -1404	1121 Church	Contributing	1925	Residence
L7 -1404 L7 -1423	1123 Church 1124 Church	Contributing Contributing	1920	Residence
L7 -1425	1125 Church	Noncontributing	1925	Residence
L7 -1424	1128 Church	Contributing	1930	Residence
L7 -1406	1131 Church	Contributing	1920	Residence
L7 -1425	1132 Church	Contributing	1925	Residence
L7 -1426	1402 Church	Contributing	1930	Residence
L7 -1407	1403 Church	Contributing	1930	Residence
L7 -1427	1406 Church	Noncontributing	1935	Residence
L7 -1428	1410 Church	Contributing	1930	Residence
L7 -1409	1411 Church	Contributing	1930	Residence
L7 -1429	1414 Church	Contributing	1930	Residence
L7 -1410	1415 Church	Noncontributing	1935	Residence
L7 -3053	1021 Clarendon Drive	Contributing	1940	Residence
L7 -3055	1407 Clarendon Drive	Contributing	1930	Residence
L7 -3056	1411 Clarendon Drive	Noncontributing	1945	Residence
L7 -3057	1415 Clarendon Drive	Contributing	1930	Residence
L7 -3058	1419 Clarendon Drive	Noncontributing	1945	Residence
L7 -7625	102 N Cliff	Contributing	1925	Commercial Building
L7 -7626	108 N Cliff	Contributing	1930	Residence
L7 -7627	110 N Cliff	Contributing	1935	Residence
L7 -7628	112 N Cliff	Contributing	1925	Residence
L7 -7629	116 N Cliff	Contributing	1930	Residence
L7 -7616	207 N Cliff	Contributing	1930	Residence
L7 -7630	210 N Cliff	Contributing	1920	Residence
L7 -7631	218 N Cliff	Contributing	1925	Residence
L7 -7632	220 N Cliff	Contributing	1925	Residence
L7 -7633	222 N Cliff	Contributing	1925	Residence
L7 -7634	228 N Cliff	Contributing	1920	Residence
L7 -7635	232 N Cliff	Noncontributing	1910	Residence
L7 -76 <b>3</b> 6	236 N Cliff	Contributing	1910	Residence
L7 -7624	202 S Cliff	Contributing	1925	Residence
L7 -7623	210 S Cliff	Contributing	1925	Residence
L7 -7622	212 S Cliff	Contributing	1925	Residence
L7 -7615	223 S Cliff	Noncontributing	1930	Residence
L7 -7621	226 S Cliff	Contributing	1925	Residence
	228 S Cliff	Noncontributing	post-1944	
L7 -7620	230 S Cliff	Contributing	1920	Residence
L7 -7614	233 S Cliff	Contributing	1920	Residence
L7 -7613	243 S Cliff	Noncontributing	1945	Residence
L7 -1388	1208 E Eighth	Noncontributing	1910	Residence
L7 -1389	1212 E Eighth	Noncontributing	1925	Residence
L7 -1390	1216 E Eighth	Contributing	1932	Institutional Building
L7 -1391	1300 Block E Eighth	Contributing	1846/1890	Cemetery
L7 -1392	1408 E Eighth	Contributing	1930	Residence
	1009 E Eleventh	Noncontributing	post-1944	Residence
L7 -1971	1010 E Eleventh	Contributing	1940	Residence
L7 -1972	1012 E Eleventh	Contributing	1930	Residence
L7 -1960	1013 E Eleventh	Contributing	1925	Residence
L7 -1973	1018 E Eleventh	Contributing	1890	Residence
17 40/4	1024 E Eleventh	Noncontributing	post-1944	Residence
L7 -1961	1025 E Eleventh	Contributing	1900	Residence
L7 -1962	1101 E Eleventh	Contributing	1925 1925	Residence
L7 -1963	1103 E Eleventh	Noncontributing	1925	Residence Residence
L7 -1964	1105 E Eleventh	Contributing	1925	Residence
L7 -1965	1107 E Eleventh	Contributing Noncontributing	post-1944	Commercial Building
17 -4044	1110 E Eleventh	Contributing	1930	Residence
L7 -1966	1111 E Eleventh 1118 E Eleventh	Contributing	1925	Residence
L7 -1975	1118 E Eleventh	Contributing	1925	Residence
L7 -1967	III7 E ELEVERIU	contributing	1763	NGO I NGI IGG

Tenth Street Historic District (Oak

L7 -1623

1129 E Ninth

## United States Department of the Interior National Park Service

## National Register of Historic Places Continuation Sheet

Cliff MPS) Dallas, Dallas County, Texas 6 Page \_ Section number \_ L7 -1968 L7 -1969 Contributing 1925 Residence 1121 E Eleventh 1930 1123 E Eleventh Contributing Residence L7 -1976 1124 E Eleventh Noncontributing 1930 Residence 1125 E Eleventh Contributing 1930 L7 -1977 1126 E Eleventh Noncontributing Residence S Fleming Contributing 208 Contributing 210 S Fleming S Fleming 538 Noncontributing post-1944 L7 -7558 306 S Fleming Noncontributing 1935 Residence 1935 L7 -7557 308 S Fleming Contributing Residence 1925 L7 -7556 316 S Fleming Contributing Residence 1925 L7 -7555 322 S Fleming Contributing Residence L7 -7554 334 S Fleming Contributing 1925 Residence -7553 338 1925 S Fleming Noncontributing Residence L7 -7552 1925 Contributing Residence 1.7 354 S Fleming -7551 366 1930 Institutional L7 S Fleming Contributing 1920 -7651 201 Landis Contributing Residence L7 L7 -7650 203 Landis Contributing 1925 Residence 1925 L7 -7656 204 Landis Contributing Residence -7655 208 Landis Contributing 1925 Residence 17 1925 1925 Residence -7649 207 Contributing L7 Landis **L7** -7648 209 Landis Contributing Residence -7654 212 Landis Contributing 1925 Residence -7653 216 Landis Noncontributing 1925 Residence L7 -7647 215 1930 Contributing Residence L7 Landis 1920 L7 -7652 Residence 224 Landis Contributing 225 L7 -7646 Landis Contributing 1940 Residence Noncontributing post-1944 228 Landis 1930 L7 -7581 310 Residence Contributing Leads -7572 1920 L7 311 Leads Contributing Residence 1925 -7580 312 Leads Contributing Residence 1925 -7571 315 Leads Contributing Residence L7 -7579 Contributing 1910 316 Leads Residence 1920 L7 -7570 317 Leads Contributing Residence -7578 320 1900 Residence Leads Noncontributing L7 1925 -7577 324 Leads Contributing Residence -7569 325 Contributing 1905 Residence Leads -7576 328 Leads Contributing 1920 Residence L7 L7 -7568 1925 327 Contributing Residence I eads 1910 -7567 Residence L7 333 Leads Noncontributing L7 -7575 334 Leads Contributing 1920 Residence 335 1920 Residence -7566 Leads Contributing L7 1910 L7 -7574 Contributing Residence 336 Leads 1910 L7 -7575 341 Leads Noncontributing Residence 1900 -7564 345 Leads Noncontributing Residence 1930 Residence -7573 348 Leads Contributing L7 L7 -7563 349 1920 Residence Leads Contributing 351 1925 L7 -7562 Noncontributing Residence Leads 1925 L7 -7561 355 Leads Contributing Residence 1035 E Ninth Noncontributing 1920 Residence L7 -1681 1030 E Ninth Contributing L7 -1682 1102 E Ninth 1920 Residence Contributing 1950 Commercial Building L7 -1617 1103 E Ninth Noncontributing 1920 L7 -1618 1105 E Ninth Contributing Residence L7 -1619 1113 E Ninth Contributing 1910 Residence L7 -1683 1116 E Ninth Contributing 1925 Residence L7 -1620 1925 1930 Residence 1119 E Ninth Contributing Residence L7 -1621 1121 E Ninth Contributing L7 -1684 1122 E Ninth Contributing 1910 Residence 1124 E Ninth 1125 E Ninth L7 -1685 1930 Contributing Residence 1930 L7 -1622 Residence Contributing

Contributing

1930

Residence

## National Register of Historic Places Continuation Sheet

,			Tenth Street Historic District (Oak
	7	7	Cliff MPS) Dallas, Dallas County, Texas
Section number		Page	·

1130 E Ninth 1926 Institutional L7 -1686 Contributing L7 -1687 1940 1200 E Ninth Noncontributing Residence L7 -1688 1930 Residence 1204 E Ninth Contributing 1930 L7 -1624 1209 E Ninth Contributing Residence L7 -1625 1211 E Ninth Contributing 1930 Residence L7 -1689 1212 E Ninth Contributing 1920 Residence 1930 L7 -1626 1213 E Ninth Contributing Residence 1935 L7 -1690 Residence 1218 E Ninth Contributing L7 -1691 1228 E Ninth Contributing 1935 Residence L7 -1692 1232 E Ninth Contributing 1935 Residence 1930 L7 -1693 1402 E Ninth Contributing Residence 1403 E Ninth Contributing 1930 L7 -1627 Residence 1930 -1694 1406 E Ninth Contributing Residence 1930 L7 -1628 1407 E Ninth Contributing Residence L7 -1695 1410 E Ninth Noncontributing 1930 Residence L7 -1629 1945 1411 E Ninth Noncontributing Residence L7- 1696 Noncontributing 1945 Residence 1414 E Ninth 1930 L7 -1630 1415 E Ninth Contributing Residence 1930 L7 -1703 1022 Contributing Residence Noah L7 -1697 1027 Noah Contributing 1930 Residence 1930 L7 -1698 1029 Nosh Contributing Residence L7 -1699 1930 Contributing 1031 Residence Noah L7 -1704 1032 Noah Contributing 1930 Residence L7 -1700 1119 Contributing 1920 Residence Noah 1123 1920 L7 -1701 Contributing Residence Noah 1125 L7 -1702 1920 Residence Noah Contributing L7 -1705 L7 -1706 1202 Contributing 1925 Residence Noah 1216 Noah Contributing 1930 Residence 1219 Noah Noncontributing post-1944 Residence L7 -1707 1220 Contributing 1930 Residence Noah L7 -1708 1930 1222 Noah Contributing Residence L7 -1709 Noncontributing 1930 Residence 1230 Noah L7 -1953 1930 North Street Residence 1205 Noncontributing 1920 L7 -1954 1215 North Street Contributing Residence L7 -1955 1217 North Street Noncontributing 1950 **Residence** 1220 1910s L7 -1958A North Street Contributing Residence 1930 L7 -1956 1223 Contributing Residence North Street L7 -1957 1227 North Street Contributing 1925 Residence L7 -1958B 1925 1228 North Street Contributing Residence 1930 L7 -1723 Residence 1402 Plum Contributing 1930 L7 -1718 1403 Plum Noncontributing Residence 1930 L7 -1724 1406 Plum Contributing Residence L7 -1719 1945 1407 Plum Noncontributing Residence 1410 1930 L7 -1725 Plum Residence Contributing L7 -1720 1930 1411 Pium Contributing Residence L7 -1726 1930 Residence 1414 Plum Contributing 1930 L7 -1721 1415 Plum Noncontributing Residence L7 -1727 1420 Noncontributing 1930 Residence Plum L7 -1722 1419 Plum Contributing 1930 Residence L7 -1780 1021 Contributing 1925 Residence E Tenth 1911/1926 Institutional Bldg. L7 -1798 1026 Tenth Contributing 1925 L7 -1781 1027 Tenth Contributing Residence L7 -1782 1033 Contributing 1925 Residence Tenth L7 -1783 1101 1925 Residence E Tenth Contributing L7 -1899 1930 Residence 1102 Tenth Contributing L7 -1900 1104 Noncontributing 1930 Residence Tenth 1925 Residence L7 -1784 1105 E Tenth Contributing L7 -1901 1925 1106 Contributing Residence Tenth L7 -1785 1925 Residence 1107 E Tenth Noncontributing E Tenth Residence L7 -1902 1108 Contributing 1910 1930 L7 -1786 1111 Contributing Residence E Tenth N/A 1111A Noncontributing **Outbuilding** 

# **National Register of Historic Places Continuation Sheet**

Section num	ber _	7	Page	8		enth Street Historic District (Oak iff MPS) Dallas, Dallas County, Texas	
L7 -1787		E Tenth		Contributing	1925	Residence	
N/A	1119A			Noncontributing	4000	Outbuilding	
L7 -1788	1121	E Tenth		Contributing	1925	Residence	
N/A	1123	E Tenth		Noncontributing	1960	Residence	
L7 -1903	1126	E Tenth		Contributing	1925	Residence	
L7 -1904	1128	E Tenth		Contributing	1925	Residence	
L7 -1905	1136	E Tenth		Noncontributing	1925	Residence	
L7 -1906	1200	E Tenth		Contributing	1940	Residence	
L7 -1907	1206	E Tenth		Noncontributing	1930	Residence	
L7 -1789	1207	E Tenth		Contributing	1935	Residence	
L7 -1908	1208	E Tenth		Contributing	1930	Residence	
L7 -1 <b>79</b> 0	1213	E Tenth		Contributing	1910	Residence	
L7 -1909	1214	E Tenth		Noncontributing	1930	Residence	
L7 -1910	1218	E Tenth		Contributing	1925	Residence	
L7 -1791	1219	E Tenth		Contributing	1930	Residence	
L7 -1911	1224	E Tenth		Contributing	1925	Residence	
L7 -1912	1312	E Tenth		Contributing	1925	Residence	
L7 -1913	1316	E Tenth		Contributing	1930	Residence	
L7 -7611	1118	Weaver's	Allev	Contributing	1920	Residence	
L7 -7612	1120	Weaver's		Contributing	1920	Residence	

Tenth Street Historic District (Oak

### United States Department of the Interior National Park Service

## National Register of Historic Places Continuation Sheet

	8	9	Cliff MPS) Dallas, Dallas County, Texas
Section number	Pa	.ge	

#### STATEMENT OF SIGNIFICANCE:

The Tenth Street Historic District is Oak Cliff's most important African American neighborhood and named after the principal street in the area. The district is eligible at a local level under Criterion A in the area of Ethnic Heritage (Black). Although much of the historic district lies within the original plat of Oak Cliff, the district's history is somewhat different from the rest of Oak Cliff. The neighborhood includes modestly scaled residences that have little stylistic ornamentation; nevertheless, these vernacular buildings provide a tangible link to a significant, yet often overlooked part of Dallas' past. Indeed, few historic African American neighborhoods survive in Dallas, and those that do often lack the integrity evident in the Tenth Street Historic District. Many of the buildings have experienced some deterioration, but retain much of their historic character. The Oak Cliff Cemetery is approximately 1/6th of the district and closely associated with the area after its platting in 1890. The cemetery is included in the nomination noting its criterion exception (D). The period of significance is from the construction in 1890 of the oldest extant building, to 1944, fifty years ago. The historic district is part of the historic context Suburban Development in Oak Cliff, Dallas, Texas, 1887-1944.

In 1845, William H. Hord founded Hord's Ridge, a dispersed rural settlement on the site of what would be east Oak Cliff. Hord's slaves were probably the first African Americans to live in the area. Frank Thomas, one of the Black slave children born in Hord's Ridge, lived and worked in Oak Cliff until his death in the 1930s (1891-92 City Directory).

No extant buildings date to the 1840s, although the earliest evidence of activity in the area is the cemetery set aside in 1846 by William Beaty. Found near the northeast corner of the Tenth Street Historic District, Oak Cliff Cemetery is the oldest public cemetery in the area. Because it is approximately 1/6th of the entire land area of the district, the cemetery is included noting its Criterion D exception. Its significance in the district is established after the platting of the subdivision in 1890 and continues through 1944, fifty years ago.

Some freed African Americans probably began living within the bounds of the historic district after the Civil War. The former slaves of William Brown Miller, a prominent cotton farmer in the Dallas region, may have been the first to settle on land included in the district. William Hord also may have made an arrangement with Anthony Boswell, an African American, that involved the transference of the land upon which Elizabeth Chapel A.M.E. Church (Elizabeth Chapel) was later constructed.

## National Register of Historic Places Continuation Sheet

i,			Tenth Street Historic District (Oak
	8	_ 10	Cliff MPS) Dallas, Dallas County, Texas
Section number		Page	

In the early 1880s, the Elizabeth Chapel was organized by Boswell and his wife Elizabeth (for whom the church was named). While the extent of African American settlement in the area prior to 1890 is uncertain, the establishment of this local church indicates that a number of families were present. In addition, a school opened in 1886 near present-day 12th and Lancaster streets (about three blocks southwest of the district) (Dressen: 1939).

Much of the land in the Tenth Street Historic District was developed by T.L. Marsalis and the Dallas Land & Loan Company. While African Americans were in the area by the early 1880s, extensive settlement probably did not occur until Marsalis platted the neighborhood in 1890.

While the Tenth Street Addition may have been intended as a segregated community, it appears that Jim Crow policies were not institutionalized in Oak Cliff until the early 1900s. For example, W.D. Snead, a white dairyman lived on Betterton Circle just south of the new development. African American Ismael Allen had his barbershop on the north side of Lancaster Avenue near 10th Street -- in a predominately white commercial business district.

Noah Penn was one of the earliest residents of the new addition. He came to Dallas as T.L. Marsalis' coachman. Marsalis later employed Penn to clear land in Oak Cliff, which led to Penn's successful career as a carpenter, contractor and landowner. Penn married Ida Moore, and built two family homes, one of which is a Contributing property in the historic district (1925, 1033 E. 10th Street, Site No. L7-1782). Penn was a founder of the El Bethel Baptist Church, and Noah Street was named for him (1907, 1912 City Directories; First, p. 83).

Toward the end of the century, the growing Oak Cliff African American population and the tightening grip of Jim Crow combined to create a dynamic, largely self-contained community. Industrial employment could be found at J.G. Fleming & Sons, Oak Cliff Paper Mills just south of the addition on the Gulf, Colorado & Santa Fe Railroad (now Atchison, Topeka & Santa Fe). From the early 1890s to the late 1920s, the mill employed local residents, several of whom lived close to the plant on Betterton Circle (1892, 1899 Sanborn Maps; 1898-1926 City Directories).

A diversity of trades could be found among their neighbors. S.H. Best owned a grocery store on 10th Street, and the descendants of Anthony Boswell counted among their

## National Register of Historic Places Continuation Sheet

a .		Tenth Street Historic District (Oak
8	11	Cliff MPS) Dallas, Dallas County, Texas
Section number	Page	•

ranks a teacher, two laborers, a grocer, and a carpenter. Daniel Mason, a Black attorney whose office was on Commerce Street in downtown Dallas, lived at 154 Cliff Street (demolished).

In 1900, Oak Cliff had a population of 3,360, including 538 African Americans, most of whom presumably lived in the 10th Street area. On May 10, 1900, the city of Dallas purchased land for a school for African American children. Originally called the 9th Ward Public School and later the N.W. Harllee School, the early facility was razed in the 1930s to make room for the present Contributing building at 1216 E. 8th Street (1930, Site No. L7-1390).

By the early 1910s, the Tenth Street Historic District was almost completely independent of predominately white Oak Cliff. The neighborhood included doctors offices, a maternity clinic, pharmacies, stores, barber shops, nightclubs, and saloons. The African American-owned business district centered on East 10th Street, running from its intersection with Fleming Street on the east, to the 1300 block of 10th Street on the west. (1916 City Directory).

The formal dedication of the Betterton Circle Addition on February 27, 1904, had expanded the African American enclave south, but did not influence commercial enterprises to follow. Hence, East 10th Street continued to be an important commercial hub. This status was confirmed four years later with the construction of the new (present) Elizabeth Chapel A.M.E. Church (1911, 1926; 1030 E. Tenth Street). It quickly became an important landmark in the neighborhood, further serving to focus community social activity on the "commercial" district of businesses, houses and churches.

By the mid-1920s, the historic district's residential and corresponding business district had grown substantially. Grocery stores anchored each end of Tenth Street, with an undertaker, two churches, four businesses and the homes of two ministers filling out the rest of the district.

In 1925, the 2-story brick commercial building at 102 Cliff Street was constructed in the heart of the Tenth Street Addition (Photo 12). The Wabash Drug Store and two other stores were listed as tenants there in the 1930s. The building's 2-story mass and masonry construction made it unusual as most of the commercial buildings within the business district were 1-story wood frame. Nevertheless, it remains an important symbol of a once busy African American business district.

Tenth Street Historic District (Oak

### United States Department of the Interior National Park Service

## National Register of Historic Places Continuation Sheet

8	12	Cliff MPS) Dallas, Dallas County, Texas
Section number	Page	

Unlike the former business district, the residential properties found in the Historic District retain a high degree of overall integrity. Together, they represent much of the Historic District's development.

The simple shotgun house at 211 Anthony Street (1920, Site No. L7-7661) is an example of a housing type common throughout the southern United States from the 1870s to the 1920s. The narrow building with front gable and three rooms, one behind the other, was a typical arrangement. These were predominantly rental dwellings for low income urban laborers.

The L-plan house seen in Photo 10 (1910s, 1220 North Street, Site No. L7-1958A) and the pyramidal roof forms at 207 and 209 Anthony Street (1925, Site Nos. L7-7659, L7-7660, Photo 9) are representative of two transitional phases of a lower-middle income dwelling. The L-plan was the earliest of the two forms, with a larger floorplan, more detail and higher construction cost than the shotgun. The pyramidal roof cottage modified this design by incorporating the porch under the main roof.

Larger, more elaborate bungalows would be available to middle income doctors, workers and business owners. Rectangular in plan with no central hallway, bungalows often had craftsman or Classical Revival details such as the jigsawn porch railings and square vernacular Doric columns found on the house at 1034 Betterton Circle (1940, Contributing, Site No. L7-1940, Photo 5).

With the end of institutionalized Jim Crow policies, came the slow decline of the historic district's unique commercial district. African Americans were no longer a captive audience for local merchants. Economics often demanded what consumer loyalty could not withstand: a less expensive product.

Interstate 35E was constructed in the 1960s, physically cutting off the historic district from the rest of Oak Cliff, just after it began its social integration with the larger neighborhood. Resultant development pressure has adversely affected the cohesiveness of the residential district. Demolition, rather than new construction or major remodeling, has served as the neighborhood's main adversary. Very few historic commercial buildings have survived, while historic residential construction has retained a large degree of integrity. Less serious problems stem from unsympathetic modifications to some buildings and their generally deteriorating physical condition.

## National Register of Historic Places Continuation Sheet

*			Tenth Street Historic District (Oak
	8	13	Cliff MPS) Dallas, Dallas County, Texas
Section number .		Page	•

Powerful development pressures are also being exerted by a low income multi-family housing project to the west. However, recent construction activity within the historic district has been directed at sensitive rehabilitation of several houses. Clearly, the high level of architectural integrity of all forms of historic properties -- shotgun houses as well as bungalows and church buildings -- points to the efficacy of their sensitive reuse.

While low and middle income housing in the Tenth Street Historic District underwent an evolution, each of those evolutionary steps remain evident. With landmark churches and a remaining commercial building, the district still reflects the wide range of economic success enjoyed by a single community comprised of African American doctors, business owners, porters, waiters and day laborers.

The Tenth Street Historic District is eligible under Criterion A at the local level in the area of Ethnic Heritage (Black). It remains one of the earliest settlement areas for African Americans in Dallas. The period of significance extends from its platting in 1890 to 1944, the fifty year cut off at the time of nomination. As a whole, the district retains its integrity and associations as an important African American enclave of Oak Cliff.

Touth Street Historia District (Oak

## **United States Department of the Interior**National Park Service

## National Register of Historic Places Continuation Sheet

Section number	10	Page	Cliff MPS) Dallas, Dallas County, Texas
Section number .		rage	

#### **GEOGRAPHICAL DATA:**

#### **UTM REFERENCES**

- 1 14 705320 3625600
- 2 14 705500 3625600
- 3 14 705500 3625640
- 4 14 705760 3625640
- 5 14 705820 3625600
- 6 14 705860 3625300
- 7 14 705600 3625060
- 8 14 705440 3624960 9 14 705240 3624840
- 10 14 705240 3625220
- 11 14 705300 3625380

### VERBAL BOUNDARY DESCRIPTION - TENTH STREET HISTORIC DISTRICT

Beginning at the southwest corner of Block 84A/3065, lot 4, City of Dallas, thence east along the alley between E. 8th and Church to the intersection of N. Cliff, then north along N. Cliff to E. 8th Street, east on 8th Street until reaching the right-of-way of the Gulf, Colorado & Santa Fe Railroad. Thence south along the right-of-way of the Gulf, Colorado & Santa Fe Railroad to the intersection of the railroad tracks and Clarendon Drive. Thence southwest along Clarendon Drive and continuing along the said street until reaching the southwest corner of Block 119/3102, lot 2, City of Dallas. Thence north along S. Fleming Avenue, thence north along the right-of-way of Interstate 35E and continuing until reaching the point of beginning.

#### BOUNDARY JUSTIFICATION - TENTH STREET HISTORIC DISTRICT

The district boundaries include most of the original area platted in 1890. On the east the boundary is set by the former Interurban Railway land that is largely undeveloped today. The northern and southern boundaries are established by the change in land use or concentrations on non-historic properties. The western boundary is set by Interstate 35E, a significant physical boundary. All properties within the boundary were associated with the development of the African American neighborhood or related to it during the period of significance.

NPS Form 10-900-a (8-86)

OMB Approval No. 1024-0018

United States Department of the Interior National Park Service

## **National Register of Historic Places Continuation Sheet**

Section number MAPS Page 15

Tenth Street Historic District (Oak Cliff MPS) Dallas, Dallas County, Texas

SEE SITE MAP ON REVERSE

Historic Resources of Oak Cliff Dallas County, Texas SITE MAP HARDY·HECK·MOORE Austin, Texas Sheet APPX. SCALE IN FEET E. BTH ST. 1208 12 000E690U Harliee Sch CHURCH 1H 35 FRONTAGE BETTERTON CIRCLE WEAVER-IITH ST. FLEMING AVE TENTH STREET HISTORIC DISTRICT ☐ NONCONTRIBUTING CONTRIBUTING ---- DISTRICT BOUNDARY

### **National Register of Historic Places Continuation Sheet**

		PHOTOS	16
Section	number	Page	

Tenth Street Historic District (Oak Cliff MPS) Dallas, Dallas County, Texas

#### PHOTOGRAPH INVENTORY

The following information applies to all photographs except where noted:

Property Name City, County, State

Photographer

Dallas, Dallas, Texas

Tenth Street Historic District

Date of Photograph

Daniel Hardy, Hardy-Heck-Moore

July 1990

Location of Negative

Texas Historical Commission, Austin, Texas

Photo

1 of 12

Address

1026 East Tenth Street

Camera Facing

Southeast

Photo

2 of 12

Address

1100 Block of East Ninth

Camera Facing

Southwest

Photo

3 of 12

Address

1111, 1117, 1121 East Tenth Street

Camera Facing

Northwest

Photo

4 of 12

Address

1100 Block of Church

Camera Facing

Northwest

Photo

5 of 12

Address

1000 Block of Betterton Circle

Camera Facing

Southwest

**Photo** 

6 of 12

Address

300 Block of Leads

Camera Facing

Northeast

Photo

7 of 12

Address

1400 Block of Plum

Camera Facing

Southeast

## National Register of Historic Places Continuation Sheet

Section number PHOTOS Page 17

Tenth Street Historic District (Oak Cliff MPS) Dallas, Dallas County, Texas

Photo 8 of 12

Address 1100 Block of East Tenth

Camera Facing Southwest

Photo 9 of 12

Address 207-211 Anthony Street

Camera Facing West

Photo 10 of 12

Address 200 Block of Landis at North Street

Camera Facing Southeast

Photo 11 of 12

Address 1216 East Eighth

Camera Facing Southwest

Photo 12 of 12

Address 100 Block North Cliff, 1200 Block of East Tenth

Camera Facing Southeast

## National Register of Historic Places Continuation Sheet


Section number PHOTOS Page 18 Tenth Street Historic District (Oak Cliff MPS) Dallas, Dallas County, Texas

SEE CAMERA ANGLE MAP ON REVERSE

Historic Resources of Oak Cliff Dallas County, Texas

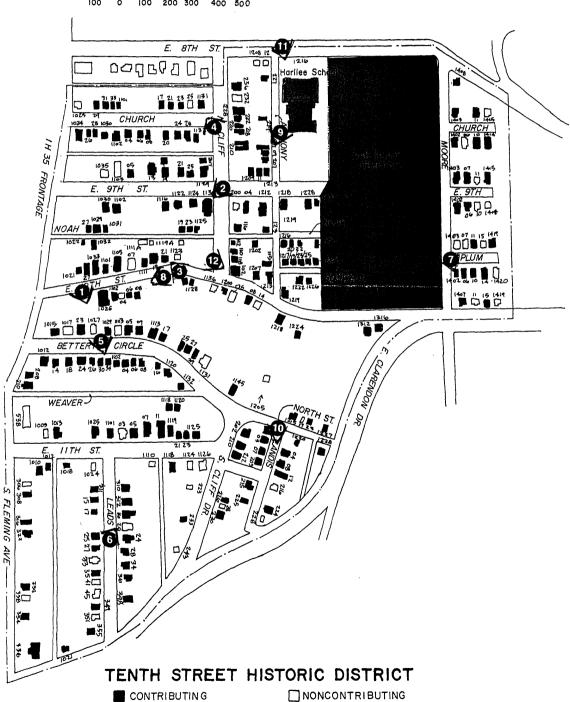
> HARDY·HECK·MOORE Austin, Texas

Sheet of



PHOTOGRAPHIC INVENTORY/

CAMERA ANGLE MAP



---- DISTRICT BOUNDARY