Neighborhood Stabilization Overlay Love Field West

April 27, 2021

Mary Lovell, Senior Planner
Sustainable Development and Construction
City of Dallas



Neighborhood Stabilization Overlay Love Field West

Staff Contact

Mary Lovell, Senior Planner

Mary.Lovell@dallascityhall.com

214-671-9471

Project Webpage

http://bit.ly/LoveFieldNSO

To speak:

Type "Speak – <u>your name and address</u>" in the **chat** box

AGENDA

- Introductions
- What is a Neighborhood Stabilization Overlay (NSO)?
- Overview of process
- Questions
- Next Steps



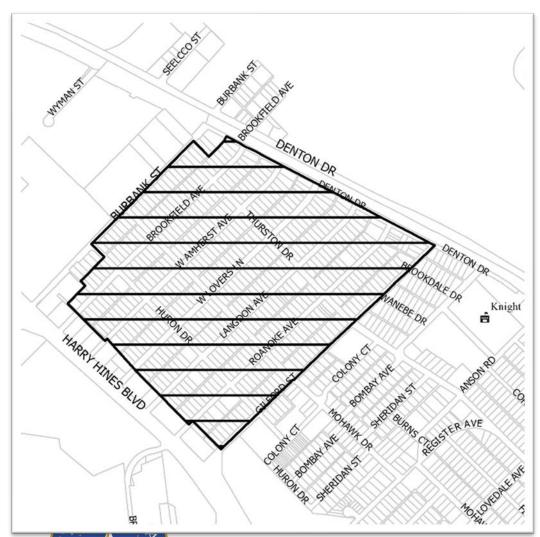
What is a Neighborhood Stabilization Overlay (NSO)?

- An overlay allows certain regulations to be made more restrictive than the base zoning.
- The existing or base zoning remains on the property.
- An NSO protects a neighborhood from new structures built that are incompatible with exiting scale of the neighborhood.
- Does not regulate materials or architectural style.



Proposed NSO Area for Love Field West

Current Zoning: R-7.5(A) Single-Family District





What regulations can be made more restrictive?

- Front yard setbacks
- Side yard setbacks
- Height
- Garage connection, location and access

To speak:



What are the current regulations in R-7.5(A)?

- Front yard setbacks minimum 25 feet
- Side yard setbacks
 – 5 feet minimum
- Height maximum 30 feet
- Garage connection, location and access not regulated in this base zoning

To speak:



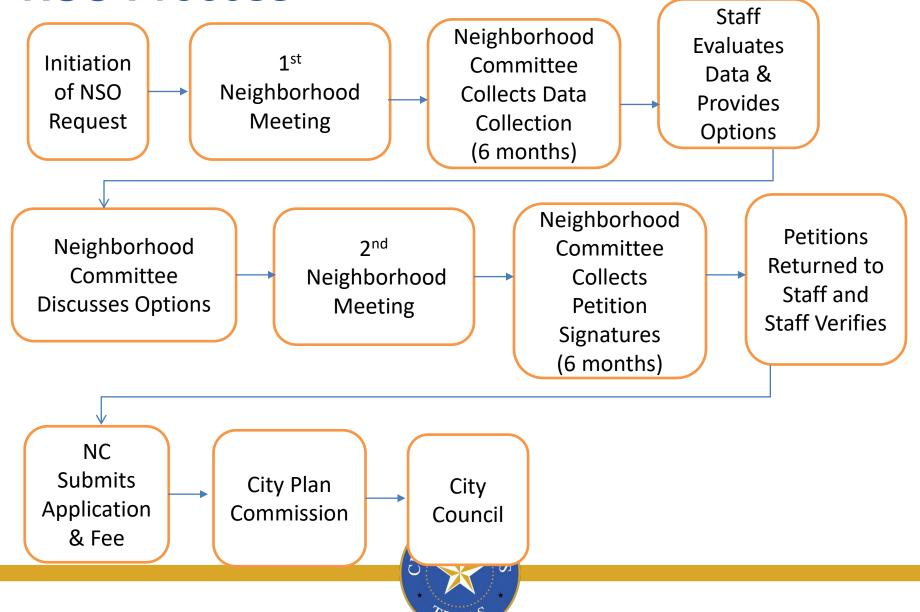
What are we focusing on?

Neighborhood Committee has expressed interest in focusing on:

- Front yard setback
- Height



NSO Process



✓ Initiation of NSO Request

- Representatives from the neighborhood submit to the Sustainable Development & Construction Department:
 - A form signed by the owners of at least 10 properties within the area
 - A map of the area to be considered
- Those who sign the form become the Neighborhood Committee.





Initiation Request Form



Date Received: ___

Neighborhood Stabilization Overlay Committee Form

Date:	Primary Contact Name:
Neighborhood/Subdivision Name:	Phone Number:
	Email:

Property owners in our neighborhood are interested in seeking a Neighborhood Stabilization Overlay District. The undersigned are the members of our Neighborhood Committee. We agree to work with staff to establish proposed regulations and boundaries for the district, collect signatures on the petition initiating the rezoning request, and serve as primary points of contact between staff and property owners. We understand that our contact information may be distributed to other property owners in the neighborhood as part of this petition process.

The Neighborhood Committee must include the owners of at least 10 properties within the boundary of the proposed Neighborhood Stabilization Overlay District. All areas of the proposed boundaries should be represented by the committee.

A map or written description of the proposed boundaries of the Neighborhood Stabilization Overlay District must be attached and submitted to the Department of Development Services in order to begin processing this request.

Neighborhood Committee

Print Name Address Phone/Email Signature								
Print Name	Address	Phone/Email	Signature					
	+		+					
		OF DAY						
	5	7/						
		S						

Staff Preliminary Review

- After a committee form is received, staff:
 - Reviews proposed boundaries to ensure compliance with ordinance requirements
 - Conducts preliminary review of area, including site visit and a review of existing zoning and land use studies
 - Communicates with the Neighborhood Committee to explain roles & responsibilities



1st Neighborhood Meeting

- Staff provides overview of the process
- Property owners have the opportunity to ask questions about the process
- Staff provides a data collection spreadsheet to the Neighborhood Committee within 2 weeks.

To speak:



Committee Data Collection

- Neighborhood Committee is charged with collecting data on each property:
 - Front yard setback
 - Height
 - 6 months to complete

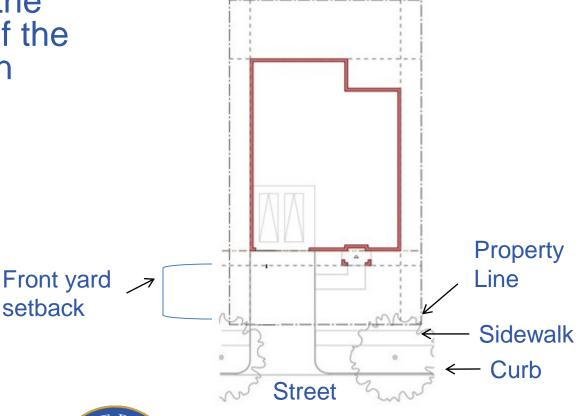
To speak:



Front Yard Setback Data Collection

Neighborhood Committee will be instructed by staff on how to measure the existing conditions of the front yard setback on each lot.

To speak:





Height Data Collection

 Neighborhood Committee will also measure and record the building height on each lot. The height is considered the midpoint of the vertical dimension between the lowest eaves and the highest ridge of the structure.



Height is a horizontal plane measured ½ way between peak and eave.

For height to be regulated beyond base zoning, the petition must be signed by more than 60% of property owners.

Staff Verifies Data & Determines Medians

- Neighborhood Committee turns in data collection spreadsheets.
- Staff verifies data.
- Staff determines medians by arranging each set of measurements in numerical order and then selects the one in the middle.

To speak:

Example of a Median

Front Yard Setback Data

- House 1 = 45 feet
- House 2 = 52 feet
- House 3 = 42 feet
- House 4 = 40 feet
- House 5 = 50 feet
- House 6 = 47 feet
- House 7 = 44 feet

Then, put in a list, in order from greatest to smallest

52

50

47

45 This is the median because it is exactly in the middle

44

42

40



Development of Proposed Overlay Regulations

- Proposed overlay regulations must be between the current zoning regulation and existing median in the neighborhood.
- Staff & the Neighborhood Committee use medians to develop proposed regulations.

To speak:

2nd Neighborhood Meeting

- Staff outlines the proposed regulations.
- Staff provides a petition for every property in the proposal area to the Neighborhood Committee.
- Property owners have the opportunity to ask questions about the petition and the proposed regulations of the overlay.
- Neighborhood Committee collects signatures on the petitions.




Petition Signatures

- The neighborhood committee has 6 months to collect signed petitions and submit them to staff
- Time frame is based on the number of properties in the proposed NSO:
 - Fewer than 50 single family structures = 3 months
 - 50 or more single family structures = 6 months



PROPOSED NEIGHBORHOOD STABILIZATION OVERLAY PETITION FOR PROPERTY OWNER SIGNATURES LA BAJADA NEIGHBORHOOD



A. Attention Property Owner:

- General information about the Neighborhood Stabilization Overlay program may be found online at www.dallascityhall.com/development_services/neighborhood_overlay.html.
- Please review the proposed regulations before signing the petition. If you have any questions concerning these regulations, contact the Development Services Department at the number listed on the back of this form.

B. Proposed Regulations:

The following proposed regulations were selected by the neighborhood committee

Regulation	Existing Zoning R-5(A)	Median House	Proposed NSO Regulations
Height (measured to midpoint of roof)*	30 feet	13 feet	27 feet
Garage access	Not regulated	Not measured	None
Garage location	Not regulated	Not measured	None
Garage connection	Not regulated	Not measured	None
Front setback	Not measured	Not measured	None
Corner side yard setback	Not measured	Not measured	None
Interior side yard setback (Left side from street)	Not measured	Not measured	None
Interior side yard setback (Right side from street)	Not measured	Not measured	None

By signing this petition, you are indicating SUPPORT for the Neighborhood Stabilization Overlay application with the proposed

NSO regulations listed above.									
	Property address	Owner name	Property owner signature	Printed name	Date				
	2000								

Petition Submittal

- Once the committee has signatures from owners of more than 50% of the properties (60% if the committee proposes to regulate height), the committee submits the following:
 - Signed petitions
 - Application & Fee (no fee if 75% or more support the requested NSO)
- Staff then verifies petitions and schedules the NSO request for City Plan Commission
- Upon submittal of petitions and fees, the request becomes a zoning case



City Plan Commission

- Property owners mailed a notice at least 10 days prior to CPC hearing with a reply form and a link to the draft ordinance
- Reply form allows owners to indicate support of, or opposition to, the proposed NSO
- Responses are summarized and comments distributed to planning commissioners at the public hearings

To speak:



City Planning Commission Action

- CPC recommendation:
 - Approval: Request scheduled for City Council hearing
 - Denial: Request is not considered by Council and two-year waiting period applies for all properties within the request area
 - Staff notifies Neighborhood Committee of CPC action and date of Council hearing, if CPC recommendation is approval



City Council Public Hearing

- Property owners mailed a notice at least 15 days prior to the City Council hearing with a reply form and a link to the draft ordinance.
- Council takes final action on the NSO request.
- Staff sends to the neighborhood committee a letter indicating the final Council action and a copy of the final ordinance.



Questions

To speak:



Next Steps

- Neighborhood Committee collects property measurements
 - Front Yard Setback
 - Height



Neighborhood Stabilization Overlay Love Field West

Staff Contact

Mary Lovell, Senior Planner

Mary.Lovell@dallascityhall.com

214-671-9471

Project Webpage

http://bit.ly/LoveFieldNSO

