KEY FOCUS AREA: Economic Vibrancy

AGENDA DATE: June 25, 2014

COUNCIL DISTRICT(S): 4, 5, 7, 8

DEPARTMENT: Housing/Community Services

CMO: Theresa O'Donnell, 671-9195

MAPSCO: 55P T 56S T W X 57R 65D E M 66A J K

SUBJECT

Authorize (1) approval of the development plans submitted to the Dallas Housing Acquisition and Development Corporation by RPL Properties, LLC for the construction of affordable houses; (2) the sale of 19 vacant lots (list attached) from Dallas Housing Acquisition and Development Corporation to RPL Properties, LLC; and (3) execution of a release of lien for any non-tax liens on the 19 properties that may have been filed by the City, if any – Financing: No cost consideration to the City

BACKGROUND

On June 18, 2003, Governor Perry signed the Urban Land Bank Demonstration Program Act. The Act allows the governing body of a municipality to adopt an Urban Land Bank Demonstration Program in which the officer charged with selling real property ordered sold pursuant to foreclosure of a tax lien may sell certain eligible real property by private sale to a land bank for the purpose of affordable housing developments. The City Council then established the Dallas Housing Acquisition and Development Corporation (DHADC or Land Bank) as its land bank for the purpose of acquiring, holding and transferring unimproved real property under Subtitle A, Title 12, Local Government Code, Chapter 379C on January 28, 2004.

RPL Properties, LLC has submitted proposals and development plans to DHADC for 19 lots shown on the attached list. The DHADC Board has approved the development plans and sale, subject to City Council approval. This item will authorize City Council approval of the development plans submitted by RPL Properties, LLC to the City's Land Bank, the sale of those lots from DHADC to RPL Properties, LLC and the release of lien for any non-tax liens that may have been filed by the City, if any.

BACKGROUND (continued)

The vacant lots were purchased by DHADC from a Sheriff's sale pursuant to foreclosure of tax liens and any non-tax liens. DHADC's Deed without Warranty to RPL Properties, LLC will contain a reverter that returns the property to DHADC if a construction permit is not applied for by RPL Properties, LLC and construction financing is not closed within three years of conveyance.

RPL Properties, LLC will build affordable houses on the lots. The approximate square footage and sales prices of the houses will be from 1,300 square feet to 1,500 square feet and from \$100,000 to \$128,000. The lots will be deed restricted for sale to a low income family and will require at least 25 percent of the developed homes (5 in this proposal) to be sold to households with gross household incomes not greater than 60 percent of the Area Median Family Income (AMFI) as determined annually by HUD. A maximum of 30 percent of the developed homes (5 in this proposal) may be sold to households with gross incomes from 81 percent to 115 percent of the AMFI as determined annually by HUD. If 30 percent of the homes are sold to buyers at 81 percent to 115 percent of the AMFI, the remaining homes (9 in this proposal) will be sold to buyers below 81 percent of the AMFI and in compliance with the minimum 25 percent requirement to sell to buyers below 60 percent of the AMFI. DHADC will receive \$81,000.00 for the sales price, as calculated from the 2013-14 Land Bank Plan approved by City Council.

PRIOR ACTION/REVIEW (Council, Boards, Commissions)

On January 28, 2004, by Resolution No. 04-0458, the City Council established DHADC as its land bank for the purpose of acquiring, holding and transferring unimproved real property for the purpose of promoting the development of affordable housing as allowed under Chapter 379C of the Texas Local Government Code.

On September 16, 2013, the Housing Committee was briefed regarding the Urban Land Bank Demonstration Program which outlined the process and status of the program.

On May 22, 2014, DHADC approved the development plans and sale of 19 lots from DHADC to RPL Properties, LLC.

FISCAL INFORMATION

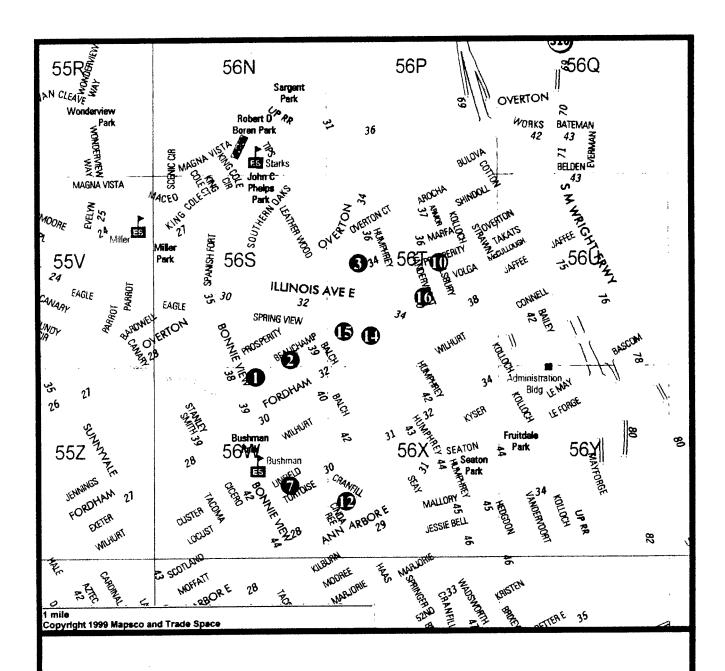
No cost consideration to the City

MAPS

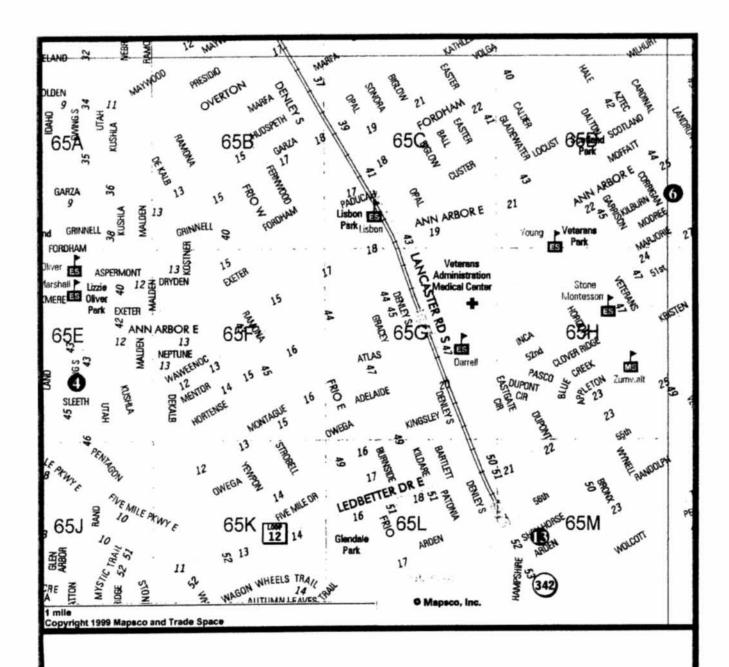
Attached

Land Bank (DHADC) Sale of Lots to Dallas Area Habitat for Humanity

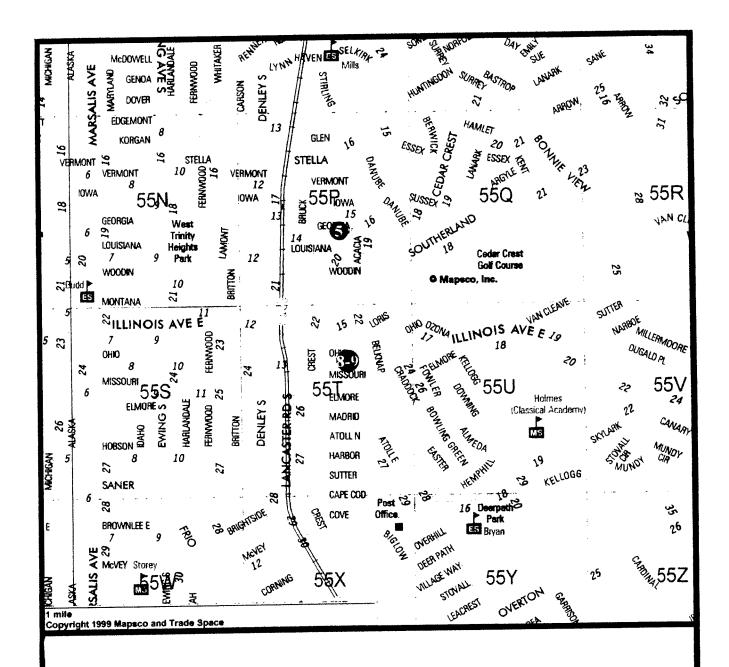
| Property Address | <u>Mapsco</u> | Amount of Non-Tax Liens |
|------------------|---------------|--------------------------|
| 1. 2019 Bayside | 43M | \$8,290.00 \$6,739.92 |
| 2. 1831 Dennison | 44J | \$6,739.9Z |



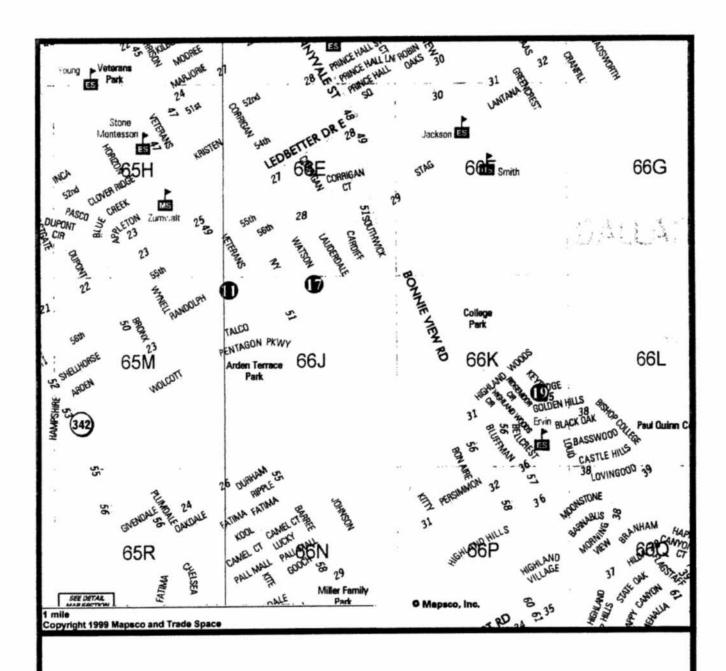
| PROPERTY ADDRESS | MAPSCO | DISTRICT |
|----------------------|-------------|----------|
| 1. 3023 Beauchamp | 56W | 4 |
| 2. 3067 Beauchamp | 56S | 4 |
| 3. 3421 Beauchamp | 56T | 4 |
| 7. 2820 Linfield | 56W | 4 |
| 10. 3706 Prosperity | 56T | 4 |
| 12. 2930 Seaton | 5 6X | 4 |
| 14. 3367 Springview | 5 6T | 4 |
| 15. 3347 Springview | 56T | 4 |
| 16. 3923 Vandervoort | 56T | 4 |
| | | |



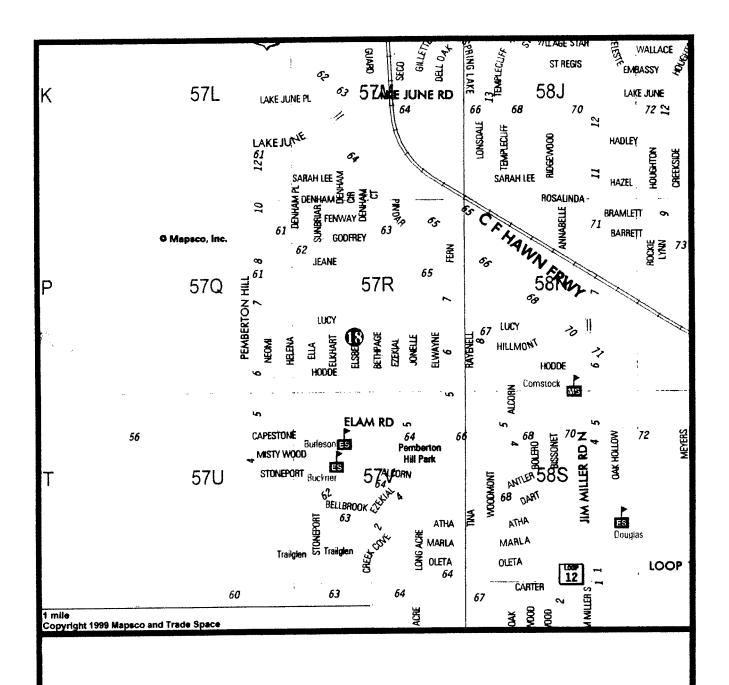
| PROPERTY ADDRESS | MAPSCO | COUNCIL DISTRICT |
|---------------------|--------|---------------------|
| 4. 4407 S. Ewing | 65E | 7 |
| 6. 2623 Kilburn | 66A | 4 |
| 13. 2124 Shellhorse | 65M | 8 |



| MAPSCO | DISTRICT |
|--------|------------|
| 55P | 4 |
| 55T | 4 |
| 55T | 4 |
| | 55P 55T |



| PROPERTY ADDRESS | MAPSCO | COUNCIL DISTRICT |
|-------------------|--------|---------------------|
| 11. 2531 Randolph | 66J | 8 |
| 17. 5131 Watson | 66J | 8 |
| 19. 3432 Keyridge | 66K | 8 |



| PROPERTY ADDRESS | MAPSCO | COUNCIL DISTRICT |
|------------------|--------|---------------------|
| 18. 659 Elsberry | 57R | 5 |

WHEREAS, on January 28, 2004, the City Council established the Dallas Housing Acquisition and Development Corporation (DHADC) as its land bank for the purpose of acquiring, holding and transferring unimproved real property under Subtitle A, Title 12, Local Government Code, Chapter 379C; and

WHEREAS, on August 11, 2010, the City Council authorized a new contract with DHADC for the provision of land bank services as set forth in the amended Program Statement for the Dallas Urban Land Bank Demonstration Program by Resolution No. 10-1952; and

WHEREAS, RPL Properties, LLC submitted proposals and development plans to DHADC for 19 lots shown on Exhibit "A" and the DHADC Board has approved the development plans and sale, subject to City Council approval; and

WHEREAS, the City Council desires to approve the development plans shown on Exhibit "B" submitted by RPL Properties, LLC and authorize the sale of the said 19 lots from DHADC to RPL Properties, LLC to build affordable houses;

NOW, THEREFORE,

BE IT RESOLVED BY THE CITY COUNCIL OF THE CITY OF DALLAS:

Section 1. That the development plans shown on Exhibit "B" submitted by RPL Properties, LLC and the sale of 19 lots shown on "Exhibit A" from DHADC to RPL Properties, LLC is approved.

Section 2. That the City Manager, upon approval as to form by the City Attorney, is authorized to execute a release of lien for any non-tax liens that may have been filed by the City on the lots shown on Exhibit "A".

Section 3. That this resolution shall take effect immediately from and after its passage in accordance with the provisions of the Charter of the City of Dallas, and it is accordingly so resolved.

| 10.23 PARCEL STREET ADDRESS QUALIFIED | | A A VOLUME CO. |
|--|------------------------------|----------------|
| 3023 Beauchamp Lot & Plus's Addition Black A 6089 3067 Beauchamp Let 23 Black 1 6089 3421 Beauchamp Lot 31 A Coleman Wolfind Addition Black 16 6994 4407 N. Ewing Lot 20 Coop is bath Addition Black 60 693 1537 Georgia Wear 40 61 61 of 15 & Lot 16 Itmay Heights Addition Black 20 10 10 15 & Lot 16 Itmay Heights Addition Black 20 11 of 15 & Lot 16 Itmay Heights Addition Black 20 11 of 15 & Lot 16 Itmay Heights Addition Black 20 11 of 15 & Lot 16 Itmay Heights Addition Black 20 11 of 15 & Lot 16 Itmay Heights Addition Black 20 11 of 15 Highland Acres Addition Black 20 11 of 15 Highlands Addition Black 20 12 Highlands Addition | NUMBER OF HOMEOWNER UNITS | AMOUNT |
| 3067 Beauchamp Itani 23 Bisca, v. 6089 3421 Beauchamp Lot 31 A. Coleman-Worked Adatest Bisca 6594 4407 St. Ewing Lot 20 Gast P. Sheth Adatest Bisca 6509 ISST Georgia West 40 5723 2623 Kilburn Lot 24 Highland Actes Adatest Bisca 2 5154 2820 Linffeld Tant 2 Frundale Actes 2nd Intahlinean Addesse Bisca 2 1540 Lot 24 Highlands Addesse Bisca 3 4240 Lot 22 Highlands Addesse Bisca 3 4240 Lot 22 Highlands Addesse Bisca 3 4240 Lot 22 Highlands Addesse | - | N 050 W |
| File of Control Addition Recta Addition Actor Addition Actor Addition Actor Addition Actor Addition Addition | 1 | \$4.050 tid |
| R sch Addition Actor Addition Actor Addition Actor Addition Actor 2nd Installment Addition Addition | , | 90 950 PS |
| Activate francis inceptes Addition> Activated Addition Activates 2nd fraundingen Addition Addition | 1 | 94 050 no |
| Actos Addenon Actos 2nd Installunce Addenon Addenon | Į. | \$4.050.00 |
| | 1 | \$4.050.00 |
| h Valderen h Valderen | ï | N 050 W |
| h Addition | 1 | \$4.050.00 |
| | 1 | N 050 K |
| 3706 Prosperity 10 Lot 1 Spring Dell Addition Black F 6095 | | N 050 10 |

| | | LAND BANK PROPERTY | | |
|--------|--|---|--|-------------|
| PARCEL | STREET ADDRESS LEGAL DESCRIPTION | QUALIFIED | NUMBER OF HOMEOWNER UNITS | SALE |
| Ξ | 2531 Randolph East 50 of Lot 18 Goldmar, Addition 2nd Installment Block to 6854 | RPL Proposites LLC | - | 54.500 ue |
| 2 | 2930 Senton Lot In Fruidale Actes Addition Block 26 8617 | Kit Propense, LLC | • | 94.580 UU |
| 2 | 2124 Shellhorse Lot M. James Cole Survey. Abstract No. 232 Block. 3:5819 | RPL Properties, LLC | 1 | 34.540 00 |
| = | 3367 Springs iew Lot 40. Romue V 1000 Curclens Addunca Lu Soziesa Isback F. 6088 | KPL Propenses, LLC | | \$4.500.00 |
| 2 | 3347 Springs iew Lat 42 Benne V von Candens Addition Hitach F 6028 | RPI Properties 11.C | - | Sau 60 |
| 2 | 3923 Vandervoort Lot 26 Bonne Ves Gardens 2nd Installment Addition Hisch 16044 | RPI Properties LLC | - | \$4.500 to |
| ۲. | 5131 Watson South 1 2 of Lot 11. 3rd Installment Coldmine Addition Block 7: 0455 | KPI Properties, LLC | | \$4 500 00 |
| * | 659 Elaberry Lot 18, Home Gardens No. 3 Addition Bleck (1925) | KPI Properties, LLC | ī | M-500 00 |
| 2 | 3422 Key ridge Lot 3 Highland Woods No. 2 Addition Hook 18 6466 | RPL Properties, LLC | i. | \$4.500 00 |
| TOTAL | The state of the s | David Children and The State of the Control of the | THE RESERVE THE PROPERTY OF THE PARTY OF THE | \$40,500.00 |

EXHIBIT B

SECTION II: DEVELOPMENT PLAN

A. DESCRIPTION OF THE LAND REQUESTED FOR DEVELOPMENT

| (1) Numbe | r of lots requested in this proposal |
|------------------------------------|---|
| (2) Land B | ank name for this parcel of lots Dallas Housing Acquisition & Development Corporation |
| (3) Provide (the "Prop | e the property address and legal description of the land requested (attach extra sheets if necessary) erty") (See attachment #1) |
| В. | DESCRIPTION OF PROPOSED HOUSES ENTITY WILL CONSTRUCT |
| restricted: 30% of the for sale to | 6% of the Land Bank properties sold during any given fiscal year to be developed shall be deed for sale to households with gross annual incomes not greater than 60% of AMFI. No more than the Land Bank properties sold during any given fiscal year to be developed shall be deed restricted households with gross annual incomes between 81% and 115% of AMFI. (At least 70% of the properties sold during any fiscal year to be developed shall be deed restricted for sale to swith gross annual incomes at 80% AMFI or less.) |
| Single | Family Home (to be sold to low income households at 60% or less of AMFI): |
| | Number of homes to be built on lots |
| Single | e Family Home (to be sold to low income households at 80% or less of AMFI): |
| | Number of homes to be built on lots 9 |
| Single | e Family Home (to be sold to low income households between 81% and 115% of AMFI): |
| | Number of homes to be built on lots |

Attach extra sheet(s) breaking out above information for each different model of home.

PROVIDE FLOOR PLANS AND ELEVATIONS.

C. CONSTRUCTION TIMETABLE

State the number of days it will take you to complete construction and sale of improved Property from the date of obtaining the executed deed from DHADC. Attach a schedule, if you desire. The deed conveying property sold by DHADC will include a right of reverter so that if the Entity does not apply for a construction permit and close on any construction financing within a two year period following the date of conveyance of the property from the DHADC to the Entity, the property will revert to the DHADC for subsequent resale.

| Commencement of Construction | 90 | days | | | |
|-------------------------------------|------------|--------------|----------|------|------|
| Completion of Construction | 90-120_ | days | | | |
| Sale of first affordable housing un | nit to low | income hous | eholds _ | 120_ | days |
| Sale of last affordable unit to low | income h | nouseholds _ | 210 | | days |

KEY FOCUS AREA: Economic Vibrancy

AGENDA DATE: June 25, 2014

COUNCIL DISTRICT(S): 6

DEPARTMENT: Housing/Community Services

CMO: Theresa O'Donnell, 671-9195

MAPSCO: 43M 44J

SUBJECT

Authorize (1) approval of the development plan submitted to the Dallas Housing Acquisition and Development Corporation by Dallas Area Habitat for Humanity for the construction of affordable houses; (2) the sale of 2 vacant lots (list attached) from Dallas Housing Acquisition and Development Corporation to Dallas Area Habitat for Humanity; and (3) execution of a release of lien for any non-tax liens on the 2 properties that may have been filed by the City, if any — Financing: No cost consideration to the City

BACKGROUND

On June 18, 2003, Governor Perry signed the Urban Land Bank Demonstration Program Act. The Act allows the governing body of a municipality to adopt an Urban Land Bank Demonstration Program in which the officer charged with selling real property ordered sold pursuant to foreclosure of a tax lien may sell certain eligible real property by private sale to a land bank for the purpose of affordable housing developments. The City Council then established the Dallas Housing Acquisition and Development Corporation (DHADC or Land Bank) as its land bank for the purpose of acquiring, holding and transferring unimproved real property under Subtitle A, Title 12, Local Government Code, Chapter 379C on January 28, 2004.

Dallas Area Habitat for Humanity (Habitat) has submitted a proposal and development plan to DHADC for 2 lots shown on the attached list. The DHADC Board has approved the development plan and sale, subject to City Council approval. This item will authorize City Council approval of the development plan submitted by Habitat to the City's Land Bank, the sale of those lots from DHADC to Habitat and the release of lien for any non-tax liens that may have been filed by the City, if any.

BACKGROUND (continued)

The vacant lots were purchased by DHADC from a Sheriff's sale pursuant to foreclosure of tax liens and any non-tax liens. DHADC's Deed without Warranty to Habitat will contain a reverter that returns the property to DHADC if a construction permit is not applied for by Habitat and construction financing is not closed within three years of conveyance.

Habitat will build affordable houses on the lots. The approximate square footage and sales prices of the houses will be 1,279 square feet and from \$80,000 to \$90,000. The lots will be deed restricted for sale to a low income family and will require at least 25 percent of the developed homes (2 in this proposal) to be sold to households with gross household incomes not greater than 60 percent of the Area Median Family Income (AMFI) as determined annually by HUD. A maximum of 30 percent of the developed homes (0 in this proposal) may be sold to households with gross incomes from 81 percent to 115 percent of the AMFI as determined annually by HUD. If 30 percent of the homes are sold to buyers at 81 percent to 115 percent of the AMFI, the remaining homes (0 in this proposal) will be sold to buyers below 81 percent of the AMFI and in compliance with the minimum 25 percent requirement to sell to buyers below 60 percent of the AMFI. DHADC will receive \$10,000.00 for the sales price, as calculated from the 2013-14 Land Bank Plan approved by City Council.

PRIOR ACTION/REVIEW (Council, Boards, Commissions)

On January 28, 2004, by Resolution No. 04-0458, the City Council established DHADC as its land bank for the purpose of acquiring, holding and transferring unimproved real property for the purpose of promoting the development of affordable housing as allowed under Chapter 379C of the Texas Local Government Code.

On September 16, 2013, the Housing Committee was briefed regarding the Urban Land Bank Demonstration Program which outlined the process and status of the program.

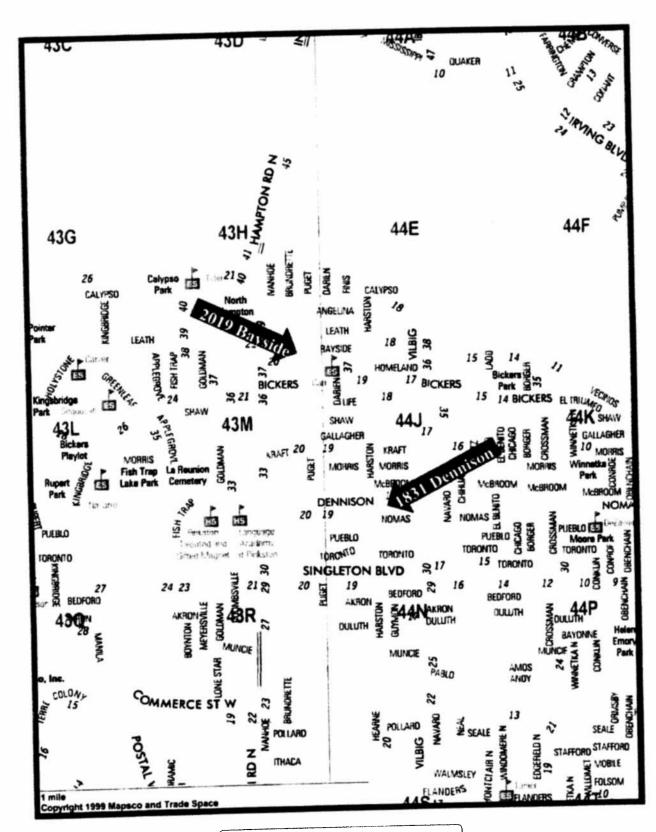
On May 22, 2014, DHADC approved the development plan and sale of 2 lots from DHADC to Habitat.

FISCAL INFORMATION

No cost consideration to the City

MAP

Attached



MAPSCO 43M & 44J

WHEREAS, on January 28, 2004, the City Council established the Dallas Housing Acquisition and Development Corporation (DHADC) as its land bank for the purpose of acquiring, holding and transferring unimproved real property under Subtitle A, Title 12, Local Government Code, Chapter 379C; and

WHEREAS, Dallas Area Habitat for Humanity (Habitat) submitted a proposal and development plan to DHADC for 2 lots shown on Exhibit "A" and the DHADC Board has approved the development plan and sale, subject to City Council approval; and

WHEREAS, the City Council desires to approve the development plan shown on Exhibit "B" submitted by Habitat and authorize the sale of the said 2 lots from DHADC to Habitat to build affordable houses:

NOW, THEREFORE,

BE IT RESOLVED BY THE CITY COUNCIL OF THE CITY OF DALLAS:

Section 1. That the development plan shown on Exhibit "B" submitted by Habitat and the sale of 2 lots shown on Exhibit "A" from DHADC to Habitat is approved.

Section 2. That the City Manager, upon approval as to form by the City Attorney, is authorized to execute a release of lien for any non-tax liens that may have been filed by the City on the lots shown on Exhibit "A".

Section 3. That this resolution shall take effect immediately from and after its passage in accordance with the provisions of the Charter of the City of Dallas, and it is accordingly so resolved.

| THE RESERVE TO SERVE THE PARTY OF THE PARTY | | | | |
|---|---|----------------------------------|------------------------------|-------------|
| PARCEL | STREET ADDRESS LEGAL DESCRIPTION | PURCHASER | NUMBER OF HOMEOWNER UNITS | AMOUNT |
| - | 2019 Bayside Lot 30, Rossevel Mane Ist installment Addition Black 14 7130 | Dallas Arca Habstat for Humanity | - | 00 000 55 |
| ~ | 1831 Dennisson Lot B. Vakory Gardens Addition Hares F 7123 | Dales Voe Hebitet for Humanity | | 25 100 000 |
| | Diver i its | | | \$19,000.00 |

EXHIBIT B

SECTION II: <u>DEVELOPMENT PLAN</u>

A. DESCRIPTION OF THE LAND REQUESTED FOR DEVELOPMENT

| (1) Numb | ber of lot | s requested in th | is propo | sal2 | | | |
|--|--|--|--|--|---|---|--|
| (2) Land | Bank na | me for this parce | l of lots | s. <u>Unk</u> | nown | | |
| (3) Provio (the "Pro | | operty address a | nd legal | description | of the land requested (at | tach extra sheets i | f necessary) |
| | Number | Street | Lot | Block | Subdivision | DCAD Value | Plan |
| Γ | 1831 | DENNISON | 8 | F/7122 | Victory Gardens | \$ 9,200.00 | TBD |
| | 2019 | BAYSIDE | 30 | 14/7130 | | \$ 8,860.00 | TBD |
| ipon the B | size of the | ne property and t | he fami | ly need. Att | ty (3 bedroom) or Whitner cached are the two floor poses ENTITY WILL Co | olans. ONSTRUCT | |
| restricted 30% of the for sale to Land Ban nousehold | for sale he Land l he househ nk proper ds with g | to households we Bank properties olds with gross a rties sold during gross annual inco | rith gros sold dur annual i any fisc omes at | s annual inc ring any giv ncomes bets cal year to b 80% AMFI | comes not greater than 60 en fiscal year to be developed shall be deed or less.) | 0% of AMFI. No no note of the longed shall be deed AMFI. (At least 70 directions and the longestricted for sale | nore than I restricted 1% of the |
| Singl | Ni Sc Ni Ni Ty | umber of homes juare Footage of umber of Bedroo umber of Garage /pe of Exterior V | to be by each ho oms/Bat es <u>l</u> /eneer_ | uilt on lots ome A hs in each h Number of Brick or ha | l on each lot Approximately 1279 AC Carports Detached ardiboard Which in idies to Qualified Low Ir | ; 1691 total Attached sides 4 | 80-90,000 |
| Single | Ni Sq | umber of homes ware Footage of | to be bu | uilt on lots _ | | ess of AMFI): | |
| | Ni Ty | imber of Bedroo imber of Garage rpe of Exterior V our Sales Price r | sl /eneer_ | Number of C | | Attached | |
| Single | e Family | Home (to be se | ol d to k | ow income | households between 81° | % and 115% of A | MFI): |
| | Sq Nu Nu Ty | pe of Exterior V | each ho ms/Bat s N eneer_ | ome hs in each h Number of C | | | _ |

Attach extra sheet(s) breaking out above information for each different model of home.

PROVIDE FLOOR PLANS AND ELEVATIONS.

C. CONSTRUCTION TIMETABLE

State the number of days it will take you to complete construction and sale of improved Property from the date of obtaining the executed deed from DHADC. Attach a schedule, if you desire. The deed conveying property sold by DHADC will include a right of reverter so that if the Entity does not apply for a construction permit and close on any construction financing within a two three year period following the date of conveyance of the property from the DHADC to the Entity, the property will revert to the DHADC for subsequent resale.

| Commencement of Construction _ | 1095 | _ days | | | |
|---------------------------------------|--|------------------|------|------|------|
| Completion of Construction | 1215 | days | | | |
| Sale of first affordable housing uni | t to low incom | e households | 1305 | | days |
| Sale of last affordable unit to low i | ncome househousehousehousehousehousehousehouse | olds <u>1305</u> | | days | |

KEY FOCUS AREA: Economic Vibrancy

AGENDA DATE: June 25, 2014

COUNCIL DISTRICT(S): 3, 6

DEPARTMENT: Housing/Community Services

CMO: Theresa O'Donnell, 671-9195

MAPSCO: 42H L P Q 43F H J K M N P 44E J N P

SUBJECT

Authorize (1) approval of the development plans submitted to the Dallas Housing Acquisition and Development Corporation by Commonwealth Companies, LLC for the construction of affordable houses; (2) the sale of 30 vacant lots (list attached) from Dallas Housing Acquisition and Development Corporation to Commonwealth Companies, LLC; and (3) execution of a release of lien for any non-tax liens on the 30 properties that may have been filed by the City — Financing: No cost consideration to the City

BACKGROUND

On June 18, 2003, Governor Perry signed the Urban Land Bank Demonstration Program Act. The Act allows the governing body of a municipality to adopt an Urban Land Bank Demonstration Program in which the officer charged with selling real property ordered sold pursuant to foreclosure of a tax lien may sell certain eligible real property by private sale to a land bank for the purpose of affordable housing developments. The City Council then established the Dallas Housing Acquisition and Development Corporation (DHADC or Land Bank) as its land bank for the purpose of acquiring, holding and transferring unimproved real property under Subtitle A, Title 12, Local Government Code, Chapter 379C on January 28, 2004.

Commonwealth Companies, LLC has submitted proposals and development plans to DHADC for 30 lots shown on the attached list. The DHADC Board has approved the development plans and sale, subject to City Council approval. This item will authorize City Council approval of the development plans submitted by Commonwealth Companies, LLC to the City's Land Bank, the sale of those lots from DHADC to Commonwealth Companies, LLC and the release of lien for any non-tax liens that may have been filed by the City.

BACKGROUND (continued)

The vacant lots were purchased by DHADC from a Sheriff's sale pursuant to foreclosure of tax liens and any non-tax liens. DHADC's Deed without Warranty to Commonwealth Companies, LLC will contain a reverter that returns the property to DHADC if a construction permit is not applied for by Commonwealth Companies, LLC and construction financing is not closed within three years of conveyance.

Commonwealth Companies, LLC will build affordable houses on the lots. The approximate square footage and sales prices of the houses will be from 1,250 square feet to 1,750 square feet and from \$85,000 to \$125,000. The lots will be deed restricted for sale to a low income family and will require at least 25 percent of the developed homes (9 in this proposal) to be sold to households with gross household incomes not greater than 60 percent of the Area Median Family Income (AMFI) as determined annually by HUD. A maximum of 30 percent of the developed homes (9 in this proposal) may be sold to households with gross incomes from 81 percent to 115 percent of the AMFI as determined annually by HUD. If 30 percent of the homes are sold to buyers at 81 percent to 115 percent of the AMFI, the remaining homes (12 in this proposal) will be sold to buyers below 81 percent of the AMFI and in compliance with the minimum 25 percent requirement to sell to buyers below 60 percent of the AMFI. DHADC will receive \$151,530.00 for the sales price, as calculated from the 2013-14 Land Bank Plan approved by City Council.

PRIOR ACTION/REVIEW (Council, Boards, Commissions)

On January 28, 2004, by Resolution No. 04-0458, the City Council established DHADC as its land bank for the purpose of acquiring, holding and transferring unimproved real property for the purpose of promoting the development of affordable housing as allowed under Chapter 379C of the Texas Local Government Code.

On September 16, 2013, the Housing Committee was briefed regarding the Urban Land Bank Demonstration Program which outlined the process and status of the program.

On May 22, 2014, DHADC approved the development plans and sale of 30 lots from DHADC to Commonwealth Companies, LLC.

FISCAL INFORMATION

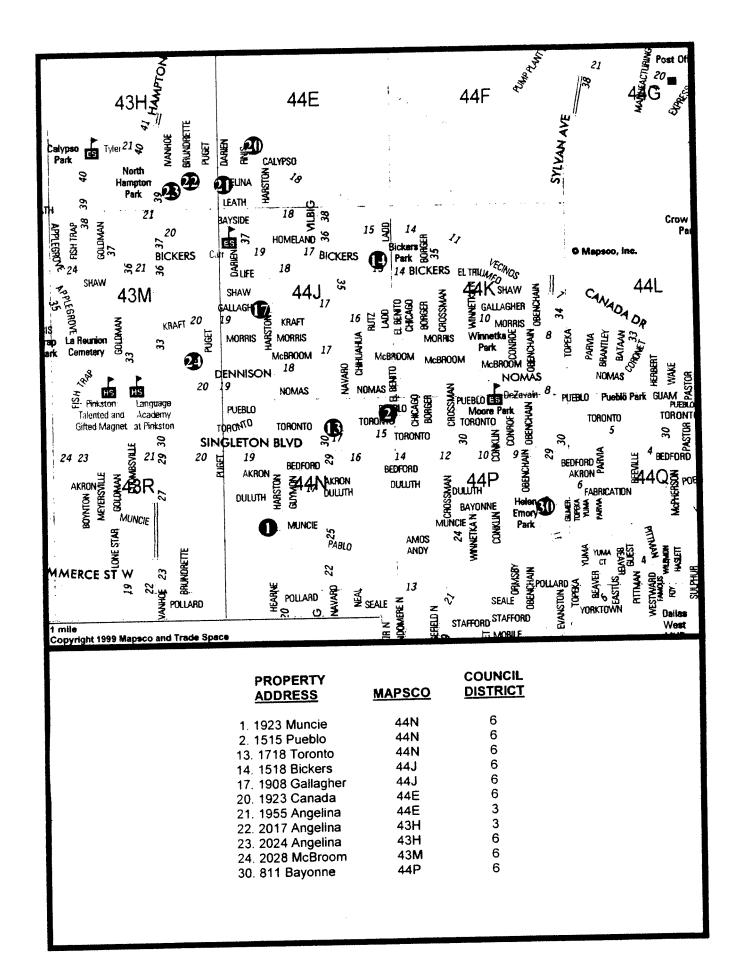
No cost consideration to the City

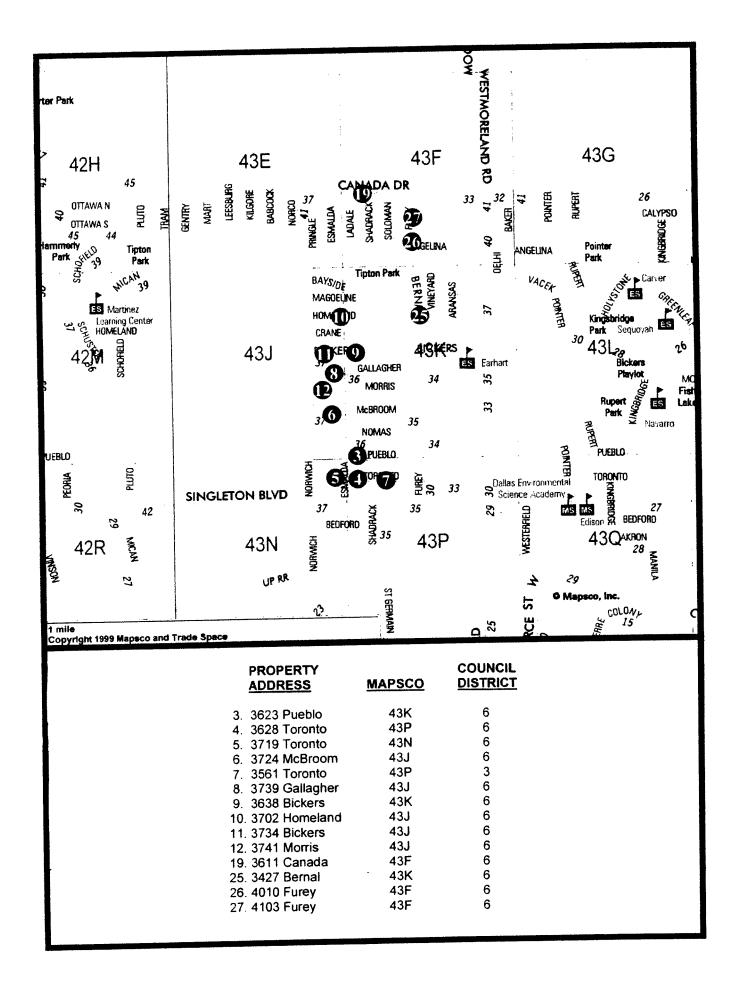
MAP

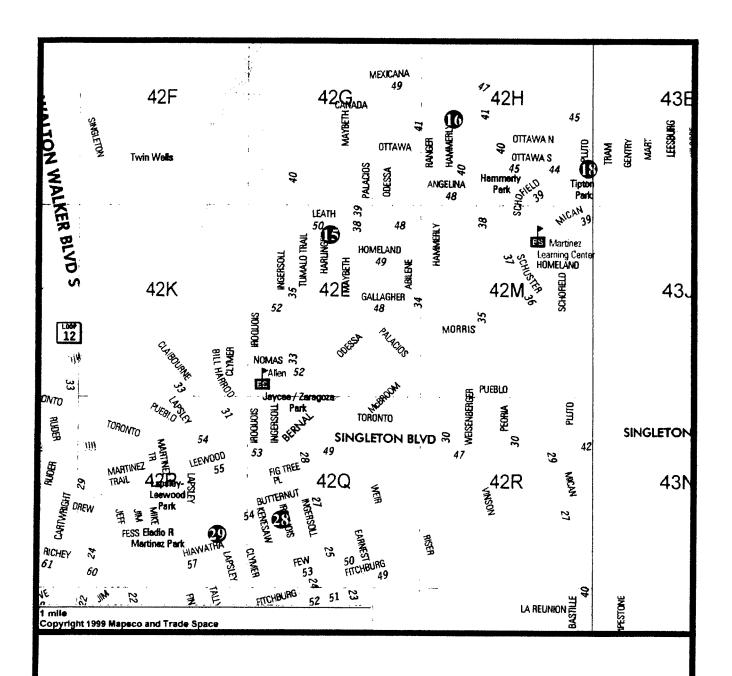
Attached

Land Bank (DHADC) Sale of Lots to Commonwealth Companies, LLC

| Duramanti Addroce | Mansco | Council District | Amount of <u>Non-Tax Liens</u> |
|--|---|--|--|
| 1. 1923 Muncie 2. 1515 Pueblo 3. 3623 Pueblo 4. 3628 Toronto 5. 3719 Toronto 6. 3724 McBroom 7. 3561 Toronto 8. 3739 Gallagher 9. 3638 Bickers 10. 3702 Homeland 11. 3734 Bickers 12. 3741 Morris 13. 1718 Toronto 14. 1518 Bickers 15. 3803 Harlingen 16. 4143 Hammerly 17. 1908 Gallagher 18. 4116 Pluto 19. 3611 Canada 20. 1923 Canada 21. 1955 Angelina 22. 2017 Angelina 23. 2024 Angelina 24. 2028 McBroom 25. 3427 Bernal 26. 4010 Furey 27. 4103 Furey 28. 2622 Iroquois 29. 2626 Lapsley | Mapsco 44N 44N 43K 43P 43N 43J 43F 44J 44J 42H 44J 42H 44H 44H 44H | District 6 6 6 6 6 6 6 6 6 6 6 6 6 6 6 6 6 6 6 | \$14,125.01 \$7,058.68 \$13,355.88 \$15,214.52 \$11,464.96 \$11,955.34 \$13,066.86 \$17,073.76 \$12,673.93 \$21,546.37 \$11,350.40 \$21,500.94 \$13,325.77 \$15,030.87 \$7,069.22 \$10,694.21 \$1,141.22 \$14,584.95 \$10,731.73 \$8,939.78 \$16,460.62 \$10,197.92 \$9,317.15 \$9,004.12 \$5,542.43 \$12,687.32 \$9,231.73 \$18,088.18 |
| 30. 811 Bayonne | 44P | 6 | \$18,091.08 |







| PROPERTY ADDRESS | MAPSCO | COUNCIL DISTRICT |
|---------------------|--------|---------------------|
| 15. 3803 Harlingen | 42L | 6 |
| 16. 4143 Hammerly | 42H | 6 |
| 18. 4116 Pluto | 42H | 6 |
| 28. 2622 Iroquois | 42Q | 6 |
| 29. 2626 Lapsley | 42P | 6 |

June 25, 2014

WHEREAS, on January 28, 2004, the City Council established the Dallas Housing Acquisition and Development Corporation (DHADC) as its land bank for the purpose of acquiring, holding and transferring unimproved real property under Subtitle A, Title 12, Local Government Code, Chapter 379C; and

WHEREAS, on August 11, 2010, the City Council authorized a new contract with DHADC for the provision of land bank services as set forth in the amended Program Statement for the Dallas Urban Land Bank Demonstration Program by Resolution No. 10-1952; and

WHEREAS, Commonwealth Companies, LLC submitted proposals and development plans to DHADC for 30 lots shown on Exhibit "A" and the DHADC Board has approved the development plans and sale, subject to City Council approval; and

WHEREAS, the City Council desires to approve the development plans shown on Exhibit "B" submitted by Commonwealth Companies, LLC and authorize the sale of the said 30 lots from DHADC to Commonwealth Companies, LLC to build affordable houses;

NOW, THEREFORE.

BE IT RESOLVED BY THE CITY COUNCIL OF THE CITY OF DALLAS:

Section 1. That the development plans shown on Exhibit "B" submitted by Commonwealth Companies, LLC and the sale of 30 lots shown on Exhibit "A" from DHADC to Commonwealth Companies, LLC is approved.

Section 2. That the City Manager, upon approval as to form by the City Attorney, is authorized to execute a release of lien for any non-tax liens that may have been filed by the City on the lots shown on Exhibit "A".

Section 3. That this resolution shall take effect immediately from and after its passage in accordance with the provisions of the Charter of the City of Dallas, and it is accordingly so resolved.

| | | THE PART OF THE PA | l | |
|--------|--|--|-----------------|-------------|
| PARCEL | STREET ADDRESS LEGAL DESCRIPTION | QUALIFIED PURCHASER | HOMEOWNER UNITS | AMOUNT |
| - | 1923 Muncie Lot 19 College Park Kipgan, Addition Block 17238 | Consmissive dib Companes, 115 | - | N. 150.52 |
| ~ | 1515 Pueblo fract (CALA) fract 2), Adm P. Cole Survey, Abst = 242 Black C 7112 | Conservation Companies, 114 | - | \$5,051.00 |
| | 3623 Pueblo Last 4º of Lot 1 Lapte Ford Gardens Addition Block E/7152 | Commission coulds Companies, 1137 | - | \$5.051 00 |
| | 3628 Toronto Lot 4.2 Lagic bond tandons Addition [Block 17152] | Commonwealth Companies, LLC | - | 00 150'55 |
| | 3719 Toronto Lot 2.1 Lagic bond transfers. Addition Hock (*7152 | Commonwealth Companies, 114 | - | 95,051 00 |
| | 3724 McBroom Lot 7 Laple Ford Gardens, Addition Hisck 6, 7152 | Construens calls Companies, 11 C | 3 | 00 (50 55 |
| | 3561 Toronto Lot + Hemeland Estates 2nd Addition Histor. 17747 | Commonwealth Companies, LLC | = | 00 150'55 |
| | 3739 Gallagher Next 47 of Lot 6. Hometand Estates Key Addition Bases, 10 7151 | Commonwealth Companies LLC | | 00 150 55 |
| , | 3638 Bickers Lot H. Bemeland Estates Rev Addition Block 11 7151 | Countries calds Companies, 114 | - | 95,051 00 |
| 2 | 3702 Homeland Last 12 of Lot 5 Homeland Estates Rev Addition Hand A 2151 | is continuous able Companies 114. | - | SS, UST OIL |

| 24.Co. 24. Language | を できる | | | A IVE |
|---------------------|---|------------------------------------|-----------------|------------|
| PARCEL NUMBER | STREET ADDRESS LEGAL DESCRIPTION | QUALIFIED FURCHASER | HOMEOWNER UNITS | TNUOMA |
| = | 3734 Bickers Lot IN Institute France Rev Addition Rance 10 7151 | Commonwealth Companies, 113 | - | \$ 00100 |
| 2 | 3741 Morris List 6.4 Heuseland Estates Res Addition Bluck 12-7151 | Commission calls Companies 114 | - | \$5.051.00 |
| 2 | 1718 Turvato West 40 of Lat 15 Homestead Addition Black A7116 | Connouncida Companse, 11 C | - | 15,051 00 |
| 2 | 1518 Bickers Lot V Romestead Gardens Addition March # 7130 | A officience wealth Companies 11 C | - | \$4,051 00 |
| - | 3803 Harlingen Lee t. Arc from No. 4 Addison Hand D 7164 | Communicatio Companies 11C | - | un 150 52 |
| 4 | 4143 Hammerly torito loe Airam No. 2 Addition Black to 7103 | 311 consequent the amountains t | - | N 150'55 |
| c | 1908 Gallagher Part of Loss to & 41, Lake Come Place Addition Hibrar 7128 | Commonwealth Companies 114 | - | on tyn s\$ |
| = | 4116 Pluto Lot 10 Lodhette Gardens Additions listen 2.7155 | Consecutive calls Companies, 113. | - | 00 150 55 |
| 2 | 3611 Canada Let B. Chrechae Addition lines, 1719 | s consiscins calds Companies, 113 | - | on Iso'ss |
| g, | 1923 Canada Lot 14 Roomed Mane 14 Ind Addison Mars 171 to | Commenwealth Companies, 1137 | - | 95,041 00 |

| | と のうな はない はない はない 単独 はいかんしいかい まつかい | LAND BANK PROFERIT | | 0.10 |
|--------|--|-----------------------------------|------------------------------|------------|
| PARCEL | STREET ADDRESS LECAL DESCRIPTION | QUALIFIED | NUMBER OF HOMEOWNER UNITS | AMOUNT |
| | 11.5 | Commenwealth Companies 110 | - | 95.051.00 |
| | 2017 Angelina Lot 12 Rowerest Maner 2nd Inst Addition | Common calls Companies 11 C | - | \$5.051.00 |
| a | 196. 8.7130 2024 Angelina Lot 12 Rosserett Manor 2nd Inst Additions | Commonwealth Companies 11 C | - | 00 150 55 |
| | 2022 McBroom E. H. Lot J. R. A. 25 Lot 2. Victory Gardens No. 5 Addition | Consisonwealth Conguines 11.6 | - | 00 150 53 |
| n | 3427 Bernal Lan 6 Westmentend Park No. 5 Addition | Commusewealth Companies, 114 | - | no 150'55 |
| A | 4010 Furey Lot 1 Westnorchard Park No. 3 Addition | Compressive guilth Companies 114 | - | ss 051 un |
| 7. | 4103 Furry tot 28, Nesmortand Pat No. 3 Address | Contanum calds Companies, 110 | 1 | un 180,28 |
| * | 2622 Iroqueis Lot 15 Mesecol No 2 Addition | Continues eaith Companies, 143 | - | SS 051 00 |
| ž, | 2626 Lapsky Lot 14 Westwood No. 2 Addition | Commonwealth Companies 116 | - | 54 u51 u0 |
| 3 | SII Bayeane Let 12. (Lecenbe West and Addition | Commenters called Companies, 11.6 | - | \$5 051 00 |

EXHIBIT B

SECTION II: DEVELOPMENT PLAN

A. DESCRIPTION OF THE LAND REQUESTED FOR DEVELOPMENT

| (1) Number of lots requested in this proposal30 |
|---|
| (2) Land Bank name for this parcel of lots. West Dallas 14/1 |
| (3) Provide the property address and legal description of the land requested (attach extra sheets if necessary) (the "Property") |
| B. DESCRIPTION OF PROPOSED HOUSES ENTITY WILL CONSTRUCT |
| At least 25% of the Land Bank properties sold during any given fiscal year to be developed shall be deed restricted for sale to households with gross annual incomes not greater than 60% of AMFL No more than 30% of the Land Bank properties sold during any given fiscal year to be developed shall be deed restricted for sale to households with gross annual incomes between 81% and 115% of AMFL (At least 70% of the Land Bank properties sold during any fiscal year to be developed shall be deed restricted for sale to households with gross annual incomes at 80% AMFI or less.) |
| Single Family Home (to be sold to low income households at 60% or less of AMFI): |
| Number of homes to be built on lots 9 Square Footage of each home1250 to 1750 as per plans Number of Bedrooms/Baths in each home3/ 2 as per plans Number of Garages 2 Number of Carports 2 Detached x Attached Type of Exterior Veneer brick Which sides front side as per plans Your Sales Price ranges without Subsidies to Qualified Low Income Buyer\$85k to \$125k_ |
| Single Family Home (to be sold to low income households at 80% or less of AMFI): |
| Number of homes to be built on lots 12. Square Footage of each home 1250 to 1750 as per plans Number of Bedrooms/Baths in each home 3 / 2 as per plans Number of Garages 2 Number of Carports 2 Detached x Attached Type of Exterior Veneer brick Which sides front side as per plans Your Sales Price ranges without Subsidies to Qualified Low Income Buyer \$85k to \$125k |
| Single Family Home (to be sold to low income households between 81% and 115% of AMFI): |
| Number of homes to be built on lots 9 Square Footage of each home 1250 to 1750 as per plans Number of Bedrooms/Baths in each home 3 / 2 as per plans Number of Garages 2 Number of Carports 2 Detached x Attached Type of Exterior Veneer brick Which sides front side as per plans Your Sales Price ranges without Subsidies to Qualified Low Income Buyer \$85k to \$125k |

Attack extra sheet(s) breaking out above information for each different model of home.

PROVIDE FLOOR PLANS AND ELEVATIONS.

C. CONSTRUCTION TIMESTABLE

State the number of days it will take you to complete construction and sale of improved Property from the date of obtaining the executed deed from DHADC. Attach a schedule, if you desire. The deed conveying property sold by DHADC will include a right of reverter so that if the Entity does not apply for a construction permit and close on any construction financing within a two year period following the date of conveyance of the property from the DHADC to the Entity, the property will revert to the DHADC for subsequent resale.

| Commencement of Construction | _60 | days | | | |
|--|--------|------------|-----------|------|------|
| Completion of Construction | 120 | days | | | |
| Sale of first affordable housing unit | to low | income hou | seholds _ | _120 | days |
| Sale of last affordable unit to low in | come | households | 720 | days | |

KEY FOCUS AREA: Economic Vibrancy

AGENDA DATE: June 25, 2014

COUNCIL DISTRICT(S): 4

DEPARTMENT: Housing/Community Services

CMO: Theresa O'Donnell, 671-9195

MAPSCO: 55F

SUBJECT

Authorize approval of the amended development plan submitted to the Dallas Housing Acquisition and Development Corporation by Sphinx Development Corporation for the construction of affordable houses on 11 lots owned by the developer (list attached) – Financing: No cost consideration to the City

BACKGROUND

On June 18, 2003, Governor Perry signed the Urban Land Bank Demonstration Program Act. The Act allows the governing body of a municipality to adopt an Urban Land Bank Demonstration Program in which the officer charged with selling real property ordered sold pursuant to foreclosure of a tax lien may sell certain eligible real property by private sale to a land bank for the purpose of affordable housing developments. On January 24, 2004, the City Council established the Dallas Housing Acquisition and Development Corporation (DHADC or Land Bank) as its land bank for the purpose of acquiring, holding and transferring unimproved real property both under the Act or otherwise.

Sphinx Development Corporation (Sphinx) previously submitted a proposal and development plan to DHADC for the exchange of the deed restrictions from 11 lots previously purchased from the Land Bank to 11 comparable lots owned by the developer. That proposal set the annual income requirement for eight lots at 80% and below of Area Median Family Income (AMFI) and three lots at no more than 115% of AMFI. Sphinx has submitted an amended development plan to change the annual income requirement for all 11 lots to no more than 115% of AMFI for the prospective households. The DHADC Board has approved the amended development plan, subject to City Council approval. This item will authorize City Council approval of the amended development plan submitted by Sphinx to the City's Land Bank. Sphinx will build affordable townhouses on the 11 lots.

PRIOR ACTION/REVIEW (Council, Boards, Commissions)

On January 28, 2004, by Resolution No. 04-0458, the City Council established DHADC as its land bank for the purpose of acquiring, holding and transferring unimproved real property for the purpose of promoting the development of affordable housing as allowed under Chapter 379C of the Texas Local Government Code.

On April 10, 2013, by Resolution No. 13-0612, the City Council approved the exchange of deed restrictions from 11 Land Bank lots acquired by Sphinx Development Corporation to 11 lots owned by the developer.

On September 16, 2013, the Housing Committee was briefed regarding the Urban Land Bank Demonstration Program which outlined the process and status of the program.

On May 22, 2014, the DHADC Board approved Sphinx Development Corporation's amended development plan to change the deed restrictions on 11 lots, subject to City Council approval.

FISCAL INFORMATION

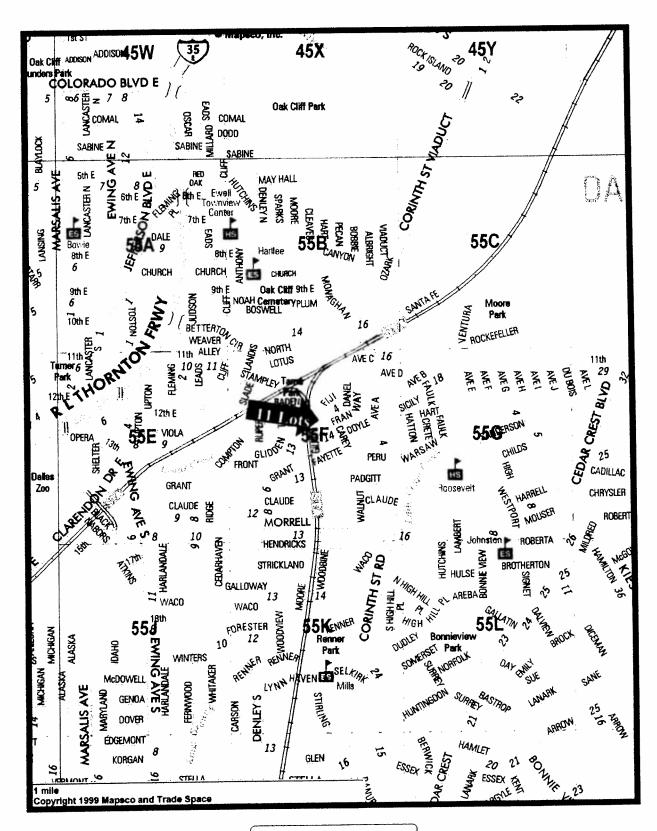
No cost consideration to the City

MAP

Attached

Lots Owned By Sphinx Development Corporation

| Property Address | <u>Mapsco</u> | Council District |
|---|-------------------|------------------|
| 307 Tonga Street 313 Tonga Street | 55F 55F 55F | 4 4 |
| 3. 319 Tonga Street4. 325 Tonga Street5. 331 Tonga Street | 55F 55F | 4 4 4 |
| 6. 343 Tonga Street 7. 349 Tonga Street | 55F 55F | 4 |
| 8. 355 Tonga Street 9. 1511 Compton Street | 55F 55F | 4 4 |
| 10. 1517 Compton Street11. 1523 Compton Street | 55F 55F | 4 4 |



MAPSCO 55F

June 25, 2014

WHEREAS, on January 28, 2004, by Resolution No. 04-0458, the City Council established the Dallas Housing Acquisition and Development Corporation (DHADC) as its land bank for the purpose of acquiring, holding and transferring unimproved real property for the purpose of promoting the development of affordable housing as allowed under Chapter 379C of the Texas Local Government Code; and

WHEREAS, on April 10, 2013, by Resolution No. 13-0612, the City Council approved the exchange of deed restrictions from 11 Land Bank lots acquired by Sphinx Development Corporation to 11 lots owned by the developer; and

WHEREAS, Sphinx Development Corporation submitted an amended development plan to change the annual income requirement to no more than 115% Area Median Family Income for the prospective households for the 11 lots owned by the developer as shown on Exhibit "A"; and

WHEREAS, the City Council desires to approve the amended development plan shown on Exhibit "B" submitted by Sphinx Development Corporation;

NOW, THEREFORE,

BE IT RESOLVED BY THE CITY COUNCIL OF THE CITY OF DALLAS:

Section 1. That the amended development plan shown on Exhibit "B" submitted by Sphinx Development Corporation for the 11 lots owned by the developer as shown on Exhibit "A" are approved.

Section 2. That this resolution shall take effect immediately from and after its passage in accordance with the provisions of the Charter of the City of Dallas, and it is accordingly so resolved.

EXHIBIT "A"

| | LAND BAI | LAND BANK PROPERTY | |
|----------|--|--|------------------------------|
| EXCHANGE | STREET ADDRESS LEGAL DESCRIPTION | QUALIFIED | NUMBER OF HOMEOWNER UNITS |
| | LOTS EXCHANG | LOTS EXCHANGED BY DEVELOPER | |
| - | 307 Tonga Street Lot 13 Block E 5914 | Sphun, Development Corporation | |
| 7 | 313 Tonga Street Lot 14 Block 1: 5914 | Sphirx Development Corporation | - |
| • | 319 Tonga Street Lot 15 Block E 5914 | Splans Development Corporation | - |
| - | 325 Tonga Street Lot 16 Back E 5914 | Spinnx Development Corporation | - |
| | 331 Tonga Street Lot 17 Block E 5914 | Sphux Development Corporation | - |
| ۰ | 343 Tonga Sireet Lot 19 Block E3914 | Зрыка Development Corporation | - |
| | 349 Tonga Street Lot 20 Block E:5914 | Sphins Development Corporation | - |
| - | 355 Tonga Street Lot 21 Block E 3914 | Splans Development Corporation | - |
| | 1511 Compton Street Lot 1 Block D 5914 | Sphinx Development Corporation | - |
| 10 | 1517Compton Street Lot 2 Block D 5914 | Sphinx Devokopiteni Corporation | - |
| = | 1523 Compton Street Lot 3 Block D 5914 | Sphus Development Corporation | - |
| | | THE RESIDENCE OF THE PERSON OF | |

EXHIBIT B

SECTION II: DEVELOPMENT PLAN

A. DESCRIPTION OF THE LAND REQUESTED FOR DEVELOPMENT

| (1) Number of lots rec | quested in this proposal. 11 |
|---|--|
| (2) Land Bank name f | For this parcel of lots. Fiji Townhomes |
| (3) Provide the proper (the "Property"). <u>Plea</u> | rty address and legal description of the land requested (attach extra sheets if necessary) se see Exhibit C |
| B. DESCRIP | TION OF PROPOSED HOUSES ENTITY WILL CONSTRUCT |
| restricted for sale to h 30% of the Land Ban for sale to households Land Bank properties | and Bank properties sold during any given fiscal year to be developed shall be deed to suseholds with gross annual incomes not greater than 60% of AMFI. No more than k properties sold during any given fiscal year to be developed shall be deed restricted swith gross annual incomes between 81% and 115% of AMFI. (At least 70% of the sold during any fiscal year to be developed shall be deed restricted for sale to a sannual incomes at 80% AMFI or less.) |
| Single Family H | ome (to be sold to low income households at 60% or less of AMFI): |
| Squar Numb Numb Type | per of homes to be built on lots re Footage of each home per of Bedrooms/Baths in each home/ per of Garages Number of Carports Detached Attached of Exterior Veneer Which sides Sales Price ranges without Subsidies to Qualified Low Income Buyer |
| Single Family H | ome (to be sold to low income households at 80% or less of AMFI): |
| Squai Numl Numl Type | ber of homes to be built on lots re Footage of each home ber of Bedrooms/Baths in each home/ ber of Garages Number of Carports Detached Attached of Exterior Veneer Which sides Sales Price ranges without Subsidies to Qualified Low Income Buyer |
| | ome (to be sold to low income households between 81% and 115% of AMFI): |
| Squa Num Num Type | ber of homes to be built on lots |

Attach extra sheet(s) breaking out above information for each different model of home.

PROVIDE FLOOR PLANS AND ELEVATIONS.

C. CONSTRUCTION TIMETABLE

State the number of days it will take you to complete construction and sale of improved Property from the date of obtaining the executed deed from DHADC. Attach a schedule, if you desire. The deed conveying property sold by DHADC will include a right of reverter so that if the Entity does not apply for a construction permit and close on any construction financing within a two year period following the date of conveyance of the property from the DHADC to the Entity, the property will revert to the DHADC for subsequent resale.

| Commencement of Construction | <u>90</u> | days | | | |
|-------------------------------------|------------|--------------|------------|-----------|------|
| Completion of Construction | <u>150</u> | days | | | |
| Sale of first affordable housing u | nit to low | income house | holds | <u>90</u> | days |
| Sale of last affordable unit to low | income h | ouseholds | <u>270</u> | day: | 5 |

EXHIBIT C

| Block | Lot# | Street Address | SQ.FT. |
|--------|------|---------------------|--------|
| D/5914 | 1 | 1511 Compton Street | 2,382 |
| D/5914 | 2 | 1517 Compton Street | 2,382 |
| D/5914 | 3 | 1523 Compton Street | 2,382 |
| E/5914 | 13 | 307 Tonga Street | 2,698 |
| E/5914 | 14 | 313 Tonga Street | 2,389 |
| E/5914 | 15 | 319 Tonga Street | 2,278 |
| E/5914 | 16 | 325 Tonga Street | 2,276 |
| E/5914 | 17 | 331 Tonga Street | 2,277 |
| E/5914 | 19 | 343 Tonga Street | 2,279 |
| E/5914 | 20 | 349 Tonga Street | 2,280 |
| E/5914 | 21 | 355 Tonga Street | 2,281 |

EXHIBIT C

| Block | Lot# | Street Address | SQ.FT. |
|--------|------|---------------------|--------|
| D/5914 | 1 | 1511 Compton Street | 2,382 |
| D/5914 | 2 | 1517 Compton Street | 2,382 |
| D/5914 | 3 | 1523 Compton Street | 2,382 |
| E/5914 | 13 | 307 Tonga Street | 2,698 |
| E/5914 | 14 | 313 Tonga Street | 2,389 |
| E/5914 | 15 | 319 Tonga Street | 2,278 |
| E/5914 | 16 | 325 Tonga Street | 2,276 |
| E/5914 | 17 | 331 Tonga Street | 2,277 |
| E/5914 | 19 | 343 Tonga Street | 2,279 |
| E/5914 | 20 | 349 Tonga Street | 2,280 |
| E/5914 | 21 | 355 Tonga Street | 2,281 |

KEY FOCUS AREA: Economic Vibrancy

AGENDA DATE: June 25, 2014

COUNCIL DISTRICT(S): 4

DEPARTMENT: Housing/Community Services

CMO: Theresa O'Donnell, 671-9195

MAPSCO: 55X 65B C

SUBJECT

Authorize an amendment to Resolution No. 13-1515, previously approved on August 13, 2013 to increase the existing development loan with City Wide Community Development Corporation for acquisition, demolition, relocation, and other related costs for Lancaster-Opal Project – Not to exceed \$300,000, from \$1,031,326 to \$1,331,326 - Financing: General Obligation Commercial Paper Funds

BACKGROUND

The 2012 Bond Election provided \$40 million in general obligation bonds to provide funds for promoting development in the Southern Sector and along transit lines. This project is further being implemented under the program.

One of the key Lancaster Corridor stakeholders, City Wide Community Development Corporation (CWCDC), proposed to work with the City of Dallas to undertake the Lancaster/Opal Project which is part of the Economic Development Plan for the Lancaster Corridor.

The Lancaster Opal project focused on the area bounded by Marfa on the north, Opal on the east, Hudspeth on the south, and Lancaster on the west. Through the City's award of \$1,031,326 in 2006 General Obligation Bond Funds, CWCDC acquired ten improved and unimproved properties and has expended the entire loan amount for the acquisition, demolition, relocation, and other associated costs. The City also awarded CWCDC an economic development grant in the amount of \$135,000 for preconstruction and planning, which has been expended. CWCDC has completed architectural renderings of the Opal project, and estimates a development budget in the amount of \$13,225,684 for completion of the project. CWCDC will begin replatting and applying for private and public financing to begin construction in 2015.

BACKGROUND (continued)

The original loan agreement called for CWCDC to spend all contracted funds within two years and complete redevelopment of the acquired properties by September 10, 2013 or release the acquired properties to the City of Dallas. The project has been delayed due to prolonged negotiations for the acquisitions of the properties, lack of available financing for the vertical construction, and changing plans for the end use of the sites, and the deadline was extended until September 12, 2016 by previous council action.

City Council approval of this item will increase the Lancaster/Opal development loan agreement by \$300,000 for acquisition, demolition, relocation, and other related costs for Lancaster-Opal Project, allowing CWCDC to complete acquisitions and begin replatting.

PRIOR ACTION/REVIEW (COUNCIL, BOARDS, COMMISSIONS)

On August 9, 2006, the City Council approved an ordinance ordering a bond election to be held in the City of Dallas on November 7, 2006, for the purpose of submitting propositions for the issuance of general obligation bonds for funding permanent public improvements.

On December 12, 2007, the City Council approved an amendment to the Public/Private Partnership Program to include a special category for an Economic Development General Obligation Bond Program for Southern Dallas.

On September 10, 2008, the City Council approved a loan in the amount of \$500,000 at 0% interest to CWCDC for the Lancaster/Opal project by Resolution No. 08-2433.

On August 12, 2009, the City Council approved an amendment to the development loan from \$500,000 to \$1,000,000 with CWCDC by Resolution No. 09-1965.

On January 12, 2011, the City Council approved an amendment to the development loan from \$1,000,000 to \$1,275,000 with CWCDC by Resolution No. 11-0194.

On August 28, 2013, the City Council approved an amendment to reduce the development loan from \$1,275,000 to \$1,031,326 and to extend the completion date to September 12, 2016 with CWCDC by Resolution No. 13-1515.

On May 19, 2014, the Housing Committee was briefed on the organization and status of the project.

FISCAL INFORMATION

\$300,000 - 2012 Bond Program (General Obligation Commercial Paper Funds)

OWNER(S)

City Wide Community Development Corporation

Sherman Roberts, President

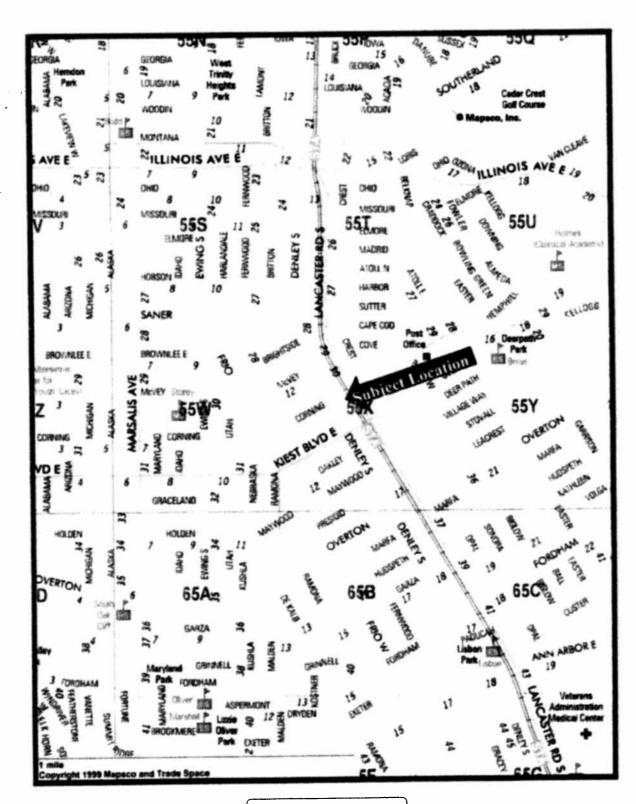
MAP(s)

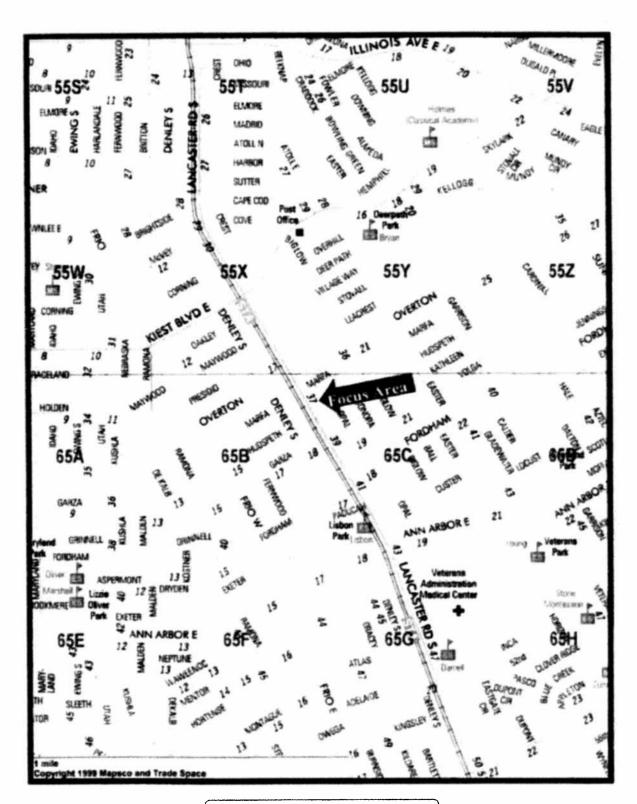
Attached

DEVELOPER

City Wide Community Development Corporation

Sherman Roberts, President





MAPSCO 65B & 65C

WHEREAS, on August 9, 2006, the City Council approved an ordinance ordering a bond election to be held in the City of Dallas on November 7, 2006, for the purpose of submitting propositions for the issuance of general obligation bonds for funding permanent public improvements; and

WHEREAS, on November 7, 2006, the voters of Dallas approved a \$1.35 billion General Obligation Bond Program of which \$41,495,000 was set aside for the purpose of providing funds for promoting economic development in the Southern area of the city, and promoting economic development in other areas of the city in connection with transit-oriented development; and

WHEREAS, on December 12, 2007, the City Council approved an amendment to the Public/Private Partnership Program to include a special category for an Economic Development General Obligation Bond Program for Southern Dallas by Resolution No. 12-3075; and

WHEREAS, on September 10, 2008, the City Council approved a loan in the amount of \$500,000 at 0% interest to CWCDC for the Lancaster/Opal project by Resolution No. 08-2433; and

WHEREAS, on August 12, 2009, the City Council approved an amendment to the development loan from \$500,000 to \$1,000,000 with CWCDC by Resolution No. 09-1965; and

WHEREAS, on January 12, 2011, the City Council approved an amendment to the development loan from \$1,000,000 to \$1,275,000 with CWCDC by Resolution No. 11-0194; and

WHEREAS, on August 28, 2013, the City Council approved an amendment to reduce the development loan from \$1,275,000 to \$1,031,326 and to extend the completion date to September 12, 2016 with CWCDC by Resolution No. 13-1515; and

WHEREAS, City Wide CDC proposes to continue to work with the City of Dallas on the Lancaster/Opal Project; and

WHEREAS, the acquisition and redevelopment of the Property will further the City's goals for redevelopment in the Southern Sector; NOW, THEREFORE

BE IT RESOLVED BY THE CITY COUNCIL OF THE CITY OF DALLAS:

SECTION 1. That the City Manager, upon approval as to form by the City Attorney, is authorized to increase the loan amount on an existing development loan with City Wide Community Development Corporation for acquisition, demolition, relocation, and other related costs for Lancaster-Opal Project from \$1,031,326 to \$1,331,326.

SECTION 2. That some of the terms of the loan documents continue to include:

- a. If Borrower fails to redevelop all of the acquired properties with residential, retail, commercial, or mixed-use structures by the maturity date of each loan agreement, then fee simple title to the acquired properties will be conveyed to the City of Dallas. To be considered "redeveloped," the properties must be improved with either residential units that have all been constructed and sold or rented, or with retail, commercial, or mixed-use buildings which have all been completed, as evidenced by a certificate of occupancy having been obtained from the City of Dallas for each such building.
- b. If Borrower fails to timely comply with the redevelopment requirements in Section 2(a) hereof, the City of Dallas has the option to require Borrower to convey fee simple title to the undeveloped properties acquired with bond funds to the City of Dallas, free of any liens or encumbrances not acceptable to the City.
- c. Borrower shall maintain ownership of acquired property through the maturity date, subject to Borrower's compliance with the loan documents.
- d. Borrower will comply with City of Dallas filed deed restrictions and City's first lien deed of trust securing each property acquired with bond funds.
- e. The loan will continue to carry zero percent interest during the extended term.
- f. No approval by the City of the expenditure of any loan funds shall bind or obligate the City to approve any zoning or replat change that Borrower may request for the properties.

- g. Borrower shall obtain approval from the City for the permitted uses of the properties. Residential units must be sold or rented. "Permitted uses" includes those uses that are permitted under the Dallas Development Code on the property, but in no event may they include any use that requires a sexually oriented business license under Chapter 41A of the Dallas City Code, or a liquor store, a pawn shop, a body piercing studio, or a tattoo studio, as those terms are defined by the Dallas Development Code.
- h. As each residential structure is sold or fully leased and each non-residential structure is issued a certificate of occupancy, Borrower will be released from the indebtedness on the note corresponding to the amount of loan proceeds that were advanced in order to acquire the redeveloped parcel, and the City of Dallas will release the Deed Restrictions for that parcel.
- Intermediate benchmarks for progress acceptable to the City of Dallas will be re-established in the modified loan documents.

SECTION 3. That the City Controller is hereby authorized to encumber and disburse funds in accordance with the terms and conditions of the contract as follows:

City Wide Community Development Corporation Vendor # VS0000026872

Fund 2U53, Dept HOU, Unit S803, Actv. HO98, Obj. 3015, Program # HOULANCO1, CT HOUS803I121

SECTION 4. That the City Controller is hereby authorized to set up receivable balance sheet account 033F and an allowance for uncollectible debt 022D in Fund 2U53 for the amount of the loan.

SECTION 5. That the City Manager, upon approval as to form by the City Attorney, is authorized to subordinate City's lien to a lender who is providing interim construction financing on the properties.

SECTION 6. That nothing in this resolution shall be construed as a binding contract or agreement upon the City, that it is subject to available bond funding, and there will be no liability or obligation on the City until final contract documents are approved, executed and final closing completed.

SECTION 7. That this resolution shall take effect immediately from and after its passage in accordance with the provisions of the Charter of the City of Dallas, and it is accordingly so resolved.