REGENZED 2013 NOV 13 PM 1: 18 CITY SECRETARY DALLAS, TEXAS



DATE 15 November 2013

<sup>TO</sup> Transportation and Trinity River Project Committee Members: Lee Kleinman (Vice Chair), Deputy Mayor Pro Tem Monica Alonzo, Mayor Pro Tem Tennell Atkins, Sandy Greyson, and Sheffie Kadane

SUBJECT Transportation and Trinity River Project Committee Meeting Agenda

Monday, 18 November 2013, at 1:00 P.M. Dallas City Hall – 6ES, 1500 Marilla Street, Dallas, TX 75201

The agenda for the meeting is as follows:

- 1. Approval of the 28 October 2013 Meeting Minutes (Estimated 3 Minutes)
- 2. DFW Airport Board Discussion Short List (Estimated 30 Minutes)
- Regulation of Carrying and Displaying Signs Near and Above Highways (Estimated 30 Minutes)
- 4. Trinity Forest Spine Trail from the Audubon to the Arboretum (Estimated 20 Minutes)
- 5. Adjourn

Vonciel Jones Hill, Chair

Committee Member Discussion

Michael Genovesi, Assistant Chief Dallas Police Department

Jared White, Manager Public Works

Should you have any questions, please do not hesitate to contact me.

Vonciel Jones Hill, Chair

Transportation and Trinity River Project Committee

Transportation and Trinity River Project Committee Meeting Agenda 15 November 2013 Page 2

A.C. Gonzalez, Interim City Manager
 Warren M. S. Ernst, City Attorney
 Judge Daniel F. Solis, Administrative Judge
 Rosa A. Rios, City Secretary
 Craig D. Kinton, City Auditor
 Ryan S. Evans, Interim First Assistant City Manager
 Joley Zapata, Assistant City Manager
 Charles M. Cato, Interim Assistant City Manager
 Theresa O'Donnell, Interim Assistant City Manager
 Jeanne Chipperfield, Chief Financial Officer
 Frank Librio, Public Information Officer
 Elsa Cantu, Assistant to the City Manager – Mayor and Council

### "A quorum of the Dallas City Council may attend this Council Committee meeting."

A closed executive session may be held if the discussion of any of the above agenda items concerns one of the following:

- 1. Contemplated or pending litigation, or matters where legal advice is requested of the City Attorney. Section 551.071 of the Texas Open Meetings Act.
- 2. The purchase, exchange lease or value of real property, if the deliberation in an open meeting would have a detrimental effect on the position of the City in negotiations with a third person. Section 551.072 of the Texas Open Meetings Act.
- 3. A contract for a prospective gift or donation to the City, if the deliberation is an open meeting would have a detrimental effect on the position of the City in negotiations with a third person. Section 551.073 of the Texas Open Meetings Act.
- 4. Personnel matters involving the appointment, employment, evaluation, reassignment, duties, discipline or dismissal of a public officer or employee or to hear a complaint against an officer or employee. Section 551.074 of the Texas Open Meetings Act.
- 5. The deployment, or specific occasions for implementation of security personnel or devices. Section 551.076 of the Texas Open Meetings Act.
- 6. Deliberations regarding economic development negotiations. Section 551.087 of the Texas Open Meetings Act.

### Joint Transportation and Trinity River Corridor Project Council Committee and Dallas Area Rapid Transit Board Meeting

#### **Meeting Minutes**

Meeting Date: 28 October 2013 Convened: 1:05 p.m. Adjourned: 2:23 p.m.

Councilmembers:	Presenter(s):	
Vonciel Jones Hill, Chair	Jill A. Jordan, P.E., Assistant City Manager	
Lee Kleinman, Vice-Chair	Gary C. Thomas, President/CEO, DART	
Deputy Mayor Pro Tem Monica Alonzo	Steve Salin, Vice President of Rail Planning, DART	
Sandy Greyson		
Sheffie Kadane	DART Board Members Present:	
	Robert Strauss, Chair	
Councilmembers Absent:	Jim Adams	
Mayor Pro Tem Tennell Atkins absent on		
official City business – City Council	Richard Carrizales	
Resolution 13-2005		
	Jerry Christian	
	Amanda Moreno Cross	
Staff Present:	Pamela Dunlop Gates	
Rick Galceran, P.E., Director, Public Works	Gary Slagel	
Keith Manoy, Assistant Director, Public Works	William Tsao	
Peer Chacko, Assistant Director, Sustainable	William Velasco	
Development and Construction		
Sarah Standifer, Assistant Director, TWM	Paul Wageman	

#### AGENDA:

1. <u>Approval of the 14 October 2013 Meeting Minutes</u> Presenter(s): <u>Vonciel Jones Hill, Chair</u> Information Only: Action Taken/Committee Recommendation(s):

> Motion made by: Kadane Item passed unanimously: X Item failed unanimously:

Motion seconded by: Kleinman Item passed on a divided vote: \_\_\_\_\_ Item failed on a divided vote: \_\_\_\_\_

 Joint Discussion of the TTRPC and DART Board: D2–CBD Second Alignment, 2040 <u>Transit System Plan, and DART Special Events Status</u> Presenter(s): Gary C. Thomas, President/CEO, DART, and Steve Salin, Vice President of

Rail Planning, DART

Information Only: X

Action Taken/Committee Recommendation(s):

Motion made by: Item passed unanimously: \_\_\_\_\_ Item failed unanimously: \_\_\_\_\_ Motion seconded by: Item passed on a divided vote: \_\_\_\_\_ Item failed on a divided vote: \_\_\_\_\_

#### Upcoming Potential Council Agenda Items for 12 November 2013 Presenter(s): Jill A. Jordan, P.E., Assistant City Manager Information Only:

Regular Agenda

Authorize an increase in the relocation payment to Oncor Electric Delivery Company, LLC for the actual cost for relocation of a fence, related electrical improvements, and electric distribution lines associated with the acquisition of approximately 2,859 square feet of land and improvements and conveyance of an easement containing approximately 2,112 square feet, both located near the intersection of Sylvan Avenue and Morris Street for the Sylvan Bridge Project - Not to exceed \$14,112, from \$150,000 to \$164,111 - Financing: 2006 Bond Funds

<u>Addendum</u>

- Environmental Services during construction of soil remediation associated with the Upper Chain of Wetlands Remediation
- Soil remediation improvements associated with the Upper Chain of Wetlands Remediation

Action Taken/Committee Recommendation(s): Motion made to move forward for approval by full council.

Motion made by: Alonzo Item passed unanimously: <u>X</u> Item failed unanimously: \_\_\_\_\_ Motion seconded by: Kadane Item passed on a divided vote: \_\_\_\_\_ Item failed on a divided vote: \_\_\_\_\_

Adjourn (2:23 p.m.)

Vonciel Jones Hill, Chair Transportation and Trinity River Project Council Committee



DATE 15 November 2013

- The Honorable Members of the Transportation and Trinity River Project Committee: Vonciel Jones Hill (Chair); Lee Kleinman (Vice Chair); Deputy Mayor Pro Tem Monica Alonzo; Mayor Pro Tem Tennell Atkins; Sandy Greyson; Sheffie Kadane
- SUBJECT DFW Airport Board Discussion Short List

On Monday, 18 November 2013, the Transportation and Trinity River Project Council Committee will select (re) nominees to interview for appointment to the Dallas/Ft Worth International Airport Board.

Please feel free to contact me at 214-670-5299 if you need additional information.

Jill Á. Jordán, P.E. Assistant City Manager

 c: A.C. Gonzalez, Interim City Manager Warren M. S. Ernst, City Attorney Judge Daniel F. Solis, Administrative Judge Rosa A. Rios, City Secretary Craig D. Kinton, City Auditor Ryan S. Evans, Interim First Assistant City Manager Forest E. Turner, Assistant City Manager Joey Zapata, Assistant City Manager Charles M. Cato, Interim Assistant City Manager Theresa O'Donnell, Interim Assistant City Manager Jeanne Chipperfield, Chief Financial Officer Frank Librio, Public Information Officer Elsa Cantu, Assistant to the City Manager – Mayor and Council

CITY OF DALLAS

DATE November 13, 2013

- Transportation and Trinity River Project Committee: Vonciel Jones Hill, Chair; Lee Kleinman, Vice Chair; Tennell Atkins; Monica Alonzo; Sheffie Kadane; Sandy Greyson
- SUBJECT REVISED: D/FW International Airport Board Nominee Selection November 18, 2013

On Monday, November 18, 2013, you are scheduled to meet and select (re)nominees to interview for (re)appointment to the D/FW International Airport Board (DFW). The initial plan was to select 6 (re)nominees to interview; but to date, only 4 (re)nominees have been received. The deadline to receive nominees is this week (Friday, November 15). Nominees received to date are:

Date Received	(Re)Nominee	(Co)Nominated by	Status	
October 28, 2013	Bernice Washington	MPT Atkins CCM Hill CCM Caraway CCM Kleinman	NeoGov Application submitted; ready for interview	
October 28, 2013	Sam Coats	MPT Atkins CCM Kleinman CCM Greyson CCM Griggs	NeoGov Application submitted; ready for interview	
November 6, 2013	William Tsao*	MPT Atkins CCM Caraway CCM Hill CCM Kleinman	NeoGov Application submitted; ready for interview	
November 8, 2013	Victor Vital	CCM Medrano CCM Griggs	NeoGov Application submitted; ready for interview	

\*Note: Currently serving as a Dallas representative on the Dallas Area Rapid Transit Board (DART). DART and DFW members may serve simultaneously on these boards.

On Monday, you may select part or all of the (re)nominees for interview. Interviews are scheduled for your December 9 meeting. Should a vacancy on any other position on this board occur prior to final appointment, you have the option of choosing a nominee from this pool to fill the remaining term.

Because the deadline to submit (re)nominees is 5 p.m. this Friday, the notebook containing all documentation will be delivered to your offices after hours. Please bring your notebook with you to your Monday meeting.

The remaining members of the City Council are being provided a similar packet for informational purposes and are, as noted in previously communications, invited to attend and participate in the pre-review and interview process.

Transportation and Trinity River Project Committee November 13, 2013 - REVISED Page 2

An updated timeline on the appointment process will also be provided with your notebooks. This memorandum was revised to show receipt of Councilmember Griggs' co-nomination of Mr. Vital.

Please contact me if you have questions.

too Q. tios

Rosa A. Rios City Secretary

C: Mayor and Members of the City Council Warren Ernst, City Attorney A.C. Gonzalez, Interim City Manager Jill Jordan, Assistant City Manager Bilierae Johnson, Assistant City Secretary Barbara Martinez, Assistant City Attorney Lindsay Kramer, Assistant to the City Manager/MCC Jesus J. Salazar, Boards and Commissions Manager, CSO MCC Department



DATE: 15 November 2013

To: The Honorable Members of the Transportation and Trinity River Project Committee: Vonciel Jones Hill (Chair), Lee Kleinman (Vice Chair), Deputy Mayor Pro Tem Monica Alonzo, Mayor Pro Tem Tennell Atkins, Sandy Greyson, Sheffie Kadane

SUBJECT: Regulation of Carrying and Displaying Signs Near and Above Highways

The Dallas Police Department will discuss the content of the current City Ordinance regarding the carrying and displaying of signs near and above highways and the possible amendments to the ordinance.

Please contact me if you have any questions.

Ry- S.E

Ryan S. Evans Interim First Assistant City Manager

Attachments

c: A.C. Gonzalez, Interim City Manager Warren M. S. Ernst, City Attorney Judge Daniel F. Solis, Administrative Judge Rosa A. Rios, City Secretary Craig D. Kinton, City Auditor Jill A. Jordan, P. E., Assistant City Manager Forest E. Turner, Assistant City Manager Joey Zapata, Assistant City Manager Charles M. Cato, Interim Assistant City Manager Theresa O'Donnell, Interim Assistant City Manager Jeanne Chipperfield, Chief Financial Officer Frank Librio, Public Information Officer Elsa Cantu, Assistant to the City Manager – Mayor and Council

#### The Dallas City Code

### SEC. 28-158.1. PROHIBITING THE CARRYING OF SIGNS ON, OVER, OR NEAR FREEWAYS.

(a) In this section, SIGN means any device, flag, light, figure, picture, letter, word, message, symbol, plaque, poster, or other thing that is designed, used, or intended to advertise or inform.(b) A person commits an offense if he carries or otherwise displays a sign on, over, or within

75 feet of the roadway of any of the following streets or highways in a manner intended to attract the attention of vehicle occupants on those streets or highways:

STREET	EXTENT
Central Expressway	Live Oak Street, north to the city limits, and
Contrar Expressivay	Park Row to Overton Road
	Central Expressway (north) at approximately
Central Expressway (Elevated Bypass)	Woodall Rodgers Freeway to Central
	Expressway (south) at approximately Grand
	Avenue
C. F. Hawn Freeway	All portions within the city
Interstate Highway 20	All portions within the city
Interstate Highway 30	All portions within the city
John W. Carpenter Freeway	All portions within the city
Julius Schepps Freeway	All portions within the city
Lyndon B. Johnson Freeway	All portions within the city
Marvin D. Love Freeway	All portions within the city
R. L. Thornton Freeway	All portions within the city
Spur 408	All portions within the city
Stemmons Freeway	All portions within the city
Walton Walker Boulevard	Stemmons Freeway to Irving, Texas, city
	limits
Woodall Rodgers Freeway	All portions within the city

(c) It is a defense to prosecution under Subsection (b) that the sign was:

- (1) intended to summon police, fire, medical, or other emergency assistance;
- (2) attached to a vehicle travelling on the street or highway;
- (3) a directional, warning, or other official sign authorized by city, state, or federal law; or
- (4) a non-governmental sign authorized by city, state, or federal law. (Ord. 20169)

Regulation of Carrying and Displaying Signs Near and Above Highways

Presented to the Transportation and Trinity River Project Council Committee (TTRPC) 18 November 2013



### SEC. 28-158.1. PROHIBITING THE CARRYING OF SIGNS ON, OVER, OR NEAR FREEWAYS

A person commits an offense if he carries or otherwise displays a sign on, over, or within 75 feet of the roadway of any of the specified streets or highways listed in the ordinance in a manner intended to attract the attention of vehicle occupants on those streets or highways.

# Issues / Concerns

1)Special public safety consideration for overpasses

2)Distraction of motorists on highspeed freeways

3)Safety of demonstrators and law enforcement officers

# **Other Laws**

- TX Penal Code SEC 42.03. OBSTRUCTING HIGHWAY OR OTHER PASSAGEWAY
- 2) Dallas City Code SEC 28-157. PEDESTRIANS PROHIBITED FROM CROSSING OR WALKING ON OR ALONG CERTAIN STREETS OR FREEWAYS
- 3) Dallas City Code SEC 3-1. ADVERTISING BY CERTAIN ACTS PROHIBITED

1)

6)

- 4) TX Transportation Code SEC 552.006. USE OF SIDEWALK: a pedestrian may not walk along and on a roadway if an adjacent sidewalk is provided
- 5) TX Transportation Code SEC 393.002. SIGN PLACEMENT PROHIBITED: prohibits a person from placing a sign in the rightof-way of a public road

TX Transportation Code SEC 393.0025. MUNICIPAL AUTHORITY TO REGULATE SIGN PLACEMENT: prohibits a person from placing a sign on the right-of-way of a road maintained by a municipality

## Recommendations

- 1) Define key terms in the ordinance to make it easier to enforce
- 2)Broaden the ordinance to include other conduct that distracts motorists
- 3) Delete the 75-foot requirement so that the ordinance prohibits only conduct that distracts motorists on main lanes of highways
- 4) Add President George Bush Turnpike to list of highways where conduct is prohibited

# Discussion



DATE 15 November 2013

- The Honorable Members of the Transportation and Trinity River Project Committee: Vonciel Jones Hill (Chair), Lee Kleinman (Vice Chair), Deputy Mayor Pro Tem Monica Alonzo, Mayor Pro Tem Tennell Atkins, Sandy Greyson, Sheffie Kadane
- SUBJECT Trinity Forest Spine Trail from the Audubon to the Arboretum


On Monday, 18 November 2013 the Transportation and Trinity River Project Council Committee will be briefed on the Trinity Forest Spine Trail from the Audubon to the Arboretum.

Please feel free to contact me if you need additional information. The material is attached for your review.

Jill A. Jordan, P.E. Assistant City Manager

Attachment

c: A.C. Gonzalez, Interim City Manager Warren M. S. Ernst, City Attorney Judge Daniel F. Solis, Administrative Judge Rosa A. Rios, City Secretary Craig D. Kinton, City Auditor Ryan S. Evans, Interim First Assistant City Manager Forest E. Turner, Assistant City Manager Joey Zapata, Assistant City Manager Charles M. Cato, Interim Assistant City Manager Theresa O'Donnell, Interim Assistant City Manager Jeanne Chipperfield, Chief Financial Officer Frank Librio, Public Information Officer Elsa Cantu, Assistant to the City Manager – Mayor and Council



## TRINITY FOREST SPINE TRAIL FROM THE AUDUBON TO THE ARBORETUM





Transportation and Trinity River Project Committee 18 November 2013

## **Briefing Outline**

The Purpose of this briefing is to provide an overview of:

Background of the Trinity Forest Spine Trail Master Plan

Trinity Forest Spine Trail Alignment

Virtual Tour

Estimated Costs

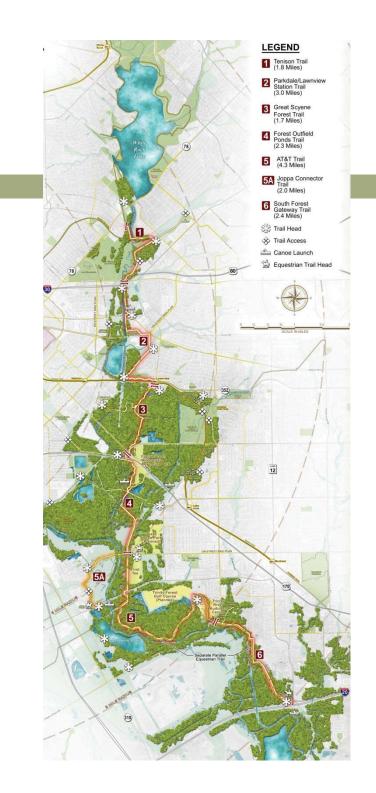
## Trinity Forest Spine Trail Master Plan

### □ Background:

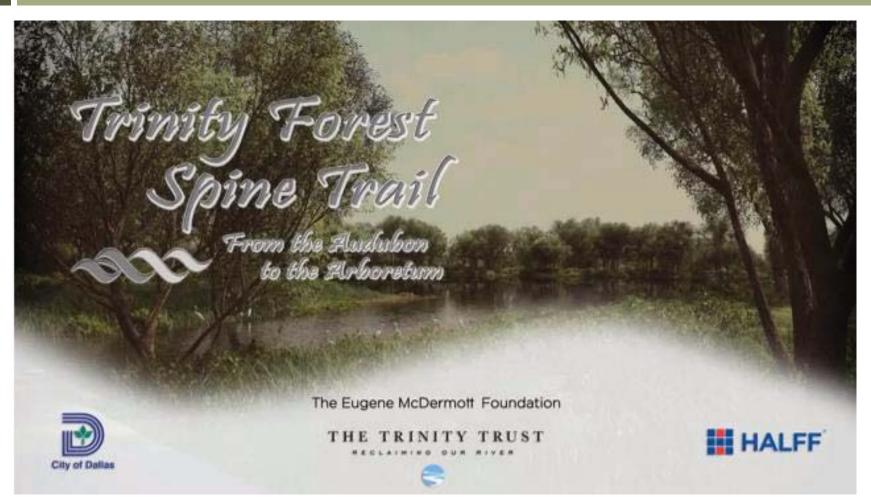
- Funded through a grant from the Trinity Trust and City funds
- The Plan helps establish the future vision and identity of the Trinity Forest Spine Trail Corridor while serving to streamline implementation.
- Goals
  - Provide recreational and mobility opportunities for a variety of users
  - Provide access to scenic areas
  - Connect historic/significant destinations
  - Link trails to transit
  - Incorporate opportunities for equestrians

## **Trinity Forest Spine Trail Alignment**

- Limits are from the Santa
   Fe Trail near White Rock
   Lake to the Trinity Forest
   Gateway Park at IH20
- □ Distance: 17.5 miles
- Separated into 7 sections for cost estimation and phasing



## **Trinity Forest Spine Trail** Virtual Tour



Virtual Tour YouTube Location: "Trinity Forest Spine Trail HD" <u>http://www.youtube.com/watch?v=G1h9sJkWpAE&feature=youtu.be</u>

## **Trinity Forest Spine Trail Estimated Costs**

Segment	Length (miles)	Cost
Segment 1: Tenison Trail	1.8	\$2,840,000
Segment 2: Parkdale/Lawnview Station Trail	3.0	\$4,815,000
Segment 3: Great Scyene Forest Trail	1.7	\$2,592,500
Segment 4: Forest Outfield Ponds Trail	2.3	\$3,560,000
Segment 5: AT&T Trail	4.3	(already funded)
Segment 5A: Joppa Connector Trail	2.0	\$2,520,000
Segment 6: South Forest Gateway Trail	2.4	\$3,220,000
Total	17.5	\$19,547,500

## **Trinity Forest Spine Trail**

## Questions?