1.3				
1 1	9 IV.	12.4	1.1.7	
115	007	- [n e 5	5
Ľ.		2 () ()	n ⁶ ja	

HOUSING COMMITTEE DALLAS CITY COUNCIL COMMITTEE AGENDA

MONDAY, OCTOBER 5, 2015 CITY HALL COUNCIL BRIEFING ROOM, 6ES 1500 MARILLA DALLAS, TEXAS 75201 11:00 A.M. – 12:30 P.M.

Chair, Councilmember Scott Griggs Vice-Chair, Councilmember Carolyn King Arnold Mayor Pro Tem Monica R. Alonzo Councilmember Tiffinni A. Young Councilmember Mark Clayton Councilmember Casey Thomas, II

Call to Order

1. Approval of Minutes

BRIEFINGS

2. Analysis of Impediments to Fair Housing Choice All Districts Beverly Davis Assistant Director Fair Housing and Human Rights

Chris Plummer Consultant Ask Development Solutions, Inc.

3. Land Bank Program Expansion All Districts

Bernadette Mitchell Interim Director Housing/Community Services

4. UPCOMING AGENDA ITEMS

October 14, 2015

- A. Agenda Item: Authorize (1) a contract with the Department of State Health Services for the continuation of the Special Supplemental Nutrition Program for Women, Infants, and Children for the period October 1, 2015 through September 30, 2016; and (2) the execution of the Data Use Agreement between the Texas Health and Human Services Enterprise and the City District All
- B. Agenda Item: Authorize contracts with fully-licensed child care providers pursuant to the City Child Care Services for the period October 1, 2015 through September 30, 2016 (list attached) and with other fully-licensed child care providers (not listed in the Attachment) selected by eligible parents during the fiscal year – District All

- C. Agenda Item: Authorize an amendment to Resolution No. 15-1365, previously approved on August 12, 2015 to: (1) increase the local cash match from the City of Dallas by \$100,040 (from \$96,253 to \$196,293); (2) decrease the In-Kind Contributions by AIDS Arms, Inc. by \$100,040 (from \$175,000 to \$74,960); and (3) specify new terms regarding match requirements in the Memorandum of Understanding between the City of Dallas and AIDS Arms, Inc. to provide an In-Kind Contribution in the amount of \$74,960, under the Continuum of Care Grant for the Permanent Supportive Housing from the U.S. Department of Housing and Urban Development District All
- D. Agenda Item: Authorize (1) the acceptance of a grant from the Texas Department of Housing and Community Affairs (TDHCA) to provide services to the homeless through the Homeless Housing and Services Program (HHSP) in an amount not to exceed \$806,510 for the period September 1, 2015 through August 31, 2016, and execution of the required grant agreements; (2) the acceptance of a grant from the Texas Department of State Health Services (TDSHS) to provide services to the homeless through the Healthy Community Collaborative for the period September 1, 2015 through August 31, 2016 and execution of the grant agreement(s) not to exceed \$2,613,607; and (3) the first amendment to the Management Services Contract, Phase II, with Bridge Steps to: (a) allow Bridge Steps to count the TDHCA and TDSHS funds toward Bridge Steps' required contribution to the Bridge Operating budget for the period September 1, 2015 through August 31, 2016; and (b) require Bridge Steps to comply with all conditions of the TDHCA and TDSHS grant agreements *District All*
- E. Agenda Item: A public hearing to receive comments on the proposed City of Dallas FY 2015-16 Urban Land Bank Demonstration Program Plan; and at the close of the public hearing, consideration of approval of the City of Dallas FY 2015-16 Urban Land Bank Demonstration Program Plan – Districts 1, 2, 3, 4, 5, 6, 7, 8
- F. Agenda Item: Authorize (1) the acceptance of a grant from the U.S. Department of Housing and Urban Development (HUD) for the Fair Housing Assistance Program (FHAP) to process, investigate and conciliate housing discrimination complaints, administrative costs and HUD required staff training for the period October 1, 2015 through September 30, 2016; and (2) the execution of the grant agreement and any other documents related to the grant – District All

Adjourn

Scott Griggs, Chair Housing Committee

A closed executive session may be held if the discussion of any of the above agenda items concerns one of the following:

- 1. Contemplated or pending litigation, or matters where legal advice is requested of the City Attorney. Section 551.071 of the Texas Open Meetings Act.
- 2. The purchase, exchange, lease or value of real property, if the deliberation in an open meeting would have a detrimental effect on the position of the City in negotiations with a third person. Section 551.072 of the Texas Open Meetings Act.
- 3. A contract for a prospective gift or donation to the City, if the deliberation in an open meeting would have a detrimental effect on the position of the City in negotiations with a third person. Section 551.073 of the Texas Open Meetings Act.
- Personnel matters involving the appointment, employment, evaluation, reassignment, duties, discipline or dismissal of a public officer or employee or to hear a complaint against an officer or employee. Section 551.074 of the Texas Open Meetings Act.
- The deployment, or specific occasions for implementation of security personnel or devices. Section 551.076 of the Texas Open Meetings Act.
- 6. Deliberations regarding economic development negotiations. Section 551.087 of the Texas Open Meetings Act.

Housing Committee

Meeting Record

September 21, 2015

The Housing Committee meetings are recorded. Agenda materials and audiotapes may be reviewed/copied by contacting the Housing Department, Staff Coordinator at 214-670-3906.

Meeting Date: September 21, 2015

Meeting Start time: <u>11:03 A.M.</u>

Committee Members Present: Councilmember Scott Griggs (Chair) Councilmember Carolyn King Arnold-Vice-Chair Mayor Pro Tem Monica R. Alonzo Councilmember Mark Clayton Councilmember Casey Thomas, II	Staff Present: Joey Zapata-Assistant City Manager Bernadette Mitchell-Interim Director/H/CS Charles Brideau-Assistant Director-H/CS Patrick Inyabri-Interim Assistant Director-H/CS Beverly Davis-Assistant Director/FHO
Councilmember Tiffinni A. Young	David Cossum-Assistant Director/SDC Ashley Eubank-SDC Cobbie Ransom-PNV Robin Bentley-CAO Art Hudman-CAO Michael Bostic-CAO
Other Council Members Present:	Erika Pastrana-SDC Cassandra Luster-H/CS
Councilmember Philip Kingston	Doris Edmon-H/CS
Councilmember Adam McGough	Alida Allen-H/CS
Committee Members Absent:	Other Attendees
	Michael Davis- Pamela Johnson-LGB&S Sherman Roberts-City Wide CDC D. Shepherd-DLS Inc. Bridget Lopez-LGB&S G. Carlton-EDCO
	R. Sherman-ASR Marci Williams-Austin Street Center Becca Leonard-Austin Street Center

AGENDA:

Housing Committee Meeting Called to Order by CM Scott Griggs

1. <u>Approval of September 8, 2015 Minutes of the Housing Committee</u> Presenter(s): Council Member Scott Griggs, Chair

Action Taken/Committee Recommendation(s)

Motion made by: CM Mark Clayton	Motion seconded by: MPT Monica Alonzo		
Item passed unanimously: X	Item passed on a divided vote:		
Item failed unanimously:	Item failed on a divided vote:		
Follow-up (if pocessary):			

Follow-up (if necessary):

Housing Committee September 21, 2015 Meeting Record – Page 2 of 4

2. Land Bank Program-All Districts

Presenter(s): Joey Zapata, Assistant City Manager/Bernadette Mitchell, Interim Director/Don Babers, HOU/Terry Williams, Land Bank Manager

Information Only: X

Action Taken/Committee Recommendation(s)

Motion made by:	Motion seconded by:
Item passed unanimously:	Item passed on a divided vote:
Item failed unanimously:	Item failed on a divided vote:

Follow-up (if necessary):

3. Tax Foreclosed Properties-All Districts

Presenter(s): Theresa O'Donnell, Chief Planning Officer/Bernadette Mitchell, Interim Director/Don Babers, HOU/David Cossum, Director of Sustainable Development & Construction/Ashley Eubanks, Real Estate

Information Only: X

Action Taken/Committee Recommendation(s)

Motion made by:	Motion seconded by:
Item passed unanimously:	Item passed on a divided vote:
Item failed unanimously:	Item failed on a divided vote:

Follow-up (if necessary):

4. Upcoming Agenda Items

September 22, 2015

- A. Agenda Item 21: Authorize an Interlocal Cooperation Contract for the Urban Land Bank Demonstration Program with Dallas County, Dallas Independent School District, Dallas County Hospital District, Dallas County School Equalization Fund, Dallas County Education District and Dallas County Community College District to facilitate the Dallas Housing Acquisition and Development Corporation's (Land Bank) acquisition of unimproved tax foreclosed properties for sale to qualified developers for the development of affordable housing – District All
- B. Agenda Item 22:Authorize a Memorandum of Understanding between the City of Dallas and Metro Dallas Homeless Alliance (MDHA) to provide homeless continuum of care operations and planning services for the period October 1, 2015 through September 30, 2016 – District All
- C. Agenda Item 23: Authorize (1) the sale of one vacant lot located at 1437 Barry Avenue from the Dallas Housing Acquisition and Development Corporation to Marial and Benita Martinez; and (2) the execution of a release of lien for any non-tax liens that may have been filed by the City – District 2

- D. Agenda Item 24: Authorize (1) approval of the development plan submitted to the Dallas Housing Acquisition and Development Corporation by Carrcomm Enterprises LLC for the construction of affordable houses; (2) the sale of 3 vacant lots (list attached) from Dallas Housing Acquisition and Development Corporation to Carrcomm Enterprises LLC; and (3) execution of a release of lien for any non-tax liens on the 3 properties that may have been filed by the City *District 6*
- E. Agenda Item 25: Authorize (1) approval of the development plan submitted to the Dallas Housing Acquisition and Development Corporation by Investments by JJJ, LLC for the construction of affordable houses; (2) the sale of 1 vacant lot (list attached) from Dallas Housing Acquisition and Development Corporation to Investments by JJJ, LLC; and (3) execution of a release of lien for any non-tax liens on the 1 property that may have been filed by the City District 8
- F. Agenda Item 26: Authorize (1) approval of the development plan submitted to the Dallas Housing Acquisition and Development Corporation by Santos Coria for the construction of affordable houses; (2) the sale of 7 vacant lots (list attached) from Dallas Housing Acquisition and Development Corporation to Santos Coria; and (3) execution of a release of lien for any non-tax liens on the 7 properties that may have been filed by the City – District 6
- G. Agenda Item 27: Authorize Dallas Housing Acquisition and Development Corporation (DHADC) to enter into a twelve-month contract commencing as of October 1, 2015, with two one-year renewal term options with Consolidated Consulting Group, LLC to provide environmental land analysis including a transaction screen analysis and other environmental services, if needed, on lots scheduled to be purchased by DHADC – *Districts 1, 2, 3, 4, 5, 6, 7, 8*
- H. Agenda Item 28: Authorize Dallas Housing Acquisition and Development Corporation (DHADC) to enter into a twelve-month contract commencing as of October 1, 2015, with two one-year renewal term options with Linebarger, Goggan, Blair, Sampson LLP to provide legal services for up to 300 lots acquired by DHADC during the one-year term of the contract and same number of lots for each subsequent renewal – *Districts 1, 2, 3, 4, 5, 6,7,8*
- I. Agenda Item 29: Authorize Dallas Housing Acquisition and Development Corporation to enter into a twelve-month contract commencing as of October 1, 2015, with two one-year renewal term options with Republic Title of Texas, Inc. to provide title abstract services for up to 300 title reports during the one-year term of the contract and same number of lots for each subsequent renewal *Districts 1, 2, 3, 4, 5, 6,7,8*
- J. Agenda Item 30 Authorize an amendment to the Program Statement for the Dallas Urban Land Bank Demonstration Program to align the Program Statement with 2015 state statute changes including allowing the Land Bank to acquire and sell to a developer property intended for commercial use and removing grocery store development with a minimum of 6,000 square feet of enclosed space that offers for sale fresh produce and other food items for home consumption - *Districts 1, 2, 3, 4, 5, 6,7,8*
- K. Agenda Item 67: Authorize a housing development grant in an amount not to exceed \$1,500,000 to the Dallas Housing Acquisition and Development Corporation for construction of ten single family homes on land bank properties – *District 4*

Housing Committee September 21, 2015 Meeting Record – Page 4 of 4

- L. Agenda Item 68: Authorize an amendment to Resolution No. 15-0780, previously approved on April 22, 2015, to: (1) clarify the terms of the loan which will allow forgiveness to the nonprofit developer, Southfair Community Development Corporation; and (2) the eligibility of developer fees for construction of four affordable single family homes located at 2825 South Boulevard District 7
- M. Agenda Item 69: Authorize (1) the first five-year renewal option to the Management Services Contract, Phase II (MSC), with Bridge Steps for the continued operation, programming, and management of The Bridge for the period October 1, 2015 through September 30, 2020; (2) funding for the first year of the five-year renewal term of the MSC with General Funds in an amount not to exceed \$3,800,000 for the period October 1, 2015 through September 30, 2016; (3) an Interlocal Agreement with Dallas County to accept \$1,000,000, to assist in providing homeless assistance services at The Bridge through the City's contractor, Bridge Steps for the period October 1, 2015 through September 30, 2016; (4) an Interlocal Agreement with Dallas County to accept 2015-16 Emergency Solutions Grant Funds for shelter operations at The Bridge in the amount of \$113,357 for the period October 1, 2015 through September 30, 2016; and (5) use of 2015-16 Emergency Solutions Grant Funds for shelter operations at The Bridge from the Homeless Assistance Center Operations line item in the amount of \$378 Districts All

Information Only: ___

Action Taken/Committee Recommendation(s) Motion to move to full Council on September 22, 2015 with all items excluding item K

Motion made by: MPT Monica Alonzo	Motion seconded by: CM Mark Clayton
Item passed unanimously: X	Item passed on a divided vote:
Item failed unanimously:	Item failed on a divided vote:

Follow-up (if necessary):

Meeting Adjourned by CM Scott Griggs

Meeting Adjourned: 12:32 P.M.

Approved By: _____

Memorandum



DATE October 2, 2015

- Housing Committee Members: Scott Griggs, Chair, Carolyn King Arnold, Vice-Chair, Monica R. Alonzo, Tiffinni A. Young, Mark Clayton, and Casey Thomas, II
- **SUBJECT** Analysis of Impediments to Fair Housing Choice

On Monday, October 5, 2015, you will be briefed on the Analysis of Impediments to Fair Housing Choice. A copy of the briefing is attached.

Please let me know if you have any questions.

Cress Of Sunell

Theresa O'Donnell Chief Resilience Officer

2

The Honorable Mayor and Members of the City Council c: A. C. Gonzalez, City Manager Rosa A. Rios, City Secretary Warren M.S. Ernst, City Attorney Craig Kinton, City Auditor Daniel F. Solis, Administrative Judge Ryan S. Evans, First Assistant City Manager £ Eric D. Campbell, Assistant City Manager Jill A. Jordan, P. E., Assistant City Manager Mark McDaniel, Assistant City Manager Joey Zapata, Assistant City Manager Jeanne Chipperfield, Chief Financial Officer Sana Syed, Public Information Officer Elsa Cantu, Assistant to the City Manager – Mayor and Council

ANALYSIS OF IMPEDIMENTS TO FAIR HOUSING CHOICE

HOUSING COMMITTEE OCTOBER 5, 2015

BEVERLY DAVIS, ASST. DIRECTOR, FAIR HOUSING AND HUMAN RIGHTS

CHRIS PLUMMER, ASK DEVELOPMENT SOLUTIONS, INC.



HISTORICAL BACKGROUND

- Over 100 years of legal segregation in the United States resulted in segregated communities throughout the country with substandard housing.
- The Fair Housing Act of 1968 was passed to address the historical injustice of housing segregation and provide equal opportunity in housing regardless of race, color, religion or national origin.
 - Prohibited discrimination in housing and housing related services
 - Required Entitlement Jurisdictions that receive federal funds to Affirmatively Further Fair Housing

AFFIRMATIVELY FURTHERING FAIR HOUSING

- Current AI was prepared under the old methodology which was in effect until July of 2015.
 - OLD Methodology:
- Entitlement jurisdictions must certify that they are "Affirmatively Furthering Fair Housing" (AFFH) in order to receive federal funds from HUD. AFFH means:
 - 1) Conduct a study of fair housing issues and identify impediments
 - 2) Develop plans and actions to address identified impediments
 - 3) Implement plans to address impediments
 - 4) Maintain records of actions

AFFIRMATIVELY FURTHERING FAIR HOUSING NEW RULE

In July of 2015, HUD issued a New Rule for Affirmatively Furthering Fair Housing (AFFH) which will require the City to conduct an Assessment of Fair Housing (AFH). The City of Dallas will be required to submit the first AFH in January of 2018. Under the new rule AFFH is defined as follows:

Affirmatively furthering fair housing means taking **meaningful actions**, in addition to combating discrimination, that **overcome patterns of segregation** and **foster inclusive communities** free from barriers that restrict access to opportunity based on protected characteristics.

Specifically, affirmatively furthering fair housing means taking **meaningful actions** that, taken together, address significant **disparities** in housing needs and in access to opportunity, replacing **segregated living patterns** with truly integrated and balanced living patterns, transforming **racially and ethnically concentrated areas of poverty** into areas of opportunity, and fostering and maintaining **compliance with civil rights and fair housing laws**.

The duty to affirmatively further fair housing extends to **all** of a program participant's activities and programs relating to housing and urban development.

PURPOSE OF ANALYSIS OF IMPEDIMENTS

- 1)Serve as the substantive, logical basis for Fair Housing Planning and Housing Policy
- 2)Provide essential and detailed information to Policy Makers, Administrative Staff, Housing Providers, Lenders, and Fair housing advocates
- 3)Assist in building public support for Fair Housing issues within the jurisdiction and the region

WHAT IS AN IMPEDIMENT?

All actions, omissions, or decisions which:

- 1. are *taken because of* protected class membership which restrict housing choices or availability of housing; or
- 2. have the effect of restricting housing choices or the availability of housing on the basis of protected class membership



PROTECTED CLASSES

Race

- Color
- National Origin
- Religion
- Sex (1974)
- Familial Status (1988)
- Handicap (1988)
- Sexual Orientation (Dallas Ordinance Only 2002)

OVERVIEW OF DALLAS AI

- Retained Chris Plummer of Ask Development Solutions, Inc. to conduct the study
- Al process commenced in September of 2013
- Six Focus Group Meetings were held with various interest groups to identify issues
- Meetings held with public agencies, advocates, HUD and City Departments
- Conducted on-line survey in English and Spanish
- Attended out reach events to solicit paper surveys
- Draft AI was completed and turned in to HUD on May 1, 2015
- Draft AI was posted for public comment through June of 2015

IDENTIFIED IMPEDIMENTS

- 1. Lack of affordable housing
- 2. Lack of accessible housing limiting housing choices for seniors and persons with disabilities
- 3. Housing rehabilitation resources are not distributed between renter and owner households
- 4. Lack of awareness of a reasonable accommodation procedure to provide relief from codes that may limit housing opportunities to individuals with disabilities
- 5. Historic pattern of concentration of racial/ethnic and low income populations

IDENTIFIED IMPEDIMENTS (CONT'D)

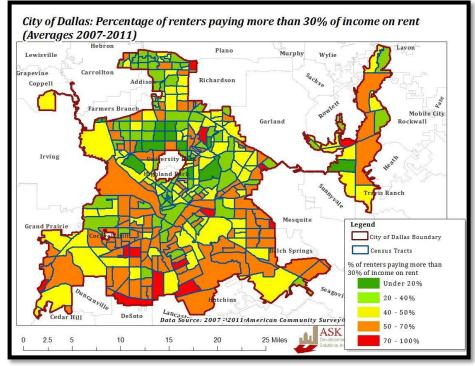
- 6. Lending practices may be disproportionately impacting racial and ethnic minority populations
- 7. Increase in the potential for persons with mental disabilities to be restricted in housing choices dues to cuts in case management and support services
- 8. Inadequate fair housing education and awareness in community, especially for underrepresented and minority populations with Limited English Proficiency (LEP)
- 9. Residents face challenges accessing public transportation
- 10. NIMBYism sentiments and rules that support them in the private sector

AFFORDABLE HOUSING

IMPEDIMENT: Lack of affordable housing

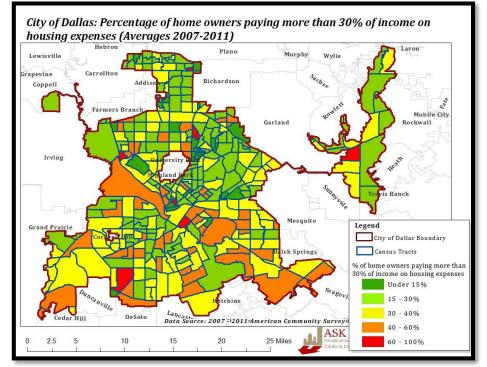
MEDIAN CONTRACT RENT - \$680

23.4% of RENTER households pay more than 30% of income for housing.



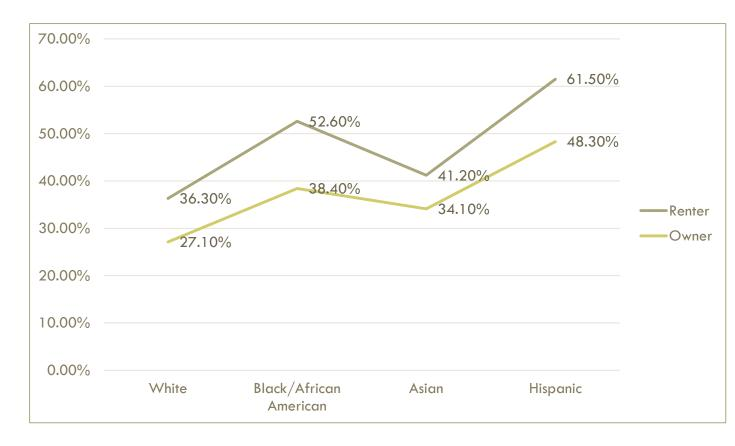
MEDIAN VALUE - \$133,200

18% of OWNER households pay more than 30% of income for housing.



Data source: 2012 ACS & 2010 CHAS

HOUSING PROBLEMS WITHIN RACIAL/ETHNIC GROUPS



Source: Comprehensive Housing Affordability Strategy – U.S. HUD

Hispanic renter and owner households have a disproportionately greater incidence of housing problems

Housing Problems defined by HUD as relating to households:

- Living in units with physical defects (lacking a complete kitchen or bath);
- Living in overcrowded conditions (greater than 1.01 persons/room);
- Who are cost burdened (paying > 30% of income for housing)

ACCESSIBLE HOUSING

IMPEDIMENT: Lack of accessible housing limiting housing choices for seniors and persons with disabilities

- 9.4% of Dallas residents (112,681 persons) report having a disability
- 36% of persons with disabilities are seniors
- 65.2% of persons with disabilities have a housing problem and disproportionately impacts disabled member renter households
- Accessible units include:
 - Dallas Housing Authority public housing 315 units
 - Iris Place; Section 811 18 units
 - Section 202 (elderly) 1,251 units
 - Permanent supportive housing 1,245 units and 493 units under development (MDHA)
 - Transitional supportive housing
 - Facilities adult day care centers; congregate living arrangements; Shelter Plus Care

RENTAL HOUSING REHABILITATION

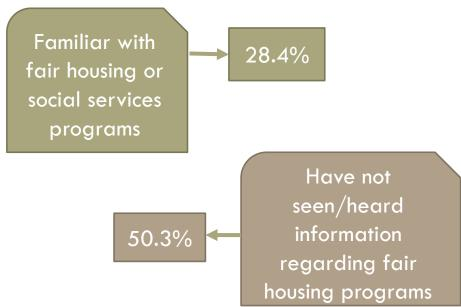
IMPEDIMENT: Housing rehabilitation resources are not distributed between renter and owner households

- Renters in Dallas face greater housing challenges than owners
 - Renter households experience greater rate of cost burden and overcrowding
 - Renter households with disabled members experience housing problems at a greater rate than owner households with a disabled member
- Dallas' Home Repair Assistance Programs serve primarily homeowners
- Between 2009-2011, 1,505 LMI households benefitted from housing rehabilitation programs for homeowners
- Property owners have financial difficulties maintaining/repairing units

REASONABLE ACCOMMODATIONS

IMPEDIMENT: Lack of awareness of a reasonable accommodation procedure

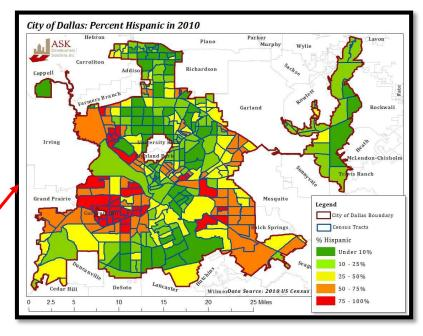
"It is an offense for a person to (i) deny reasonable modifications of existing premises and (ii) refuse to make reasonable accommodations to rules, policies, and practices when necessary to afford a handicapped persons equal opportunity to use a housing accommodation."

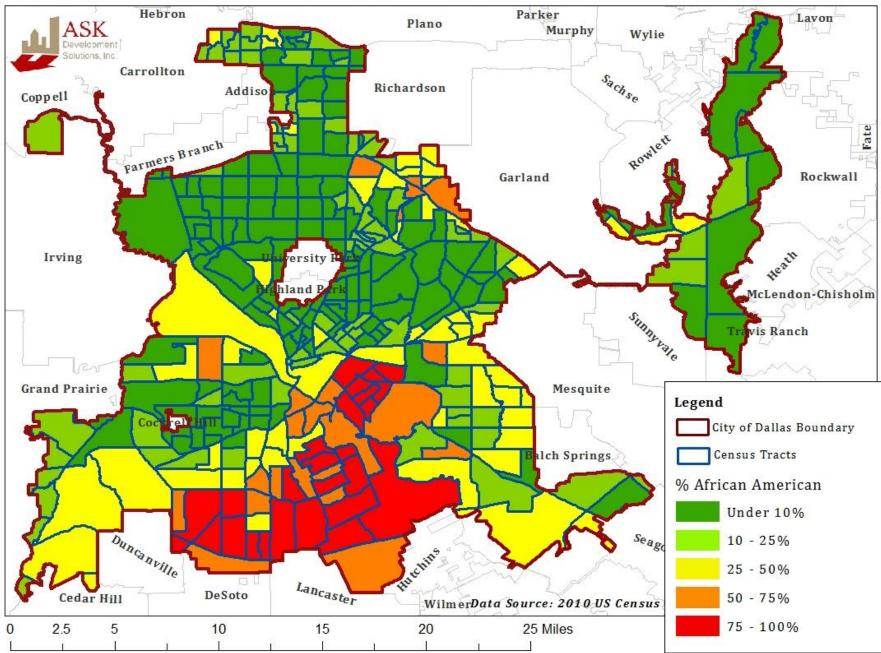


DEMOGRAPHICS

IMPEDIMENT: Historic pattern of concentration of racial/ethnic and low income populations

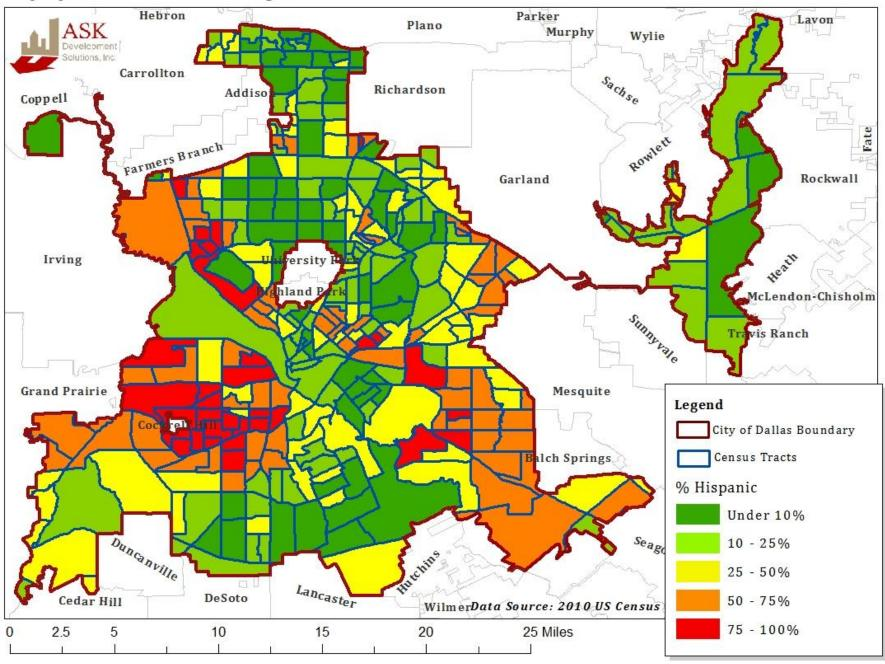
	2000 Population	% of Total 2000 Population	2010 Population	% of Total 2010 Population
Total Population	1,188,580	100%	1,197,816	100%
Black/African American	307,957	25.9%	298,993	25.0%
Asian	32,118	2.7%	34,263	2.9%
American Indian and Alaska Native	6,472	0.5%	8,099	0.7%
Native Hawaiian and Other Pacific Islander	590	0.05%	482	0.04%
Hispanic or Latino Origin	422,587	35.6%	507,309	42.4%
White	604,209	50.8%	607,415	50.7%
Some Other Race	204,883	17.2%	216,831	18.1%
Two or More Races	32,351	2.7%	31,733	2.6%
Male	598,991	50.4%	598,962	50.0%
Female	589,589	49.6%	598,854	50.0%





City of Dallas: Percent African American in 2010

City of Dallas: Percent Hispanic in 2010



18

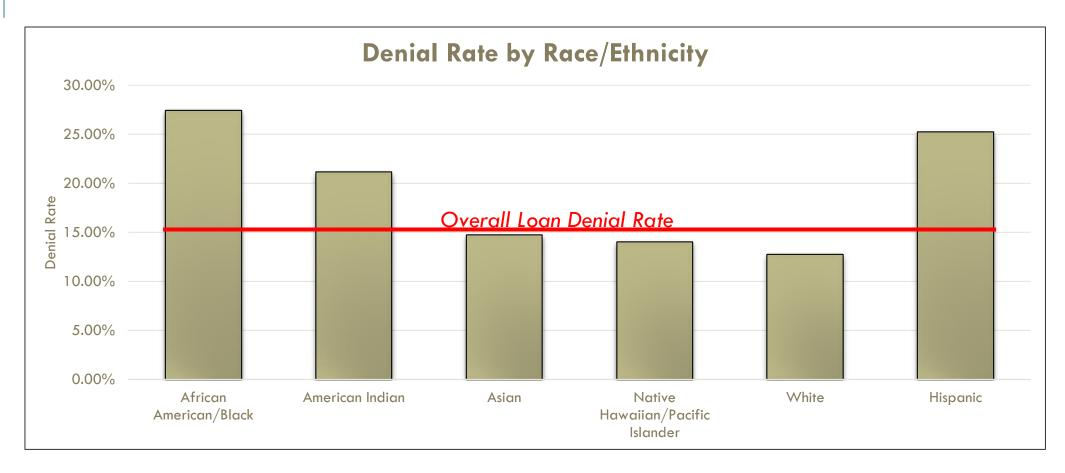
RACIAL/ETHNIC CONCENTRATION IN POVERTY AREAS

"Racially/ethnically-concentrated areas of poverty (R/ECAP) are census tracts that have a minority population of 50% or more and an individual poverty rate of 40% or more (or an individual poverty rate that is at least 3 times that of the tract average for the metropolitan area, whichever is lower)"

R/ECAP Tracts	R/ECAP Population	Total Population	Share in a R/ECAP
Total Population	120,975	1,222,167	9.9%
Non-White:	113,062	864,423	13.1%
Black/African- American	56,349	296,480	19.0%
Hispanic/Latino	53,242	512,077	10.4%
Asian/Hawaiian/Pacifi c-Islander	1,906	36,318	5.2%
Native American	263	1,781	14.8%
Other/2 or more races	1,202	17,767	6.8%

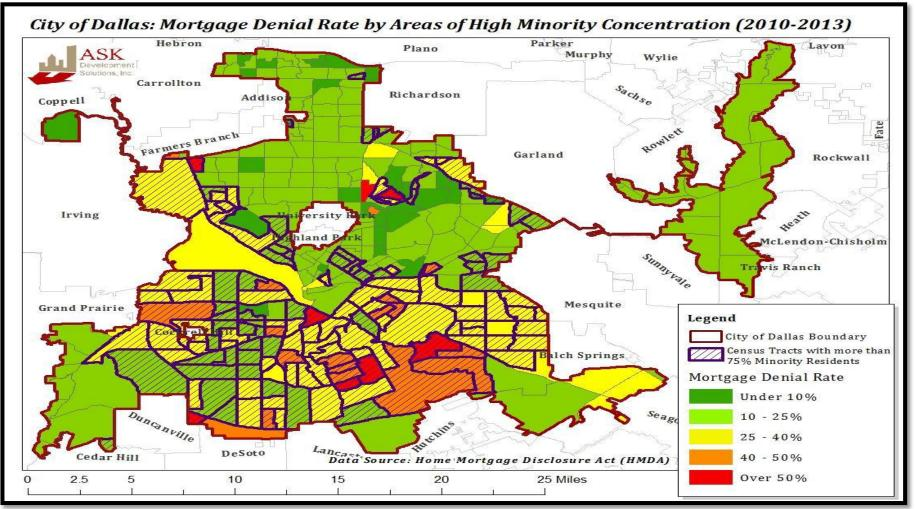
MORTGAGE LENDING

IMPEDIMENT: Lending practices disproportionately impact racial and ethnic minority populations



MORTGAGE LENDING

LOAN DENIAL RATE BY AREAS OF HIGH MINORITY CONCENTRATION



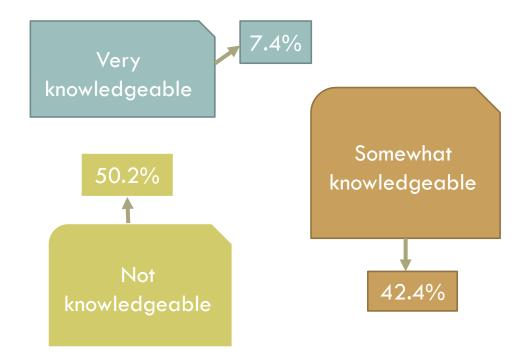
21

FAIR HOUSING EDUCATION & AWARENESS

IMPEDIMENT: Inadequate fair housing education and awareness in community

FAIR HOUSING SURVEY FINDINGS

Familiarity with Fair Housing Laws





22

PUBLIC TRANSPORTATION

IMPEDIMENT: Residents face challenges accessing public transportation

- Over 200,000 commuters use public transportation
- Mode of transport for persons with disabilities, elderly persons, and LMI persons
- 21.9% of survey respondents said insufficient public transportation is an impediment to fair housing choice
- Resident input also pointed to lack of public transportation as a reason for the segregation of housing
- Proximity to affordable housing and employment centers



"NOT IN MY BACKYARD!"

NIMBYism is prevalent in the more affluent areas of Dallas.

> Resistance from business community.

Strong culture of NIMBYism in the City when trying to develop housing for homeless and affordable housing.



PUBLIC SECTOR RECOMMENDED ACTIONS

- Increase the supply of affordable housing for renters and homeowners through inclusive housing projects and leveraging public and private sector funding.
- Provide affordable housing fast-track permitting and development review process.
- Offer new or continue existing affordable housing development incentives.
- Establish a policy to require deed restrictions for all types of City-assisted housing to maintain long-term affordability.
- Increase the provision of housing services and maintain homeownership especially for minorities and low- and moderate income households.
- Implement policies which encourage the creation, construction, and/or preservation of affordable and accessible housing for families in all areas of the City.
- Determine the need for accessible units and seek out resources to fill the gap.

PUBLIC SECTOR ACTIONS (CONT'D)

- Review policies, staff training needs, and awareness related to accessibility inspections of new multi-family housing.
- Incorporate visitability standards into building requirements for new single-family housing and housing not covered by federal accessibility regulations.
- Develop and implement a rental rehabilitation program that provides funding to property owners that provide housing for low- and moderate-income persons.
- Coordinate outreach and education about the procedures to seek reasonable accommodation.
- Adopt policies that increase the supply of affordable housing for families in all areas and neighborhoods of the City.
- Increase coordination and collaboration between the City's Fair Housing Office, the Housing and Community Services and other departments in the housing strategy and annual planning process.
- Expand fair housing education and outreach efforts to groups that are underrepresented.

PUBLIC SECTOR ACTIONS (CONT'D)

- Annually monitor residential concentration by race and/or ethnicity.
- Assess the feasibility of using affordable housing best practice strategies in neighborhoods throughout the City.
- Use the City's cable television and social media for fair housing education efforts.
- Include transportation needs of protected class members in transportation planning.
- Training and public hearings on NIMBYism to hear residents concerns and provide education on affordable and accessible housing concepts.

PRIVATE AND PUBLIC SECTOR ACTIONS

- Coordinate with lenders and banking associations to ensure that any discriminatory lending practices are eliminated.
- •Improve partnerships with experienced non-profit housing developers with neighborhood awareness, and affordable housing mission.
- Work with partners to promote education and greater awareness of mental disabilities and encourage reasonable accommodation for such persons.
- Increase education and awareness of the City's Fair Housing Office through partnerships with agencies that serve underrepresented populations.
- •Work with partners throughout the region to raise awareness of the concepts of "housing affordability" and "affordable financing."

NEXT STEPS

- Meet with organizations and interest groups that submitted comments and finalize AI by December of 2015
- Develop Implementation Plan including scheduling briefings with Housing Committee, Community Development Commission and any other City Council Committees by January of 2016
- Coordinate Implementation with all City of Dallas Departments by February of 2016

Memorandum



DATE October 2, 2015

- Housing Committee Members: Scott Griggs, Chair, Carolyn King Arnold, Vice-Chair, Monica R. Alonzo, Tiffinni A. Young, Mark Clayton, and Casey Thomas, II
- SUBJECT Land Bank Program Expansion

On Monday, October 5, 2015, you will be briefed on the Land Bank Program Expansion. A copy of the briefing is attached.

Please let me know if you have any questions.

Theresa O'Donnell Chief Resilience Officer

c: The Honorable Mayor and Members of the City Council A. C. Gonzalez, City Manager Rosa A. Rios, City Secretary Warren M.S. Ernst, City Attorney Craig Kinton, City Auditor Daniel F. Solis, Administrative Judge Ryan S. Evans, First Assistant City Manager Eric D. Campbell, Assistant City Manager Jill A. Jordan, P. E., Assistant City Manager Mark McDaniel, Assistant City Manager Joey Zapata, Assistant City Manager Jeanne Chipperfield, Chief Financial Officer Sana Syed, Public Information Officer Elsa Cantu, Assistant to the City Manager – Mayor and Council

LAND BANK PROGRAM EXPANSION

A Briefing to the Housing Committee

Housing/Community Services Department October 5, 2015



PURPOSE

Provide follow-up discussion regarding recommended Land Bank Program expansion to include single family home development.

BACKGROUND

- On September 21, 2015, the Housing Committee received a briefing on the Land Bank Program
- Recommendations from Neighborhood Plus and the Center for Community Progress are to expand the Land Bank Program
 - + Neighborhood Plus Strategic Goal: Fight Blight
 - + Action: Enable greater flexibility to acquire, sell, and redevelop land bank and City owned property
- × Suggested activities include:
 - + Acquisition
 - + Assemblage
 - + Development
 - + Sales

LAND BANK PROGRAM

- × Lot sizes range from 7,500-8,000 sq. ft.
- × Infill
 - + Most inventory is in Districts 4 & 7
 - + District 7 has had more sales than District 4
- × Average sales price of homes is \$120,000
- × Average square footage of homes is 1,500
- × Typical homebuyer purchasing infill units
 - + Average household size is four (4) persons
 - + Average income is approximately \$40,000 per household
 - + Ethnicity is approximately 60% Hispanic and 40% African American
 - + Age of head of household is 35 years old







HOMES BUILT





FUNDING OPPORTUNITY

- City received \$1.5M in program income from the sale of homes built with HOME Investment Partnership Funds
- × HOME funds must benefit persons at or below 80% AMFI
- × Maximum subsidy per unit is \$198,590
- × Maximum sales price is \$271,050
- These funds can be contracted to the Dallas Housing Acquisition Development Corporation (Land Bank) to build on vacant land bank lots
- Homebuyers would also be eligible to apply for Mortgage Assistance of up to \$20,000

PROJECT COST SCENARIO

1500 sq. ft. x \$100 per sq. ft.

= \$150,000	Hard Cost Construction
+ \$5,000	Land Costs
+ \$17,000	Soft Costs
= \$172,000	Total Costs
- \$120,000	Sales Price
= \$52,000	Per unit subsidy

Note: soft costs include: environmental review, permit fees, transaction and real estate fees

LOW-TO-MODERATE INCOME BUYER

Family Size	80% of AMFI	Income per Month	30% of income paid for housing	40% of income paid for housing	45% of income paid for housing
1	\$39,450	\$3,287	\$986/mo	\$1,314/mo	\$1,479/mo
2	\$45,050	\$3,754	\$1,126/mo	\$1,501/mo	\$1,689/mo
3	\$50,700	\$4,225	\$1,267/mo	\$1,690/mo	\$1,901/mo
4	\$56,300	\$4,691	\$1,407/mo	\$1,876/mo	\$2,110/mo

NEXT STEPS

× October 2015 -

- Council approval of contract with Dallas Housing Acquisition and Development Corporation (DHADC) for \$1,500,000 for development of ten (10) single family homes
- + Select ten (10) Land Bank lots from current inventory in Council District 4
- Begin environmental review on lots to obtain clearance from HUD
- × November 2015 Request applications from builders
- December 2015 Review plans & select builder(s)
- × January 2016
 - + Sign agreements with builders
 - + Start predevelopment on construction
 - + Begin marketing homes
- × April 2016 Expected first sales

Clean, Healthy Environment
October 14, 2015
All
Housing/Community Services
A. C. Gonzalez, 670-3297
N/A

SUBJECT

Authorize (1) a contract with the Department of State Health Services for the continuation of the Special Supplemental Nutrition Program for Women, Infants, and Children for the period October 1, 2015 through September 30, 2016; and (2) the execution of the Data Use Agreement between the Texas Health and Human Services Enterprise and the City - Not to exceed \$15,599,144 - Financing: Department of State Health Services Grant Funds

BACKGROUND

Since 1974, the Department of State Health Services (DSHS) has funded a Special Supplemental Nutrition Program for Women, Infants, and Children (WIC) in Dallas. The WIC Program provides nutritious food, nutrition education, breastfeeding promotion and support, and referrals to health and social services. The program serves infants, children under age 5, and pregnant, postpartum and breastfeeding women. WIC is a United States Department of Agriculture program administered in Texas by the Department of State Health Services. In Dallas County, the WIC Program is administered by the City of Dallas, Housing/Community Services Department.

The WIC Program was established in 1972, following a national nutrition survey that found anemia and inadequate growth to be common among American children in low-income families. The survey also found that many women from low-income families have poor pregnancy outcomes because of inadequate nutrition. WIC's primary mission is to give the most vulnerable children the best possible start by providing nutrition education, nutritious foods, and access to other health programs during the critical stages of fetal and early childhood development and to achieve optimal nutritional status for children before they start school.

The WIC Program provides services at 19 sites throughout Dallas County. The WIC Program has extended weekday and Saturday hours of service available to serve working families and students.

BACKGROUND (Continued)

Studies have shown that each dollar spent on WIC saves at least three dollars in medical expenses for infants who may have been premature or have had other medical problems, if their mothers had not benefited from participating in WIC Program services.

Funds are available to serve 103,000 participants per month for FY 2015-16. The City of Dallas is reimbursed for all expenses required to operate the WIC Program. Reimbursements are specified in the contract and are, in part, based on the number of WIC participants who are served each month. Approval of this contract will authorize reimbursement to the City of Dallas WIC Program for the FY 2015-16 contract in the amount of \$15,599,144.

PERFORMANCE MEASURES	2014-15	2014-15	2015-16
	<u>Goals</u>	<u>Actual</u> *	<u>Goals</u>
Participants served (annual)	1,137,000	922,736	1,104,000

*Thru July 31, 2015

Execution of the Data Use Agreement (DUA) is a requirement in order to receive WIC funding from the DSHS. According to Texas Health and Human Services Enterprise, the purpose of the DUA is to facilitate the creation, receipt, maintenance, use, disclose or access to confidential information regarding our WIC clients.

PRIOR ACTION/REVIEW (COUNCIL, BOARDS, COMMISSIONS)

Authorized a contract for the City of Dallas WIC Program for FY2010-11 on September 22, 2010, by Resolution No. 10-2373.

Authorized a contract for the City of Dallas WIC Program for FY2011-12 on September 28, 2011, by Resolution No. 11-2531.

Authorized a contract for the City of Dallas WIC Program for FY2012-13 on September 26, 2012, by Resolution No. 12-2366.

Authorized a contract for the City of Dallas WIC Program for FY2013-14 on September 25, 2013, by Resolution No. 13-1682.

Authorized a contract for the City of Dallas WIC Program for FY2014-15 on October 8, 2014, by Resolution No. 14-1674.

Information about this item will be provided to the Housing Committee on October 5, 2015.

FISCAL INFORMATION

\$15,599,144 - Department of State Health Services Grant Funds

October 14, 2015

WHEREAS, the Department of State Health Services Special Supplemental Nutrition Program for Women, Infants, and Children has awarded \$15,599,144 to the City of Dallas for fiscal year 2015-16; and

WHEREAS, there is a continued need for the Special Supplemental Nutrition Program for Women, Infants and Children, funded through the Department of State Health Services;

NOW, THEREFORE,

BE IT RESOLVED BY THE CITY COUNCIL OF THE CITY OF DALLAS:

Section 1. That following approval as to form by the City Attorney, the City Manager is hereby authorized to **(1)** enter into a contract with the Department of State Health Services for the continuation of the Special Supplemental Nutrition Program for Women, Infants, and Children for the period October 1, 2015 through September 30, 2016; and **(2)** execute the Data Use Agreement between the Texas Health and Human Services Enterprise and the City, and execute any and all documents required by the contract.

Section 2. That the City Manager is hereby authorized to establish appropriations in Fund F470, Dept. HOU, Units 1791 and 1801-1807, using specified Object Codes according to the attached Schedule in an amount not to exceed \$15,599,144.

Section 3. That the Chief Financial Officer is hereby authorized to receive and deposit grant funds from the Department of State Health Services in Fund F470, Dept. HOU, Units 1791 and 1801-1807, Revenue Source 6509 in an amount not to exceed \$15,599,144.

Section 4. That the Chief Financial Officer is hereby authorized to disburse grant funds from the Department of State Health Services in Fund F470, Dept. HOU, Units 1791 and 1801-1807, using specified Object Codes according to the attached Schedule in an amount not to exceed \$15,599,144.

Section 5. That the City Manager is hereby authorized to reimburse to the Department of State Health Services any expenditure identified as ineligible. The City Manager shall notify the appropriate City Council Committee of expenditures identified as ineligible not later than 30 days after the reimbursement.

Section 6. That the City Manager shall keep the appropriate City Council Committee informed of all final granting agency monitoring reports not later than 30 days after the receipt of the report.

October 14, 2015

Section 7. That this resolution shall take effect immediately from and after its passage in accordance with the provisions of the Charter of the City of Dallas, and it is accordingly so resolved.

Department of State Health Services Special Supplemental Nutrition Program for Women, Infants, and Children October 1, 2015 through September 30, 2016

Fund F470, Dept. HOU, Unit 1791, (Admin Only), Revenue Source 6509

Object Code	Description	Amount
1101	Salaries	\$ 7,563,894
1111	Cell Phone Reimbursement	\$ 7,680
1201	Overtime	\$ 185,000
1203	Service Incentive Pay	\$ 66,232
1301	Pension	\$ 1,046,087
1303	Life Insurance	\$ 4,512
1304	Health Insurance	\$ 1,066,336
1306	FICA (Medicare Only)	\$ 109,676
1309	Health & Wellness	\$ 15,792
2110	Office Supplies	\$ 90,000
2140	Light & Power	\$ 100,000
2160	Fuel Supplies	\$ 12,000
2170	Water & Sewage	\$ 3,200
2181	Fleet Fuel & Lube	\$ 700
2200	Chemical/Med/Surgical	\$ 150,000
2252	Meter Postage Fund	\$ 700
2261	Educational & Recreational Supplies	\$ 15,792 \$ 90,000 \$ 100,000 \$ 12,000 \$ 3,200 \$ 700 \$ 150,000 \$ 150,000 \$ 150,000 \$ 25,000 \$ 52,000 \$ 52,000 \$ 52,000 \$ 3,500 \$ 3,500 \$ 35,000 \$ 35,000 \$ 40,000
2710	Furniture & Fixtures	\$ 25,000
3030	Printing & Photo Services	\$ 500
3050	Communications	\$ 55,000
3053	Communications Circuits	\$ 52,000
3085	Freight	\$ 400
3090	City Forces	\$ 3,500
3091	Custodial Services	\$ 120,000
3099	Misc. Special Services	\$ 35,000
3130	Copy Machine Rental	
3330	Rents	\$ 1,753,040
3340	Membership Dues	\$ 525
3361	Professional Development	\$ 39,000 \$ 25,000
3363	Reimbursement Personal Vehicle Use	\$ 25,000
3410	Equip & Automotive Rental	\$ 1,500
3429	Blackberry Fees	\$ 1,200
3430	Computer Services	\$ 82,272
3434	Programming	\$ 1,200 \$ 82,272 \$ 321,804 \$ 50,000
3651	General Fund Cost Reimbursement	. ,
3851	Pension Bond Debt Service	\$ <u>200,000</u>
	Total	\$13,228,550

Department of State Health Services Special Supplemental Nutrition Program for Women, Infants, and Children October 1, 2015 through September 30, 2016

Fund F470, Dept. HOU, Unit 1801 (Breastfeeding Peer Counselors), Revenue Source 6509

Object Code	Description	<u>Amount</u>
1101	Salaries	\$1,066,732
1301	Pension	\$ 147,529
1303	Life Insurance	\$ 840
1304	Health Insurance	\$ 198,520
1306	FICA (Medicare Only)	\$ 15,468
1309	Health & Wellness	\$ 2,940
2110	Supplies	\$ 5,000
2200	Chem/Med/Surgical	\$ 20,000
3361	Professional Development	<u>\$ 10,200</u>
	Subtotal	\$1,467,229

Fund F470, Dept. HOU, Unit 1804 (Lactation Consultants), Revenue Source 6509

Object Code	Description	<u>Amount</u>
1101	Salaries	\$ 154,111
1301	Pension	\$ 21,314
1303	Life Insurance	\$ 72
1304	Health Insurance	\$ 17,016
1306	FICA (Medicare Only)	\$ 2,235
1309	Health & Wellness	\$ 252
3361	Professional Development Subtotal	<u>\$5,000</u> \$200,000

Department of State Health Services Special Supplemental Nutrition Program for Women, Infants, and Children October 1, 2015 through September 30, 2016

Fund F470, Dept. HOU, Unit 1803 (Obesity Prevention), Revenue Source 6509

Object Code	Description	<u>Amount</u>
1101	Salaries	\$ 8,000
1301	Pension	\$ 1,106
1303	Life Insurance	\$ 24
1304	Health Insurance	\$ 5,672
1306	FICA (Medicare Only)	\$ 116
1309	Health & Wellness	\$ 84
2110	Supplies	<u>\$ 4,998</u>
	Subtotal	\$ 20,000

Fund F470, Dept. HOU, Unit 1802 (Registered Dieticians), Revenue Source 6509

Object Code	Description	<u>Amount</u>
1101	Salaries	\$ 133,102
1301	Pension	\$ 18,408
1303	Life Insurance	\$ 48
1304	Health Insurance	\$ 11,344
1306	FICA (Medicare Only)	\$ 1,930
1309	Health & Wellness	<u>\$ 168</u>
	Subtotal	\$ 165,000

Department of State Health Services Special Supplemental Nutrition Program for Women, Infants, and Children October 1, 2015 through September 30, 2016

Fund F470, Dept. HOU, Unit 1805 (Lactation Care Center), Revenue Source 6509

<u>Object Code</u>	Description	<u>Amount</u>
1101 1301	Salaries Pension	\$ 241,500 \$ 33,399
1303	Life Insurance	\$ 96
1304	Health Insurance	\$ 22,688
1306	FICA (Medicare Only)	\$ 3,502
1309	Health & Wellness	\$ 336
2110	Supplies	\$ 4,830
2140	Light & Power	\$ 4,000
2200	Chemical/Med/Surgical	\$ 5,000
3330	Rents	\$ 76,349
3361	Professional Development Subtotal	<u>\$5,300</u> \$397,000

Fund F470, Dept. HOU, Unit 1806 (Training Center), Revenue Source 6509

Object Code	Description	<u>Amount</u>
3330	Rents	\$ 86,336
3099	Misc. Special Services	<u>\$ 1,000</u>
	Subtotal	\$ 87,336

Fund F470, Dept. HOU, Unit 1807 (Dietetic Internship), Revenue Source 6509

Object Code	Description	<u>Amount</u>
1101	Salaries	\$ 23,203
1301	Pension	\$ 3,210
1303	Life Insurance	\$ 24
1304	Health Insurance	\$ 5,672
1306	FICA (Medicare Only)	\$ 336
1309	Health & Wellness	\$ 84
3361	Professional Development	<u>\$ 1,500</u>
	Subtotal	\$ 34,029

KEY FOCUS AREA:	Clean, Healthy Environment
AGENDA DATE:	October 14, 2015
COUNCIL DISTRICT(S):	All
DEPARTMENT:	Housing/Community Services
CMO:	A. C. Gonzalez, 670-3297
MAPSCO:	N/A

SUBJECT

Authorize contracts with fully-licensed child care providers pursuant to the City Child Care Services for the period October 1, 2015 through September 30, 2016 (list attached) and with other fully-licensed child care providers selected by eligible parents during the fiscal year - Not to exceed \$127,301 - Financing: 2015-16 Community Development Block Grant Funds

BACKGROUND

On June 10, 2015, City Council adopted the FY 2015-16 Consolidated Plan Budget for the U.S. Department of Housing and Urban Development (HUD) grant funds. The grant funds are available beginning October 1, 2015, contingent upon approval of the City's FY 2015-16 Action Plan and execution of grant agreements with HUD. The FY 2015-16 Consolidated Plan Budget includes a line item budget for the City Child Care Services in the amount of \$299,697.

The City Child Care Services promotes stability for low/moderate income working parents and high school students who are given limited assistance to become fully self-sufficient within a short period of time. Approximately 97 children will be subsidized for a one-year period.

The City Child Care Services pays up to \$50 per week per child directly to contracted child care providers for child care services for working parents whose income fall in the low/moderate income range of Community Development Block Grant (CDBG) funding eligibility. Individuals in this income range are frequently labeled as the "working poor" because their income places them just above the level to be eligible for other forms of public assistance such as Child Care Management Assistance (CCMA) and Head Start of Greater Dallas. Currently, there is a waiting list at CCMA and Head Start of Greater Dallas that has a limited number of slots for children ranging from 3 1/2 - 5 years of age. There are almost no infants or toddler slots available at Head Start of Greater Dallas and no summer programs.

BACKGROUND (Continued)

This resolution will allow the City to enter into contracts with fully-licensed child care service providers listed in the Attachment and also allows the City to enter into a contract with other fully-licensed child care providers that are not listed in the Attachment, and subsequent to the passage of this resolution, as long as the child care provider meets the requirements of the Child Care Services. Parents are allowed to select their own provider for child care. If the provider agrees to accept the funds from the City of Dallas and follow all program requirements, they will be added to the list during the year.

PRIOR ACTION/REVIEW (COUNCIL, BOARDS, COMMISSION)

Authorized contracts with child care providers for the City Child Care Services on September 24, 2014, by Resolution No. 14-1596.

Information about this item will be provided to the Housing Committee on October 5, 2015.

FISCAL INFORMATION

\$127,301 - 2015-16 Community Development Block Grant Funds

Provider Name / Vendor Number	Director	Address	Phone #	Info/Dates
Knoll Kids, Inc. dba Armadillos to Zebras Child Care - VS0000027219	Cindy Knoll	14045 Waterfall Way 75240	(972) 231-6998	06-22-08
Dallas Can! Early Childhood Development Center - VS0000026151	Carol Wentworth	4621 Ross Avenue 75204	(214) 584-2361 (214) 827-9503-Fax	11-01-12
Good Street Learning Center - 169527	Gwendolyn Sneed	3126 Hatcher Street 75215	(214) 421-7504 (214) 421-2742-Fax	08-26-14
Heavenly Christian Academy - VS0000013797	Tia Ward	11421 Shiloh Road 75228	(972) 681-7545	06-17-09
Heavenly Child Care - 346147	Kathy Ward	9625 Plano Rd. Suite 1700 75238	(214) 343-0216	06-22-09
Kaleidoscope Child Dev. Center - 513152	Diana Docherty	19310 Midway Road 75287	(972) 248-1543 (972) 248-0563-Fax	07-03-09
Kirby's Kreative Learning Center - 337889	Tina Green	330 S. R.L. Thornton 75203	(214) 943-7309 (214) 943-4817-Fax	07-04-09
Spring Creek Private School - 200426	Marcia Wentz	14855 Spring Creek Rd. 75248	(972) 239-0096 (972) 239-5944-Fax	Pending
Kiddie Korner Private School - 248963	Linda Peters	328 W. 12 th Street 75208	(214) 946-3151 (214) 946-2081-Fax	02-10-15
Metropolitan Christian Academy - 518139	Joey Allen	3430 S. Polk Street 75224	(214) 375-2227	07-29-15

October 14, 2015

WHEREAS, the Housing/Community Services Department is administering the City Child Care Services which initially began in October 1985; and

WHEREAS, the FY 2015-16 Community Development Block Grant (CDBG) budget was approved by the City Council on June 10, 2015, by Resolution No. 15-1055, and included funding for the City Child Care Services; and

WHEREAS, the City will make monthly partial payments to the current and new child care providers (the current list of child care providers is attached); and

WHEREAS, the City Child Care Services pays a portion of child care expenses for working parents whose income falls in the low/moderate range of CDBG eligibility; and

WHEREAS, it is necessary for the City Council to approve contracts with the providers to facilitate payment;

NOW, THEREFORE,

BE IT RESOLVED BY THE CITY COUNCIL OF THE CITY OF DALLAS:

Section 1. That following approval as to form by the City Attorney, the City Manager is hereby authorized to approve contracts with fully-licensed child care providers pursuant to the City Child Care Services for the period October 1, 2015 through September 30, 2016 (list attached) and with other fully-licensed child care providers (selected by eligible parents during the fiscal year, and execute any and all documents required by the contract.

Section 2. That the Chief Financial Officer is hereby authorized to make payments to fully-licensed child care providers listed in the Attachment and with other fully-licensed child care providers who meet the requirements of the City Child Care Service from Fund CD15, Dept. HOU, Unit 619H, Object Code 3099, in an amount not to exceed \$127,301.

Section 3. That this resolution shall take effect immediately from and after its passage in accordance with the provisions of the Charter of the City of Dallas, and it is accordingly so resolved.

KEY FOCUS AREA:	Clean, Healthy Environment
AGENDA DATE:	October 14, 2015
COUNCIL DISTRICT(S):	All
DEPARTMENT:	Housing/Community Services
CMO:	A. C. Gonzalez, 670-3297
MAPSCO:	N/A

SUBJECT

Authorize an amendment to Resolution No. 15-1365, previously approved on August 12, 2015 to: (1) increase the local cash match from the City of Dallas by \$100,040 (from \$96,253 to \$196,293); (2) decrease the In-Kind Contributions by AIDS Arms, Inc. by \$100,040 (from \$175,000 to \$74,960); and (3) specify new terms regarding match requirements in the Memorandum of Understanding between the City of Dallas and AIDS Arms, Inc. to provide an In-Kind Contribution in the amount of \$74,960, under the Continuum of Care Grant for the Permanent Supportive Housing from the U.S. Department of Housing and Urban Development - Total not to exceed \$100,040 - Financing: Current Funds

BACKGROUND

On August 12, 2015, City Council, by Resolution No. 15-1365, authorized the acceptance of a Continuum of Care Grant from the U.S. Department of Housing and Urban Development (HUD) for the Permanent Supportive Housing Grant (Grant No. TX0072L6T001407) in the amount of \$1,449,970, for the period October 1, 2015 through September 30, 2016, to provide tenant-based rental assistance for permanent housing and supportive services for homeless persons with disabilities and their families. This includes homeless persons who are seriously mentally ill, have chronic problems with alcohol, drugs or both or have AIDS and related diseases.

Under the Homeless Emergency Assistance and Rapid Transition to Housing Act of 2009 (HEARTH Act), enacted into law on May 20, 2009, all eligible funding costs accepted must be matched with no less than a 25 percent cash match or In-Kind Contribution. The total match for this grant equals \$387,493.

BACKGROUND (Continued)

Accordingly, by Resolution No. 15-1365, City Council also authorized a local cash match in the amount of \$96,253 from the City of Dallas and In-Kind Contributions in the amount of \$291,240 to be provided through Memorandum of Understanding's with LifeNet Services of Texas, Metrocare Services, ABC Behavioral Health (providing assistance and referrals regarding mental health services and medications), and AIDS Arms, Inc. (providing care coordination, case management and outpatient medical care).

Subsequently, AIDS Arms, Inc. notified the City of Dallas by letter dated August 24, 2015, that the actual amount of In-Kind Contributions that the agency will be able to provide under the grant for this period is approximately \$74,960, not \$175,000 that was previously approved by Council Resolution 15-1365. The difference of \$100,040 resulted from an internal misunderstanding regarding the mix or level of services (and their associated value) that the agency would provide to each client receiving housing assistance under the City grant. The City of Dallas will make up the difference in cash match through General Funds that are used to pay staff costs for housing case managers assigned to the grant project. With this change, the total match for the grant will remain \$387,493, but will include \$196,293 in cash match and \$191,200 through In-Kind Contributions.

PRIOR ACTION/REVIEW (COUNCIL, BOARDS, COMMISSIONS)

Authorized the acceptance of grant funds to provide rental assistance for homeless persons with disabilities on August 14, 2013, by Resolution No. 13-1294.

Authorized the consolidation of the Shelter Plus Care I and Shelter Plus Care II grant agreements into one grant on October 8, 2013, by Resolution No. 13-1790.

Authorized the acceptance of Continuum of Care Grant funds to provide permanent housing and supportive services for homeless persons with disabilities on August 13, 2014, by Resolution No. 14-1216.

Authorized the amendment of grant funds to provide permanent housing and supportive services for homeless person with disabilities, to create a new budget line item for Supportive Services; and establishment of a new Casework II position funded by the grant on February 11, 2015, by Resolution No. 15-0275.

Authorized the acceptance of Continuum of Care Grant funds to provide permanent housing and supportive services for homeless persons with disabilities on August 12, 2015, by Resolution No. 15-1365.

Information about this item will be provided to the Housing Committee on October 5, 2015.

FISCAL INFORMATION

\$100,040 - Current Funds

October 14, 2015

WHEREAS, there is a need to assist homeless persons by providing rental assistance, in conjunction with support services; and

WHEREAS, the U.S. Department of Housing and Urban Development (HUD) provides Permanent Supportive Housing grant funds to assist the homeless with rental assistance; and

WHEREAS, under the Homeless Emergency Assistance and Rapid Transition to Housing Act of 2009 (HEARTH Act), enacted into law on May 20, 2009, all eligible funding costs accepted must be matched with no less than a 25 percent cash match or In-Kind Contribution; and

WHEREAS, HUD approved the City of Dallas' renewal application for the FY2014 Continuum of Care Grant (Permanent Supportive Housing) totaling \$1,449,970;

NOW, THEREFORE,

BE IT RESOLVED BY THE CITY COUNCIL OF THE CITY OF DALLAS:

Section 1. That Resolution No. 15-1365, previously approved on August 12, 2015, is amended to: **(1)** increase the local cash match from the City of Dallas by \$100,040 (from \$96,253 to \$196,293); **(2)** decrease the In-Kind Contributions by AIDS Arms, Inc. by \$100,040 (from \$175,000 to \$74,960); and **(3)** specify new terms regarding match requirements in the Memorandum of Understanding between the City of Dallas and AIDS Arms, Inc. to provide an in-kind contribution in the amount of \$74,960, under the Continuum of Care Grant for the Permanent Supportive Housing from the U.S. Department of Housing and Urban Development.

Section 2. That the Chief Financial Officer is hereby authorized to disburse a local match from Fund 0001, Dept. HOU, Unit 4308, in an amount not to exceed \$196,293, according to the attached Schedule.

Section 3. That the City Manager is authorized to provide an in-kind contribution in the amount of \$191,200, according to the attached Schedule.

Section 4. That this resolution shall take effect immediately from and after its passage in accordance with the provisions of the Charter of the City of Dallas, and it is accordingly so resolved.

Continuum of Care Permanent Supportive Housing Tenant-Based Rental Assistance Fund F458, Dept. HOU, Unit 1759, Revenue Source Code 6506 October 1, 2015 through September 30, 2016

Object <u>Code</u>	Description	<u>Ar</u>	nount
1101	Salary	\$	108,700
1301	Pension	\$	15,033
1303	Life	\$	48
1304	Health	\$	11,344
1306	FICA	\$	1,576
1309	Wellness	\$	168
3363	Mileage	\$	9,610
3851	Pension Board	\$	10,011
3330	Rent	<u>\$1</u>	,293,480
	Total	\$1	,449,970

Matching Funds

Cash

Fund 0001, Dept. HOU, Unit 4308

Object <u>Code</u>	Description	Original <u>Amount</u>	<u>Change</u>	Revised <u>Amount</u>
1101	Salary	\$77,281	\$ 80,854	\$158,135
1203	SIP	\$ 1,200	\$ 912	\$ 2,112
1301	Pension	\$10,854	\$ 11,308	\$ 22,162
1303	Life Insurance	\$ 24	\$ 24	\$ 48
1304	Health Insurance	\$ 5,672	\$ 5,672	\$ 11,344
1306	FICA	\$ 1,138	\$ 1,186	\$ 2,324
1309	Wellness	<u>\$84</u>	<u>\$84</u>	<u>\$ 168</u>
	Total	\$96,253	\$100,040	\$196,293

Continuum of Care Permanent Supportive Housing Tenant-Based Rental Assistance Fund F458, Dept. HOU, Unit 1759, Revenue Source Code 6506 October 1, 2015 through September 30, 2016

In-Kind Contributions

Description	Original <u>Amount</u>	<u>Change</u>	Revised <u>Amount</u>
LifeNet Services of Texas/Miscellaneous Srvc AIDS Arms, Inc. /Miscellaneous Srvcs	s\$ 42,500 \$175,000	\$0 (\$100,040)	\$ 42,500 \$ 74,960
Metrocare Services/Miscellaneous Srvcs	\$ 32,490	\$ 0	\$ 32,490
ABC Behavioral Health/Miscellaneous Srvcs	<u>\$ 41,250</u>	<u>\$0</u>	<u>\$ 41,250</u>
Total	\$291,240	(\$100,040)	\$191,200

Clean, Healthy Environment
October 14, 2015
All
Housing/Community Services
A. C. Gonzalez, 670-3297
N/A

SUBJECT

Authorize (1) the acceptance of a grant from the Texas Department of Housing and Community Affairs (TDHCA) to provide services to the homeless through the Homeless Housing and Services Program (HHSP) in an amount not to exceed \$806,510 for the period September 1, 2015 through August 31, 2016, and execution of the required grant agreements; (2) the acceptance of a grant from the Texas Department of State Health Services (TDSHS): (a) to provide services to the homeless through the Healthy Community Collaborative in the amount of \$2,613,607 for the period July 1, 2014 through August 31, 2017; and (b) a private 1:1 cash match in an amount not to exceed \$2,613,607 and execution of the grant agreement(s); and (3) the first amendment to the Management Services Contract, Phase II, with Bridge Steps to: (a) allow Bridge Steps to count the TDHCA and TDSHS funds toward Bridge Steps' required contribution to the Bridge operating budget for the period September 1, 2015 through August 31, 2016; and (b) require Bridge Steps to comply with all conditions of the TDHCA and TDSHS grant agreements - Total not to exceed \$3,420,117 - Financing: Texas Department of Housing and Community Affairs Grant Funds (\$806,510) and Texas Department of State Health Services Grant Funds (\$2,613,607)

BACKGROUND

The Homeless Assistance Center, located at 1818 Corsicana Street, is owned by the City of Dallas, and is operated by Bridge Steps, a Texas non-profit corporation with whom the City contracts under a Management Services Contract, Phase II, for the operation, programming, and management of The Bridge. Opened on May 20, 2008, The Bridge provides a centralized entry point for homeless persons to access multiple services at one location through on-site services and co-located agencies. The Bridge serves more than 7,000 persons experiencing homelessness per year.

BACKGROUND (Continued)

During the 81st State Legislative Session in 2009, the State Legislature appropriated funding to be administered by the Texas Department of Housing and Community Affairs (TDHCA) for the Homeless Housing and Services Program (HHSP) to provide funding to the eight largest cities in Texas in support of services to homeless individuals and families. Cities currently served through HHSP include Arlington, Austin, Corpus Christi, Dallas, El Paso, Fort Worth, Houston, and San Antonio.

The purpose of the HHSP is to provide housing and services for individuals and families who are homeless or at risk of homelessness. Eligible activities include construction, development, or rehabilitation of housing for eligible persons; direct services to eligible persons; case management; housing retention; homelessness prevention; rental assistance; or other related activities.

The City of Dallas was awarded HHSP funding from TDHCA in 2010, 2011, 2012, 2013, and 2014, which provided operating assistance for The Bridge and was used to leverage City and County funding.

On September 9, 2015, the City of Dallas was notified that it would receive a 2015 HHSP award from TDHCA in the amount of \$806,510. Subsequently, TDHCA requested that the City of Dallas, along with the other seven HHSP grantees, apply a pro-rata portion (\$16,130) of its HHSP grant award to support *Youth Count Texas! Youth Count Texas!* is an initiative, mandated by the legislature to be administered by TDHCA, to conduct a statewide count of homeless and unstably housed youth during 2015-16. The local Continuum of Care through Metro Dallas Homeless Alliance (MDHA) will be enlisted to participate in the youth count. With approval of this item, \$790,380 of this year's HHSP grant funds would be used to continue operating assistance for The Bridge and leveraging of City and County funding and \$16,130 to support the youth count.

Senate Bill 58 of the 83rd regular legislative session amended Subtitle I, Title 4, of the Texas Government Code to add Chapter 539 establishing or expanding community collaborative projects to improve the access to care, quality/comprehensiveness of care, and outcomes for persons who are both homeless and have a mental illness. The Texas Department of State Health Services requested applications from five Texas municipalities in counties with populations of more than one million, including Bexar, Dallas, Harris, Tarrant, and Travis. In FY2014, the City of Dallas applied and was awarded \$5,177,000 in funds to service mentally ill and substance abuse homeless individuals. The City was awarded an additional \$2,613,607 for FY2016 to continue to serve mentally ill and substance abuse homeless individuals.

BACKGROUND (Continued)

The City subcontracted with The Bridge Steps (Bridge) through the Homeless Assistance Center to provide services to homeless clients with mental illness and substance abuse. The Bridge has served over 30% of their clients with a portion of FY 2014 funds, approximately \$1,600,000, to provide wrap around services such as triage, counseling, case management and outreach.

Acceptable uses of the grant money require matching funds to include the establishment or expansion of a community collaborative of service providers focused on meeting the needs of the mentally ill homeless population, the establishment, operation and/or maintenance of minimum services and, once requirements are met, the provision and/or coordination of optional services.

PRIOR ACTION/REVIEW (COUNCIL, BOARDS, COMMISSIONS)

On October 22, 2014, City Council authorized the City Manager to: (1) execute an Interlocal Agreement with Dallas County for up to \$1,000,000 in funds to provide homeless assistance services at The Bridge; (2) accept a grant from TDHCA in the amount of \$756,818; and (3) execute a ninth amendment to the Management Services Contract, Phase II, with Bridge Steps to allow Bridge Steps to count both the Dallas County and TDHCA funds toward Bridge Steps' required contribution to The Bridge operating budget, by Resolution No. 14-1792.

On January 14, 2015, City Council authorized an amendment to Resolution No. 14-1792, to accept additional funds in the amount of \$20,142 (from \$756,818 to \$776,960) in the grant from the Texas Department of Housing and Community Affairs, to allow Bridge Steps to count the additional funds toward Bridge Steps' required contribution to The Bridge operating budget and require Bridge Steps to comply with all conditions of the grant agreement, by Resolution No. 15-0114.

On February 11, 2015, City Council authorized a tenth amendment to the Management Services Contract, Phase II, with Bridge Steps to count Dallas County Emergency Solutions Grant (ESG) funds toward Bridge Steps' required contribution to the Bridge operating budget and require Bridge Steps to comply with all conditions of the agreements and matching fund requirements, by Resolution No. 15-0274.

On August 17, 2015, the Housing Committee was briefed on The Bridge operations, services, number served, and financial concerns.

PRIOR ACTION/REVIEW (COUNCIL, BOARDS, COMMISSIONS) (Continued)

On September 22, 2015, City Council authorized: (1) the first five (5)-year renewal option to the Management Services Contract, Phase II, with Bridge Steps for the continued operation, programming, and management of The Bridge; (2) FY2015-16 City funding in an amount of \$3,800,000; (3) an FY2015-16 Interlocal Agreement with Dallas County to accept \$1,000,000, for operation of The Bridge; (4) an Interlocal Agreement with Dallas County to accept FY2015-16 Emergency Solutions Grant (ESG) funds for shelter operations at The Bridge in the amount of \$113,357; and (5) use of FY2015-16 City of Dallas ESG funds for shelter operations at The Bridge in the amount of \$378,279, by Resolution No. 15-1800.

Information about this item will be provided to the Housing Committee on October 5, 2015.

FISCAL INFORMATION

\$806,510 - Texas Department of Housing and Community Affairs Grant Funds \$2,613,607 - Texas Department of State Health Services Grant Funds

ETHNIC COMPOSITION

Bridge Steps Staff

Black Female	29	Black Male	29
White Female	14	White Male	12
Hispanic Female	5	Hispanic Male	5
Asian Female	3	Asian Male	2

October 14, 2015

WHEREAS, during the 81st State Legislative Session in 2009, the State Legislature appropriated funds to be administered by the Texas Department of Housing and Community Affairs (TDHCA) to fund the Homeless Housing and Services Program (HHSP) in the eight largest cities in Texas; and

WHEREAS, cities currently served through HHSP include Arlington, Austin, Corpus Christi, Dallas, El Paso, Fort Worth, Houston, and San Antonio; and

WHEREAS, the City was awarded, and the City Council approved, receipt of HHSP funding from TDHCA in 2010, 2011, 2012, 2013, and 2014, which provided operating assistance for The Bridge and leveraged City and County funding; and

WHEREAS, on September 9, 2015, the City was notified that it would receive a 2015 HHSP award from TDHCA in the amount of \$806,510, for the period September 1, 2015 through August 31, 2016; and

WHEREAS, the City desires to accept this 2015 HHSP award from TDHCA for the continued operation of The Bridge, and to amend the contract with Bridge Steps to use this funding for that purpose, as well as for support of *Youth Count Texas!*; and

WHEREAS, Senate Bill 58 of the 83rd regular legislative session amended Subtitle I, Title 4, of the Texas Government Code to add Chapter 539 establishing or expanding community collaborative projects to improve the access to care, quality/comprehensiveness of care, and outcomes for persons who are both homeless and have a mental illness; and

WHEREAS, the five eligible municipalities and counties include: Bexar, Dallas, Harris, Tarrant, and Travis; and

WHEREAS, in FY2014 the City was granted \$5,177,000 in funds to service mentally ill and substance abuse homeless individuals; and

WHEREAS, the City desires to accept the additional FY 2016 funds in the amount of \$2,613,607 to continue to serve mentally ill and substance abuse homeless individuals;

NOW, THEREFORE,

BE IT RESOLVED BY THE CITY COUNCIL OF THE CITY OF DALLAS:

Section 1. That following approvals as to form by the City Attorney, the City Manager is hereby authorized to: **(1)** accept a grant from the Texas Department of Housing and Community Affairs (TDHCA) to provide services to the homeless through the Homeless Housing and Services Program (HHSP) in an amount not to exceed \$806,510 for the period September 1, 2015 through August 31, 2016, and execution of the required grant agreements; **(2)** accept a grant from the Texas Department of State Health Services (TDSHS) (Contract No. 2014-045801-001B): **(a)** to provide services to the homeless through the Healthy Community Collaborative in the amount of \$2,613,607 for the period July 1, 2014 through August 31, 2017; and **(b)** a private 1:1 cash match in an amount not to exceed \$2,613,607 and execution of the grant agreement(s); and **(3)** the first amendment to the Management Services Contract, Phase II, with Bridge Steps to: **(a)** allow Bridge Steps to count the TDHCA and TDSHS funds toward Bridge Steps' required contribution to the Bridge operating budget for the period September 1, 2015 through August 31, 2016; and **(b)** require Bridge Steps to comply with all conditions of the TDHCA and TDSHS grant agreements.

Section 2. That the City Manager is hereby authorized to establish appropriations in Fund S284, Dept. HOU, Unit 1796, in an amount not to exceed \$806,510.

Section 3. That the Chief Financial Officer is hereby authorized to receive and deposit TDHCA grant funds in Fund S284, Dept. HOU, Unit 1796, Revenue Source Code 6516, in an amount not to exceed \$806,510.

Section 4. That the Chief Financial Officer is authorized to disburse TDHCA funds to Bridge Steps, Vendor No. VS0000067075, from Fund S284, Dept. HOU, Unit 1796, Object Code 3099, Encumbrance No. CTGH184739, in an amount not to exceed \$790,380, for the period September 1, 2015 through August 31, 2016.

Section 5. That the City Manager is hereby authorized to use TDHCA grant funds in Fund S284, Dept. HOU, Unit 1796, in an amount not to exceed \$16,130, for the period September 1, 2015 through August 31, 2016, to support *Youth Count Texas!* in the manner directed by TDHCA, and to execute any and all documents required by TDHCA for this purpose.

Section 6. That the City Manager is hereby authorized to establish appropriations in Fund S290, Dept. HOU, Unit 1817, in an amount not to exceed \$2,613,607.

Section 7. That the Chief Financial Officer is hereby authorized to receive and deposit TDSHS grant funds in Fund S290, Dept. HOU, Unit 1817, Revenue Source 6508, in an amount not to exceed \$2,613,607.

October 14, 2015

Section 8. That the Chief Financial Officer is hereby authorized to disburse TDSHS grant funds from Fund S290, Dept. HOU, Unit 1817, Object Code 3099, in an amount not to exceed \$2,613,607.

Section 9. That the City Manager is authorized to provide additional information and take other actions or make adjustments relating to the grant budget as may be necessary in order to satisfy TDHCA and TDSHS requirements.

Section 10. That the City Manager is hereby authorized to reimburse to TDHCA and TDSHS any expenditures identified as ineligible. The City Manager shall notify the appropriate City Council Committee of expenditures identified as ineligible not later than 30 days after the reimbursement.

Section 11. That the City Manager shall keep the appropriate City Council Committee informed of all final TDHCA and TDSHS monitoring reports not later than 30 days after the receipt of the report.

Section 12. That this resolution shall take effect immediately from and after its passage in accordance with the provisions of the Charter of the City of Dallas, and it is accordingly so resolved.

KEY FOCUS AREA:	Economic Vibrancy
AGENDA DATE:	October 14, 2015
COUNCIL DISTRICT(S):	1, 2, 3, 4, 5, 6, 7, 8
DEPARTMENT:	Housing/Community Services
CMO:	A. C. Gonzalez, 670-3297
MAPSCO:	33 34 35 36 37 38 42 43 44 45 46 47 48 49 51 52 53 54 55 56 57 58 59 61 62 63 64 65 66 67 68 69 70 71 73 74 75 76

SUBJECT

A public hearing to receive comments on the proposed City of Dallas FY 2015-16 Urban Land Bank Demonstration Program Plan; and at the close of the public hearing, consideration of approval of the City of Dallas FY 2015-16 Urban Land Bank Demonstration Program Plan - Financing: No cost consideration to the City

BACKGROUND

Chapter 379C of the Texas Local Government Code ("Act") requires that the governing body of the municipality that adopts an Urban Land Bank Demonstration Program adopt a plan annually. The plan must include: (1) a list of parcels of real property that may become eligible for sale to the land bank for development of affordable housing on such parcels in the upcoming year; (2) the municipality's plan for affordable housing development on such parcels; (3) a list of the community housing development organizations eligible to participate in the right of first refusal provided by the Act; and (4) the sources and amounts of funding anticipated being available from the municipality for development of affordable housing. A copy of the proposed FY 2015-16 Urban Land Bank Demonstration Program Plan ("Plan") is attached as "Exhibit A" to the resolution.

Before adopting the FY 2015-16 Plan, the City of Dallas must hold a public hearing on the proposed Plan. In accordance with the Act, the City of Dallas provided notice of the hearing to all City-certified Community Housing Development Organizations (CHDOs) and to neighborhood associations identified by the City as serving the neighborhoods in which properties anticipated to be available for sale to the land bank are located.

In addition, the City of Dallas has made copies of the proposed Plan and made available to the taxing entities and to the public as of August 27, 2015.

PRIOR ACTION/REVIEW (COUNCIL, BOARDS, COMMISSIONS)

On January 28, 2004, the City Council authorized the establishment of the Dallas Housing Acquisition and Development Corporation ("DHADC") as its land bank, authorized amendments to the Articles of Incorporation and By-Laws of the DHADC, and authorized an interlocal contract with the affected taxing jurisdictions for participation in the Dallas Urban Land Bank Demonstration Program, by Resolution No. 04-0458.

On August 12, 2015, the City Council approved the calling of a public hearing for the City of Dallas FY 2015-16 Urban Land Bank Demonstration Program Plan, by Resolution No. 15-1377.

On September 21, 2015, the Housing Committee was briefed regarding the Urban Land Bank Demonstration Program which will outline the process and status of the program.

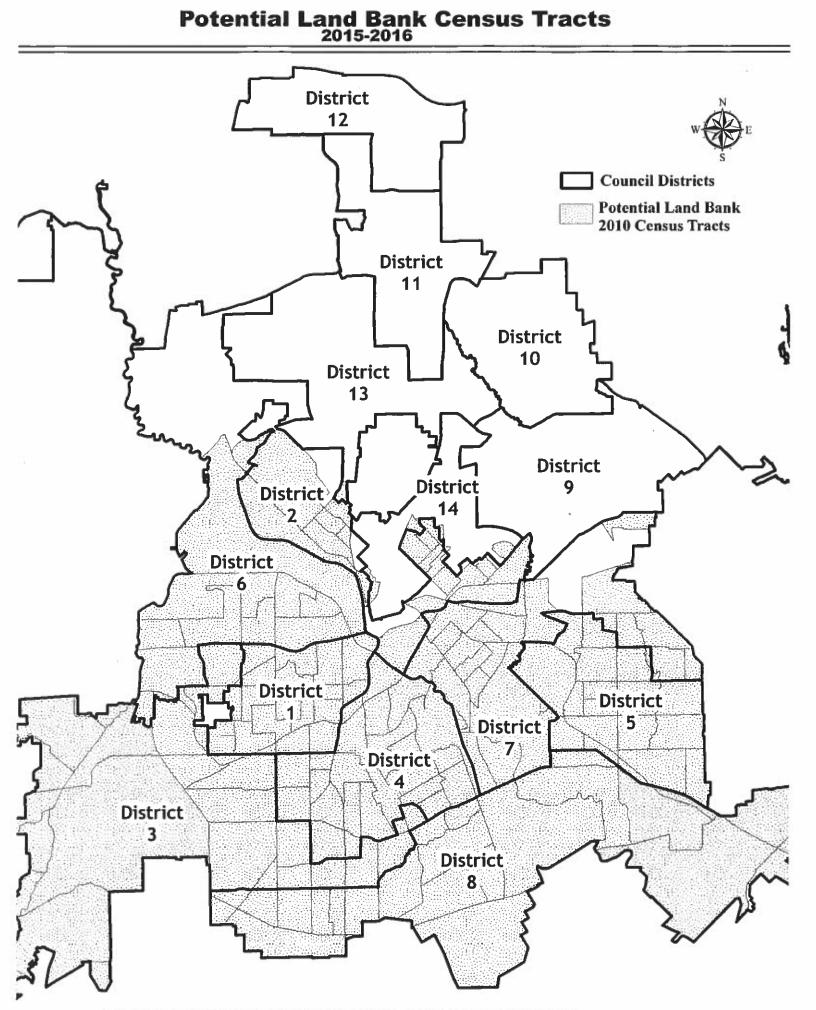
Information about this item will be provided to the Housing Committee on October 5, 2015.

FISCAL INFORMATION

No cost consideration to the City

<u>MAP</u>

Attached



October 14, 2015

WHEREAS, the State Legislature enacted and the Governor signed the Urban Land Bank Demonstration Program Act, Chapter 379C of the Texas Local Government Code ("Act") to enable the foreclosure of unproductive properties and sale to a land bank for the development of affordable housing; and

WHEREAS, on January 28, 2004, City Council authorized the establishment of the Dallas Housing Acquisition and Development Corporation ("DHADC") as its land bank, authorized amendments to the Articles of Incorporation and By-Laws of the DHADC, and authorized an interlocal contract with the affected taxing jurisdictions for participation in the Dallas Urban Land Bank Demonstration Program, by Resolution No. 04-0458; and

WHEREAS, the City of Dallas desires to operate an Urban Land Bank Demonstration Program during the Fiscal Year 2015-16, beginning October 1, 2015; and

WHEREAS, the Act requires that a municipality that has adopted an Urban Land Bank Demonstration Program hold a public hearing and adopt an Urban Land Bank Demonstration Program Plan annually; and

WHEREAS, a public hearing was held on October 14, 2015 for public comment on the proposed FY 2015-16 Urban Land Bank Demonstration Program Plan satisfying the requirements set forth in the Act;

NOW THEREFORE,

BE IT RESOLVED BY THE CITY COUNCIL OF THE CITY OF DALLAS:

Section 1. That the FY 2015-16 Urban Land Bank Demonstration Program Plan attached as "Exhibit A" is hereby approved.

Section 2. That this resolution shall take effect immediately from and after its passage in accordance with the provisions of the Charter of the City of Dallas, and it is accordingly so resolved.

EXHIBIT A

Urban Land Bank Demonstration Program Plan Fiscal Year 2015-16



Housing Department 1500 Marilla Street Room 6DN Dallas, Texas 75201

October 14, 2015

OVERVIEW

The 2003 Texas Urban Land Bank Demonstration Act, as amended, provides an opportunity for Dallas to address the dual needs of insufficient affordable housing and older neighborhoods at risk. The Act allows the governing body of a municipality to adopt an urban land bank demonstration program in which the officer charged with selling real property ordered sold pursuant to foreclosure of a tax lien may sell certain eligible real property by private sale for purposes of affordable housing development.

The governing body of a municipality that adopts an Urban Land Bank Demonstration Program must adopt a plan annually. The plan for fiscal year 2015-16 includes the following elements:

- 1) A list of the parcels of real property that may become eligible for sale to the land bank during the plan year,
- 2) An estimate of the total number of tax lawsuits to be filed to acquire land bank properties in the plan year.
- 3) The proposed sale price of the properties anticipated to be sold to "qualified participating developers" during the plan year.
- A list of community housing development organizations eligible to participate in the "right of first refusal" for acquisition and development of real property sold to the land bank,
- 5) The municipality's plan for affordable housing development on those parcels of real property, and
- 6) The sources and amounts of funding anticipated being available from the municipality for subsidies for development of affordable housing in the municipality, including any money specifically available for housing developed under the program, as approved by the governing body of the municipality at the time the plan is adopted.

The City of Dallas proposes to implement a local Urban Land Bank Demonstration Program and presents this plan for implementation. Before adopting the FY 2015-16 plan, the City of Dallas will hold a public hearing on the proposed plan. The City of Dallas will provide notice of the hearing to all City certified Community Housing Development Organizations (CHDOs) and to neighborhood associations identified by the City as serving the neighborhoods in which properties anticipated to be available for sale to the land bank are located. The City of Dallas will make copies of the proposed plan available to the public not later than the 60th day before the date of the public hearing.

Following the adoption of the FY 2015-16 Urban Land Bank Demonstration Program Plan, the plan will be implemented and the annual performance reports on the plan will be available through the Housing Department no later than November 1, 2016. The performance report for the FY 2014-15 Urban Land Bank Demonstration Program Plan will be available no later than November 1, 2015.

CITY OF DALLAS' FY 2015-16 URBAN LAND BANK DEMONSTRATION PROGRAM PLAN

Parcels of Property

The objective of the City of Dallas' Urban Land Bank Demonstration Program is to acquire unproductive, vacant, and developable lots and lots improved with abandoned, vacant and uninhabitable houses to be "banked" by the Dallas Housing Acquisition and Development Corporation (the "Land Bank") for affordable housing or grocery store other commercial development. The acquisition of these lots will enable new single-family homeowner development on the lots to house low and moderate income households and stabilize distressed communities. The lots may also contain the rental housing units above a retail/commercial/office development for rent to low and moderate income tenants. This initiative will be implemented by means of the tax foreclosure process for properties with five years or more of delinquent property taxes.

The City has identified parcels of real property that may become available for sale to the Land Bank during the fiscal year beginning October 1, 2015 (see Attachment C). The considerations for parcel identification included vacant residential/commercial properties with at least five years or more of delinquent property taxes (reported from Dallas County). Priority is given to properties located in: 1) neighborhoods designated within the City of Dallas Neighborhood Investment Program, 2) neighborhoods with active Community Housing Development Organization projects, and 3) other neighborhoods identified by the City as being in need of new housing/grocery store commercial development. The parcels listed will follow a process of review to determine suitability for housing development D that were previously referred for tax foreclosure will be resubmitted and at least 100 parcels of property from the attached list will be referred for tax foreclosure by the Land Bank during the 2015-16 fiscal year.

Notwithstanding any other right of first refusal granted under Texas Local Government Code ("Code") Chapter 379C, if the Land Bank determines that a property acquired by the Land Bank is not appropriate for residential development, the Land Bank first shall offer the property for sale to an eligible adjacent property owner for the lower of the fair market value for the property as determined by the appraisal district in which the property is located or the sales price recorded in the annual plan, i.e., the amount for which the property would be sold to a "qualified participating developer", calculated as shown on page 5 of this annual plan. An "eligible adjacent property owner" means a person who owns property located adjacent to property owner may not lease, sell, or transfer that property to another person before the third anniversary of the date the adjacent property owner purchased that property from the Land Bank, unless the Land Bank adopts a policy permitting the transfer of the property to a family

member of the eligible adjacent property owner or occurs as a result of the death of the eligible adjacent property owner.

Additional Use of Land Bank Property

The Land Bank may also <u>acquire and</u> sell property to a developer <u>property</u> <u>intended for commercial use</u>. to allow the construction of a grocery store that has at least 6,000 square feet of enclosed space and that offers for sale fresh produce and other food items for home consumption. A developer is not required to be a qualified participating developer but must obtain the City's approval of a development plan for the Land Bank property.

Qualified Participating Developer

In order to be designated as a Qualified Participating Developer under Section 379C.005 of the Code and participate in the Urban Land Bank Demonstration Program, a developer must: (1) have built one or more housing units within the three-year period preceding the submission of a proposal to the Land Bank seeking to acquire real property from the Land Bank; (2) have a development plan approved by the City for the Land Bank property; and (3) demonstrate ability to develop, within a three-year period, its inventory of residential lots acquired through City of Dallas operated or assisted programs including proposed Land Bank property to be acquired.

Community Housing Development Organizations

An organization which meets the definition of a Community Housing Development Organization (CHDO), under 24 CFR 92.2 and is certified by the City of Dallas as such, may be a "qualified organization" under Section 379C.011 of the Code. Only "qualified organizations" as defined in the Code may engage in the "right of first refusal" for this program.

A listing of those CHDOs that may be eligible for the "Right of First Refusal" is available as Attachment A. In order to engage in the "right of first refusal" on the acquisition of a property from the Land Bank, the CHDO must also have the following to be considered a "qualified organization":

- 1. Contain within its designated geographical boundaries of operation, as set forth in its application for certification filed with and approved by the City, a portion of the property that the Land Bank is offering for sale,
- 2. Built at least three single-family homes or duplexes or one multifamily residential dwelling of four or more units in compliance with all applicable building codes within the preceding two-year period of the date the property becomes available for purchase through the Land Bank and within the organization's designated geographical boundaries of operation, and

3. Built or rehabilitated housing units (within the preceding two-year period) within a one-half mile radius of the offered parcel.

Code Section 379C.011 explains the elements of the "Right of First Refusal" for "qualified organizations." The City of Dallas and Land Bank will apply the following points to this process:

- 1. Written notice will be provided to the "qualified organizations" for the offering;
- 2. The time period for "right of first refusal" will be six (6) months from the date of the deed of conveyance of the property to the Land Bank;
- 3. During this six-month period, the Land Bank may not sell the property to a qualified participating developer other than a qualified organization (If all qualified organizations eligible to exercise the right of first refusal for that property notify the Land Bank that they are declining to exercise their right of first refusal during the 6 month period or if an offer to purchase the property is not received from a qualified organization during the 6 month period, the Land Bank may sell the property to any other qualified developer at the same price that the Land Bank offered the property to the qualified organization);
- 4. After the period for the "right of first refusal" expires, the subject property will be offered to a "qualified participating developer" as defined in the Code (a "qualified participating developer" is defined as a developer who has built one or more housing units within the three-year period preceding the submission of a proposal to the Land Bank and has a development plan approved by the City for the Land Bank property);
- 5. At the discretion of the Land Bank and consistent with the City approved development plan, the subject parcel may be held for up to twelve (12) additional months by the Land Bank once an offer has been received and accepted from a "qualified organization or "qualified participating developer";
- 6. If more than one "qualified organization" expresses an interest in exercising its "right of first refusal," the organization that has designated the most geographically compact area encompassing a portion of the property shall be given priority; and
- 7. There will be no requirements for the Land Bank to give "right of first refusal" for "qualified organizations" if the subject property has reverted to the Land Bank after going through this entire process.
- 8. The "right of first refusal" applies only to properties acquired under the State Code for the Urban Land Bank Demonstration Program. There is no "right of first refusal" for properties acquired by the City or its Land Bank through other City programs or initiatives. The CHDO "right of first refusal" is subject to the "right of first refusal" to an eligible adjacent property owner as provided in Code Section 379C.0106.

City of Dallas Plan for Affordable Housing Development

Based on 2010 census data, the population of the City of Dallas has grown by 9,236 since 2000. The City of Dallas has identified high priority needs in the availability and affordability of housing. One main concern is the low rate of 44.1% for homeownership in Dallas compared to the national average of 66.9%.

In order to achieve a 50% homeownership rate goal, approximately 27,000 single-family units would have to be created. The priority for the City of Dallas is not only to create single-family homes but also to make them affordable. The definition of an affordable homeownership unit is one in which a household with income of 115% or less of area median family income can obtain financing to purchase the home.

The creation of housing for families at 80% or below of median family income is a priority for the City of Dallas and this Urban Land Bank Demonstration Program. Additionally, at least 25% of the Land Bank properties must be deed restricted for sale to households with gross household incomes not greater than 60% of the area median family income adjusted for household size; and not more than 30% of those Land Bank properties may be deed restricted for sale to household size incomes greater than 80% of the area median family income, adjusted for household size. In addition, a lease-purchase option may be used with the understanding that the purchaser must close on the house within twelve months from the date the lease-purchase begins. The tremendous need for housing in Dallas will also allow the City to take advantage of opportunities to leverage private and public funding for mixed income developments.

The City of Dallas intends to continue implementation of the Urban Land Bank Demonstration Program to produce affordable housing. Attachment D identifies the list of 2386 properties the Land Bank has referred for tax foreclosure under the FY 2003-04, FY 2004-05, FY 2005-06, FY 2006-07, FY 2007-08, FY 2008-09, FY 2009-10, FY 2010-11, FY 2011-12, FY 2012-13, FY 2013-14 and FY 2014-15 Plans. In the event any properties are removed from Attachment D, an equal number of qualified lots may be substituted. The City of Dallas intends to sell up to 200 properties in FY 2015-16 to "qualified organizations" and "qualified participating developers" for affordable housing development under this program. Subject parcels will first be offered for sale in FY 2015-16 to "qualified organizations" at a price of \$1,000.00 for the first 7,500 square feet of land plus another \$1,000.00 for each additional developable adjacent lot included in the parcel subject to budget allowances and Land Bank Board approval and to "qualified participating developers" at a price of \$5,000.00 for the first 7,500 square feet of land plus another \$5,000.00 for each additional developable adjacent lot included in the parcel plus any regulatory and contractual costs, including but not limited to environmental testing, maintenance, post foreclosure property taxes and replatting, required for the Land Bank to acquire and sell developable properties. In 2010, the Land Bank acquired 112 lots using Neighborhood Stabilization Program (NSP) funds. These lots were not acquired under the state statute and will fall under the applicable NSP rules and regulations. All properties will be deed restricted. Properties to be developed for homeownership will remain deed restricted until construction is complete and sale of the affordable unit occurs.

All parcels will be conveyed with a right of reverter so that if the "qualified participating developer" does not apply for a construction permit and close on any construction financing within the three-year period following the date of the conveyance of the property from the Land Bank to the "qualified participating developer," the property will revert to the Land Bank for subsequent resale to another "qualified participating developer" or conveyance to the taxing units who were parties to the judgment for disposition as otherwise allowed under the law. If a property is not sold within four (4) years to a "qualified organization" or a "qualified participating developer," the property will be transferred from the Land Bank to the taxing units who were parties to the judgment for disposition as otherwise allowed under the law. A property may be transferred to the taxing units before completion of the four-year period if the Land Bank determines that the property is not appropriate for residential or grocery store commercial development. The Land Bank may also sell property to a political subdivision or a nonprofit organization before completion of the four-year period.

The DHADC may permit a qualified participating developer to exchange a property purchased from the Land Bank with any other property owned by the developer if the developer agrees to construct on the other property affordable housing for low income households as provided in this plan and state law and the other property is located in a planned development incorporating the property originally purchased from the Land Bank or another location as approved by the Land Bank. The Land Bank shall adjust the Deed Restrictions under Texas Local Government Code Section 379C.010 for each of the properties exchanged by the developer under this section.

The Land Bank may sell two adjacent properties that are owned by the Land Bank to a "qualified participating developer" if at least one of the properties is appropriate for residential development and the developer agrees to replat the two adjacent properties as one property that is appropriate for residential development.

Supportive Funding

Attachment B reflects the sources and amounts for funding anticipated to be available from the City for subsidies for development of affordable housing in the City of Dallas, including money specifically available for housing developed under this program, as approved by the City Council of the City of Dallas at the time of adoption of this plan. ATTACHMENT A COMMUNITY HOUSING DEVELOPMENT ORGANIZATIONS RE-CERTIFICATION LIST FOR FY 2014-15 Updated – 7/6/15

CHDO	GEOGRAPHIC BOUNDARIES	DATE CERTIFIED
Builders of Hope CDC 7920 Elmbrook Drive, Suite 103 Dallas, Texas 75247 Office (214) 920-9850 Fax (214) 630-5155 Norman Henry, President Damon Polk, COO	West Dallas - Sylvan Avenue on the East; Trinity River on the North; IH-30 on the South; Loop 12 (Walton Walker Blvd.) on the West	12/15/1999
City Wide Community Development Corp. 3730 S. Lancaster Rd., Suite 110 Dallas, Texas 75216 Office (214) 371-0888 Fax (214) 371-0887 Sherman Roberts, President	City-wide	5/21/2007
East Dallas Community Organization 4210 Junius St., Suite 5 th Floor Dallas, Texas 75246 Office (214) 515-9779 Fax (214) 826-1966 Gerald Carlton, Chief Operating Officer Rick Guerrero, Director of Operations Jesse A. Banda, Homebuyer Consultant	City-wide	10/09/1997
South Dallas/Fair Park Innercity Community Development Corporation 4907 Spring Ave. Dallas, Texas 75210 Office (214) 915-9900 Fax (214) 915-9909 Diane Ragsdale, Managing Director	South Dallas/Fair Park including Zip Codes 75210 & 75215 and Census Tracts 27.01, 27.02, 28, 29, 35, 36, 37, 38, 39.01 & 39.02	8/17/1992
SouthFair Community Development Corporation 2610 Martin Luther King Blvd. Dallas, Texas 75215 Office (214) 421-1363 Fax (214) 421-1364 Annie Jones Evans, Executive Director	Martin Luther King Jr. Blvd. on the South; Good-Latimer on the West; Dart Green Line on the North; Robert B. Cullum Blvd. on the East	02/03/1994

ATTACHMENT B ASSISTANCE PROGRAM

City of Dallas Housing Department Anticipated FY 2015-16 Assistance Programs

The City of Dallas is required to include in its Urban Land Bank Demonstration Program Plan the sources and amounts of funding anticipated to be available from the City for development of affordable housing in Dallas, including any money specifically available for housing developed under the program, as approved by the governing body of the municipality at the time the plan is adopted. This Plan is proposed for City Council adoption on October 14, 2015.

HOME PURCHASE ASSISTANCE

Mortgage Assistance Program

FY 2013-14 Actual	\$2,100,000
FY 2014-15 Actual	\$2,100,000
FY 2015-16 Proposed	\$2,100,000

Provides deferred payment loans to low-mod-income homebuyers for down payment, closing costs and principle reduction up to \$20,000 for new construction and up to \$8,500 for existing homes. (214-670-3954)

HOUSING DEVELOPMENT ASSISTANCE

Residential Development Acquisition Loan Program

FY 2013-14 Actual	None
FY 2014-15 Actual	None
FY 2015-16 Proposed	None

Provides funds for the acquisition of property for development of housing for low-income households. (214-670-3601)

Community Housing Development Organization Program

FY 2013-14 Actual	\$1,225,000
FY 2014-15 Actual	\$1,000,000
FY 2015-16 Proposed	\$1,000,000

Provides operating assistance grants and both pre-development and development loans to nonprofit City-certified Community Housing Development Organizations (CHDOs) developing affordable housing for low-income households. Development funding may be used for property acquisition and housing acquisition, rehabilitation and/or new construction. (214-670-3601)

Community Based Development Organization Program

FY 2013-14 Actual	\$119,000
FY 2014-15 Actual	None
FY 2015-16 Proposed	None

Provides vertical construction loans to Community Based Development Organizations. (214-670-3601)

Economic Development GO Bond Program for Southern Dallas

FY 2013-14 Actual	None
FY 2014-15 Actual	None
FY 2015-16 Proposed	None

Provides funding to promote economic development in the Southern area of the City and transit oriented development throughout the City. The funds can be used for acquisition, demolition, planning, design, construction, as well as, public streets and utilities. This includes providing funding for mixed-income residential in the Southern sector or mixed-use transit oriented development throughout the City. (214-670-3633)

Housing Development Loan Program

FY 2013-14 Actual	\$1,621,189
FY 2014-15 Actual	\$1,977,078
FY 2015-16 Proposed	\$1,348,807

Provides private and non-profit organizations with loans/grants for the development of permanent supportive housing and senior housing including but not limited to pre-development costs, development costs, construction subsidies, relocation costs, demolition costs, acquisition costs, related acquisition costs and rental rehabilitation. (214-670-3601)

Dallas Housing Finance Corporation Multifamily Program

Funding subject to availability of bond proceeds

Provides financing through issuance of tax-exempt mortgage revenue bonds for new construction of multifamily housing for low- and moderate-income households. (214-671-8266)

ATTACHMENT C FY 2015-16 LAND BANK PLAN

204	Е	10TH	1720	Е	11TH	2433		52ND
401	Е	10TH	1825	Е	11TH	2436		52ND
424	W	10TH	722	W	12TH	2522		52ND
912	Е	10TH	901	W	12TH	2612		52ND
1024	Е	10TH	917	Е	12TH	2633		52ND
1027	Е	10TH	409	Е	12TH	2641		52ND
1102	Е	10TH	911		18TH	2705		52ND
1124	Е	10TH	2714		1ST	2727		52ND
1214	Е	10TH	4216		1ST	2630		52ND
1221	Е	10TH	4208		1ST	2746		52ND
1300	Е	10TH	4210		1ST	618	Е	5TH
1308	Е	10TH	4224		1ST	817	Е	6TH
1107	Е	10TH	4226		1ST	918	W	7TH
1031	Е	11TH	2304		2ND	115	W	8TH
1823	Е	11TH	4230		2ND	406	Е	8TH
2410	Е	11TH	5366		2ND	513	Е	8TH
1125	Е	11TH	2008		3RD	521	Е	8TH
1624	Е	11TH	2436		51ST	1922	Е	8TH
1700	Е	11TH	2506		51ST	1930	Е	8TH
1716	Е	11TH	2611		51ST	2934	W	9TH
110	S	ACRES	2847		ALABAMA	3036		ALASKA
111	Ν	ACRES	2900		ALABAMA	3123		ALASKA
116	Ν	ACRES	2919		ALABAMA	403		ALBRIGHT
230	S	ACRES	2926		ALABAMA	405		ALBRIGHT
350	Ν	ACRES	2935		ALABAMA	410		ALBRIGHT
1439		ADELAIDE	2939		ALABAMA	414		ALBRIGHT
1535		ADELAIDE	3014		ALABAMA	415		ALBRIGHT
1818		ADELAIDE	3038		ALABAMA	421		ALCALDE
3907		AGNES	3042		ALABAMA	2902		ALEX
4002		AGNES	3102		ALABAMA	2907		ALEX
2210		AKRON ST	2541		ALAMAIN	2911		ALEX
1823		ALABAMA	2715		ALAMAIN	2914		ALEX
2119		ALABAMA	2723		ALAMAIN	2927		ALEX
2200		ALABAMA	2739		ALAMAIN	2055		ALHAMBRA
2206		ALABAMA	2747		ALAMAIN	1010		ALLEN
2210		ALABAMA	1514		ALASKA	4004		ALSBURY
2214		ALABAMA	1631		ALASKA	13		ALTO GARDEN
2218		ALABAMA	1706		ALASKA	1325		AMOS
2222		ALABAMA	2006		ALASKA	1333		AMOS
2226		ALABAMA	2402		ALASKA	1340		AMOS
2404		ALABAMA	2720		ALASKA	2212		ANDERSON
2412		ALABAMA	2730		ALASKA	2223		ANDERSON
2423		ALABAMA	2814		ALASKA	2227		ANDERSON
2705		ALABAMA	2914		ALASKA	2229		ANDERSON
2722		ALABAMA	2927		ALASKA	2234		ANDERSON

2831		ALABAMA	2931	ALASKA	2239	ANDERSON
2835		ALABAMA	2946	ALASKA	2241	ANDERSON
2243		ANDERSON	3922	ARANSAS	3208	ATLANTA
2251		ANDERSON	4114	ARANSAS	3619	ATLANTA
2302		ANDERSON	2111	ARDEN RD	3905	ATLANTA
2402		ANDERSON	2117	AREBA	3942	ATLANTA
2414		ANDERSON	1711	ARIZONA	3938	ATLANTA
2600		ANDERSON	1918	ARIZONA	3943	ATLANTA
2629		ANDERSON	2021	ARIZONA	1833	ATLAS
2710		ANDERSON	2201	ARIZONA	5141	AUDREY
2715		ANDERSON	2209	ARIZONA	5301	AUDREY
1815		ANGELINA	2221	ARIZONA	1906	AUTUMN MEADOW
1955		ANGELINA	2227	ARIZONA	3912	AVANT
2017		ANGELINA	2420	ARIZONA	407	AVE A
2024		ANGELINA	2430	ARIZONA	409	AVE A
2037		ANGELINA	2606	ARIZONA	415	AVE A
2914		ANGELINA	2609	ARIZONA	1619	AVE B
9414		ANGELUS	2610	ARIZONA	1703	AVE B
9422		ANGELUS	2618	ARIZONA	1710	AVE B
9430		ANGELUS	2642	ARIZONA	1727	AVE B
713		ANGUS	2716	ARIZONA	1731	AVE B
717		ANGUS	2814	ARIZONA	1	AVE D
1503	Е	ANN ARBOR	2839	ARIZONA	423	AVE E
1514	Е	ANN ARBOR	2914	ARIZONA	426	AVE E
1522	Е	ANN ARBOR	3018	ARIZONA	444	AVE E
1719	Е	ANN ARBOR	3031	ARIZONA	319	AVE F
1955	Е	ANN ARBOR	3035	ARIZONA	351	AVE F
1961	Е	ANN ARBOR	3047	ARIZONA	ARIZONA 418	
1965	Е	ANN ARBOR	3328	ARIZONA	323	AVE G
2107	Е	ANN ARBOR	8218	ARLENE	327	AVE G
2143	Е	ANN ARBOR	5511	ARLINGTON PARK	419	AVE H
2207	Е	ANN ARBOR	3732	ARMOR	516	AVE H
2211	Е	ANN ARBOR	3734	ARMOR	402	AVE J
2215	Е	ANN ARBOR	3736	ARMOR	403	AVE J
2219	Е	ANN ARBOR	3738	ARMOR	405	AVE L
2251	Е	ANN ARBOR	3742	ARMOR	410	AVE L
2323	Е	ANN ARBOR	5	ARMY	419	AVE L
2407	Е	ANN ARBOR	20	ARMY	3962	AVOCADO
2504	Е	ANN ARBOR	21	ARMY	4202	AZTEC
2516	Е	ANN ARBOR	22	ARMY	4208	AZTEC
2723	Е	ANN ARBOR	23	ARMY	4212	AZTEC
2773	Е	ANN ARBOR	1614	ARROW	4249	AZTEC
654		ANNAROSE	4504	ASH	4306	AZTEC
710		ANNAROSE	4526	ASH	4311	AZTEC
2111		ANNEX	5407	ASH	4118	BABCOCK

FY 2015-16 Urban Land Bank Demonstration Program Plan – Page 15

000			0566			1205		
803		APACHE	9566		ASH CREEK	1305		BADEN
3725		ARANSAS	1		ASHWOOD	1315		BADEN
3814		ARANSAS	2		ASHWOOD	1322		BADEN
3826		ARANSAS	600		ASPENDALE	1330		BADEN
1336		BADEN	1121		BAYONNE	3712		BEDFORD
118	S	BAGLEY	1836		BAYSIDE	5238		BEEMAN
400	Ν	BAGLEY	1847		BAYSIDE	1100	S	BELTLINE
403	Ν	BAGLEY	2019		BAYSIDE	3200	S	BELTLINE
1042	Ν	BAGLEY	605	S	BEACON	4231	S	BELTLINE
4019		BAKER	3313		BEALL	4233	S	BELTLINE
3916		BALCH	3326		BEALL	2058		BEN HUR
3914		BALCH DR	3327		BEALL	2065		BEN HUR
4503		BALDWIN	3330		BEALL	2070		BEN HUR
4727		BALDWIN	3322		BEALL	2122		BEN HUR
4731		BALDWIN	8119		BEARDEN	2158		BEN HUR
4811		BALDWIN	3023		BEAUCHAMP	2164		BEN HUR
4819		BALDWIN	3066		BEAUCHAMP	2176		BEN HUR
4819		BALDWIN	3300		BEAUCHAMP	2182		BEN HUR
4806		BALDWIN	3302		BEAUCHAMP	2222		BEN HUR
4161		BALL	3421		BEAUCHAMP	7041		BENNING
4134		BALL	1534		BEAUFORD	2726		BENROCK
710		BANK	1553		BEAUFORD	2730		BENROCK
1114		BANK	1577		BEAUFORD	2731		BENROCK
1419		BANK	1643		BEAUFORD	2806		BENROCK
1430		BANK	1737		BEAUFORD	2807		BENROCK
1430					BEAUFORD			
		BANK	1739			2815		BENROCK
1515		BANK	1819		BEAUFORD	2823		BENROCK
1516		BANK	1821		BEAUFORD	2830		BENROCK
71		BANKS	12402		BEAUFORD	2906		BENROCK
78		BANKS	1409		BEAUMONT	2907		BENROCK
140		BANKS	707	N	BECKLEY	2918		BENROCK
145		BANKS	719	N	BECKLEY	2934		BENROCK
1615		BANNOCK	735	N	BECKLEY	2938		BENROCK
1635		BANNOCK	828	N	BECKLEY	2946		BENROCK
1641		BANNOCK	918	S	BECKLEY	2947		BENROCK
1625		BANNOCK	1512	S	BECKLEY	2954		BENROCK
1710		BANNOCK	2938	S	BECKLEY	2955		BENROCK
5135		BARBER	3042	S	BECKLEY	2963		BENROCK
5213		BARBER	3206	S	BECKLEY	2962		BENROCK
2619		BARLOW	3302	S	BECKLEY	9350		BERMUDA
2623		BARLOW	912	S	BECKLEY	3401		BERNAL
2709		BARLOW	8924		BECKLEYCREST	3427		BERNAL
2717		BARLOW	9116		BECKLEYCREST	5518		BERNAL
3301		BARNARD	9421		BECKLEYCREST	5704		BERNAL
5500		BARREE	9224		BECKLEYVIEW	5708		BERNAL
5634		BARREE	9228		BECKLEYVIEW	5726		BERNAL
5734		BARREE	9228		BECKLEYVIEW	3439		BERNAL

1449	BARRY	9421	BECKLEYCREST	5726		BERNAL
805	BAYONNE	9224	BECKLEYVIEW	3614		BERTRAND
811	BAYONNE	9228	BECKLEYVIEW	3723		BERTRAND
818	BAYONNE	9228	BECKLEYVIEW	4306		BERTRAND
916	BAYONNE	209	BECKLEYWOOD	2026		BERWICK
1115	BAYONNE	336	BECKLEYWOOD	534		BETHPAGE
2026	BERWICK	4002	BIGLOW	5635		BON AIR
534	BETHPAGE	4006	BIGLOW	5643		BON AIR
630	BETHPAGE	4151	BIGLOW	5647		BON AIR
634	BETHPAGE	4155	BIGLOW	5663		BON AIR
707	BETHPAGE	4159	BIGLOW	5707		BON AIR
714	BETHPAGE	4175	BIGLOW	5711		BON AIR
2210	BETHURUM	4207	BIGLOW	5714		BON AIR
2214	BETHURUM	4214	BIGLOW	5731		BON AIR
2216	BETHURUM	4218	BIGLOW	5735		BON AIR
2302	BETHURUM	4231	BIGLOW	5739		BON AIR
2311	BETHURUM	4019	BIGLOW	1240	Ν	BOND
2316	BETHURUM	3126	BILL HARROD	1252	Ν	BOND
2743	BETHURUM	2615	BIRDSONG	315		BONNIE VIEW
845	BETTERTON	2401	BIRMINGHAM	327		BONNIE VIEW
900	BETTERTON	2408	BIRMINGHAM	332		BONNIE VIEW
903	BETTERTON	2501	BIRMINGHAM	345		BONNIE VIEW
1015	BETTERTON	2521	BIRMINGHAM	349		BONNIE VIEW
1101	BETTERTON	2700	BIRMINGHAM	405		BONNIE VIEW
1105	BETTERTON	2825	BIRMINGHAM	417		BONNIE VIEW
1112	BETTERTON	2901	BIRMINGHAM	426		BONNIE VIEW
1131	BETTERTON	2909	BIRMINGHAM	431		BONNIE VIEW
1139	BETTERTON	2931	BIRMINGHAM	434		BONNIE VIEW
5414	BEXAR	3020	BIRMINGHAM	440		BONNIE VIEW
6004	BEXAR	3021	BIRMINGHAM	1529		BONNIE VIEW
6018	BEXAR	3025	BIRMINGHAM	2202		BONNIE VIEW
6022	BEXAR	3034	BIRMINGHAM	2210		BONNIE VIEW
6520	BEXAR	3118	BIRMINGHAM	2214		BONNIE VIEW
6526	BEXAR	3119	BIRMINGHAM	2304		BONNIE VIEW
6702	BEXAR	3725	BLACK OAK	2538		BONNIE VIEW
6812	BEXAR	1210	BLISS	3704		BONNIE VIEW
6812	BEXAR	1214	BLISS	3815		BONNIE VIEW
6915	BEXAR	1218	BLISS	3921		BONNIE VIEW
6919	BEXAR	1222	BLISS	4114		BONNIE VIEW
7011	BEXAR	1308	BLISS	4310		BONNIE VIEW
7013	BEXAR	1314	BLISS	4431		BONNIE VIEW
1518	BICKERS	1318	BLISS	5261		BONNIE VIEW
1711	BICKERS	1022	BLUEBERRY	5603		BONNIE VIEW
1719	BICKERS	9025	BLUECREST	3508		BOOKER
1823	BICKERS	9211	BLUECREST	3515		BOOKER
1910	BICKERS	5868	BLUFFMAN	3516		BOOKER
1930	BICKERS	6002	BLUNTER	3339		BORGER

3423		BICKERS	6006		BLUNTER	3426		BORGER
3634		BICKERS	6007		BLUNTER	3434		BORGER
3638		BICKERS	6014		BLUNTER	3603		BORGER
3642		BICKERS	400		BOBBIE	1219		BOSWELL
3702		BICKERS	402		BOBBIE	1220		BOSWELL
3706		BICKERS	416		BOBBIE	1222		BOSWELL
3724		BICKERS	417		BOBBIE	6623		BOULDER
3317		BIGLOW	8329		BOHANNON	2020		BOURBON
5011		BOURQUIN	2914		BRITTON	7545		BUFORD
5104		BOURQUIN	2914		BRITTON	709		BUICK
5140		BOURQUIN	1031		BROADVIEW	115		BUNCHE
5144		BOURQUIN	1116		BROCK	125		BUNCHE
5213		BOURQUIN	1120		BROCK	126		BUNCHE
5415		BOURQUIN	1121		BROCK	224		BUNCHE
5424		BOURQUIN	1123		BROCK	2606		BURGER
4711		BOWLING	4923		BRONX	2610		BURGER
4828		BOXWOOD	1519		BROOKHAVEN	2626		BURGER
2710		BOYNTON	2119		BROOKHAVEN	2818		BURGER
2718		BOYNTON	2627	W	BROOKLYN	2711		BURGER
1044		BRADFIELD	2858	W	BROOKLYN	1004		BURLINGTON
4507		BRADSHAW	823		BROOKWOOD	1515		BURLINGTON
3216		BRANDON	912		BROOKWOOD	2310		BURLINGTON
4814		BRASHEAR	917		BROOKWOOD	4516		BURMA
4818		BRASHEAR	923		BROOKWOOD	4532		BURMA
4822		BRASHEAR	929		BROOKWOOD	4536		BURMA
4930		BRASHEAR	936		BROOKWOOD	4540		BURMA
4826		BRASHEAR	2007		BROWDER	4628		BURMA
4827		BRASHEAR	2009		BROWDER	4635		BURMA
1429		BRIAR CLIFF	408	Е	BROWNLEE	4640		BURMA
1544		BRIAR CLIFF	515	Е	BROWNLEE	4704		BURMA
414		BRIDGES	7720		BROWNSVILLE	4726		BURMA
6816		BRIERFIELD	7721		BROWNSVILLE	4741		BURMA
7005		BRIERFIELD	7724		BROWNSVILLE	4744		BURMA
2814		BRIGHAM	7727		BROWNSVILLE	4745		BURMA
2908		BRIGHAM	7732		BROWNSVILLE	4815		BURMA
2916		BRIGHAM	7735		BROWNSVILLE	4830		BURNSIDE
2920		BRIGHAM	7743		BROWNSVILLE	4914		BURNSIDE
2708		BRIGHAM	7807		BROWNSVILLE	5114		BURNSIDE
2807		BRIGHAM	7808		BROWNSVILLE	5154		BURNSIDE
2838		BRIGHAM	7820		BROWNSVILLE	555		BURRELL
2924		BRIGHAM	9529		BROWNWOOD	561	W	BURRELL
2736		BRIGHAM	4015		BRUNDRETTE	9800		C F HAWN
700	s	BRIGHTON	4018		BRUNDRETTE	10100		C F HAWN
1137	s	BRIGHTON	4022		BRUNDRETTE	13800		C F HAWN
8823	-	BRILEY	254	Ν	BRYAN CIR	14000		C F HAWN
2020		······································	201					· · · · · · · ·

2330	BRITTON	202	N	BRYAN CIR	6010	C F HAWN
2416	BRITTON	248	N	BRYAN PL	4510	C.L. VEASEY
2519	BRITTON	250	N	BRYAN WAY	4710	C.L. VEASEY
2526	BRITTON	9999	N	BUCKNER	2419	CADILLAC
2620	BRITTON	2199		BUCKSKIN CIR	2422	CADILLAC
2631	BRITTON	2313		BUDD	1521	CALDWELL
2633	BRITTON	2418		BUDD	1530	CALDWELL
2715	BRITTON	2422		BUDD	1536	CALDWELL
2822	BRITTON	15319		BUDEUDY	1542	CALDWELL
2903	BRITTON	15323		BUDEUDY	1554	CALDWELL
1613	CALDWELL	4235		CANAL	2617	CARPENTER
1615	CALDWELL	4317		CANAL	2621	CARPENTER
1618	CALDWELL	4317		CANAL	2633	CARPENTER
1614	CALDWELL	4313		CANAL	2000	CARPENTER
1534	CALDWELL			CANAL	2707	CARPENTER
		4419				
1425		4511		CANAL	3006	
1423	CALDWELL	4611		CANAL	3711	CARPENTER
3332	CALHOUN	4615		CANAL	3715	CARPENTER
3431	CALHOUN	2840		CANARY	3801	CARPENTER
3502	CALHOUN	1829	_	CANELO	4006	CARPENTER
3506	CALHOUN	213	Е	CANTY	4211	CARPENTER
9725	CALLE DEL ORO	1614		CANYON	4226	CARPENTER
1920	CALYPSO	2012		CANYON	2800	CARTER
2008	CALYPSO	2016		CANYON	2806	CARTER
2020	CALYPSO	7724		CARBONDALE	2818	CARTER
2038	CALYPSO	7728		CARBONDALE	5807	CARY
2058	CALYPSO	7824		CARBONDALE	5815	CARY
2612	CAMEL	8110		CARBONDALE	5817	CARY
2627	CAMEL	8450		CARBONDALE	413	CASCADA
2630	CAMEL	7816		CARBONDALE	10534	CASTLEROCK
2631	CAMEL	7832		CARBONDALE	3706	CAUTHORN
2634	CAMEL	4201		CARDINAL	3824	CAUTHORN
2706	CAMEL	4205		CARDINAL	3907	CAUTHORN
2708	CAMEL	4221		CARDINAL	3614	CAUTHORN
2710	CAMEL	4229		CARDINAL	3718	CAUTHORN
2732	CAMEL	4310		CARDINAL	2229	CEDAR CREST
2736	CAMEL	4410		CARDINAL	2237	CEDAR CREST
2741	CAMEL	4309		CARDINAL	2322	CEDAR CREST
2743	CAMEL	3201		CARL	2536	CEDAR CREST
2510	CAMEL	3709		CARL	2536	CEDAR CREST
2611	CAMEL	3802		CARL	3303	CEDAR LAKE
6218	CANAAN	4214		CARL	1421	CEDAR OAKS
1505	CANADA	4230		CARL	1427	CEDAR OAKS
1902	CANADA	4231		CARL	5405	CEDAR RIDGE
3018	CANADA	4245		CARL	4571	CEDARDALE

3511	CANADA	5800	CARLTON GARRETT	4736		CEDARDALE
3523	CANADA	5814	CARLTON GARRETT	4820		CEDARDALE
3845	CANADA	5902	CARLTON	3711	s	CENTRAL
3931	CANADA	5908	GARRETT CARLTON	3713	S	CENTRAL
			GARRETT CARLTON		_	
4023	CANADA	5914	GARRETT CARLTON	3717	S	CENTRAL
4643	CANADA	6200	GARRETT	3741	S	CENTRAL
3837	CANADA	6205	CARLTON GARRETT	7615	S	CENTRAL EXPY
4425	CANADA	6207	CARLTON GARRETT	2103		CHALK HILL
4429	CANADA	6212	CARLTON GARRETT	2123		CHALK HILL
4443	CANADA	6306	CARLTON GARRETT	2623		CHALK HILL
4007	CANAL	6307	CARLTON GARRETT	2		CHAMBLIN
4233	CANAL	6310	CARLTON GARRETT	2711		CHARBA
1204	CHARLOTTE	3610	CHICAGO	1204		CLAUDE
1205	CHARLOTTE	2818	CHICAGO	1209		CLAUDE
1302	CHARLOTTE	2902	CHICAGO	1222		CLAUDE
1332	CHARLOTTE	2797	CHIESA RD	1229		CLAUDE
5910	CHELSEA	3314	CHIHUAHUA	1432		CLAUDIA
5918	CHELSEA	3400	CHIHUAHUA	810		CLEARFIELD
5922	CHELSEA	3429	CHIHUAHUA	944		CLEARFIELD
5934	CHELSEA	3438	CHIHUAHUA	2563		CLEARVIEW
5935	CHELSEA	3502	CHIHUAHUA	401		CLEAVES
5941	CHELSEA	3407	CHIHUAHUA	419		CLEAVES
5945	CHELSEA	2709	CHILDS	437		CLEAVES
6003	CHELSEA	5308	CHIPPEWA	438		CLEAVES
6006	CHELSEA	2723	CHOICE	439		CLEAVES
4346	CHERBOURG	2402	CHRYSLER	447		CLEAVES
4514	CHERBOURG	2411	CHRYSLER	2705		CLEVELAND
4525	CHERBOURG	2415	CHRYSLER	2814		CLEVELAND
4535	CHERBOURG	2518	CHRYSLER	2818		CLEVELAND
4549	CHERBOURG	1027	CHURCH	3216		CLEVELAND
4608	CHERBOURG	1028	CHURCH	3512		CLEVELAND
4612	CHERBOURG	1030	CHURCH	3512		CLEVELAND
4627	CHERBOURG	1033	CHURCH	3642		CLEVELAND
4636	CHERBOURG	1103	CHURCH	4100		CLEVELAND
4639	CHERBOURG	1109	CHURCH	4521		CLEVELAND
4643	CHERBOURG	1124	CHURCH	222	S	CLIFF
4647	CHERBOURG	1136	CHURCH	612	Ν	CLIFF
4515	CHERBOURG	1403	CHURCH	616	Ν	CLIFF
4545	CHERBOURG	1410	CHURCH	715	Ν	CLIFF
4561	CHERBOURG	1415	CHURCH	510	S	CLINTON

4611		CHERBOURG	4322		CICERO	818	S	CLINTON
4534		CHERBOURG	9		CIRCLEWOOD	1521	Ν	CLINTON
4538		CHERBOURG	9538		CIRCLEWOOD	2036		CLOUDCROFT
4640		CHERBOURG	3220		CLAIBOURNE	7339		CLOVERGLEN
238	Е	CHERRY POINT	3222		CLAIBOURNE	2974		CLOVIS
307	Е	CHERRY POINT	2612		CLARENCE	2987		CLOVIS
315	Е	CHERRY POINT	2616		CLARENCE	5525		CLUB CREST
323	Е	CHERRY POINT	2630		CLARENCE	2203		CLYMER
331	Е	CHERRY POINT	2704		CLARENCE	2407		CLYMER
339	Е	CHERRY POINT	2737		CLARENCE	2411		CLYMER
2659		CHERRY VALLEY	911	W	CLARENDON	2607		CLYMER
2919		CHERRY VALLEY	915	W	CLARENDON	3306		CLYMER
425		CHEYENNE	1316	Е	CLARENDON	3310		CLYMER
1335		CHEYENNE	1403	Е	CLARENDON	24		COLDBROOK
1933		CHEYENNE	914		CLAUDE	28		COLDBROOK
1939		CHEYENNE	1009		CLAUDE	2247		COLDBROOK
3102		CHICAGO	1102		CLAUDE	1216		COLEMAN
3222		CHICAGO	1104		CLAUDE	1220		COLEMAN
3338		CHICAGO	1201		CLAUDE	1307		COLEMAN
1314		COLEMAN	1208		COMANCHE	4005		COPELAND
6917		COLESHIRE	1209		COMANCHE	4104		COPELAND
4505		COLLINS	1212		COMANCHE	4114		COPELAND
4611		COLLINS	1213		COMANCHE	4210		COPELAND
4818		COLLINS	1216		COMANCHE	4302		COPELAND
4904		COLLINS	1202		COMPTON	4322		COPELAND
2815		COLONIAL	1311		COMPTON	4322		COPELAND
3600		COLONIAL	1315		COMPTON	4323		COPELAND
3613		COLONIAL	1316		COMPTON	4326		COPELAND
3717		COLONIAL	1325		COMPTON	4335		COPELAND
4522		COLONIAL	1228		COMPTON	224	S	CORINTH
4600		COLONIAL	1123		COMPTON	611	S	CORINTH
4902		COLONIAL	1522		COMPTON	615	S	CORINTH
4904		COLONIAL	7506		CONCORD	621	S	CORINTH
4919		COLONIAL	1		CONCORDIA	800	S	CORINTH
5003		COLONIAL	2403		CONKLIN	1331		CORINTH
5012		COLONIAL	2409		CONKLIN	1630		CORINTH
5019		COLONIAL	2411		CONKLIN	1910		CORINTH
5031		COLONIAL	2614		CONKLIN	1912		CORINTH
5218		COLONIAL	1612		CONNER	7440		CORONADO
5323		COLONIAL	2046		COOL MIST	3341		CORONET
3504		COLONIAL	2058		COOL MIST	4515		CORREGIDOR
3627		COLONIAL	2140		COOL MIST	4516		CORREGIDOR
3820		COLONIAL	2147		COOL MIST	4519		CORREGIDOR
3830		COLONIAL	2157		COOL MIST	4520		CORREGIDOR
3815		COLONIAL	2170		COOL MIST	4523		CORREGIDOR

4114		COLONIAL	2191	COOL MIST	4524		CORREGIDOR
4224		COLONIAL	2200	COOL MIST	4525		CORREGIDOR
4317		COLONIAL	2247	COOL MIST	4538		CORREGIDOR
4318		COLONIAL	2364	COOL MIST	4552		CORREGIDOR
4422		COLONIAL	3906	COOLIDGE	4553		CORREGIDOR
4810		COLONIAL	3907	COOLIDGE	4556		CORREGIDOR
4811		COLONIAL	3922	COOLIDGE	4559		CORREGIDOR
5007		COLONIAL	3938	COOLIDGE	4603		CORREGIDOR
5102		COLONIAL	3942	COOLIDGE	4604		CORREGIDOR
5318		COLONIAL	2704	COOMBS	4607		CORREGIDOR
202	Ν	COLSON	2708	COOMBS	4623		CORREGIDOR
3020		COLUMBINE	2712	COOMBS	4627		CORREGIDOR
3034		COLUMBINE	2716	COOMBS	4631		CORREGIDOR
3040		COLUMBINE	2702	COOMBSVILLE	4639		CORREGIDOR
3048		COLUMBINE	1817	COOPER	4643		CORREGIDOR
1100		COMAL	2210	COOPER	4644		CORREGIDOR
1102		COMAL	2216	COOPER	4647		CORREGIDOR
1102		COMAL	3714	COPELAND	4648		CORREGIDOR
1110		COMAL	3807	COPELAND	4539		CORREGIDOR
1204		COMANCHE	3918	COPELAND	4543		CORREGIDOR
1205		COMANCHE	4003	COPELAND	4551		CORREGIDOR
4520		CORREGIDOR	9643	CROWNFIELD	2610		DATHE
4538		CORREGIDOR	9649	CROWNFIELD	2611		DATHE
4540		CORREGIDOR	4303	CROZIER	2238		DATHE
4628		CORREGIDOR	4524	CROZIER	2705		DATHE
4632		CORREGIDOR	4934	CROZIER	2810		DATHE
4636		CORREGIDOR	3907	CROZIER	2838		DATHE
4640		CORREGIDOR	3919	CROZIER	2814		DAWSON
10436		CORY	4930	CROZIER	2822		DAWSON
8926		COTTONVALLEY	2613	CRYSTAL	3804		DE MAGGIO
9008		COTTONVALLEY	601	CUMBERLAND	3806		DE MAGGIO
2718		COUNCIL	115	CUNEY	3811		DE MAGGIO
2710		COUNCIL	119	CUNEY	3900		DE MAGGIO
2731		COUNCIL	2018	CUSTER	1611		DEAN
2723		COUNCIL	2123	CUSTER	202		DEBRA
2729		COUNCIL	2127	CUSTER	203		DEBRA
800		COUNTRY CLUB PL	2130	CUSTER	7		DEEP GREEN
816		COUNTRY CLUB PL	2202	CUSTER	3506		DEL REY
4827		COWAN AVE	2214	CUSTER	3534		DEL REY
2518		CRADDOCK	2503	CUSTER	3811		DELHI
3615		CRANE	2511	CUSTER	3922		DELHI
3623		CRANE	2519	CUSTER	2510		DELL VIEW
3629		CRANE	2543	CUSTER	6283		DENHAM CIR
3639		CRANE	2623	CUSTER	100	S	DENLEY
3716		CRANE	2656	CUSTER	336	Ν	DENLEY

1		CRANFILL	1317	DACKI	419	Ν	DENLEY
4419		CRANFILL	3231	DAHLIA	421	Ν	DENLEY
4508		CRANFILL	917	DALE	425	Ν	DENLEY
4517		CRANFILL	22	DALVIEW	427	Ν	DENLEY
4525		CRANFILL	1250	DALVIEW	505	Ν	DENLEY
800	Ν	CRAWFORD	1254	DALVIEW	507	Ν	DENLEY
8471		CREEKWOOD	1258	DALVIEW	527	Ν	DENLEY
3835		CREPE MYRTLE	1307	DALVIEW	603	Ν	DENLEY
2523		CREST	1315	DALVIEW	632	Ν	DENLEY
502		CRETE	1319	DALVIEW	635	S	DENLEY
1		CRIMNSON	1428	DALVIEW	1356	S	DENLEY
3670		CRIPPLE CREEK	1435	DALVIEW	1410	S	DENLEY
2311		CROSS	353	DANIELDALE	1414	S	DENLEY
2710		CROSS	365	DANIELDALE	1438	S	DENLEY
2715		CROSS	431	DANIELDALE	1732	S	DENLEY
2719		CROSS	803	DANIELDALE	2416	S	DENLEY
2725		CROSS	1636	DANUBE DR	2719	S	DENLEY
2404		CROSSMAN	3634	DARIEN	2907	S	DENLEY
2415		CROSSMAN	4027	DARIEN	3011	S	DENLEY
2603		CROSSMAN	2225	DATHE	3910	S	DENLEY
2615		CROSSMAN	2241	DATHE	4011	S	DENLEY
3105		CROSSMAN	2403	DATHE	4019	S	DENLEY
3438		CROSSMAN	2411	DATHE	4021	S	DENLEY
4030	S	DENLEY	2716	DORRIS	2523		DYSON
4502	S	DENLEY	2718	DORRIS	2311		DYSON
4506	S	DENLEY	2825	DORRIS	2218		DYSON
4515	S	DENLEY	2901	DORRIS	812		EADS
4631	S	DENLEY	2902	DORRIS	816		EADS
4718	S	DENLEY	2909	DORRIS	818		EADS
2104		DENMARK	2914	DORRIS	2937		EAGLE
2116		DENMARK	2930	DORRIS	2941		EAGLE
2122		DENMARK	2931	DORRIS	2961		EAGLE
2171		DENMARK	3006	DORRIS	4309		EAST GRAND
2317		DENMARK	220	DOWDY FERRY	4729		EAST SIDE
1831		DENNISON	512	DOWDY FERRY	4932		EAST SIDE
1966		DENNISON	708	DOWDY FERRY	2724		EASTER
1822		DENNISON	710	DOWDY FERRY	2806		EASTER
1954		DENNISON	1344	DOWDY FERRY	4114		EASTER
2029		DENNISON	1723	DOWDY FERRY	4150		EASTER
1		DEPAUL AVE	2028	DOWDY FERRY	4162		EASTER
3322		DETONTE	2111	DOWDY FERRY	4166		EASTER
3330		DETONTE	1418	DOYLE AVE	4204		EASTER
3911		DIAMOND	1506	DOYLE AVE	4218		EASTER
3919		DIAMOND	1507	DOYLE AVE	4219		EASTER
4000		DIAMOND	1521	DOYLE AVE	4234		EASTER

1303		DICEMAN	1526		DOYLE	4246		EASTER
1418		DICEMAN	1530		DOYLE	1915		EBBTIDE
1424		DICEMAN	1111		DRAGON	2106		EBBTIDE
1429		DICEMAN	1726		DRISKELL	4930		ECHO
1125		DICEMAN	11570		DRUMMOND	4935		ECHO
3714		DILDOCK	319		DU BOIS	5018		ECHO
3521		DIXON	407		DU BOIS	5027		ECHO
3707		DIXON	523		DU BOIS	5107		ECHO
7830		DOAK	2031		DUDLEY	2054		ECHO LAKE
1026		DODD	810		DULUTH	2147		ECHO LAKE
4701		DOLPHIN	1110		DULUTH	2170		ECHO LAKE
4705		DOLPHIN	1826		DULUTH	2182		ECHO LAKE
4709		DOLPHIN	1910		DULUTH	2188		ECHO LAKE
4714		DOLPHIN	1915		DULUTH	2194		ECHO LAKE
4827		DOLPHIN	1926		DULUTH	2204		ECHO LAKE
2847		DON	3512		DUNBAR	2217		ECHO LAKE
2935		DON	8529		DUNLAP	2323		ECHO LAKE
2939		DON	8730		DUNLAP	2050		EDD
2623		DONALD	2613		DURHAM	2058		EDD
2627		DONALD	2626		DURHAM	2111		EDD
2712		DONALD	2628		DURHAM	2147		EDD
2716		DONALD	706	Ν	DWIGHT	2341		EDD
8943		DONNYBROOK	1024		DWIGHT	2341		EDD
11626		DORCHESTER	2334	Ν	DYSON	2347		EDD
2608		DORRIS	2400		DYSON	3041		EDD
9999		EDD	659		ELSBERRY	2015	S	EWING
1222		EDGEFIELD	726		ELSBETH	2315	S	EWING
317		EDGEMONT	653		ELSTON	2324	S	EWING
914		EDGEMONT	711		ELSTON	2505	S	EWING
1316	S	EDGEMONT	3012		ELVA	2617	S	EWING
1322		EDGEMONT	3108		ELVA	2625	S	EWING
1421		EDGEMONT	3110		ELVA	2702	S	EWING
1627		EDGEMONT	3202		ELVA	2704	S	EWING
3117		EDGEWOOD	522		ELWAYNE	2731	S	EWING
3410		EDGEWOOD	548		ELWAYNE	4407	S	EWING
3502		EDGEWOOD	610		ELWAYNE	1318		EXETER
2829		EISENHOWER	631		ELWAYNE	1346		EXETER
3203		EISENHOWER	650		ELWAYNE	1349		EXETER
3000		EL BENITO	659		ELWAYNE	1414		EXETER
3506		EL BENITO	706		ELWAYNE	1423		EXETER
14		EL SOL ST	734		ELWAYNE	1502		EXETER
2961		EL TOVAR	746		ELWAYNE	1550		EXETER
2969		EL TOVAR	747		ELWAYNE	2322		EXETER
2973		EL TOVAR	770		ELWAYNE	2522		EXETER
6413		ELAM	759		EMBERWOOD	2538		EXETER
						 	_	

6419		ELAM	547		EMBREY	2626		EXETER
6520		ELAM	559		EMBREY	2631		EXETER
8300		ELAM	1303		EMILY	2743		EXETER
8314		ELAM	8400		ENDICOTT	2615		EXETER
4311		ELECTRA	1307		ENGLEWOOD	2327		EXETER
623		ELI	2720	S	ERVAY ST	2726		EXLINE
33200		ELIHU	4021		ESMALDA	2730		EXLINE
1400		ELK CREEK	4048		ESMALDA	2734		EXLINE
1410		ELK CREEK	4107		ESMALDA	2735		EXLINE
1425		ELK CREEK	6519		ETHEL	2510		EXLINE
1507		ELK CREEK	1735		EUGENE	2514		EXLINE
730		ELKHART	1743		EUGENE	2534		EXLINE
619		ELLA	2226		EUGENE	2535		EXLINE
638		ELLA	2228		EUGENE	2540		EXLINE
738		ELLA	2235		EUGENE	2722		EXLINE
746		ELLA	2306		EUGENE	2731		EXLINE
1207		ELLENWOOD	6120		EVERGLADE	2515		EXLINE
915		ELMDALE	6300		EVERGLADE	2650		EXLINE
107		ELMORE	604	Ν	EWING	526		EZEKIAL
231	Е	ELMORE	1202	S	EWING	540		EZEKIAL
338	W	ELMORE	1204	S	EWING	610		EZEKIAL
1507	Е	ELMORE	1214	S	EWING	618		EZEKIAL
1542	Е	ELMORE	1216	S	EWING	722		EZEKIAL
1618	Е	ELMORE	1226	S	EWING	731		EZEKIAL
1622	Е	ELMORE	1631	S	EWING	734		EZEKIAL
1743	Е	ELMORE	1818	S	EWING	746		EZEKIAL
1711	W	ELMWOOD	1827	S	EWING	747		EZEKIAL
750		EZEKIAL	2722		FATIMA	4011		FINIS
754		EZEKIAL	2723		FATIMA	2402		FINKLEA
7817		FAIRPORT	2724		FATIMA	2406		FINKLEA
7909		FAIRPORT	2737		FATIMA	2410		FINKLEA
8123		FAIRPORT	2315		FATIMA	2414		FINKLEA
5903		FAIRWAY	2403		FATIMA	2418		FINKLEA
5306		FANNIE	521		FAULK	2430		FINKLEA
5406		FANNIE	531		FAULK	4500		FIRESIDE
5410		FANNIE	508		FAULK	9305		FIRESIDE
5524		FANNIE	544		FAULK	9309		FIRESIDE
5608		FANNIE	1411		FAYETTE	1		FISH
5608		FANNIE	1415		FAYETTE	2708		FISH TRAP
2812		FARRAGUT	4629		FELLOWS	2714		FISH TRAP
2823		FARRAGUT	4724		FELLOWS	5124		FITCHBURG
2825		FARRAGUT	4728		FELLOWS	5512		FITCHBURG
2844		FARRAGUT	4732		FELLOWS	1315		FITZHUGH
2845		FARRAGUT	4736		FELLOWS	1520	S	FITZHUGH
2861		FARRAGUT	4752		FELLOWS	1625	S	FITZHUGH

2870	FARRAGUT	4816	FELLOWS	1627	S	FITZHUGH
2807	FARRAGUT	4820	FELLOWS	3311	S	FITZHUGH
2810	FARRAGUT	4836	FELLOWS	3608	S	FITZHUGH
2842	FARRAGUT	4844	FELLOWS	3706	S	FITZHUGH
2311	FATIMA	4533	FELLOWS	4222	S	FITZHUGH
2319	FATIMA	4812	FELLOWS	1014	S	FIVE MILE
2323	FATIMA	4832	FELLOWS	1022	W	FIVE MILE
2328	FATIMA	2414	FELTON	1531	W	FLEETWOOD
2336	FATIMA	806	FERNWOOD	1630		FLEETWOOD
2339	FATIMA	1527	FERNWOOD	304		FLEMING
2350	FATIMA	1835	FERNWOOD	312		FLEMING
2354	FATIMA	2521	FERNWOOD	1218		FLETCHER
2358	FATIMA	2526	FERNWOOD	1300		FLETCHER
2362	FATIMA	2603	FERNWOOD	1308		FLETCHER
2363	FATIMA	2639	FERNWOOD	1325		FLETCHER
2366	FATIMA	2719	FERNWOOD	1330		FLETCHER
2367	FATIMA	3001	FERNWOOD	1000		FLETCHER
2371	FATIMA	3217	FERNWOOD	1212		FLETCHER
2375	FATIMA	3922	FERNWOOD	1302		FOLEY
2407	FATIMA	3930	FERNWOOD	1310		FOLEY
2420	FATIMA	2519	FERNWOOD	2423		FONVILLE
2523	FATIMA	1835	FERNWOOD	12800		FOOTHILL
2639	FATIMA	2638	FERNWOOD	1335		FORDHAM
2709	FATIMA	2612	FERRIS	1526		FORDHAM
2714	FATIMA	2620	FERRIS	1746		FORDHAM
2717	FATIMA	301	FIDELIS	2110		FORDHAM
2718	FATIMA	8820	FILES	2218		FORDHAM
2719	FATIMA	8919	FILES	2246		FORDHAM
2720	FATIMA	4008	FINIS	2522		FORDHAM
2729	FORDHAM	4347	FRANK	2254		GARDEN DR
2733	FORDHAM	4326	FRANK	2345		GARDEN DR
2751	FORDHAM	4435	FRANK	2403		GARDEN DR
2819	FORDHAM	4431	FRANK	2407		GARDEN DR
2826	FORDHAM	4414	FRANK	2424		GARDEN DR
2839	FORDHAM	2726	FRAZIER	2425		GARDEN DR
3217	FORDHAM	2739	FRAZIER	13600		GARDEN GROVE
3223	FORDHAM	2915	FRAZIER	13826		GARDEN GROVE
3300	FORDHAM	1321	FRIENDSHIP	942		GARDENVIEW
2302	FORDHAM	4838	FRIO	4600		GARLAND
2406	FORDHAM	1000	FRONT	4611		GARLAND
2403	FORDHAM	1219	FRONT	4818		GARLAND
2227	FORDHAM	2817	FROST	4822		GARLAND
2826	FORDHAM	2834	FROST	5409		GARLAND
3304	FORDHAM	2850	FROST	4414		GARRISON
2627	FOREMAN	2858	FROST	4516		GARRISON

2923		FOREMAN	2	2859		FROST		4520		GARRISON
12026		FOREST GLEN CT	2	2859		FROST		4601		GARRISON
3407		FORNEY	2	2870		FROST		4602		GARRISON
3423		FORNEY	2	2874		FROST		4609		GARRISON
3427		FORNEY	ę	9351		FROSTWOOD		4618		GARRISON
3511		FORNEY	3	3507		FUREY		4710		GARRISON
1900		FORT WORTH	3	3919		FUREY		4711		GARRISON
114		FRANCES	4	4002		FUREY		4712		GARRISON
210	Ν	FRANCES	2	4014		FUREY		4713		GARRISON
215	Ν	FRANCES	4	4015		FUREY		1523		GARZA
218	Ν	FRANCES	2	4031		FUREY		1529		GARZA
218	Ν	FRANCES	2	4109		FUREY		1610		GARZA
315	S	FRANCES	2	4127		FUREY		1618		GARZA
2726		FRANK	2	4130		FUREY		1630		GARZA
3510		FRANK	2	4131		FUREY		1634		GARZA
3607		FRANK		2651		GADBERRY		1730		GARZA
3714		FRANK	1	1843		GALLAGHER		1733		GARZA
3807		FRANK	1	1910		GALLAGHER		1735		GARZA
4010		FRANK	1	1950		GALLAGHER		1742		GARZA
4117		FRANK	2	2026		GALLAGHER		1823		GARZA
4328		FRANK	3	3404		GALLAGHER		2231		GARZA
4414		FRANK	3	3510		GALLAGHER		2900		GAY
4504		FRANK	3	3710		GALLAGHER		2909		GAY
4535		FRANK	Ę	5215		GALLAGHER		2910		GAY
4602		FRANK	2	2207		GALLATIN		2910		GAY
4611		FRANK	1	1626		GARDEN		2911		GAY
3604		FRANK	1	1715		GARDEN		2914		GAY
3610		FRANK	2	2223		GARDEN		1238		GEORGIA
3710		FRANK	2	2231		GARDEN		1410		GEORGIA
4303		FRANK	2	2238		GARDEN		1514		GEORGIA
4343		FRANK	2	2246		GARDEN		1537		GEORGIA
2723		GERTRUDE	2	2503		GOOCH		2218		GREER
2515		GHENT	2	2701		GOOCH		2226		GREER
2522		GHENT	2	2809		GOOCH		2325		GREER
2526		GHENT	2	2814		GOOCH		3126		GREGG
2542		GHENT	2	2820		GOOCH		3128		GREGG
2555		GHENT	2	2825		GOOCH		3141		GREGG
2634		GHENT	2	2412		GOOD LATIMER		620		GRIFFITH
2401		GIBBS WILLIAMS	2	2425	S	GOOD LATIMER		1626		GRINNELL
2445		GIBBS WILLIAMS	2	2715		GOODWILL		1630		GRINNELL
2521		GIBBS WILLIAMS	2	2716		GOODWILL	1	0404		GROVE OAKS
3526		GIBSONDELL	2	2722		GOODWILL		200	Е	GRUBB
4513		GINGER	2	2723		GOODWILL		3738		GUARANTY
4539		GINGER	1	1900		GOULD		3212		GUNTER
2434		GIVENDALE	2	2608		GOULD		3224		GUNTER

2502	GIVENDALE	2700		GOULD	4845		GURLEY
2506	GIVENDALE	2716		GOULD	2811		GUYMON
2510	GIVENDALE	2724		GOULD	3325		HALLETT
9	GLADEWATER	2727		GOULD	3333		HALLETT
4116	GLADEWATER	2829		GOULD	3507		HALLETT
4126	GLADEWATER	9700		GRADY	3515		HALLETT
4154	GLADEWATER	10706		GRADY	3200		HAMILTON
4170	GLADEWATER	2703		GRAFTON	3306		HAMILTON
4227	GLADEWATER	608		GRAHAM	3523		HAMILTON
4247	GLADEWATER	702		GRAHAM	3702		HAMILTON
4327	GLADEWATER	710		GRAHAM	3706		HAMILTON
1415	GLEN	1502		GRAND	3726		HAMILTON
5722	GLEN FOREST	1507		GRAND	3815		HAMILTON
2519	GLENFIELD	1910		GRAND	3909		HAMILTON
2524	GLENFIELD	2524		GRAND	3925		HAMILTON
2711	GLENFIELD	2534		GRAND	4105		HAMILTON
2719	GLENFIELD	2723		GRAND	4309		HAMILTON
9	GLIDDEN	4309		GRAND	4343		HAMILTON
19	GLIDDEN	1101	Е	GRANT	4400		HAMILTON
20	GLIDDEN	1231		GRANT	4414		HAMILTON
1331	GLIDDEN	1307		GRANT	4508		HAMILTON
1338	GLIDDEN	3017		GRAYSON	4510		HAMILTON
2919	GLOYD	1		GREAT TRINITY FOREST	1858		HAMLET
2945	GLOYD	804		GREEN CASTLE	4013		HAMMERLY
2730	GOLDMAN	9999		GREENGROVE	4033		HAMMERLY
3206	GOLDSPIER	13101		GREENGROVE	3303		HAMPTON
2310	GOOCH	13305		GREENGROVE	3601		HANCOCK
2315	GOOCH	214		GREENHAVEN	3617	S	HANCOCK
2333	GOOCH	234		GREENHAVEN	3621		HANCOCK
2339	GOOCH	1611		GREENLAWN	3625		HANCOCK
2346	GOOCH	1615		GREENLAWN	3906		HANCOCK
2403	GOOCH	1619		GREENLAWN	3910		HANCOCK
2420	GOOCH	1406		GREENVILLE	3926		HANCOCK
4004	HANCOCK	1644	S	HASKELL	619		HELENA
24	HARBOR CT	3212	S	HASKELL	731		HELENA
2301	HARDING	2310	S	HASLETT	734		HELENA
2327	HARDING ST	2711		HASTINGS	747		HELENA
2343	HARDING ST	1624		HATCHER	402		HENDERSON
1522	HARLANDALE	1632		HATCHER	1311	S	HENDRICKS
1735	HARLANDALE	1705		HATCHER	1327		HENDRICKS
2314	HARLANDALE	2255		HATCHER	1401		HENDRICKS
2318	HARLANDALE	2303		HATCHER	1419		HENDRICKS
2431	HARLANDALE	2503		HATCHER	1631		HERALD
2644	HARLANDALE	2525		HATCHER	1635		HERALD

2923		HARLANDALE	2541	HATCHER	1638		HERALD
3121		HARLANDALE	2551	HATCHER	1621		HERALD
3135		HARLANDALE	2561	HATCHER	1635		HERALD
3328		HARLANDALE	2600	HATCHER	3819		HERRLING
3105		HARMON	2603	HATCHER	4817		HEYWORTH
3108		HARMON	2615	HATCHER	5726		HIAWATHA
3130		HARMON	2645	HATCHER	5732		HIAWATHA
3143		HARMON	2819	HATCHER	523		HIGH
1538		HARRIS CT	3112	HATCHER	718		HIGHFALL
1550		HARRIS CT	3801	HATCHER	1960		HIGHLAND
1579		HARRIS CT	3814	HATCHER	3420		HIGHLAND WOODS
1600		HARRIS CT	3926	HATCHER	3421		HIGHLAND WOODS
1602		HARRIS CT	3930	HATCHER	3426		HIGHLAND WOODS
2315		HARRISON	533	HATTON	3430		HIGHLAND WOODS
2605		HARRISON	538	HATTON	3436		HIGHLAND WOODS
2609		HARRISON	772	HAVENWOOD	3440		HIGHLAND WOODS
2611		HARRISON	929	HAVENWOOD	3444		HIGHLAND WOODS
2819		HARSTON	4412	HAVERTY	3504		HIGHLAND WOODS
2823		HARSTON	728	HAYMARKET	3505		HIGHLAND WOODS
3631		HARSTON	1019	HAYMARKET	3510		HIGHLAND WOODS
401		HART	2021	HAYMARKET	3511		HIGHLAND WOODS
407		HART	2045	HAYMARKET	3516		HIGHLAND WOODS
409		HART	2071	HAYMARKET	3517		HIGHLAND WOODS
411		HART	2101	HAYMARKET	3521		HIGHLAND WOODS
444		HART	2161	HAYMARKET	3525		HIGHLAND WOODS
452		HART	7610	HAZEL	3526		HIGHLAND WOODS
457		HART	2003	HEARNE	3529		HIGHLAND WOODS
608		HARTSDALE	2707	HECTOR	3533		HIGHLAND WOODS
9800		HARWELL	2714	HECTOR	3536		HIGHLAND WOODS
3308		HARWOOD	2720	HECTOR	3537		HIGHLAND WOODS
3409	S	HARWOOD	4430	HEDGDON	940		HILLBURN
3513	S	HARWOOD	4511	HEDGDON	1227		HILLBURN
3521	S	HARWOOD	538	HELENA	1231		HILLBURN
4926	S	HARWOOD	542	HELENA	9999		HILLBURN
3516	S	HARWOOD	602	HELENA	227		HILLVALE
1205	S	HASKELL	611	HELENA	917	Е	HOBSON
1010		HOBSON	2222	HOOPER	7935		HULL
1115	Е	HOBSON	2435	HOOPER	7944		HULL
1144	Е	HOBSON	2615	HOOPER	7958		HULL
5019		HOHEN	2618	HOOPER	8024		HUME
5023		HOHEN	2629	HOOPER	3746		HUMPHREY
841		HOLCOMB	2622	HOOPER	4404		HUMPHREY
846		HOLCOMB	2530	HOOPER	2711		HUNTER
851		HOLCOMB	2532	HOOPER	1930		HUNTINGDON
930		HOLCOMB	2538	HOOPER	2002		HUNTINGDON
				 	 	_	

942		HOLCOMB	2555	HOOPER	2006		HUNTINGDON
950		HOLCOMB	2403	HOOPER	1321		HUTCHINS
1032	Е	HOLCOMB	18	HORIZON HILLS	1401		HUTCHINS
1032		HOLCOMB	19	HORIZON HILLS	1403		HUTCHINS
1224		HOLCOMB	2	HORTENSE	1404		HUTCHINS
1224		HOLCOMB	1334	HORTENSE	1503		HUTCHINS
7459		HOLLY HILL	1342	HORTENSE	1810		IDAHO
2703		HOLMES	1506	HORTENSE	1918		IDAHO
2715		HOLMES	1510	HORTENSE	2018		IDAHO
2820		HOLMES	1511	HORTENSE	2222		IDAHO
2824		HOLMES	5406	HOUSTON SCHOOL	2223		IDAHO
2913		HOLMES	1306	HUDSPETH	2323		IDAHO
3012		HOLMES	1422	HUDSPETH	2515		IDAHO
3105		HOLMES	1607	HUDSPETH	2630		IDAHO
3522		HOLMES	1611	HUDSPETH	3110		IDAHO
3720		HOLMES	1710	HUDSPETH	3915		IDAHO
3734		HOLMES	1714	HUDSPETH	4023		IDAHO
3821		HOLMES	2135	HUDSPETH	4228		IDAHO
3826		HOLMES	2159	HUDSPETH	4407		IDAHO
3826		HOLMES	2203	HUDSPETH	1121	Е	ILLINOIS
3830		HOLMES	2550	HUDSPETH	2716		ILLINOIS
3833		HOLMES	2706	HUDSPETH	2720	Е	ILLINOIS
3847		HOLMES	2708	HUDSPETH	3437	Е	ILLINOIS
1722		HOMELAND	2710	HUDSPETH	2100	Е	INADALE
3642		HOMELAND	2733	HUDSPETH	3105		INDIANOLA
3642		HOMELAND	2735	HUDSPETH	1927		INGERSOLL
3702		HOMELAND	2820	HUDSPETH	1928		INGERSOLL
3730		HOMELAND	4702	HUEY	1930		INGERSOLL
9429		HOMEPLACE	4712	HUEY	1934		INGERSOLL
35		HONEYSUCKLE	4716	HUEY	1935		INGERSOLL
8317		HONEYSUCKLE	4718	HUEY	1938		INGERSOLL
8321		HONEYSUCKLE	4806	HUEY	1939		INGERSOLL
8327		HONEYSUCKLE	4807	HUEY	2434		INGERSOLL
8331		HONEYSUCKLE	7740	HULL	2622		INGERSOLL
8521		HONEYSUCKLE	7904	HULL	3402		INGERSOLL
8607		HONEYSUCKLE	7905	HULL	3615		INGERSOLL
8611		HONEYSUCKLE	7911	HULL	3722		INGERSOLL
8617		HONEYSUCKLE	7935	HULL	4010		INGERSOLL
4026		INGERSOLL	2502	JEFFRIES	2225		JORDAN
1503		IOWA	2505	JEFFRIES	2234		JORDAN
111		IRA	2506	JEFFRIES	2019		JORDAN VALLEY
118	Ν	IRA	2513	JEFFRIES	2104		JORDAN VALLEY
10899	Ν	IRIS	2514	JEFFRIES	429		JOSEPHINE
2507		IROQUOIS	2515	JEFFRIES	503		JOSEPHINE
2622		IROQUOIS	2517	JEFFRIES	519		JOSEPHINE

2807		IROQUOIS	260	6			3610		JULIUS SCHEPPS
3520		IROQUOIS	260			JEFFRIES	3614		JULIUS SCHEPPS
2015		IVANHOE	262			JEFFRIES	315		JUSTIN
4010		IVANHOE	262			JEFFRIES	2418	N	KAHN
4022		IVANHOE	263			JEFFRIES	2115		KATHLEEN
7924		IVORY	340			JEFFRIES JEFFRIES	2125		KATHLEEN
7927		IVORY	274			JENNINGS	2125		KATHLEEN
7944		IVORY	274			JENNINGS	2135		KATHLEEN
5035		IVY				JENNINGS			KATHLEEN
			275				2407		
5041		IVY	275			JENNINGS	2655		KATHLEEN
5103		IVY	311			JESSIE BELL	2736		KAVASAR
5156		IVY	240			JEWELL	2807		KAVASAR
1702		J B JACKSON	240			JIM	2814		KAVASAR
1916		J B JACKSON	125			JIM	2818		KAVASAR
1917		J B JACKSON	13		Ν	JIM MILLER	2831		KAVASAR
1921		J B JACKSON	30		S	JIM MILLER	2906		KAVASAR
944		JADEWOOD	102			JIM MILLER	2914		KAVASAR
3526		JAMAICA	470		Ν	JIM MILLER	2918		KAVASAR
4018		JAMAICA	810	7	Ν	JOHN	2919		KAVASAR
4202		JAMAICA	811	1		JOHN	2935		KAVASAR
4352		JAMAICA	811	5		JOHN	2936		KAVASAR
4518		JAMAICA	811	6		JOHN	2939		KAVASAR
4606		JAMAICA	573	9		JOHNSON	2942		KAVASAR
3711		JAMAICA	581	8		JOHNSON	2952		KAVASAR
3715		JAMAICA	592	1		JOHNSON	2962		KAVASAR
4346		JAMAICA	999	9		JOHNSON	2963		KAVASAR
4406		JAMAICA	60	4		JONELLE	9999		KAVASAR
4426		JAMAICA	62	7		JONELLE	201	Е	KEARNEY
4431		JAMAICA	63	2		JONELLE	2728		KEELER
6616		JEANE	64	8		JONELLE	2732		KEELER
2430		JEFF	66	0		JONELLE	2732		KELLER
3347		JEFFERSON	71	1		JONELLE	5300		KEENLAND
1601	W	JEFFRIES	71	5		JONELLE	2913		KELLOGG
2401		JEFFRIES	74	6		JONELLE	2419		KEMP
2410		JEFFRIES	473	1		JONES	2457		KEMP
2413		JEFFRIES	221	5		JORDAN	2462		KEMP
2414		JEFFRIES	222	4		JORDAN	2466		KEMP
2426		JEFFRIES	223	4		JORDAN	1		KEMROCK
2431		JEFFRIES	223	5		JORDAN	11		KEMROCK
2501		JEFFRIES	1	8		JORDAN RIDGE	6015		KEMROCK
6030		KEMROCK	494	3		KILDARE	2626		KOOL
6039		KEMROCK	123			KILLOUGH	2631		KOOL
6043		KEMROCK	132			KILLOUGH	2635		KOOL
6107		KEMROCK	133			KILLOUGH	2708		KOOL
6109		KEMROCK	142			KILLOUGH	2717		KOOL

6121		KEMROCK	1505	KILLOUGH	2719		KOOL
6125		KEMROCK	1545	KILLOUGH	2726		KOOL
6131		KEMROCK	3819	KIMBALLDALE	2740		KOOL
6216		KEMROCK	2606	KIMSEY	1928		KRAFT
6222		KEMROCK	2718	KINGBRIDGE	1938		KRAFT
6311		KEMROCK	2810	KINGBRIDGE	2006		KRAFT
6411		KEMROCK	1038	KINGS	2012		KRAFT
6419		KEMROCK	2200	KINGS	2024		KRAFT
6427		KEMROCK	8325	KINGSFIELD	2031		KRAFT
6434		KEMROCK	8345	KINGSFIELD	302		KRAMER
6454		KEMROCK	8353	KINGSFIELD	322	Ν	KRAMER
6505		KEMROCK	3617	KINGSFORD	3420	Ν	KRISTEN
6511		KEMROCK	1507	KINGSLEY	3819		KYNARD
6042		KEMROCK	1511	KINGSLEY	3304		KYSER
6040		KEMROCK	1815	KINGSLEY	6810		LACY
2811		KENESAW	2522	KINGSTON	6816		LACY
3509		KENILWORTH	2503	KIRKLEY	4122		LADALE
3623		KENILWORTH	2517	KIRKLEY	3411		LADD
3706		KENILWORTH	1317	KIRNWOOD	2403		LAGOW
3723		KENILWORTH	1800	KIRNWOOD	2628		LAGOW
3916		KENILWORTH	408	KIRSAN DR	2720		LAGOW
700		KESSLER LAKE	2627	KIRVEN	2820		LAGOW
3418		KEYRIDGE	7919	KISKA	2902		LAGOW
3422		KEYRIDGE	8111	KISKA	2906		LAGOW
3511		KEYRIDGE	8112	KISKA	8322		LAKE ANNA
3515		KEYRIDGE	9030	KISSELL	421		LAKE CLIFF
3516		KEYRIDGE	5806	KITTY	7420		LAKE JUNE
1409	Е	KIEST	12	KIWANIS	8745		LAKE JUNE
1700	Е	KIEST	11800	KLEBERG	9501		LAKE JUNE
1713	Е	KIEST	12239	KLEBERG	103		LAKE ST
1805	Е	KIEST	12611	KLEBERG	405		LAKE ST
2720	Е	KIEST	2438	KNIGHT	1608		LAKEVIEW
3517	Е	KIEST	3733	KOLLOCH	2118		LAKEVIEW
2503	Е	KILBURN	3742	KOLLOCH	2724	S	LAMAR
2606		KILBURN	3907	KOLLOCH	4910	S	LAMAR
2615		KILBURN	4308	KOLLOCH	834		LAMBERT
2623		KILBURN	4609	KOLLOCH	22		LANARK
2846		KILBURN	4720	KOLLOCH	2434		LANARK
4833		KILDARE	4726	KOLLOCH	619	S	LANCASTER
4914		KILDARE	2517	KOOL	623	Ν	LANCASTER
4926		KILDARE	2611	KOOL	2410	S	LANCASTER
4935		KILDARE	2622	KOOL	4226		LANCASTER
4226	S	LANCASTER	3318	LAPSLEY	2426		LAWRENCE
6318	Ν	LANCASTER	3319	LAPSLEY	2719		LAWRENCE
6322	S	LANCASTER	3322	LAPSLEY	2700		LAWRENCE

6326	S	LANCASTER	3323		LAPSLEY	2418		LAWRENCE
6620	S	LANCASTER	3326		LAPSLEY	2318		LAWRENCE
7422	S	LANCASTER	3327		LAPSLEY	2410		LAWRENCE
7536	S	LANCASTER	3330		LAPSLEY	336		LAWSON
13122	S	LAND	3331		LAPSLEY	3818		LE FORGE
202		LANDIS	3334		LAPSLEY	3902		LE FORGE
208		LANDIS	3335		LAPSLEY	1905		LEACREST
215		LANDIS	3338		LAPSLEY	2000		LEACREST
216		LANDIS	3339		LAPSLEY	2132		LEACREST
218		LANDIS	3342		LAPSLEY	2533		LEACREST
227		LANDIS	3345		LAPSLEY	325		LEADS ST
229		LANDIS	3346		LAPSLEY	336		LEADS ST
4202		LANDRUM	3349		LAPSLEY	6315		LEANA
4206		LANDRUM	3350		LAPSLEY	6413		LEANA
4210		LANDRUM	3354		LAPSLEY	1819		LEATH
4217		LANDRUM	3356		LAPSLEY	2035		LEATH
4220		LANDRUM	4727		LARUE	2046		LEATH
4222		LANDRUM	910		LASALLE	2711		LEBROCK
4224		LANDRUM	3015		LATIMER	2718		LEBROCK
4227		LANDRUM	3414		LATIMER	2719		LEBROCK
4233		LANDRUM	3504		LATIMER	2720		LEBROCK
4300		LANDRUM	3513		LATIMER	2724		LEBROCK
4304		LANDRUM	3521		LATIMER	2728		LEBROCK
4309		LANDRUM	3730		LATIMER	2733		LEBROCK
4317		LANDRUM	3732		LATIMER	2736		LEBROCK
4402		LANDRUM	3815		LATIMER	2737		LEBROCK
9212		LANEYVALE	3922		LATIMER	2745		LEBROCK
9219		LANEYVALE	2327		LAUREL HILL	2749		LEBROCK
9426		LANEYVALE	10		LAURELAND	2807		LEBROCK
2507		LANGDON	546	Е	LAURELAND	2815		LEBROCK
8502		LAPANTO	62		LAWLER RD	2822		LEBROCK
2202		LAPSLEY	51		LAWLER RD	2823		LEBROCK
2626		LAPSLEY	2422		LAWRENCE	2826		LEBROCK
3123		LAPSLEY	2503		LAWRENCE	2827		LEBROCK
3203		LAPSLEY	2601		LAWRENCE	2838		LEBROCK
3207		LAPSLEY	2628		LAWRENCE	2843		LEBROCK
3211		LAPSLEY	2710		LAWRENCE	2854		LEBROCK
3215		LAPSLEY	2711		LAWRENCE	2855		LEBROCK
3219		LAPSLEY	2535		LAWRENCE	1048		LEDBETTER
3302		LAPSLEY	2218		LAWRENCE	1915	Е	LEDBETTER
3306		LAPSLEY	2454		LAWRENCE	2003	Е	LEDBETTER
3310		LAPSLEY	2446		LAWRENCE	2007	Е	LEDBETTER
3314		LAPSLEY	2442		LAWRENCE	2346	Е	LEDBETTER
3315		LAPSLEY	2434		LAWRENCE	2615	Е	LEDBETTER
3307	Е	LEDBETTER	3523		LOCKETT	4504		LUZON

3311	Е	LEDBETTER	3527		LOCKETT	4531		LUZON
3427	E	LEDBETTER	6806		LOCKHEED	4540		LUZON
3540	E	LEDBETTER	2226		LOCUST	4623		LUZON
5538	S	LEEWOOD	2238		LOCUST	4640		LUZON
4417	0	LELAND	2250		LOCUST	4644		LUZON
4417		LELAND	2739		LOCUST	4647		LUZON
4500 4519								
			2266		LOLITA	4531 4535		LUZON
4911			2740		LOLITA			LUZON
4918			2914		LOLITA	4611		LUZON
3823		LEMAY	2915			4639		LUZON
3903		LEMAY	850			4504		LUZON
3915		LEMAY	319			4528		LUZON
13328			1220			4648		LUZON
1307		LENWAY	1233		LONSDALE	4631		LUZON
1708		LENWAY	1		LOOP 12	1410		LYNN HAVEN
1710		LENWAY	13		LOOP 12	2426		LYOLA
2412		LENWAY	14		LOOP 12	2433		LYOLA
2501		LENWAY	15		LOOP 12	2441		LYOLA
2601		LENWAY	7455		LOOP 12	2716		LYOLA
1922		LEROY	1617	S	LORIS	2726		LYOLA
2042		LEROY	1300		LOTUS	2804		LYOLA
2904		LEWISTON	1302		LOTUS	2808		LYOLA
1619		LIFE	1309		LOTUS	2814		LYOLA
1619		LIFE	1311		LOTUS	2821		LYOLA
2023		LIFE	1313		LOTUS	2838		LYOLA
1816		LINCOLN	2214		LOTUS	2845		LYOLA
7436		LINDA	2226		LOTUS	2849		LYOLA
7507		LINDA	799		LOTUS	2853		LYOLA
5002		LINDER	1300		LOTUS	2854		LYOLA
5006		LINDER	210	Е	LOUISIANA	11050	Ν	MACARTHUR
5035		LINDER	224	Е	LOUISIANA	2141		MACK
4702		LINDSLEY	300	W	LOUISIANA	2249		MACON
5319		LINDSLEY	319	W	LOUISIANA	2310		MACON
4718		LINDSLEY	1423	Е	LOUISIANA	2338		MACON
2816		LINFIELD	1616		LOUISIANA	2402		MACON
3023		LINFIELD	7012	W	LOVETT	2451		MACON
3514		LINFIELD	3716		LOVINGOOD	2622		MACON
3518		LINFIELD	3810		LOVINGOOD	2633		MACON
4632		LINFIELD	2302		LOWERY	2637		MACON
4816		LINFIELD	2308		LOWERY	2711		MACON
11518		LIPPITT	2331		LOWERY	2715		MACON
4532		LIVE OAK	2406		LOWERY	2718		MACON
2631		LOBDELL	2510		LOWERY	2726		MACON
2638		LOBDELL	2605		LOWERY	2731		MACON
2539		LOBDELL	6623		LUCY	2732		MACON

3300		LOCKETT	6627	LUCY	2807		MACON
2810		MACON	3311	MARCOLE	507	S	MARLBOROUGH
2826		MACON	3312	MARCOLE	902	S	MARLBOROUGH
2835		MACON	3315	MARCOLE	5001	S	MARNE
8233		MADDOX	3316	MARCOLE	5006		MARNE
2139		MAIL	3319	MARCOLE	5007		MARNE
2143		MAIL	3320	MARCOLE	5012		MARNE
245		MAIN	3323	MARCOLE	5021		MARNE
266	W	MAIN	3324	MARCOLE	5026		MARNE
2014		MAIN	3327	MARCOLE	5039		MARNE
4321	S	MALCOLM X	3328	MARCOLE	5102		MARNE
4400	S	MALCOLM X	3331	MARCOLE	2116		MARS RD
5003	S	MALCOLM X	3332	MARCOLE	825	S	MARSALIS
5007	S	MALCOLM X	3335	MARCOLE	1331		MARSALIS
5023	S	MALCOLM X	3342	MARCOLE	1342	S	MARSALIS
5031	S	MALCOLM X	2618	MARDER	1703	S	MARSALIS
5041	S	MALCOLM X	2802	MARDER	1903	S	MARSALIS
5124	S	MALCOLM X	1212	MARFA	2002	S	MARSALIS
5307	S	MALCOLM X	1236	MARFA	2415	S	MARSALIS
3815		MALDEN	1242	MARFA	2818	S	MARSALIS
3014	S	MALLORY	1247	MARFA	2823	S	MARSALIS
3122		MALLORY	1415	MARFA	2830	S	MARSALIS
2703		MANILA	1502	MARFA	2911	S	MARSALIS
6718		MANITOBA	1514	MARFA	2915	S	MARSALIS
1610		MARBURG	1527	MARFA	2923	S	MARSALIS
2231		MARBURG	1530	MARFA	2935	S	MARSALIS
2318		MARBURG	1531	MARFA	3107	S	MARSALIS
2539		MARBURG	1610	MARFA	4915	S	MARSALIS
2618		MARBURG	18	MARGEWOOD	3709		MARSHALL
2727		MARBURG	20	MARGEWOOD	4002		MARSHALL
2730		MARBURG	5714	MARGEWOOD	4103		MARSHALL
2731		MARBURG	2900	MARIDEEN	4220		MARSHALL
2735		MARBURG	2934	MARIDEEN	4302		MARSHALL
2738		MARBURG	2938	MARIDEEN	4315		MARSHALL
2739		MARBURG	8619	MARIGOLD	3919		MARSHALL
3001		MARBURG	8701	MARIGOLD	4335		MARSHALL
3010		MARBURG	9	MARINE	4338		MARSHALL
2318		MARBURG	10	MARINE	4002		MARSHALL
2524		MARBURG	2431	MARJORIE	412		MARTIN LUTHER KING JR
2614		MARBURG	2515	MARJORIE	2633		JK MARTIN LUTHER KING JR
2622		MARBURG	2521	MARJORIE	2714		MARTIN LUTHER KING
2706		MARBURG	2747	MARJORIE	5700		JR MARTINEZ
2723		MARBURG	2804	MARJORIE	515		MARTINIQUE
2827		MARBURG	2004 3021	MARJORIE	811		MARTINIQUE
2021		MANDONG	JUZ 1		011		

20.42			2445		2402		
2843		MARBURG	3115	MARJORIE	3402		MARVIN D LOVE
4538			140	MARKS	7446		
3301		MARCOLE	150	MARKS	1704		
3307		MARCOLE	208	MARKS	1726	~	
2418		MARYLAND	1325	MCKENZIE	4230	S	MESA GLEN
2419		MARYLAND	1332	MCKENZIE	2237		METROPOLITAN
2635		MARYLAND	1334	MCKENZIE	3514		METROPOLITAN
2915		MARYLAND	1336	MCKENZIE	3526		METROPOLITAN
4129		MARYLAND	1338	MCKENZIE	3803		METROPOLITAN
4216		MARYLAND	1428	MCKENZIE	3809		METROPOLITAN
4250		MARYLAND	1414	MCKENZIE	3905		METROPOLITAN
200		MASTERS	3018	MCNEIL	3926		METROPOLITAN
322	S	MASTERS	3333	MCNEIL	4015		METROPOLITAN
1608	Ν	MATAGORDA	2800	MEADOW	4213		METROPOLITAN
1608		MATAGORDA	2816	MEADOW	4301		METROPOLITAN
2711		MAURINE F BAILEY	2820	MEADOW	4507		METROPOLITAN
2723		MAURINE F BAILEY	3410	MEADOW	4522		METROPOLITAN
2726		MAURINE F BAILEY	4618	MEADOW	4602		METROPOLITAN
2746		MAURINE F BAILEY	2742	MEADOW DAWN	1607		METROPOLITAN
3315		MAYBETH	2816	MEADOW	1611		METROPOLITAN
3806		MAYBETH	2900	MEADOW	2240		METROPOLITAN
3930		MAYBETH	3414	MEADOW	2319		METROPOLITAN
1426		MAYWOOD	4921	MEADOW VIEW	4105		METROPOLITAN
1509		MAYWOOD	304	MEADOWCREEK	3821		METROPOLITAN
1515		MAYWOOD	428	MELBA	4339		METROPOLITAN
1413		MCBROOM	1206	MELBOURNE AVE	3614		METROPOLITAN
1414		MCBROOM	201	MELINDA	2826		METROPOLITAN
1721		MCBROOM	202	MELINDA	2821		METROPOLITAN
1729		MCBROOM	4220	MEMORY	2827		METROPOLITAN
1834		MCBROOM	4234	MEMORY	4523		METROPOLITAN
1906		MCBROOM	4400	MEMORY	4517		METROPOLITAN
1939		MCBROOM	4414	MEMORY	4515		METROPOLITAN
1956		MCBROOM	4520	MEMORY	4618		METROPOLITAN
2012		MCBROOM	1600	MENTOR	9120		METZ
2015		MCBROOM	1610	MENTOR	9211		METZ
2016		MCBROOM	1734	MENTOR	4825		MEXICANA
2017		MCBROOM	2405	MERLIN	4911		MEXICANA
2029		MCBROOM	2406	MERLIN	4934		MEXICANA
3402		MCBROOM	2412	MERLIN	5015		MEXICANA
3610		MCBROOM	2435	MERLIN	2414		MEYERS
3615		MCBROOM	2510	MERLIN	2423		MEYERS
3618		MCBROOM	2514	MERLIN	2506		MEYERS
3630		MCBROOM	2518	MERLIN	2509		MEYERS
3705		MCBROOM	2409	MERLIN	2515		MEYERS
3723		MCBROOM	2415	MERLIN	2522		MEYERS
						_	

3734	MCBROOM	2418		MERLIN	2526		MEYERS
3143	MCDERMOTT	2518		MERLIN	2527		MEYERS
3150	MCDERMOTT	2435		MERLIN	2602		MEYERS
739	MCDOWELL	206		MERRIFIELD	2609		MEYERS
1509	MCKEE	5535		MESA	2611		MEYERS
1315	MCKENZIE	5507		MESA CIR	2612		MEYERS
2621	MEYERS	2222		MOFFATT	420	Ν	MOORE
2622	MEYERS	2226		MOFFATT	423	Ν	MOORE
2641	MEYERS	2230		MOFFATT	424	Ν	MOORE
3314	MEYERS	2235		MOFFATT	426	Ν	MOORE
3519	MEYERS	2242		MOFFATT	427	Ν	MOORE
3630	MEYERS	2246		MOFFATT	428	Ν	MOORE
2704	MEYERSVILLE	2302		MOFFATT	501	Ν	MOORE
1251	MICHIGAN	2303		MOFFATT	503	Ν	MOORE
1610	MICHIGAN	2314		MOFFATT	506	Ν	MOORE
1632	MICHIGAN	2319		MOFFATT	507	Ν	MOORE
1735	MICHIGAN	2322		MOFFATT	508	Ν	MOORE
2642	MICHIGAN	2327		MOFFATT	509	Ν	MOORE
2710	MICHIGAN	2410		MOFFATT	511	Ν	MOORE
2926	MICHIGAN	2415		MOFFATT	513	Ν	MOORE
2938	MICHIGAN	2422		MOFFATT	515	Ν	MOORE
3011	MICHIGAN	2431		MOFFATT	602	Ν	MOORE
3051	MICHIGAN	2656		MOJAVE	607	Ν	MOORE
3055	MICHIGAN	2724		MOJAVE	612	S	MOORE
3302	MICHIGAN	2839		MOJAVE	2554	Ν	MORGAN
3300	MIDDLEFIELD	2906		MOJAVE	2728		MORGAN
1015	MILDRED ST	2921		MOJAVE	3046		MORGAN
4715	MILITARY	3139		MOJAVE	3115		MORGAN
4727	MILITARY	4542		MOLER	3210		MORGAN
4819	MILITARY	345		MONTANA	3107		MORGAN
10011	MILL VALLEY	1122	Е	MONTCLAIR	2738		MORNING
5625	MILLAR	1220	S	MONTCLAIR	2811		MORNING
623	MILLARD	2017	Ν	MONTCLAIR	3902		MORNING
808	MILLARD	2021	S	MONTCLAIR	1018		MOROCCO
813	MILLARD	4003		MONTIE	1210	Ν	MOROCCO
825	MILLARD	4018		MONTIE	1250	Ν	MOROCCO
2807	MILLBROOK	4311		MONTIE	1303		MORRELL
3502	MINGO	2300		MOONLIGHT	1307		MORRELL
3510	MINGO	2317		MOONLIGHT	1311		MORRELL
3531	MINGO	106	Ν	MOORE	1420	Ν	MORRELL
3539	MINGO	110	S	MOORE	1722		MORRELL
3547	MINGO	114	S	MOORE	1726		MORRELL
3516	MINGO	118	S	MOORE	1735		MORRELL
3558	MINGO	122	S	MOORE	1802		MORRELL
1143	MISSOURI	135		MOORE	2803		MORRELL

1643 E MISSOURI	329	Ν	MOORE	1512	MORRIS
2718 E MITCHELL	333	Ν	MOORE	1516	MORRIS
2728 MITCHELL	338	Ν	MOORE	1714	MORRIS
8200 MOBERLY	340	Ν	MOORE	1901	MORRIS
2106 MOFFATT	402	Ν	MOORE	1912	MORRIS
2110 MOFFATT	406	Ν	MOORE	1920	MORRIS
2111 MOFFATT	413	Ν	MOORE	1925	MORRIS
1929 MORRIS	4316		MYRTLE	6534	NO NAME
2011 MORRIS	6310		MYRTLE	9011	NO NAME
2017 MORRIS	6318		MYRTLE	1224	NOAH
2020 MORRIS	123		NACHITA	1100	NOKOMIS
2030 MORRIS	2810		NAMUR	1131	NOLTE
3500 MORRIS	2825	S	NAMUR	1415	NOMAS
3506 MORRIS	3145		NANDINA	1525	NOMAS
3510 MORRIS	3244		NANDINA	1735	NOMAS
3542 MORRIS	9999		NANTUCKET VILLAGE	1842	NOMAS
3602 MORRIS	10311		NANTUCKET VILLAGE	1846	NOMAS
3606 MORRIS	2446		NAOMA	1939	NOMAS
3639 MORRIS	2506		NAOMA	1955	NOMAS
3701 MORRIS	7934		NASSAU	1966	NOMAS
3722 MORRIS	8002	S	NASSAU	2010	NOMAS
3741 MORRIS	3343	S	NAVAJO	3316	NOMAS
1 MOSSGLEN DR	3018		NAVARO	3320	NOMAS
1222 MOUNTAIN LAKE	3116		NAVARO	3321	NOMAS
1405 MOUNTAIN LAKE	3226		NAVARO	3324	NOMAS
1 MOUNTAIN SHORES	3314		NAVARO	3326	NOMAS
2 MOUNTAIN SHORES	3321		NAVARO	3407	NOMAS
3 MOUNTAIN SHORES	3503		NAVARO	3431	NOMAS
4 MOUNTAIN SHORES	5		NAVY	3529	NOMAS
5 MOUNTAIN SHORES	15		NAVY	3615	NOMAS
16 MOUNTAIN SHORES	221		NAVY	3630	NOMAS
2206 MOUSER ST	1909		NEAL	3715	NOMAS
3616 MT EVEREST	111		NECHES	3718	NOMAS
3726 MT RANIER	654		NEELY	3720	NOMAS
3623 MT ROYAL	631	W	NEOMI	5518	NOMAS
804 MUNCIE	722		NEOMI	5521	NOMAS
908 MUNCIE	726		NEOMI	5703	NOMAS
910 MUNCIE	731		NEOMI	5707	NOMAS
913 MUNCIE	9999		NEW BEDFORD	5711	NOMAS
1812 MUNCIE	9325		NEWHALL	5715	NOMAS
1911 MUNCIE	9407		NEWHALL	5719	NOMAS

1923		MUNCIE	1115		NEWPORT AVE	5723	NOMAS
1927		MUNCIE	3115		NICHOLSON	4705	NOME
119		MURDEAUX	5		NO NAME	4711	NOME
547		MURDOCK	8		NO NAME	4716	NOME
605		MURDOCK	363		NO NAME	4720	NOME
609		MURDOCK	999		NO NAME	4723	NOME
720		MURDOCK	1219		NO NAME	4732	NOME
824		MURDOCK	3515		NO NAME	4736	NOME
1624	Ν	MURDOCK	5839		NO NAME	4744	NOME
10019		MUSKOGEE DR	6036		NO NAME	4748	NOME
3015		MYRTLE	6500		NO NAME	4812	NOME
3511		MYRTLE	6524		NO NAME	4820	NOME
3824		MYRTLE	6532		NO NAME	4832	NOME
4836		NOME	4234		OPAL	2620	PALL MALL
4843		NOME	3831		OPAL	2656	PALL MALL
4851		NOME	3810		OPAL	2660	PALL MALL
4123		NORCO	4214		OPAL	2715	PALL MALL
239		NORTH SHORE	800		OSLO	2719	PALL MALL
1201		NORTH	829		OSLO	2723	PALL MALL
1207		NORTH	76		OVERLOOK	2750	PALL MALL
1215		NORTH	1427		OVERTON	2808	PALL MALL
1310		NORTH	1607	Е	OVERTON	2814	PALL MALL
851		OAK FOREST	1618	Е	OVERTON	2815	PALL MALL
2826		OAK LN	1623	Е	OVERTON	2820	PALL MALL
714		OAK PARK	1651	Е	OVERTON	2824	PALL MALL
2328		OAK PLAZA	2307	Е	OVERTON	557	PALMETTO
2404		OAK PLAZA	2730	Е	OVERTON	2741	PALO ALTO
2419		OAK PLAZA	2803	Е	OVERTON	3155	PALO ALTO
2364		OAKDALE	2835	Е	OVERTON	3172	PALO ALTO
2370		OAKDALE	3907		OVERTON	9302	PARAMOUNT
2428		OAKDALE	4023		OVERTON	9426	PARAMOUNT
2510		OAKDALE	3915		OVERTON	9502	PARAMOUNT
2514		OAKDALE	4015		OVERTON	1805	PARK ROW
2519		OAKDALE	4007		OVERTON	1819	PARK ROW
2521		OAKDALE	4011		OVERTON	2532	PARK ROW
2542		OAKDALE	1418		OWEGA	2723	PARK ROW
2543		OAKDALE	1422		OWEGA	1409	PARK ROW
2547		OAKDALE	1426		OWEGA	1815	PARK ROW
2834		OAKDALE	1442		OWEGA	1831	PARK ROW
1306		OAKLEY	1446		OWEGA	2445	PARKCLIFF
1308		OAKLEY	1510		OWEGA	5407	PARKDALE
1406		OAKLEY	1542		OWEGA	5411	PARKDALE
1506		OAKLEY	4721		OWENWOOD	6903	PARKDALE
9999		OAKWOOD	4818		OWENWOOD	6919	PARKDALE
2403		OBENCHAIN	4822		OWENWOOD	6927	PARKDALE

4		ODESSA	4838		OWENWOOD	6938	PARKDALE
3431		ODESSA	1179		OXBOW	5008	PARKLAND
4103		ODESSA	1183		OXBOW	721	PARKVIEW
8621		ODOM	4907		PACIFIC	509	PARKWOOD
318	Е	OHIO	704		PACKARD	516	PARKWOOD
1238	W	OHIO	705		PACKARD	605	PARKWOOD
1242	Е	OHIO	713		PACKARD	611	PARKWOOD
1567	Е	OHIO	717		PACKARD	617	PARKWOOD
114		OHIO	721		PACKARD	623	PARKWOOD
119	W	OHIO	1011	S	PACKARD	629	PARKWOOD
1538	Е	OHIO	1014		PACKARD	740	PARKWOOD
219	W	OKLAUNION	3522		PACKARD	1211	PARLAY
900001		OLD MOSS	417		PAGE	1212	PARLAY
3708		OPAL	4022	W	PALACIOS	1215	PARLAY
3923		OPAL	2322		PALL MALL	1216	PARLAY
1219		PARLAY	606		PEMBERTON HILL	3049	PERSIMMON
1222		PARLAY	648		PEMBERTON HILL	3053	PERSIMMON
1223		PARLAY	1031		PEMBERTON HILL	3129	PERSIMMON
2708		PARNELL	3533		PENELOPE	3156	PERSIMMON
2722		PARNELL	3603		PENELOPE	3203	PERSIMMON
2724		PARNELL	3606		PENELOPE	4508	PHILIP
2732		PARNELL	3702		PENELOPE	4515	PHILIP
2828		PARNELL	3704		PENELOPE	4520	PHILIP
2901		PARNELL	3707		PENELOPE	4523	PHILIP
2915		PARNELL	3719		PENELOPE	4524	PHILIP
4528		PARRY	3815		PENELOPE	4531	PHILIP
4910		PARRY	3819		PENELOPE	5119	PHILIP
2708		PARSONS	3922		PENELOPE	5509	PICKFAIR CIR
2712		PARSONS	3631		PENELOPE	108	PIN OAK
2711		PARSONS	3532		PENELOPE	112	PIN OAK
3343		PARVIA	3602		PENELOPE	267	PIN OAK
5168		PATONIA	3614		PENELOPE	410	PIN OAK
1307		PEABODY	1313		PENNSYLVANIA	1600	PINE
1319		PEABODY	1317		PENNSYLVANIA	1603	PINE
1325		PEABODY	1325		PENNSYLVANIA	1609	PINE
1812		PEABODY	1415		PENNSYLVANIA	1617	PINE
2311		PEABODY	2414		PENNSYLVANIA	1725	PINE
2408		PEABODY	2504		PENNSYLVANIA	2232	PINE
2413		PEABODY	2525		PENNSYLVANIA	2233	PINE
2509		PEABODY	2710		PENNSYLVANIA	2408	PINE
2524		PEABODY	2722		PENNSYLVANIA	2506	PINE
2525		PEABODY	2812		PENNSYLVANIA	2522	PINE
2529		PEABODY	2822		PENNSYLVANIA	2538	PINE
2533		PEABODY	2834		PENNSYLVANIA	2539	PINE
2610		PEABODY	2908		PENNSYLVANIA	2603	PINE

2612		PEABODY	3105		PENNSYLVANIA	2616	PINE
1637		PEAR	3110		PENNSYLVANIA	2643	PINE
1712		PEAR	3117		PENNSYLVANIA	3218	PINE
1713		PEAR	3203		PENNSYLVANIA	3235	PINE
2819		PEARY	3423		PEORIA	3319	PINE
2823		PEARY	3717		PEORIA	3335	PINE
2859		PEARY	3722		PEORIA	3622	PINE
2875		PEARY	3738		PEORIA	3635	PINE
999		PEBBLE VALLEY	3838		PEORIA	3639	PINE
401		PECAN	3842		PEORIA	3642	PINE
402		PECAN	4528		PERRY	3702	PINE
407		PECAN	2		PERSIMMON	3710	PINE
408		PECAN	2906		PERSIMMON	3714	PINE
413		PECAN	2918		PERSIMMON	3723	PINE
416		PECAN	2937		PERSIMMON	3902	PINE
423		PECAN	3038		PERSIMMON	4002	PINE
431		PECAN	3045		PERSIMMON	4010	PINE
2002		PLAINCREEK	925		POLK	2931	PROSPERITY
2010		PLAINCREEK	9330		POLK	3018	PROSPERITY
2016		PLAINCREEK	9408	S	POLK	3019	PROSPERITY
8334		PLAINVIEW	1818	S	POLLARD	2931	PROSPERITY
8344		PLAINVIEW	1842		POLLARD	2745	PROSPERITY
8351		PLAINVIEW	1919	S	POLLARD	2771	PROSPERITY
8401		PLAINVIEW	3915		POLLY	3710	PROSPERITY
8430		PLAINVIEW	3919		POLLY	1403	PUEBLO
134		PLEASANT MEADOWS	3924		POLLY	1515	PUEBLO
204		PLEASANT MEADOWS	3927		POLLY	1903	PUEBLO
604		PLEASANT	3933		POLLY	1922	PUEBLO
612		PLEASANT VISTA	3425		PONDROM	1933	PUEBLO
613		PLEASANT VISTA	3509		PONDROM	3318	PUEBLO
619		PLEASANT WOODS	708		PONTIAC	3329	PUEBLO
627		PLEASANT WOODS	800		PONTIAC	3423	PUEBLO
1038		PLEASANT	801		PONTIAC	3434	PUEBLO
1813		PLEASANT	903		PONTIAC	3521	PUEBLO
2267		PLEASANT	1023		PONTIAC	3525	PUEBLO
2271		PLEASANT	1624		POPLAR	3541	PUEBLO
2851		PLEASANT	1715		POPLAR	3543	PUEBLO
3105		PLEASANT	2207		POPLAR	3552	PUEBLO
1420	Ν	PLUM	2307		POPLAR	3622	PUEBLO
5734	Ν	PLUM DALE	2206		PORTERFIELD	3623	PUEBLO
5739		PLUM DALE	2210		PORTERFIELD	3624	PUEBLO
5744		PLUM DALE	2213		PORTERFIELD	3626	PUEBLO
5800		PLUM DALE	2214		PORTERFIELD	3700	PUEBLO
5801		PLUM DALE	2218		PORTERFIELD	5618	PUEBLO

5818		PLUM DALE	2221		PORTERFIELD	5622	PUEBLO
5906		PLUM DALE	800		PRAIRIE CREEK	5626	PUEBLO
5908		PLUM DALE	1002	Ν	PRAIRIE CREEK	5630	PUEBLO
6018		PLUM DALE	1		PRAIRIE FLOWER	5633	PUEBLO
6022		PLUM DALE	8509		PRAIRIE HILL LN	5634	PUEBLO
6023		PLUM DALE	900009		PRATER	5637	PUEBLO
6031		PLUM DALE	1432		PRESIDIO	5638	PUEBLO
6035		PLUM DALE	1613		PRESIDIO	5641	PUEBLO
6039		PLUM DALE	1651		PRESIDIO	5642	PUEBLO
6043		PLUM DALE	6526		PROSPER ST	5645	PUEBLO
6047		PLUM DALE	2727		PROSPERITY	5646	PUEBLO
6051		PLUM DALE	2753		PROSPERITY	5649	PUEBLO
6055		PLUM DALE	2761		PROSPERITY	5650	PUEBLO
6059		PLUM DALE	2763		PROSPERITY	5654	PUEBLO
6067		PLUM DALE	2769		PROSPERITY	5658	PUEBLO
6071		PLUM DALE	2781		PROSPERITY	5702	PUEBLO
6072		PLUM DALE	2801		PROSPERITY	5703	PUEBLO
800		PLYMOUTH	2802		PROSPERITY	5706	PUEBLO
4114		POINSETTIA	2910		PROSPERITY	5707	PUEBLO
4105	S	POINTER	2918		PROSPERITY	5802	PUEBLO
5805		PUEBLO	3038		RAMSEY	3107	REYNOLDS
5806		PUEBLO	3051		RAMSEY	3119	REYNOLDS
5809		PUEBLO	3106		RAMSEY	3239	REYNOLDS
5810		PUEBLO	3106		RAMSEY	3306	RICH ACRES
5813		PUEBLO	5700		RANCHERO	3312	RICH ACRES
5814		PUEBLO	2453		RANDOLPH	3312	RICH ACRES
5817		PUEBLO	2519		RANDOLPH	1126	RIDGEWOOD
5818		PUEBLO	2551		RANDOLPH	2623	RIPPLE
5821		PUEBLO	4020		RANGER	2627	RIPPLE
5822		PUEBLO	4024		RANGER	2631	RIPPLE
5825		PUEBLO	1411		RANIER	2637	RIPPLE
5826		PUEBLO	110		RAVINIA	2637	RIPPLE
5829		PUEBLO	202		RAVINIA	2640	RIPPLE
5830		PUEBLO	502	S	RAYENELL	2641	RIPPLE
5900		PUEBLO	563	S	RAYENELL	2919	RIPPLE
1414		PUEBLO	607		RAYENELL	2935	RIPPLE
1947		PUEBLO	623		RAYENELL	5618	RIVERSIDE
3324		PUEBLO	643		RAYENELL	718	RIVERWOOD
3107		PUGET	650		RAYENELL	2506	ROBERT B CULLUM
3221		PUGET	766		RAYENELL	2734	ROBERTA
4011		PUGET	802		RAYENELL	2803	ROBERTA
1201		PURITAN	821		RAYENELL	2807	ROBERTA
1205		PURITAN	2538		RAYMOND	2811	ROBERTA
1208		PURITAN	319		RED WING	3437	ROBERTS
1209		PURITAN	334		RED WING	3501	ROBERTS
							-

1212	PURITAN	7012	REDBUD	3516	ROBERTS
8724	QUINN	7202	REDBUD	3927	ROBERTS
9039	QUINN	2808	REED	4003	ROBERTS
6606	RACINE	2835	REED	4006	ROBERTS
5404	RAILROAD	2919	REED	4010	ROBERTS
5408	RAILROAD	2923	REED	4014	ROBERTS
5412	RAILROAD	3003	REED	2601	ROCHESTER
5416	RAILROAD	3014	REED	2711	ROCHESTER
5420	RAILROAD	3018	REED	2718	ROCHESTER
5438	RAILROAD	3022	REED	2907	ROCHESTER
4219	RAMONA	3220	REED	2910	ROCHESTER
15	RAMSEY	3228	REED	2915	ROCHESTER
1609	RAMSEY	3231	REED	2922	ROCHESTER
1931	RAMSEY	3311	REED	3002	ROCHESTER
2019	RAMSEY	3327	REED	3006	ROCHESTER
2431	RAMSEY	3335	REED	3010	ROCHESTER
2614	RAMSEY	3706	REESE	3016	ROCHESTER
2615	RAMSEY	4625	REIGER	2231	ROCKEFELLER
2716	RAMSEY	4825	REIGER	2203	ROCKEFELLER
2742	RAMSEY	5533	REIGER	10726	ROCKINGHAM
2743	RAMSEY	1200	RENNER	709	ROCKWOOD
2819	RAMSEY	1315	RENNER	713	ROCKWOOD
717	ROCKWOOD	7920	SAIPAN	356	SEAGOVILLE
725	ROCKWOOD	832	SAMIA	9622	SEAGOVILLE
2715	ROGERS	2519	SAMOA AVE	10115	SEAGOVILLE
2719	ROGERS	2515	SAMOA AVE	14100	SEAGOVILLE
2731	ROGERS	3100	SAMUELL	2824	SEATON
2227	ROMINE	7534	SAN JOSE	2827	SEATON
2526	ROMINE	2812	SANDERSON	2845 S	SEATON
2530	ROMINE	1104	SANE ST	2924	SEATON
3409	ROSELAND	1518	SANGER	2926	SEATON
4407	ROSELAND	1808	SANGER	2930	SEATON
5	ROSEMONT	1822	SANGER	4427	SEAY
7512	ROSEMONT	2703	SANTA CRUZ	6516	SEBRING
7922	ROSEMONT	2611	SANTA FE	6546	SEBRING
4407	ROSINE	4934	SANTA FE	8906	SEDGEMOOR
4428	ROSINE	7125	SANTA FE	9310	SEDGEMOOR
5120	ROSINE	6221	SARAH LEE	1508	SEEGAR
8003	ROTHINGTON	6227	SARAH LEE	1516	SEEVERS
8005	ROTHINGTON	1001	SARGENT	1615	SEEVERS
1401	ROWAN	2731	SCAMMEL	1723	SEEVERS
1424	ROWAN	15	SCARSDALE	1912	SEEVERS
1616	ROXANA	3902	SCHOFIELD	1918	SEEVERS
2100	ROYAL OAKS	3918	SCHOFIELD	2118	SEEVERS
2200	ROYAL OAKS	3607	SCHUSTER	2502	SEEVERS

5700		ROYAL	2203	3		SCOTLAND	2518	SEEVERS	
10110		ROYCE	232	3		SCOTLAND	2522	SEEVERS	
10117		ROYCE	241	4		SCOTLAND	2624	SEEVERS	
4334		RUSK	275	4		SCOTLAND	2714	SEEVERS	
4411		RUSK	277	5		SCOTLAND	2930	SEEVERS	
4414		RUSK	232	9		SCOTT	3054	SEEVERS	
3702		RUSKIN	234	1		SCOTT	1331	SELKIRK	
3709		RUSKIN	234	3		SCOTT	4111	SHADRACK	
3724		RUSKIN	241	8		SCOTT	2510	SHARON	
3238		RUTLEDGE	340	7		SCOUT	2512	SHARON	
3300		RUTLEDGE	351	7		SCOUT	2758	SHARON	
3306		RUTLEDGE	430	0		SCYENE	1716	SHAW	
3310		RUTLEDGE	440	1		SCYENE	1846	SHAW	
3315		RUTLEDGE	440	3		SCYENE	1910	SHAW	
3322		RUTLEDGE	722	5		SCYENE	1917	SHAW	
3323		RUTLEDGE	733	1		SCYENE	1964	SHAW	
3327		RUTLEDGE	733	9		SCYENE	1968	SHAW	
3441		RUTZ	780	0		SCYENE	2028	SHAW	
8143		RYLIE	800	0		SCYENE	1702	SHAW	
9557		RYLIE CREST	13	1		SEAGOVILLE	1940	SHAW	
10708		RYLIE CREST	134	4		SEAGOVILLE	7	SHAYNA	
506		SABINE	14	1	Ν	SEAGOVILLE	1222	SHEFFIELD	
1020		SABINE	23	5	Ν	SEAGOVILLE	1402	SHEFFIELD	
1031		SABINE	34	0		SEAGOVILLE	1408	SHEFFIELD	
3436		SHELDON	465	5		SILVER	4019	SOLOMAN	
3444		SHELDON	470	1		SILVER	4102	SOLOMAN	
3932		SHELLEY	480	0		SILVER	4135	SOLOMAN	
2113		SHELLHORSE	480	6		SILVER	4029	SONNY CIR	
2123		SHELLHORSE	480	7		SILVER	3703	SONORA	
2130		SHELLHORSE	482	0		SILVER	3934	SONORA	
2140		SHELLHORSE	483	1		SILVER	3935	SONORA	
2206		SHELLHORSE	940	6		SILVER FALLS	1802	SOUTH	
2212		SHELLHORSE	402	0		SILVERHILL	1804	SOUTH	
2218		SHELLHORSE	241	1		SIMPSON STUART	1901	SOUTH	
23		SHEPHERD	241	7		SIMPSON STUART	2516	SOUTH	
3906		SHINDOLL	295	5		SIMPSON STUART	2524	SOUTH	
1711		SHORE	532	7		SIMPSON STUART	2934	SOUTH	
1715		SHORE	571	1		SINGLETON	3101	SOUTH	
1719	Е	SHORE	970	0		SKILLMAN	3116	SOUTH	
1619		SICILY	1400	0		SKYFROST	222	SOUTH SHORE	
1702	Е	SICILY	1430	0		SKYFROST	625	SOUTHEAST	
1702		SICILY	1451	5		SKYFROST	1717	SOUTHERLAND	
1715		SICILY	2403	3		SKYLARK DR	3158	SOUTHERN OAKS	
3517		SIDNEY	874	6		SLAY	3202	SOUTHERN OAKS	
3521		SIDNEY	875	2		SLAY	3234	SOUTHERN OAKS	

3527	SIDNEY	1514	SMOKE TREE	3292	SOUTHERN OAKS
3529	SIDNEY	1703	SMOKE TREE	2202	SOUTHLAND
3533	SIDNEY	1707	SMOKE TREE	2241	SOUTHLAND
3534	SIDNEY	1711	SMOKE TREE	2319	SOUTHLAND
3601	SIDNEY	1717	SMOKE TREE	2515	SOUTHLAND
3603	SIDNEY	1732	SMOKE TREE	2522	SOUTHLAND
3607	SIDNEY	1852	SMOKE TREE	2607	SOUTHLAND
3621	SIDNEY	1903	SMOKE TREE	2622	SOUTHLAND
3622	SIDNEY	1940	SMOKE TREE	2623	SOUTHLAND
3711	SIDNEY	1948	SMOKE TREE	2631	SOUTHLAND
3802	SIDNEY	3760	SOFT WIND	2714	SOUTHLAND
3926	SIDNEY	3623	SOFTCLOUD	2731	SOUTHLAND
2614	SILKWOOD	4510	SOLAR	2826	SOUTHLAND
2618	SILKWOOD	4534	SOLAR	2838	SOUTHLAND
2620	SILKWOOD	4534	SOLAR	405	SPARKS
2701	SILKWOOD	4535	SOLAR	418	SPARKS
2718	SILKWOOD	4542	SOLAR	433	SPARKS
2726	SILKWOOD	4543	SOLAR	442	SPARKS
2727	SILKWOOD	4550	SOLAR	505	SPARKS
2730	SILKWOOD	4553	SOLAR	622	SPARKS
2802	SILKWOOD	4557	SOLAR	624	SPARKS
2811	SILKWOOD	4600	SOLAR	421	SPARKS
2814	SILKWOOD	4603	SOLAR	6530	SPEIGHT
2818	SILKWOOD	4624	SOLAR	3707	SPENCE
2819	SILKWOOD	4002	SOLOMAN	3809	SPENCE
4635	SILVER	4006	SOLOMAN	3810	SPENCE
3818	SPENCE	4603	SPRING GARDEN	3919	STANLEY SMITH
3819	SPENCE	4611	SPRING GARDEN	6625	STARKEY
3827	SPENCE	4631	SPRING GARDEN	2331	STARKS
3835	SPENCE	5508	SPRING VALLEY	2441	STARKS
3905	SPENCE	2714	SPRINGDALE	2510	STARKS
4006	SPENCE	3021	SPRINGVIEW	2511	STARKS
11521	SPENCE	3026	SPRINGVIEW	2538	STARKS
6105	SPORTSMANS	3211	SPRINGVIEW	2707	STARKS
6111	SPORTSMANS	3240	SPRINGVIEW	2315	STARKS
6115	SPORTSMANS	3327	SPRINGVIEW	2331	STARKS
6121	SPORTSMANS	3337	SPRINGVIEW	2336	STARKS
6125	SPORTSMANS	3347	SPRINGVIEW	2412	STARKS
6131	SPORTSMANS	3350	SPRINGVIEW	2424	STARKS
6135	SPORTSMANS	3360	SPRINGVIEW	2425	STARKS
6141	SPORTSMANS	3361	SPRINGVIEW	2702	STARKS
6145	SPORTSMANS	2865	SPRUCE VALLEY	2635	STARKS
6151	SPORTSMANS	2925	SPRUCE VALLEY	2627	STARKS
6155	SPORTSMANS	2925	SPRUCE VALLEY	2344	STARKS
6165	SPORTSMANS	2925	SPRUCE VALLEY	2415	STARKS

6171	SPORTSMANS	348	S	ST AUGUSTINE	2404		STARKS
6181	SPORTSMANS	1101		ST AUGUSTINE	2406		STARKS
6211	SPORTSMANS	1337		ST AUGUSTINE	2410		STARKS
6221	SPORTSMANS	1619	S	ST AUGUSTINE	2440		STARKS
6231	SPORTSMANS	1925	S	ST AUGUSTINE	319		STARR
6241	SPORTSMANS	2237	Ν	ST AUGUSTINE	3731		STATE OAK
3303	SPRING	2945	S	ST AUGUSTINE	816		STELLA
3304	SPRING	5259		ST CHARLES	1315		STELLA
3310	SPRING	2411		ST CLAIR	1406		STELLA
3319	SPRING	2415	S	ST CLAIR	1451		STELLA
3331	SPRING	2416		ST CLAIR	2522		STEPHENSON
3335	SPRING	2425		ST CLAIR	2529		STEPHENSON
3524	SPRING	2434		ST CLAIR	2711		STEPHENSON
3619	SPRING	2437		ST CLAIR	2727		STEPHENSON
3623	SPRING	2439		ST CLAIR	4		STILLWELL
3627	SPRING	2521		ST CLAIR	5		STILLWELL
3804	SPRING	2517		ST CLAIR	1425		STIRLING
3808	SPRING	2425		ST CLAIR	1444		STIRLING
3900	SPRING	2421		ST CLAIR	4611		STOKES
3905	SPRING	2413		ST CLAIR	4616		STOKES
4237	SPRING	2414		ST CLAIR	4640		STOKES
4304	SPRING	2422		ST CLAIR	4646		STOKES
4326	SPRING	2428		ST CLAIR	4648		STOKES
4334	SPRING	2506		ST CLAIR	4708		STOKES
4335	SPRING	2418		ST CLAIR	4716		STOKES
4723	SPRING	407		ST MARY	4719		STOKES
4803	SPRING	3820		STANLEY SMITH	4720		STOKES
4927	SPRING	3914		STANLEY SMITH	4723		STOKES
4729	STOKES	2404		SYLVIA	5232		TERRY
4735	STOKES	2432		SYLVIA	2049		THEDFORD
4743	STOKES	2517		SYLVIA	909		THELMA
4748	STOKES	2517		SYLVIA	3209		THOMAS
4751	STOKES	2429		TALCO DR	2431		THROCKMORTON
4752	STOKES	2210		TALLYHO	216	S	TILLERY
4803	STOKES	2214		TALLYHO	218	Ν	TILLERY
4804	STOKES	2403		TALLYHO	802	Ν	TILLERY
8123	STONEHURST	2407		TALLYHO	1116		TILLERY
1741	STONEMAN	2410		TALLYHO	1120		TILLERY
1010	STONEWALL	2411		TALLYHO	3502	S	TIOGA
1	STRAUS RD	2415		TALLYHO	3312	Ν	ΤΟΚΑΥ
1038	STRICKLAND	2419		TALLYHO	3316		ΤΟΚΑΥ
1402	STRICKLAND	2430		TALLYHO	3317		TOKAY
1404	STRICKLAND	2435		TALLYHO	3320		ΤΟΚΑΥ
1411	STRICKLAND	503		ТАМА	3321		ΤΟΚΑΥ
4500	STROBEL	524		ТАМА	3324		ΤΟΚΑΥ
						_	

4907	STROBEL	100		TAMALPAIS	3325	ΤΟΚΑΥ
4915	STROBEL	99999		TAMALPAIS	3328	ΤΟΚΑΥ
4919	STROBEL	2603		TANNER	3329	ΤΟΚΑΥ
4	STRONG	2636		TANNER	3332	ΤΟΚΑΥ
2416	SUE	2643		TANNER	3333	ΤΟΚΑΥ
8116	SUETELLE	812		TARRYALL	3336	TOKAY
1861	SUMMIT	818		TARRYALL	3337	TOKAY
1725	SUNBEAM	925		TARRYALL	3341	TOKAY
1807	SUNBEAM	101		TATUM	3342	ΤΟΚΑΥ
2322	SUNBEAM	703		TATUM	3345	ΤΟΚΑΥ
2324	SUNBEAM	6907	S	TAYLOE	3346	TOKAY
2424	SUNBEAM	8773	Ν	TEAGARDEN	3349	ΤΟΚΑΥ
2426	SUNBEAM	6309		TEAGUE	3352	ΤΟΚΑΥ
2427	SUNBEAM	6311		TEAGUE	12	TOLUCA
2428	SUNBEAM	6317		TEAGUE	1710	TOLUCA
2430	SUNBEAM	6418		TEAGUE	1720	TOLUCA
2516	SUNBEAM	6419		TEAGUE	3230	TOPEKA
2550	SUNBEAM	6510		TEAGUE	1718	TORONTO
3218	SUNNYVALE	6530		TEAGUE	1731	TORONTO
3814	SUNNYVALE	3906		TELEPHONE	1835	TORONTO
18	SUNSET VILLAGE	1302		TEMPEST	1836	TORONTO
237	SUNSET	1306		TEMPEST	1848	TORONTO
2807	SUTTON	1454		TEMPEST	1950	TORONTO
2819	SUTTON	2940		TERMINAL	2009	TORONTO
2823	SUTTON	116		TERRACE	2014	TORONTO
2728	SWANSON	239		TERRACE	3402	TORONTO
2803	SWANSON	3431		TERRELL	3403	TORONTO
2806	SWANSON	3535		TERRELL	3407	TORONTO
3354	SYLVAN	4801		TERRY	3423	TORONTO
4244	SYLVESTER	5102		TERRY	3519	TORONTO
3540	TORONTO	2561		TUNE	3806	VANDERVOORT
3548	TORONTO	2566		TUNE	3810	VANDERVOORT
3561	TORONTO	2574		TUNE	3914	VANDERVOORT
3618	TORONTO	21		TURFWAY	4010	VANDERVOORT
3619	TORONTO	3107		TUSKEGEE	3129	VANNERSON
3624	TORONTO	3112		TUSKEGEE	3141	VANNERSON
3632	TORONTO	3114		TUSKEGEE	7342	VECINO
3719	TORONTO	3208		TUSKEGEE	114	VENTURA
5803	TORONTO	3217		TUSKEGEE	2	VERDE
900063	TOWNE HOUSE	3224		TUSKEGEE	4	VERDE
6030	TRACY	3226		TUSKEGEE	4610	VERDUN
6034	TRACY	3228		TUSKEGEE	4635	VERDUN
6102	TRACY	1110		TYLER	801	VERMONT
6314	TRACY	2526		TYLER	813	VERMONT
6316	TRACY	5406		UNIVERSITY HILLS	1013	VERMONT

6342	TRACY	9	S	UNKNOWN	1126		VERMONT
9711	TRAVIS	3007		URBAN	5029		VETERANS
9715	TRAVIS	3107	S	URBAN	5143		VETERANS
9719	TRAVIS	3115		URBAN	4213		VICTOR
9723	TRAVIS	2611		VALENTINE	4616		VICTOR
9727	TRAVIS	2726		VALENTINE	9999		VIDA
9731	TRAVIS	2802		VALENTINE	13000		VIDA
4709	TREMONT	2811		VALENTINE	2726		VILBIG
3300	TRINITY GATE	2814		VALENTINE	3106		VILBIG
3400	TRINITY GATE	2822		VALENTINE	3110		VILBIG
7903	TROJAN	2907		VALENTINE	3118		VILBIG
7912	TROJAN	2926		VALENTINE	3205		VILBIG
7928	TROJAN	3027		VALENTINE	3401		VILBIG
7931	TROJAN	3041		VALENTINE	3510		VILBIG
7936	TROJAN	3015		VALENTINE	3705		VILBIG
7955	TROJAN	2702		VALENTINE	3722		VILBIG
7959	TROJAN	2823		VALENTINE	1730		VILBIG
7960	TROJAN	1301		VALLEY	3300		VILBIG
2813	TROY	1303		VALLEY	3502		VILBIG
2819	TROY	1306		VALLEY	3335		VILBIG
2823	TROY	1307		VALLEY	3339		VILBIG
1708	TRUNK	1314		VALLEY	3831		VINEYARD
1818	TRUNK	1316		VALLEY	3922		VINEYARD
1822	TRUNK	1335		VALLEY	4006		VINEYARD
4011	TRUNK	40		VALLEY MILLS	4011		VINEYARD
4042	TUMALO	42		VALLEY MILLS	3826		VINEYARD
1702	TUNE	45		VALLEY MILLS	3906		VINEYARD
1925	TUNE	47		VALLEY MILLS	1413		W AIRPORT FWY
2329	TUNE	9652		VALLEY MILLS	322		W BROWNLEE
2402	TUNE	820		VAN BUREN	202		W MAIN ST
2446	TUNE	5611		VAN WINKLE	1335		WACO
2471	TUNE	3716	Ν	VANDERVOORT	1415		WACO
1522	WACO	1104		WAYNE ST	2874		WESTRIDGE
1611	WACO	373	Ν	WEAVER	9013		WESTSIDE
1614	WACO	3122	S	WEISENBERGER	9014		WESTSIDE
1706	WACO	3519		WEISENBERGER	15		WESTWAY
8822	WADLINGTON	3916		WEISENBERGER	1294		WHISPERING
5006	WADSWORTH	3813		WEISENBERGER	1	Ν	WHISPERING OAKS
4503	WAHOO	3017		WEISENBERGER	1507		WHITAKER
4515	WAHOO	4026		WEISENBERGER	1503		WHITAKER
4519	WAHOO	4130		WEISENBERGER	8916		WHITEHALL
4523	WAHOO	2521		WELLS	9216		WHITEHALL
4535	WAHOO	2527		WELLS	9222		WHITEHALL
4531	WAHOO	2531		WELLS	9428		WHITEHALL
3808	WALDRON	2533		WELLS	920		WHITEHALL

3918		WALDRON	2519		WELLS	2837	WHITEWOOD
4039		WALKER	2517		WELLS	1110	WHITLEY
907		WALKWAY	3217		WENDELKIN	1000	WILD BRICK
1012		WALKWAY	3317		WENDELKIN	3806	WILDER
1621		WALMSLEY	3401		WENDELKIN	2234	WILHURT
54		WALNUT	3417		WENDELKIN	2235	WILHURT
1715		WARREN	3624		WENDELKIN	2243	WILHURT
2409		WARREN	3741		WENDELKIN	2246	WILHURT
2413		WARREN	3425		WENDELKIN	2247	WILHURT
2614		WARREN	3514		WENDELKIN	2251	WILHURT
2617		WARREN	3518		WENDELKIN	2314	WILHURT
2625		WARREN	3636		WENDELKIN	2318	WILHURT
2631		WARREN	3722		WENDELKIN	2414	WILHURT
2701		WARREN	3730		WENDELKIN	2507	WILHURT
3021		WARREN	8103		WES HODGES	2515	WILHURT
2625		WARREN	8107		WES HODGES	2535	WILHURT
2631		WARREN	8111		WES HODGES	2607	WILHURT
3004		WARREN	8119		WES HODGES	2619	WILHURT
1627		WARSAW	8120		WES HODGES	2631	WILHURT
1337		WASCO	8123		WES HODGES	2747	WILHURT
1345		WASCO	8124		WES HODGES	2921	WILHURT
1346		WASCO	8127		WES HODGES	2926	WILHURT
1349		WASCO	8128		WES HODGES	3400	WILHURT
1365		WASCO	8131		WES HODGES	3529	WILHURT
1438		WASCO	8132		WES HODGES	9025	WILLOUGHBY
10327		WATERBURY	4242		WESTCLIFF	9031	WILLOUGHBY
5043		WATSON	24		WESTERHAM	121	WILMER KLEBERG
5102		WATSON	25		WESTERHAM	5522	WILSON
5127		WATSON	33		WESTERHAM	5526	WILSON
5018		WATSON	34		WESTERHAM	5530	WILSON
235	S	WAVERLY	35		WESTERHAM	5534	WILSON
902	S	WAVERLY	36		WESTERHAM	5703	WILSON
1009		WAVERLY	4105		WESTMORELAND	5707	WILSON
1703		WAVERLY	3125	Ν	WESTMORELAND	5711	WILSON
5805		WILSON	603	Е	WOODIN	4226	YORK
5809		WILSON	822	Е	WOODIN	434	YOUNGSTOWN
5813		WILSON	907	Е	WOODIN	525	YOUNGSTOWN
5903		WILSON	915	Е	WOODIN	8316	YUKON
5907		WILSON	1125		WOODIN	8320	YUKON
5919		WILSON	1227		WOODIN	8324	YUKON
6105		WIN ONLY	1229	Е	WOODIN	8325	YUKON
6106		WIN ONLY	1239	Е	WOODIN	8328	YUKON
6110		WIN ONLY	1531	Е	WOODIN	8332	YUKON
6111		WIN ONLY	1615	Е	WOODIN	8338	YUKON
6115		WIN ONLY	1619	Е	WOODIN	8339	YUKON

6116		WIN ONLY	1623	Е	WOODIN	8343	YUKON
6121		WIN ONLY	1627	Е	WOODIN	8344	YUKON
6122		WIN ONLY	9999	Е	WOODLEAF	8350	YUKON
6125		WIN ONLY	515		WOODMONT	8357	YUKON
6130		WIN ONLY	647		WOODMONT	8360	YUKON
6131		WIN ONLY	5316	Е	WOODSBORO	708	ZANG
6135		WIN ONLY	1931		WOODY	4705	ZEALAND
6136		WIN ONLY	500		WORTH	4737	ZEALAND
6140		WIN ONLY	5115		WYNELL	4741	ZEALAND
6141		WIN ONLY	5117		WYNELL	4745	ZEALAND
6146		WIN ONLY	5119		WYNELL	4807	ZEALAND
6150		WIN ONLY	9011		WORTH	4812	ZEALAND
6156		WIN ONLY	4511		YANCY	4816	ZEALAND
6160		WIN ONLY	4531		YANCY	4820	ZEALAND
6161		WIN ONLY	4536		YANCY	4824	ZEALAND
6164		WIN ONLY	4543		YANCY	4828	ZEALAND
6165		WIN ONLY	4544		YANCY	3331	ZELMA
6170		WIN ONLY	4548		YANCY		
6171		WIN ONLY	4709		YANCY		
1		WINNETKA	4739		YANCY		
1614	Ν	WINNETKA	4749		YANCY		
1618	Ν	WINNETKA	4754		YANCY		
2411	Ν	WINNETKA	4758		YANCY		
2509	Ν	WINNETKA	4766		YANCY		
3331	Ν	WINNETKA	4808		YANCY		
904	Ν	WINSTON	3510		YORK		
4835	Ν	WISTERIA	3518		YORK		
820		WIXOM	3531		YORK		
830		WIXOM	3615		YORK		
905		WOODACRE	3616		YORK		
508		WOODBINE	3618		YORK		
559		WOODBINE	3622		YORK		
623		WOODBINE	3624		YORK		
709		WOODBINE	3701		YORK		
520		WOODBINE	3703		YORK		
26		WOODED GATE	3719		YORK		

ATTACHMENT D POTENTIAL LAND BANK LOTS SUBMITTED FY 2003-04 TO FY 2014-15

4210	1 ST	2626	EXETER	3523	MEYERS
4215	1 ST	2631	EXETER	3055	MICHIGAN
4226	1 ST	2743	EXETER	3302	MICHIGAN
2714	1 ST	2515	EXLINE	1143	MISSOURI
329	10TH	2534	EXLINE	1643	MISSOURI
405	10TH	2603	EXLINE	2728	MITCHELL
627	10TH	2607	EXLINE	2111	MOFFATT
1124	10TH E	2622	EXLINE	2211	MOFFATT
1031	11TH	2722	EXLINE	2222	MOFFATT
1125	11TH E	2725	EXLINE	2226	MOFFATT
1709	4 TH	2726	EXLINE	2230	MOFFATT
1916	4 TH	2730	EXLINE	2235	MOFFATT
618	5 TH	2731	EXLINE	2242	MOFFATT
2436	51 ST	2734	EXLINE	2302	MOFFATT
2506	51 ST	2514	EXLINE	2302	MOFFATT
2627	52 ND			2303	MOFFATT
3217	52 ND	2540	EXLINE	2314	MOFFATT
2516	56 TH	2735	EXLINE	2322	
		2535	EXLINE		MOFFATT
316	6 TH	526	EZEKIAL	2427	MOFFATT
401	8 TH	618	EZEKIAL	2431	MOFFATT
521	8 TH	731	EZEKIAL	1403	MONTAGUE
424	9 TH	746	EZEKIAL	2017	MONTCLAIR
701	9 TH	747	EZEKIAL	2021	MONTCLAIR
731	9 TH	750	EZEKIAL	4003	MONTIE
1439	ADELAIDE	754	EZEKIAL	4018	MONTIE
3907	AGNES	1339	FAIRVIEW	4022	MONTIE
4002	AGNES	1510	FAIRVIEW	4311	MONTIE
2722	ALABAMA	5403	FANNIE	329	MOORE
2847	ALABAMA	5406	FANNIE	333	MOORE
2900	ALABAMA	5410	FANNIE	406	MOORE
2926	ALABAMA	5524	FANNIE	410	MOORE
2935	ALABAMA	2810	FARRAGUT	413	MOORE
2939	ALABAMA	2812	FARRAGUT	424	MOORE
3038	ALABAMA	2315	FATIMA	501	MOORE
3042	ALABAMA	2323	FATIMA	503	MOORE
1514	ALASKA	2403	FATIMA	508	MOORE
1631	ALASKA	2639	FATIMA	523	MOORE
2006	ALASKA	424	FAULK	603	MOORE
2720	ALASKA	508	FAULK	607	MOORE
2927	ALASKA	532	FAULK	612	MOORE
3036	ALASKA	540	FAULK	613	MOORE
3123	ALASKA	544	FAULK	614	MOORE
403	ALBRIGHT	545	FAULK	734	MOORE
405	ALBRIGHT	1407	FAYETTE	2738	MORNING
410	ALBRIGHT	1415	FAYETTE	2811	MORNING
414	ALBRIGHT	4533	FELLOWS	1722	MORRELL
415	ALBRIGHT	4728	FELLOWS	1726	MORRELL
_					

2221	ANDERSON	4752	FELLOWS	1506	MORRIS
2239	ANDERSON	4812	FELLOWS	1512	MORRIS
2241	ANDERSON	4816	FELLOWS	1710	MORRIS
2245	ANDERSON	4820	FELLOWS	1714	MORRIS
2402	ANDERSON	4832	FELLOWS	1838	MORRIS
2629	ANDERSON	2415	FELTON	1847	MORRIS
2663	ANDERSON	2414	FELTON	1901	MORRIS
2715	ANDERSON	728	FERNWOOD	1912	MORRIS
1815	ANGELINA	2521	FERNWOOD	1920	MORRIS
1832	ANGELINA	2638	FERNWOOD	1925	MORRIS
1834	ANGELINA	2709	FERNWOOD	1929	MORRIS
	ANGELINA	2709	FERNWOOD	2011	MORRIS
1838					
1855	ANGELINA	2719	FERNWOOD	2017	MORRIS
1922	ANGELINA	2900	FERNWOOD	2020	MORRIS
1941	ANGELINA	3001	FERNWOOD	2026	MORRIS
1955	ANGELINA	3217	FERNWOOD	3420	MORRIS
1962	ANGELINA	301	FIDELIS	3542	MORRIS
1966	ANGELINA	1311	FITZHUGH	3606	MORRIS
1967	ANGELINA	1331	FITZHUGH	3610	MORRIS
1974	ANGELINA	1625	FITZHUGH	3639	MORRIS
2005	ANGELINA	3706	FITZHUGH	3701	MORRIS
2017	ANGELINA	3608	FITZHUGH, S.	3741	MORRIS
2024	ANGELINA	1527	FLEETWOOD	4731	MORRIS
2027	ANGELINA	1625	FLEETWOOD	4853	MORRIS
2028	ANGELINA	1634	FLEETWOOD	1018	MORROCO, N.
2032	ANGELINA	1336	FLETCHER	2206	MOUSER
2037	ANGELINA	1322	FOLEY	1809	MUNCIE
2059	ANGELINA	2423	FONVILLE	1922	MUNCIE
1503	ANN ARBOR	1526	FORDHAM	1923	MUNCIE
1514	ANN ARBOR	1531	FORDHAM	4316	MYRTLE
1522	ANN ARBOR	1554	FORDHAM	6318	MYRTLE
1955	ANN ARBOR	1555	FORDHAM	2446	NAOMA
1959	ANN ARBOR	2110	FORDHAM	3116	NAVARO
1961	ANN ARBOR	2118	FORDHAM	3226	NAVARO
1965	ANN ARBOR	2110		3234	
			FORDHAM		NAVARO
2107		2302	FORDHAM	3406	NAVARO
2219	ANN ARBOR	2406	FORDHAM	731	NEOMI
2251	ANN ARBOR	2806	FORDHAM	531	NOMAS
2528	ANN ARBOR	2807	FORDHAM	1418	NOMAS
2723	ANN ARBOR	1223	FORESTER	1525	NOMAS
2773	ANN ARBOR	3510	FRANK	1710	NOMAS
3827	ARANSAS	3604	FRANK	1714	NOMAS
4103	ARANSAS	3607	FRANK	1730	NOMAS
4114	ARANSAS	3714	FRANK	1816	NOMAS
2111	ARDEN	3807	FRANK	1970	NOMAS
2119	AREBA	4117	FRANK	2010	NOMAS
2609	ARIZONA	4215	FRANK	2014	NOMAS

2914	ARIZONA	4303	FRANK	2021	NOMAS
3047	ARIZONA	4314	FRANK	3316	NOMAS
3328	ARIZONA	4326	FRANK	3320	NOMAS
4510	ASH	4343	FRANK	3321	NOMAS
5407	ASH	4347	FRANK	3324	NOMAS
3604	ATLANTA	4409	FRANK	3431	NOMAS
3619	ATLANTA	4414	FRANK	3528	NOMAS
5301	AUDREY	4415	FRANK	3529	NOMAS
229	AVE A	4418	FRANK	3615	NOMAS
315	AVE A	4431	FRANK	3715	NOMAS
323	AVE A	4435	FRANK	3718	NOMAS
331	AVE A	4504	FRANK	4705	NOME
426	AVE A	4507	FRANK	4711	NOME
427	AVE A	4535	FRANK	4723	NOME
430	AVE A	4602	FRANK	4744	NOME
431	AVEA	4711	FRANK	4832	NOME
441	AVE A	4726	FRANK	4836	NOME
1703	AVE B	3710	FRANK	4843	NOME
1721	AVE B	3610	FRANK	4748	NOME
1727	AVE B	2719	FRAZIER	2834	OAKDALE
1731	AVE B	2726	FRAZIER	1326	OAKLEY
1742	AVE B	2915	FRAZIER	1330	OAKLEY
1806	AVE B	4838	FRIO	1406	OAKLEY
324	AVE E	3507	FUREY	3021	OBENCHAIN
355	AVEE	4002	FUREY	3713	ODESSA
402	AVEE	4010	FUREY	3719	ODESSA
414	AVEE	4015	FUREY	4103	ODESSA
419	AVEE	4103	FUREY	4142	ODESSA
426	AVEE	4109	FUREY	8621	ODOM
435	AVEE	4127	FUREY	1242	OHIO
444	AVEE	4130	FUREY	1539	OHIO
	AVE F	1723	GALLAGHER	1547	OHIO
323	AVE G	1823	GALLAGHER	1538	OHIO, E.
607	AVE G	1835	GALLAGHER	3708	OPAL
418	AVE H	1843	GALLAGHER	3710	OPAL
419	AVE H	1908	GALLAGHER	3714	OPAL
516	AVE H	1911	GALLAGHER	3723	OPAL
523	AVE H	1913	GALLAGHER	3801	OPAL
402	AVE J	1955	GALLAGHER	3810	OPAL
403	AVE J	1961	GALLAGHER	3816	OPAL
431	AVE J	1967	GALLAGHER	3822	OPAL
316	AVE J	3710	GALLAGHER	3831	OPAL
323	AVEL	3739	GALLAGHER	4117	OPAL
525 506	AVE L	1107	GALLOWAY	4207	OPAL
508 510	AVEL			4207 4214	OPAL
518	AVEL	2345 2223	GANDEN GARDEN	4214	OPAL
	AZTEC	2223	GARDEN	4234 4243	OPAL
7202	,,,,,,,,,,,,,,,,,,,,,,,,,,,,,,,,,,,,,,,	2201		7270	
_					

4249	AZTEC	2238	GARDEN	4507	OTTAWA
3914	BALCH	2246	GARDEN	1618	OVERTON
4422	BALDWIN	2254	GARDEN	1623	OVERTON
4423	BALDWIN	2403	GARDEN	2307	OVERTON
4507	BALDWIN	2407	GARDEN	2730	OVERTON
4518	BALDWIN	2424	GARDEN	2835	OVERTON
4701	BALDWIN	2425	GARDEN	3418	OVERTON
4707	BALDWIN	942	GARDENVIEW	2803	OVERTON, E
4712	BALDWIN	4529	GARLAND	1418	OWEGA
4715	BALDWIN	4531	GARLAND	1442	OWEGA
4723	BALDWIN	4600	GARLAND	1510	OWEGA
4727	BALDWIN	4611	GARLAND	1542	OWEGA
4735	BALDWIN	5409	GARLAND	1422	OWEGA
4803	BALDWIN	4513	GARRISON	1426	OWEGA
4806	BALDWIN	4516	GARRISON	4617	OWENWOOD
4823	BALDWIN	4602	GARRISON	4705	OWENWOOD
4863	BALDWIN	1523	GARZA	4818	OWENWOOD
4869	BALDWIN	1525	GARZA	4822	OWENWOOD
4134	BALL	1529	GARZA	4838	OWENWOOD
4161	BALL	1618	GARZA	1414	PADGITT
1118	BALLARD	1630	GARZA	1534	PADGITT
710	BANK	1634	GARZA	3612	PALACIOS
1401	BANK	1635	GARZA	3719	PALACIOS
1420	BANK	1719	GARZA	4003	PALACIOS
1429	BANK	1723	GARZA	2652	PALL MALL
1641	BANNOCK	1730	GARZA	2656	PALL MALL
1407	BARRY	1733	GARZA	2719	PALL MALL
1437	BARRY	1739	GARZA	2723	PALL MALL
1449	BARRY	1742	GARZA	1805	PARK ROW
1501	BARRY	1751	GARZA	1819	PARK ROW
4844	BARTLETT	1815	GARZA	2723	PARK ROW
805	BAYONNE	1610	GARZA	2532	PARK ROW
811	BAYONNE	2911	GAY	2708	PARNELL
818	BAYONNE	1238	GEORGIA	2722	PARNELL
916	BAYONNE	1410	GEORGIA	2724	PARNELL
1121	BAYONNE	1514	GEORGIA	2820	PARNELL
1610	BAYSIDE	1537	GEORGIA	3510	PARNELL
1619	BAYSIDE	2711	GERTRUDE	4831	PARRY
1623	BAYSIDE	2515	GHENT	4907	PARRY
1702	BAYSIDE	2519	GHENT	4910	PARRY
1711	BAYSIDE	2526	GHENT	2611	PARSONS
1715	BAYSIDE	2542	GHENT	2703	PARSONS
1834	BAYSIDE	2622	GHENT	2712	PARSONS
1836	BAYSIDE	4116	GLADEWATER	2715	PARSONS
1843	BAYSIDE	4126	GLADEWATER	2723	PARSONS
1847	BAYSIDE	4154	GLADEWATER	9999	PARSONS
1909	BAYSIDE	4170	GLADEWATER	2708	PARSONS
_					_

1911	BAYSIDE	4227	GLADEWATER	2711	PARSONS
1918	BAYSIDE	5722	GLEN FOREST	3333	PARVIA
2019	BAYSIDE	1306	GLIDDEN	1307	PEABODY
3326	BEALL	1327	GLIDDEN	1313	PEABODY
3330	BEALL	3206	GOLDSPIER	1325	PEABODY
3435	BEALL	3211	GOLDSPIER	1404	PEABODY
3023	BEAUCHAMP	2310	GOOCH	1709	PEABODY
3067	BEAUCHAMP	2403	GOOCH	1812	PEABODY
3421	BEAUCHAMP	2701	GOOCH	2300	PEABODY
724	BECKLEY	2825	GOOCH	2408	PEABODY
728	BECKLEY	2715	GOODWILL	2413	PEABODY
3712	BEDFORD	2722	GOODWILL	2525	PEABODY
5238	BEEMAN	2723	GOODWILL	2529	PEABODY
7041	BENNING	2700	GOULD	2533	PEABODY
3427	BERNAL	2710	GOULD	1637	PEAR
3439	BERNAL	2712	GOULD	1713	PEAR
3508	BERTRAND	2716	GOULD	400	PECAN
3520	BERTRAND	2724	GOULD	402	PECAN
3614	BERTRAND	2727	GOULD	410	PECAN
3723	BERTRAND	2733	GOULD	411	PECAN
4302	BERTRAND	2703	GRAFTON	413	PECAN
4306	BERTRAND	608	GRAHAM	416	PECAN
4318	BERTRAND	702	GRAHAM	606	PEMBERTON
4322	BERTRAND	710	GRAHAM	3533	PENELOPE
634	BETHPAGE	1822	GRAND	3602	PENELOPE
714	BETHPAGE	2524	GRAND	3603	PENELOPE
707	BETHPAGE	1215	GRANT	3627	PENELOPE
2208	BETHURUM	1309	GRANT	3631	PENELOPE
2214	BETHURUM	1313	GRANT	3718	PENELOPE
2216	BETHURUM	1326	GRANT	3719	PENELOPE
2218	BETHURUM	1345	GRANT	3815	PENELOPE
2302	BETHURUM	1361	GRANT	3819	PENELOPE
2311	BETHURUM	2226	GREER	3922	PENELOPE
2313	BETHURUM	2220	GREER	4337	PENELOPE
2336	BETHURUM	3224	GUNTER	3707	PENELOPE
2743	BETHURUM	4538	GURLEY	3614	PENELOPE
903	BETTERTON	3306	HAMILTON	1308	PENNELOPE
6520	BEXAR	3523	HAMILTON	1313	PENNSYLVANIA
6526	BEXAR	3702	HAMILTON	1317	PENNSYLVANIA
6702	BEXAR	3702	HAMILTON	1325	PENNSYLVANIA
6812	BEXAR	3726	HAMILTON	2525	PENNSYLVANIA
1518	BICKERS	3909	HAMILTON	2525	PENNSYLVANIA
1526 1521	BICKERS	3912 2025		2722	
1531 1606	BICKERS	3925 4105		2812	PENNSYLVANIA
1606 1615	BICKERS	4105	HAMILTON	2822	PENNSYLVANIA
1615 1622	BICKERS	4226		2836 2105	
1623	BICKERS	4309	HAMILTON	3105	PENNSYLVANIA

1626	BICKERS	4314	HAMILTON	3117	PENNSYLVANIA
1719	BICKERS	4321	HAMILTON	2414	PENNSYLVANIA
1822	BICKERS	4343	HAMILTON	2908	PENNSYLVANIA
1831	BICKERS	4403	HAMILTON	4508	PHILIP
1906	BICKERS	4410	HAMILTON	4515	PHILIP
1910	BICKERS	4414	HAMILTON	4520	PHILIP
1918	BICKERS	4418	HAMILTON	4523	PHILIP
1930	BICKERS	3123	HAMMERLY	4524	PHILIP
1956	BICKERS	3408	HAMMERLY	4530	PHILIP
3634	BICKERS	4013	HAMMERLY	4531	PHILIP
3638	BICKERS	4013	HAMMERLY	4603	PHILIP
	BICKERS		HAMMERLY	4003	PHILIP
3642 3702		4033		4911	PHILIP
	BICKERS	4123			
3734	BICKERS	4143	HAMMERLY	5119	PHILIP
3738	BICKERS	3601	HANCOCK	1617	PINE
3317	BIGLOW	3811	HANCOCK	2232	PINE
3907	BIGLOW	3926	HANCOCK	2233	PINE
4002	BIGLOW	3906	HANCOCK	2522	PINE
4151	BIGLOW	3625	HANCOCK	3218	PINE
4155	BIGLOW	3617	HANCOCK	3319	PINE
4159	BIGLOW	2327	HARDING	3335	PINE
4175	BIGLOW	2340	HARDING	3635	PINE
4207	BIGLOW	2344	HARDING	3642	PINE
4208	BIGLOW	2414	HARDING	3710	PINE
4231	BIGLOW	1423	HARLANDALE	3714	PINE
2408	BIRMINGHAM	1907	HARLANDALE	3802	PINE
2521	BIRMINGHAM	2314	HARLANDALE	3817	PINE
2825	BIRMINGHAM BIRMINGHAM BIRMINGHAM	2431	HARLANDALE	3902	PINE
2931	BIRMINGHAM	2915	HARLANDALE	3906	PINE
3020	BIRMINGHAM	3014	HARLANDALE	4002	PINE
3025	BIRMINGHAM	3328	HARLANDALE	4010	PINE
2700	BIRMINGHAM	3714	HARLINGEN	2603	PINE
2401	BIRMINGHAM	3803	HARLINGEN	2643	PINE
3836	BLACK OAK	3130	HARMON	5908	PLUM DALE
5868	BLUFFMAN	2122	HARRELL	5918	PLUM DALE
400	BOBBIE	2819	HARSTON	6043	PLUM DALE
403	BOBBIE	401	HART	6047	PLUM DALE
406	BOBBIE	407	HART	4116	PLUTO
412	BOBBIE	409	HART	3915	POLLY
417	BOBBIE	413	HART	3919	POLLY
418	BOBBIE	445	HART	3927	POLLY
5662	BON AIR	445 448	HART		
315	BONNIE VIEW	440 449	HART	3933 3425	POLLY PONDROM
345 240		452		1619	
349 405		455	HART	1717	POPLAR
405		3513	HARWOOD	2307	POPLAR
406	BONNIE VIEW	3521	HARWOOD	1002	PRAIRIE CREEK, N.
_					

426	BONNIE VIEW	3212	HASKELL	1651	PRESIDIO
431	BONNIE VIEW	3311	HASKELL	2727	PROSPERITY
434	BONNIE VIEW	2701	HASTINGS/Maurine F. Bailey	2759	PROSPERITY
438	BONNIE VIEW	2711	HASTINGS/Maurine F. Bailey	2763	PROSPERITY
443	BONNIE VIEW	2718	HASTINGS/Maurine F. Bailey	2771	PROSPERITY
1011	BONNIE VIEW	2727	HASTINGS/Maurine F. Bailey	2802	PROSPERITY
1235	BONNIE VIEW	2506	HATCHER	3022	PROSPERITY
3515	BOOKER	3515	HATCHER	3706	PROSPERITY
					PROSPERITY
3516	BOOKER	7610	HAZEL	3710	
3508	BOOKER	2703	HECTOR	1403	PUEBLO
3426	BORGER	2715	HECTOR	1414	PUEBLO
3607	BORGER	542	HELENA	1515	
3623	BORGER	734	HELENA	1720	PUEBLO
3627	BORGER	1331	HENDRICKS	1726	PUEBLO
5011	BOURQUIN	1352	HENDRICKS	1815	PUEBLO
5104	BOURQUIN	1405	HENDRICKS	1818	PUEBLO
5424	BOURQUIN	1612	HERALD	1822	PUEBLO
4711	BOWLING	1621	HERALD	1903	PUEBLO
3320	BRANTLEY	3819	HERRLING	1933	PUEBLO
4826	BRASHEAR	602	HIGH	1947	PUEBLO
4930	BRASHEAR	3536	HIGHLAND WOODS	1973	PUEBLO
6816	BRIERFIELD	1227	HILLBURN	2024	PUEBLO
7005 2702	BRIERFIELD BRIGHAM	1115 1032	HOBSON HOLCOMB	3314 3329	PUEBLO PUEBLO
2702	BRIGHAM	2703	HOLMES	3423	PUEBLO
2806	BRIGHAM	2708	HOLMES	3521	PUEBLO
2807	BRIGHAM	2716	HOLMES	3525	PUEBLO
2814	BRIGHAM	2814	HOLMES	3623	PUEBLO
2838	BRIGHAM	2820	HOLMES	3626	PUEBLO
2906	BRIGHAM	2824	HOLMES	3700	PUEBLO
2918	BRIGHAM	2828	HOLMES	4727	PUEBLO
2924	BRIGHAM		HOLMES		PUGET
1137	BRIGHTON	2913	HOLMES	3116	PUGET
2114	BRITTON	3012	HOLMES	3118	PUGET
2416	BRITTON	3012	HOLMES	3535	PUGET
2519	BRITTON	3221	HOLMES	4011	PUGET
2522	BRITTON	3412	HOLMES	4802	RAMONA
2526	BRITTON	3522	HOLMES		RAMSEY
2610	BRITTON	3526	HOLMES	3106 2453	RANDOLPH
2631	BRITTON	3734	HOLMES		RANDOLPH
		3833		2519	
2633	BRITTON		HOLMES	2531	
2715	BRITTON	3826	HOLMES	2551	RANDOLPH
2814	BRITTON	3830		4016	
2822	BRITTON	1510		563	RAYNELL
2903	BRITTON	1527	HOMELAND	607	RAYNELL
3106	BRITTON	1631	HOMELAND	650	RAYNELL
1116	BROCK	1716	HOMELAND	2835	REED

1120	BROCK	1722	HOMELAND	2923	REED
1123	BROCK	1811	HOMELAND	3014	REED
118	BROOKLYN	1815	HOMELAND	3018	REED
122	BROOKLYN	1831	HOMELAND	3022	REED
7720	BROWNSVILLE	1835	HOMELAND	3215	REED
7721	BROWNSVILLE	1850	HOMELAND	3220	REED
7724	BROWNSVILLE	1854	HOMELAND	3228	REED
7727	BROWNSVILLE	1918	HOMELAND	3231	REED
7735	BROWNSVILLE	1927	HOMELAND	3327	REED
7736	BROWNSVILLE	3702	HOMELAND	3335	REED
7807	BROWNSVILLE	2230	HOOPER	3600	REESE
7820	BROWNSVILLE	2246	HOOPER	3706	REESE
4018	BRUNDRETTE	2403	HOOPER	1403	RENNER
2313	BUDD	2431	HOOPER	1505	RENNER
2418	BUDD	2434	HOOPER	643	REYENELL
2711	BURGER	2439	HOOPER	2906	REYNOLDS
2818	BURGER	2445	HOOPER	3006	REYNOLDS
4635	BURMA	2510	HOOPER	3107	REYNOLDS
4704	BURMA	2514	HOOPER	3239	REYNOLDS
4726	BURMA	2530	HOOPER	730	RIDGE
4744	BURMA	2531	HOOPER	1221	RING
4745	BURMA	2532	HOOPER	2640	RIPPLE
4914	BURNSIDE	2535	HOOPER	3501	ROBERTS
4710	C.L. VEASEY	2555	HOOPER	3516	ROBERTS
1217	CALDWELL	2563	HOOPER	3927	ROBERTS
1231	CALDWELL	2607	HOOPER	4003	ROBERTS
1403	CALDWELL	2615	HOOPER	4006	ROBERTS
1419	CALDWELL	2622	HOOPER	4010	ROBERTS
1423	CALDWELL	1306	HUDSPETH	4014	ROBERTS
1425	CALDWELL	1314	HUDSPETH	2617	ROCHESTER
1521	CALDWELL	1323	HUDSPETH	2711	ROCHESTER
1530	CALDWELL	1326	HUDSPETH	2718	ROCHESTER
1534	CALDWELL	1415	HUDSPETH	2803	ROCHESTER
1536	CALDWELL	1438	HUDSPETH	2815	ROCHESTER
1542	CALDWELL	1527	HUDSPETH	2827	ROCHESTER
1554	CALDWELL	1606	HUDSPETH	2910	ROCHESTER
1614	CALDWELL	1607	HUDSPETH	2915	ROCHESTER
1814	CALYPSO	1642	HUDSPETH	2918	ROCHESTER
2022	CALYPSO	1710	HUDSPETH	2932	ROCHESTER
2054	CALYPSO	2003	HUDSPETH	3000	ROCHESTER
2058	CALYPSO	2135	HUDSPETH	3002	ROCHESTER
2510	CAMEL	2159	HUDSPETH	3006	ROCHESTER
2611	CAMEL	2203	HUDSPETH	3014	ROCHESTER
2614	CAMEL	7904	HULL	612	ROCKWOOD
2630	CAMEL	7905	HULL	709	ROCKWOOD
2732	CAMEL	7911	HULL	713	ROCKWOOD
2736	CAMEL	3607	HUMPHREY	717	ROCKWOOD
					_

6218	CANAAN	3727	HUMPHREY	725	ROCKWOOD
6906	CANAAN	3731	HUMPHREY	2715	ROGERS
6910	CANAAN	3735	HUMPHREY	2719	ROGERS
1615	CANADA	3746	HUMPHREY	2731	ROGERS
1622	CANADA	1930	HUNTINGDON	2530	ROMINE
1923	CANADA	2002	HUNTINGDON	2526	ROMINE
3343	CANADA	2006	HUNTINGDON	5120	ROSINE
3511	CANADA	832	HUTCHINS	5132	ROSINE
3611	CANADA	836	HUTCHINS	1423	ROWAN
3837	CANADA	910	HUTCHINS	1448	ROWAN
4007	CANAL	1230	HUTCHINS	1520	ROWAN
4215	CANAL	1403	HUTCHINS	1530	ROWAN
4235	CANAL	1321	HUTCHINS	3709	RUSKIN
4317	CANAL	2323	IDAHO	3238	RUTLEDGE
4319	CANAL	1918	IDAHO	3300	RUTLEDGE
4322	CANAL	3915	IDAHO	3314	RUTLEDGE
4328	CANAL	4527	IMPERIAL	3315	RUTLEDGE
4338	CANAL	4622	IMPERIAL	3323	RUTLEDGE
4611	CANAL	4630	IMPERIAL	3122	RUTZ
4615	CANAL	1938	INGERSOLL	3524	RUTZ
213	CANTY, E	2622	INGERSOLL	2515	SAMOA
2012	CANYON	4010	INGERSOLL	2517	SAMOA
2016	CANYON	1934	INGERSOLL	2519	SAMOA
2018	CANYON	1503	IOWA	5424	SANTA FE
2024	CANYON	2622	IROQUOIS	4807	SAPPHIRE
5127	CARDIFF	2807	IROQUOIS	4811	SAPPHIRE
4201	CARDINAL	4003	IVANHOE	2203	SCOTLAND
4205	CARDINAL	4014	IVANHOE	2211	SCOTLAND
4221	CARDINAL	4018	IVANHOE	2410	SCOTLAND
3204	CARL	4026	IVANHOE	2754	SCOTLAND
3208	CARL	7915	IVORY	2775	SCOTLAND
3605	CARL	7924	IVORY	2341	SCOTT
3607	CARL	7927	IVORY	2343	SCOTT
3614	CARL	7944	IVORY	2930	SEATON
3709	CARL	5035	IVY	6516	SEBRING
3724	CARL	5041	IVY	1331	SELKIRK
3802	CARL	5103	IVY	1702	SHAW
3814	CARL	1917	J.B. JACKSON	1707	SHAW
4211	CARL	3526	JAMAICA	1811	SHAW
4214	CARL	3711	JAMAICA	1818	SHAW
4215	CARL	3715	JAMAICA	1826	SHAW
4218	CARL	3803	JAMAICA	1917	SHAW
4230	CARL	3807	JAMAICA	1927	SHAW
4245	CARL	4018	JAMAICA	1940	SHAW
5809	CARLTON GARRETT	4114	JAMAICA	1942	SHAW
5814	CARLTON GARRETT	4343	JAMAICA	1943	SHAW
5902	CARLTON GARRETT	4346	JAMAICA	1964	SHAW
_					_

5908	CARLTON GARRETT	4352	JAMAICA	1976	SHAW
6205	CARLTON GARRETT	4406	JAMAICA	2013	SHAW
6207	CARLTON GARRETT	4427	JAMAICA	2020	SHAW
6212	CARLTON GARRETT	4431	JAMAICA	2124	SHELLHORSE
6307	CARLTON GARRETT	4518	JAMAICA	2130	SHELLHORSE
6310	CARLTON GARRETT	4526	JAMAICA	2140	SHELLHORSE
6212	CAROLTON GARRET	4606	JAMAICA	1619	SICILY
2621	CARPENTER	4705	JAMAICA	1623	SICILY
2647	CARPENTER	4426	JAMAICA	1627	SICILY
2719	CARPENTER	1323	JEFFERSON	1631	SICILY
2731	CARPENTER	2401	JEFFRIES	1707	SICILY
2819	CARPENTER	2405	JEFFRIES	3517	SIDNEY
3006	CARPENTER	2410	JEFFRIES	3521	SIDNEY
3205	CARPENTER	2414	JEFFRIES	3529	SIDNEY
3206	CARPENTER	2426	JEFFRIES	3533	SIDNEY
3303	CARPENTER	2431	JEFFRIES	3603	SIDNEY
3531	CARPENTER	2502	JEFFRIES	3621	SIDNEY
3711	CARPENTER	2505	JEFFRIES	3622	SIDNEY
3715	CARPENTER	2506	JEFFRIES	3711	SIDNEY
3801	CARPENTER	2514	JEFFRIES	3534	SIDNEY
4007	CARPENTER	2517	JEFFRIES	1002	SIGNET
4211	CARPENTER	2518	JEFFRIES	1006	SIGNET
4226	CARPENTER	2602	JEFFRIES	2614	SILKWOOD
4229	CARPENTER	2636	JEFFRIES	2618	SILKWOOD
4233	CARPENTER	3406	JEFFRIES	2620	SILKWOOD
1446	CARSON	2406	JEWELL	2718	SILKWOOD
1506	CARSON	604	JONELLE	2726	SILKWOOD
1527	CARSON	627	JONELLE	2727	SILKWOOD
2806	CARTER	648	JONELLE	2730	SILKWOOD
2810	CARTER	4614	JONES	2802	SILKWOOD
2818	CARTER	4731	JONES	2808	SILKWOOD
5815	CARY	2215	JORDAN	2811	SILKWOOD
2818	CASEY	2224	JORDAN	2814	SILKWOOD
3510	CAUTHORN	2225	JORDAN	2819	SILKWOOD
3614	CAUTHORN	2115	KATHLEEN	2820	SILKWOOD
3718	CAUTHORN	2125	KATHLEEN	2906	SILKWOOD
3907	CAUTHORN	2141	KATHLEEN	2922	SILKWOOD
1321	CEDAR HAVEN	2407	KATHLEEN	4600	SILVER
3303	CEDAR LAKE	2607	KATHLEEN	4604	SILVER
2707	CHARBA	2716	KEELER	4605	SILVER
2711	CHARBA	2728	KEELER	4609	SILVER
4514	CHERBOURG	2732	KEELER	4612	SILVER
4515	CHERBOURG	2913	KELLOGG	4631	SILVER
4525	CHERBOURG	6019	KEMROCK	4701	SILVER
4534	CHERBOURG	6434	KEMROCK	4800	SILVER
4538	CHERBOURG	6435	KEMROCK	4806	SILVER
4545	CHERBOURG	6505	KEMROCK	4807	SILVER
					_

4549	CHERBOURG	6511	KEMROCK	4812	SILVER
4608	CHERBOURG	6434	KEMROCK	4831	SILVER
4631	CHERBOURG	3509	KENILWORTH	4835	SILVER
4636	CHERBOURG	3623	KENILWORTH	4838	SILVER
4639	CHERBOURG	3706	KENILWORTH	2403	SKYLARK
4640	CHERBOURG	3723	KENILWORTH	3623	SOFTCLOUD
4643	CHERBOURG	3916	KENILWORTH	4542	SOLAR
4647	CHERBOURG	3432	KEYRIDGE	4534	SOLAR
3610	CHICAGO	3504	KEYRIDGE	4002	SOLOMAN
3615	CHICAGO	3508	KEYRIDGE	4002	SOLOMAN
3523	CHIHUAHUA	3515	KEYRIDGE	4019	SOLOMAN
5426	CHIPPEWA	3516	KEYRIDGE	4102	SOLOMAN
	CHOICE	1306		4102	
2723			KIEST		SOLOMAN
2724	CHOICE	2606	KILBURN	4013	SONNY
939	CHURCH	2607	KILBURN	3934	SONORA
1030	CHURCH	2623	KILBURN	3935	SONORA
1103	CHURCH	2639	KILBURN	3703	SONORA
1109	CHURCH	2836	KILBURN	3835	SONORA
1124	CHURCH	4833	KILDARE	3843	SONORA
1403	CHURCH	4914	KILDARE	3116	SOUTH
1410	CHURCH	4926	KILDARE	1526	SOUTHERLAND
1415	CHURCH	4935	KILDARE	2623	SOUTHLAND
4322	CICERO	4943	KILDARE	2646	SOUTHLAND
2700	CLARENCE	1507	KINGSLEY	2714	SOUTHLAND
2704	CLARENCE	1511	KINGSLEY	2826	SOUTHLAND
919	CLAUDE	2522	KINGSTON	2731	SOUTHLAND
1010	CLAUDE	1610	KINMORE	2622	SOUTHLAND
1201	CLAUDE	1632	KINMORE	2515	SOUTHLAND
1217	CLAUDE	2517	KIRKLEY	2319	SOUTHLAND
1314	CLAUDE	7919	KISKA	405	SPARKS
1339	CLAUDE	4310	KOLLOCH	441	SPARKS
1422	CLAUDE	3907		442	SPARKS
401	CLEAVES	2517	KOOL	443	SPARKS
402	CLEAVES	2611	KOOL	615	SPARKS
402	CLEAVES	2631	KOOL	617	SPARKS
412	CLEAVES	1826	KRAFT	622	SPARKS
437	CLEAVES	1834	KRAFT	624	SPARKS
439	CLEAVES	1842	KRAFT	421	SPARKS
2705	CLEVELAND	1933	KRAFT	3707	SPENCE
2706	CLEVELAND	1938	KRAFT	3809	SPENCE
2712	CLEVELAND	2024	KRAFT	3810	SPENCE
2818	CLEVELAND	2031	KRAFT	3818	SPENCE
3216	CLEVELAND	318	KRAMER	3835	SPENCE
3224	CLEVELAND	322	KRAMER	3905	SPENCE
3512	CLEVELAND	3819	KYNARD	4006	SPENCE
3605	CLEVELAND	3432	LADD	3827	SPENCE
3634	CLEVELAND	2403	LAGOW	3303	SPRING
_					_

3306	CLYMER	2628	LAGOW	3304	SPRING
3310	CLYMER	2720	LAGOW	3331	SPRING
1212	COLEMAN	421	LAKE CLIFF	3524	SPRING
1307	COLEMAN	826	LAMBERT	3905	SPRING
6917	COLESHIRE	834	LAMBERT	3310	SPRING
4505	COLLINS	2118	LAMONT	4304	SPRING
4708	COLLINS	421	LANCASTER	4326	SPRING
2731	COLONIAL	601	LANCASTER	4334	SPRING
2807	COLONIAL	609	LANCASTER	4335	SPRING
2815	COLONIAL	618	LANCASTER	4631	SPRING GARDEN
3613	COLONIAL	208	LANDIS	2714	SPRINGDALE
3717	COLONIAL	218	LANDIS	4603	SPRINGGARDEN
3815	COLONIAL	4220	LANDRUM	3027	SPRINGVIEW
4102	COLONIAL	4222	LANDRUM	3103	SPRINGVIEW
4102	COLONIAL	4224	LANDRUM	3347	SPRINGVIEW
4109	COLONIAL	4227	LANDRUM	3350	SPRINGVIEW
4114	COLONIAL	4301	LANDRUM	3360	SPRINGVIEW
4224	COLONIAL	4304	LANDRUM	3361	SPRINGVIEW
4318	COLONIAL	4309	LANDRUM	3367	SPRINGVIEW
4318	COLONIAL	4309	LANDRUM		
4410	COLONIAL			5259 2421	ST CHARLES ST CLAIR
4422 4522	COLONIAL	8502 2626		2506	ST CLAIR
4922 4902	COLONIAL	3513	LAPSLEY LATIMER	2500	ST CLAIR
4919 5012	COLONIAL	3922		3814	STANLEY SMITH
5012	COLONIAL	3504		3820	STANLEY SMITH
5031	COLONIAL	2218		2331	STARKS
5102	COLONIAL	2227		2344	STARKS
4317	COLONIAL	2318		2404	STARKS
3830	COLONIAL	2410		2410	STARKS
1118	COMPTON	2422		2412	STARKS
1228	COMPTON	2446	LAWRENCE	2415	STARKS
1231	COMPTON	2454	LAWRENCE	2430	STARKS
1232	COMPTON	2503	LAWRENCE	2441	STARKS
1522	COMPTON	2530	LAWRENCE	2538	STARKS
1530	COMPTON	2628	LAWRENCE	2543	STARKS
2403	CONKLIN	2700	LAWRENCE	2555	STARKS
2411	CONKLIN	2710	LAWRENCE	2559	STARKS
2614	CONKLIN	2711	LAWRENCE	2563	STARKS
3907	COOLIDGE	2719	LAWRENCE	2627	STARKS
3918	COOLIDGE	2418	LAWRENCE	2702	STARKS
3938	COOLIDGE	2806	LE CLERC	319	STARR
3943	COOLIDGE	2810	LE CLERC	3731	STATE OAK
4006	COOLIDGE	2818	LE CLERC	1439	STELLA
3922	Coolidge	2822	LE CLERC	1627	STELLA
3906	COOLIDGE	1905	LEACREST	2522	STEPHENSON
2214	COOPER	2000	LEACREST	2529	STEPHENSON
3819	COPELAND	335	LEADS	2544	STEPHENSON
_					_

3910	COPELAND	325	LEADS	2714	STEPHENSON
3918	COPELAND	336	LEADS	1444	STIRLING
4003	COPELAND	6610	LEANA	4611	STOKES
4114	COPELAND	1819	LEATH	4720	STOKES
4227	COPELAND	1846	LEATH	4723	STOKES
4302	COPELAND	1847	LEATH	4616	STOKES
4335	COPELAND	2003	LEATH	1728	STONEMAN
615	CORINTH	2006	LEATH	1741	STONEMAN
618	CORINTH	2034	LEATH	605	STOREY
3329	CORONET	2046	LEATH	2450	STOVALL
4523	CORREGIDOR	2050	LEATH	1035	STRICKLAND
4524	CORREGIDOR	2605	LEDBETTER	1038	STRICKLAND
4525	CORREGIDOR	3307	LEDBETTER	1223	STRICKLAND
4538	CORREGIDOR	4502	LELAND	1418	STRICKLAND
4539	CORREGIDOR	4506	LELAND	4915	STROBEL
4540	CORREGIDOR	4911	LELAND	2427	SUE
4548	CORREGIDOR	4918	LELAND	3218	SUNNYVALE
4551	CORREGIDOR	1610	LIFE	2703	SWANSON
4559	CORREGIDOR	1619	LIFE	2728	SWANSON
4632	CORREGIDOR	1923	LIFE	2432	SYLVIA
4636	CORREGIDOR	1935	LIFE	4720	TACOMA
4644	CORREGIDOR	1941	LIFE	2429	TALCO
4628	CORREGIDOR	1949	LIFE	10	TAMA
4817	CORRIGAN	1967	LIFE	2643	TANNER
2710	COUNCIL	5002	LINDER	2603	TANNER
2718	COUNCIL	5006	LINDER	6214	TEAGUE
2723	COUNCIL	4702	LINDSLEY	6510	TEAGUE
2729	COUNCIL	4718	LINDSLEY	3535	TERRELL
2731	COUNCIL	5319	LINDSLEY	4801	TERRY
4525	CRANFILL	2820	LINFIELD	5102	TERRY
2319	CREST	3514	LINFIELD	5232	TERRY
2523	CREST	2638	LOBDELL	5420	TERRY
518	CRETE	2539	LOBDELL	802	TILLERY, N.
535	CRETE	2210	LOCUST	3230	TOPEKA
539	CRETE	2214	LOCUST	3234	TOPEKA
2710	CROSS	2226	LOCUST	1718	TORONTO
2603	CROSSMAN	2739	LOCUST	1731	TORONTO
2615	CROSSMAN	2250	LOCUST	1733	TORONTO
3404	CROSSMAN	2740	LOLITA	1737	TORONTO
2415	CROSSMAN	1300	LOTUS	1741	TORONTO
4524	CROZIER	1302	LOTUS	1804	TORONTO
4922	CROZIER	1309	LOTUS	1818	TORONTO
4930	CROZIER	1311	LOTUS	1839	TORONTO
4934	CROZIER	1203	LOUISIANA	1950	TORONTO
216	CUMBERLAND	1226	LOUISIANA	2009	TORONTO
601	CUMBERLAND	1415	LOUISIANA	2014	TORONTO
2018	CUSTER	1423	LOUISIANA	2026	TORONTO
_					_

2022	CUSTER	1426	LOUISIANA	3332	TORONTO
2031	CUSTER	2334	LOWERY	3402	TORONTO
2202	CUSTER	2509	LOWERY	3403	TORONTO
2402	CUSTER	2510	LOWERY	3407	TORONTO
2502	CUSTER	4531	LUZON	3411	TORONTO
2511	CUSTER	4535	LUZON	3415	TORONTO
2543	CUSTER	4540	LUZON	3423	TORONTO
2607	CUSTER	4611	LUZON	3519	TORONTO
2623	CUSTER	1325	LYNN HAVEN	3548	TORONTO
2627	CUSTER	1410	LYNN HAVEN	3561	TORONTO
2656	CUSTER	2441	LYOLA	3618	TORONTO
2018	CUSTER	2225	MACON	3619	TORONTO
3231	DAHLIA	2254	MACON	3624	TORONTO
1319	DALVIEW	2310	MACON	3628	TORONTO
3634	DARIEN	2337	MACON	3711	TORONTO
2238	DATHE	2338	MACON	3719	TORONTO
2326	DATHE	2451	MACON	3725	TORONTO
2810	DATHE	2455	MACON	3540	TORONTO
2838	DATHE	2459	MACON	7903	TROJAN
2411	DATHE	2518	MACON	7912	TROJAN
3804	DE MAGGIO	2633	MACON	7928	TROJAN
3808	DE MAGGIO	2637	MACON	7931	TROJAN
3811	DE MAGGIO	2641	MACON	7936	TROJAN
3922	DELHI	2702	MACON	7955	TROJAN
6283	DENHAM	2718	MACON	7960	TROJAN
421	DENLEY	2731	MACON	2813	TROY
425	DENLEY	2732	MACON	2823	TROY
427	DENLEY	2807	MACON	1818	TRUNK
505	DENLEY	2810	MACON	1822	TRUNK
527	DENLEY	2826	MACON	4011	TRUNK
603	DENLEY	2833	MACON	4015	TUMALO
607	DENLEY	2835	MACON	3131	TUSKEGEE
610	DENLEY	2837	MACON	2611	VALENTINE
614	DENLEY	5007	MALCOLM X	2619	VALENTINE
628	DENLEY	5023	MALCOLM X	2625	VALENTINE
1408	DENLEY	5031	MALCOLM X	2722	VALENTINE
1412	DENLEY	5041	MALCOLM X	2726	VALENTINE
1414	DENLEY	5307	MALCOLM X	2727	VALENTINE
1502	DENLEY	5124	MALCOLM X BLVD	2802	VALENTINE
1508	DENLEY	3122	MALLORY	2810	VALENTINE
1527	DENLEY	3429	MALLORY	2811	VALENTINE
2404	DENLEY	2319	MARBURG	2813	VALENTINE
2416	DENLEY	2524	MARBURG	2814	VALENTINE
2629	DENLEY	2539	MARBURG	2822	VALENTINE
2907	DENLEY	2706	MARBURG	2825	VALENTINE
2930	DENLEY	2735	MARBURG	2907	VALENTINE
3011	DENLEY	3010	MARBURG	2914	VALENTINE
_					

3910	DENLEY	2727	MARBURG	2926	VALENTINE
3930	DENLEY	2731	MARBURG	3015	VALENTINE
4021	DENLEY	2723	MARBURG	3027	VALENTINE
4030	DENLEY	2618	MARDER	3035	VALENTINE
4101	DENLEY	2802	MARDER	3041	VALENTINE
4215	DENLEY	1242	MARFA	3720	VANDERVOORT
4403	DENLEY	1247	MARFA	3806	VANDERVOORT
4502	DENLEY	1313	MARFA	3810	VANDERVOORT
4506	DENLEY	1415	MARFA	3917	VANDERVOORT
4515	DENLEY	1419	MARFA	3923	VANDERVOORT
4631	DENLEY	1503	MARFA	4010	VERDERVOOR
4718	DENLEY	1530	MARFA	4635	VERDUN
507	DENLEY, N	1531	MARFA	1126	VERMONT
1703	DENNISON	1610	MARFA	1226	VERMONT
1729	DENNISON	1634	MARFA	1230	VERMONT
1813	DENNISON	1642	MARFA	5029	VETERANS
1822	DENNISON	2134	MARFA	5143	VETERANS
1823	DENNISON	2603	MARJORIE	2	VILBIG
1831	DENNISON	2736	MARJORIE	1730	VILBIG
1911	DENNISON	2747	MARJORIE (13A)	3106	VILBIG
1954	DENNISON	2747	MARJORIE (13B)	3203	VILBIG
1962	DENNISON	2981	MARJORIE	3220	VILBIG
1966	DENNISON	507	MARLBOROUGH	3401	VILBIG
2014	DENNISON	5001	MARNE	3502	VILBIG
2023	DENNISON	5006	MARNE	3510	VILBIG
2029	DENNISON	5007	MARNE	3514	VILBIG
3310	DETONTE	5012	MARNE	3540	VILBIG
3315	DETONTE	5021	MARNE	3614	VILBIG
3322	DETONTE	5027	MARNE	3705	VILBIG
3330	DETONTE	5034	MARNE	3714	VILBIG
3411	DETONTE	5039	MARNE	3722	VILBIG
3714	DILDOCK	5102	MARNE	3721	VINEYARD
4709	DOLPHIN	4103	MARSALIS	3806	VINEYARD
4815	DOLPHIN	3107	MARSALIS, S.	3826	VINEYARD
4819	DOLPHIN	3709	MARSHALL	3906	VINEYARD
2935	DON	3919	MARSHALL	3906	VINEYARD
2843	DON	4002	MARSHALL	2015	VOLGA
2623	DONALD	4103	MARSHALL	2130	VOLGA
2627	DONALD	4302	MARSHALL	1438	WACO
2714	DORRIS	4334	MARSHALL	1706	WACO
2716	DORRIS	4335	MARSHALL	1727	WACO
2718	DORRIS	4338	MARSHALL	4515	WAHOO
2813	DORRIS	4136	MART	4519	WAHOO
2825	DORRIS	515	MARTINIQUE	3809	WALDRON
2902	DORRIS	811	MARTINIQUE	2625	WARREN
2909	DORRIS	1704	MARY ELLEN	2631	WARREN
2914	DORRIS	3921	MARYLAND	3004	WARREN
_					_

2918	DORRIS	4030	MARYLAND	2413	WARREN
2922	DORRIS	4250	MARYLAND	2409	WARREN
2930	DORRIS	4216	MARYLAND	5127	WATSON
3017	DORRIS	2723	MAURINE F BAILEY WAY	5131	WATSON
3023	DORRIS	2746	MAURINE F BAILEY WAY	5139	WATSON
3026	DORRIS	1407	MAYWOOD	5043	WATSON
3028	DORRIS	1610	MAYWOOD	5018	WATSON
3029	DORRIS	1426	MAYWOOD	1338	WAWEENOC
3030	DORRIS	1715	MCBROOM	3122	WEISENBERGER
1406	DOYLE	1729	MCBROOM	3322	WEISENBERGER
1409	DOYLE	1835	MCBROOM	3813	WEISENBERGER
1419	DOYLE	1838	MCBROOM	4016	WEISENBERGER
1502	DOYLE	1930	MCBROOM	4026	WEISENBERGER
1503	DOYLE	1934	MCBROOM	2517	WELLS
1506	DOYLE	1948	MCBROOM	2519	WELLS
1507	DOYLE	1956	MCBROOM	2521	WELLS
1510	DOYLE	2015	MCBROOM	2527	WELLS
1515	DOYLE	2016	MCBROOM	2531	WELLS
1521	DOYLE	2017	MCBROOM	2533	WELLS
1525	DOYLE	2022	MCBROOM	3417	WENDELKIN
319	DU BOIS	2027	MCBROOM	3514	WENDELKIN
2031	DUDLEY	2028	MCBROOM	3518	WENDELKIN
1110	DULUTH	3402	MCBROOM	3636	WENDELKIN
1826	DULUTH	3430	MCBROOM	3722	WENDELKIN
1910	DULUTH	3431	MCBROOM	3425	WENDELKIN
1912	DULUTH	3610	MCBROOM	1503	WHITAKER
1915	DULUTH	3615	MCBROOM	1538	WHITAKER
1926	DULUTH	3618	MCBROOM	2234	WILHURT
3634	DUNBAR	3630	MCBROOM	2235	WILHURT
3738	DUNBAR	3705	MCBROOM	2243	WILHURT
8730	DUNLAP DR.	3723	MCBROOM	2246	WILHURT
2311	DYSON	3724	MCBROOM	2247	WILHURT
2400	DYSON	3734	MCBROOM	2251	WILHURT
2218	DYSON	1210	MCKENZIE	2314	WILHURT
2226	DYSON	1304	MCKENZIE	2318	WILHURT
2941	EAGLE	1315	MCKENZIE	2326	WILHURT
2437	EASLEY	1336	MCKENZIE	2410	WILHURT
2441	EASLEY	1410	MCKENZIE	2414	WILHURT
4930	ECHO	1414	MCKENZIE	2418	WILHURT
5015	ECHO	2816	MEADOW	2507	WILHURT
5018	ECHO	2820	MEADOW	2515	WILHURT
5027	ECHO	3604	MEADOW	2535	WILHURT
5107	ECHO	3622	MEADOW	2603	WILHURT
5118	ECHO	3624	MEADOW	2606	WILHURT
1400	EDGEMONT	4921	MEADOW VIEW	2607	WILHURT
1627	EDGEMONT	1610	MENTOR	2619	WILHURT
3502	EDGEWOOD	1734	MENTOR	2631	WILHURT
_					_

3227 EL BENITO 2418 MERLIN 2747 WILHURT 6419 ELAM 2510 MERLIN 2411 WINNETKA 4311 ELECTRA 2514 MERLIN 3611 WINNETKA 4503 ELECTRA 2518 MERLIN 1618 WINNETKA 638 ELLA 2237 METROPOLITAN 511 WOODBINE 738 ELLA 2240 METROPOLITAN 515 WOODBINE 1542 ELMORE 3142 METROPOLITAN 530 WOODBINE 1547 ELMORE 3614 METROPOLITAN 530 WOODBINE 1547 ELMORE 3614 METROPOLITAN 555 WOODBINE 1547 ELMORE 3615 METROPOLITAN 635 WOODBINE 1559 ELSBERRY 3615 METROPOLITAN 633 WOODBINE 610 ELWAYNE 3615 METROPOLITAN 603 WOODIN 734 ELWAYNE 3803 METROPOLITAN 1239 WOODIN 1323 EMILY 3926 MET
4311ELECTRA2514MERLIN3611WINNETKA4503ELECTRA2518MERLIN1618WINNETKA638ELLA2237METROPOLITAN511WOODBINE738ELLA2240METROPOLITAN515WOODBINE1542ELMORE3142METROPOLITAN520WOODBINE1543ELMORE3514METROPOLITAN530WOODBINE1544ELMORE3614METROPOLITAN530WOODBINE1545ELMORE3614METROPOLITAN535WOODBINE1546ELSBERRY3615METROPOLITAN635WOODBINE659ELSBERRY3615METROPOLITAN635WOODBINE610ELWAYNE3622METROPOLITAN633WOODIN650ELWAYNE3803METROPOLITAN630WOODIN651ELWAYNE3803METROPOLITAN124WOODIN653ELWAYNE3803METROPOLITAN123WOODIN734ELWAYNE3905METROPOLITAN123WOODIN733EMILY3926METROPOLITAN1615WOODIN734ELWAYNE3905METROPOLITAN1619WOODIN735EUGENE400METROPOLITAN1619WOODIN734ELWAYNE3905METROPOLITAN1619WOODIN735EUGENE4010METROPOLITAN1615WOODIN734EUGENE4010METROPOLITAN
4503ELECTRA2518MERLIN1618WINNETKA638ELLA2237METROPOLITAN511WOODBINE738ELLA2240METROPOLITAN515WOODBINE1542ELMORE3142METROPOLITAN520WOODBINE1507ELMORE3514METROPOLITAN530WOODBINE1743ELMORE3614METROPOLITAN555WOODBINE659ELSBERRY3615METROPOLITAN635WOODBINE610ELWAYNE3622METROPOLITAN603WOODBINE610ELWAYNE3715METROPOLITAN603WOODIN650ELWAYNE3803METROPOLITAN603WOODIN651ELWAYNE3803METROPOLITAN1635WOODIN653ELWAYNE3803METROPOLITAN1635WOODIN654ELWAYNE3803METROPOLITAN1635WOODIN655EUGANE4000METROPOLITAN1615WOODIN734ELWAYNE3926METROPOLITAN1615WOODIN1323EMILY3926METROPOLITAN1619WOODIN226EUGENE4000METROPOLITAN647WOODIN235EUGENE4010METROPOLITAN515WOODMONT236EUGENE4106METROPOLITAN515WOODMONT236EUGENE4223METROPOLITAN5119WYNELL619EWING4301METROPOLITAN <t< td=""></t<>
638ELLA2237METROPOLITAN511WOODBINE738ELLA2240METROPOLITAN515WOODBINE1542ELMORE3142METROPOLITAN520WOODBINE1507ELMORE3514METROPOLITAN530WOODBINE1743ELMORE3614METROPOLITAN535WOODBINE659ELSBERRY3615METROPOLITAN635WOODBINE610ELWAYNE3622METROPOLITAN709WOODBINE610ELWAYNE3715METROPOLITAN603WOODIN650ELWAYNE3803METROPOLITAN1226WOODIN651ELWAYNE3809METROPOLITAN1239WOODIN631ELWAYNE3905METROPOLITAN154WOODIN1323EMILY3926METROPOLITAN1615WOODIN2226EUGENE400METROPOLITAN647WOODIN2235EUGENE4011METROPOLITAN515WOODMONT2306EUGENE4223METROPOLITAN5117WYNELL609EWING4301METROPOLITAN5119WYNELL619EWING4415METROPOLITAN3518YORK906EWING4422METROPOLITAN3518YORK916EWING4427METROPOLITAN3511YORK924EWING4427METROPOLITAN3515YORK935EWING4427METROPOLITAN3515<
738ELLA2240METROPOLITAN515WOODBINE1542ELMORE3142METROPOLITAN520WOODBINE1507ELMORE3514METROPOLITAN530WOODBINE1743ELMORE3614METROPOLITAN555WOODBINE659ELSBERRY3615METROPOLITAN635WOODBINE522ELWAYNE3622METROPOLITAN709WOODBINE610ELWAYNE3715METROPOLITAN603WOODIN650ELWAYNE3803METROPOLITAN1226WOODIN651ELWAYNE3809METROPOLITAN1239WOODIN631ELWAYNE3905METROPOLITAN154WOODIN1323EMILY3926METROPOLITAN1615WOODIN2226EUGENE400METROPOLITAN647WOODIN2235EUGENE4106METROPOLITAN5117WYNELL609EWING4301METROPOLITAN5119WYNELL619EWING4415METROPOLITAN3518YORK906EWING4422METROPOLITAN3518YORK906EWING4427METROPOLITAN3511YORK924EWING4427METROPOLITAN3515YORK934EWING4427METROPOLITAN3515YORK935EWING4427METROPOLITAN3515YORK936EWING4427METROPOLITAN3515YORK
1542ELMORE3142METROPOLITAN520WOODBINE1507ELMORE3514METROPOLITAN530WOODBINE1743ELMORE3614METROPOLITAN555WOODBINE659ELSBERRY3615METROPOLITAN635WOODBINE522ELWAYNE3622METROPOLITAN603WOODBINE610ELWAYNE3715METROPOLITAN603WOODIN650ELWAYNE3803METROPOLITAN1226WOODIN611ELWAYNE3803METROPOLITAN1239WOODIN631ELWAYNE3905METROPOLITAN154WOODIN631ELWAYNE3905METROPOLITAN1615WOODIN632EUGENE4000METROPOLITAN1615WOODIN2236EUGENE4000METROPOLITAN647WOODMONT2306EUGENE4106METROPOLITAN5117WYNELL609EWING4301METROPOLITAN5119WYNELL619EWING4415METROPOLITAN3518YORK906EWING4422METROPOLITAN3518YORK916EWING4427METROPOLITAN3511YORK924EWING4427METROPOLITAN3615YORK934EWING4427METROPOLITAN3615YORK934EWING4427METROPOLITAN3615YORK934EWING4427METROPOLITAN3615 <td< td=""></td<>
1507ELMORE3514METROPOLITAN530WOODBINE1743ELMORE3614METROPOLITAN555WOODBINE659ELSBERRY3615METROPOLITAN635WOODBINE522ELWAYNE3622METROPOLITAN709WOODBINE610ELWAYNE3715METROPOLITAN603WOODIN650ELWAYNE3803METROPOLITAN126WOODIN651ELWAYNE3809METROPOLITAN1239WOODIN653ELWAYNE3905METROPOLITAN154WOODIN631ELWAYNE3905METROPOLITAN1615WOODIN632EUGENE4000METROPOLITAN1615WOODIN226EUGENE4000METROPOLITAN647WOODMONT235EUGENE4106METROPOLITAN5117WYNELL609EWING4301METROPOLITAN5119WYNELL619EWING4415METROPOLITAN3510YORK906EWING4422METROPOLITAN3511YORK1216EWING4427METROPOLITAN3531YORK2324EWING4427METROPOLITAN3615YORK
1743ELMORE3614METROPOLITAN555WOODBINE659ELSBERRY3615METROPOLITAN635WOODBINE522ELWAYNE3622METROPOLITAN709WOODBINE610ELWAYNE3715METROPOLITAN603WOODIN650ELWAYNE3803METROPOLITAN1226WOODIN734ELWAYNE3809METROPOLITAN1239WOODIN631ELWAYNE3905METROPOLITAN1544WOODIN631ELWAYNE3905METROPOLITAN1615WOODIN1323EMILY3926METROPOLITAN1615WOODIN2226EUGENE4000METROPOLITAN1619WOODIN2235EUGENE4011METROPOLITAN647WOODMONT2306EUGENE4106METROPOLITAN5117WYNELL609EWING4301METROPOLITAN5119WYNELL619EWING4415METROPOLITAN3510YORK906EWING4422METROPOLITAN3518YORK1216EWING4427METROPOLITAN3531YORK2324EWING4427METROPOLITAN3615YORK
659ELSBERRY3615METROPOLITAN635WOODBINE522ELWAYNE3622METROPOLITAN709WOODBINE610ELWAYNE3715METROPOLITAN603WOODIN650ELWAYNE3803METROPOLITAN1226WOODIN734ELWAYNE3809METROPOLITAN1239WOODIN631ELWAYNE3905METROPOLITAN1554WOODIN1323EMILY3926METROPOLITAN1615WOODIN2226EUGENE4000METROPOLITAN1619WOODIN2235EUGENE4011METROPOLITAN647WOODMONT2306EUGENE4106METROPOLITAN515WOODMONT2306EUGENE4223METROPOLITAN5117WYNELL609EWING4301METROPOLITAN3510YORK906EWING4422METROPOLITAN3518YORK1216EWING4427METROPOLITAN3531YORK2324EWING4507METROPOLITAN3615YORK
522ELWAYNE3622METROPOLITAN709WOODBINE610ELWAYNE3715METROPOLITAN603WOODIN650ELWAYNE3803METROPOLITAN1226WOODIN734ELWAYNE3809METROPOLITAN1239WOODIN631ELWAYNE3905METROPOLITAN1554WOODIN1323EMILY3926METROPOLITAN1615WOODIN2226EUGENE4000METROPOLITAN1619WOODIN2235EUGENE4011METROPOLITAN647WOODMONT2306EUGENE4223METROPOLITAN5117WYNELL609EWING4301METROPOLITAN5119WYNELL619EWING4415METROPOLITAN3510YORK906EWING4422METROPOLITAN3518YORK1216EWING4427METROPOLITAN3531YORK2324EWING4507METROPOLITAN3615YORK
610ELWAYNE3715METROPOLITAN603WOODIN650ELWAYNE3803METROPOLITAN1226WOODIN734ELWAYNE3809METROPOLITAN1239WOODIN631ELWAYNE3905METROPOLITAN1554WOODIN1323EMILY3926METROPOLITAN1615WOODIN2226EUGENE4000METROPOLITAN1619WOODIN2235EUGENE4011METROPOLITAN647WOODMONT2306EUGENE4223METROPOLITAN5115WOODMONT2306EUGENE4223METROPOLITAN5117WYNELL609EWING4301METROPOLITAN5119WYNELL619EWING4415METROPOLITAN3518YORK906EWING4422METROPOLITAN3518YORK2324EWING4427METROPOLITAN3615YORK
650ELWAYNE3803METROPOLITAN1226WOODIN734ELWAYNE3809METROPOLITAN1239WOODIN631ELWAYNE3905METROPOLITAN1554WOODIN1323EMILY3926METROPOLITAN1615WOODIN2226EUGENE4000METROPOLITAN1619WOODIN2235EUGENE4011METROPOLITAN647WOODMONT2306EUGENE4106METROPOLITAN5115WOODMONT2306EUGENE4223METROPOLITAN5117WYNELL609EWING4301METROPOLITAN5119WYNELL619EWING4415METROPOLITAN3510YORK906EWING4422METROPOLITAN3518YORK1216EWING4427METROPOLITAN3531YORK2324EWING4507METROPOLITAN3615YORK
734ELWAYNE3809METROPOLITAN1239WOODIN631ELWAYNE3905METROPOLITAN1554WOODIN1323EMILY3926METROPOLITAN1615WOODIN2226EUGENE4000METROPOLITAN1619WOODIN2238EUGENE4011METROPOLITAN647WOODMONT2235EUGENE4106METROPOLITAN515WOODMONT2306EUGENE4223METROPOLITAN5117WYNELL609EWING4301METROPOLITAN5119WYNELL619EWING4415METROPOLITAN3510YORK906EWING4422METROPOLITAN3518YORK1216EWING4427METROPOLITAN3531YORK2324EWING4507METROPOLITAN3615YORK
631ELWAYNE3905METROPOLITAN1554WOODIN1323EMILY3926METROPOLITAN1615WOODIN2226EUGENE4000METROPOLITAN1619WOODIN2228EUGENE4011METROPOLITAN647WOODMONT2235EUGENE4016METROPOLITAN515WOODMONT2306EUGENE4223METROPOLITAN5117WYNELL609EWING4301METROPOLITAN5119WYNELL619EWING4415METROPOLITAN3518YORK906EWING4422METROPOLITAN3518YORK1216EWING4427METROPOLITAN3615YORK2324EWING4507METROPOLITAN3615YORK
1323EMILY3926METROPOLITAN1615WOODIN2226EUGENE4000METROPOLITAN1619WOODIN2228EUGENE4011METROPOLITAN647WOODMONT2235EUGENE4106METROPOLITAN515WOODMONT2306EUGENE4223METROPOLITAN5117WYNELL609EWING4301METROPOLITAN5119WYNELL619EWING4415METROPOLITAN3510YORK906EWING4422METROPOLITAN3518YORK1216EWING4427METROPOLITAN3531YORK2324EWING4507METROPOLITAN3615YORK
2226EUGENE4000METROPOLITAN1619WOODIN2228EUGENE4011METROPOLITAN647WOODMONT2235EUGENE4106METROPOLITAN515WOODMONT2306EUGENE4223METROPOLITAN5117WYNELL609EWING4301METROPOLITAN5119WYNELL619EWING4415METROPOLITAN3510YORK906EWING4422METROPOLITAN3518YORK1216EWING4427METROPOLITAN3531YORK2324EWING4507METROPOLITAN3615YORK
2228EUGENE4011METROPOLITAN647WOODMONT2235EUGENE4106METROPOLITAN515WOODMONT2306EUGENE4223METROPOLITAN5117WYNELL609EWING4301METROPOLITAN5119WYNELL619EWING4415METROPOLITAN3510YORK906EWING4422METROPOLITAN3518YORK1216EWING4427METROPOLITAN3531YORK2324EWING4507METROPOLITAN3615YORK
2235EUGENE4106METROPOLITAN515WOODMONT2306EUGENE4223METROPOLITAN5117WYNELL609EWING4301METROPOLITAN5119WYNELL619EWING4415METROPOLITAN3510YORK906EWING4422METROPOLITAN3518YORK1216EWING4427METROPOLITAN3531YORK2324EWING4507METROPOLITAN3615YORK
2306EUGENE4223METROPOLITAN5117WYNELL609EWING4301METROPOLITAN5119WYNELL619EWING4415METROPOLITAN3510YORK906EWING4422METROPOLITAN3518YORK1216EWING4427METROPOLITAN3531YORK2324EWING4507METROPOLITAN3615YORK
609EWING4301METROPOLITAN5119WYNELL619EWING4415METROPOLITAN3510YORK906EWING4422METROPOLITAN3518YORK1216EWING4427METROPOLITAN3531YORK2324EWING4507METROPOLITAN3615YORK
619 EWING 4415 METROPOLITAN 3510 YORK 906 EWING 4422 METROPOLITAN 3518 YORK 1216 EWING 4427 METROPOLITAN 3531 YORK 2324 EWING 4507 METROPOLITAN 3615 YORK
906 EWING 4422 METROPOLITAN 3518 YORK 1216 EWING 4427 METROPOLITAN 3531 YORK 2324 EWING 4507 METROPOLITAN 3615 YORK
1216 EWING 4427 METROPOLITAN 3531 YORK 2324 EWING 4507 METROPOLITAN 3615 YORK
2324 EWING 4507 METROPOLITAN 3615 YORK
4407 EWING 4515 METROPOLITAN 3618 YORK
1318 EXETER 4517 METROPOLITAN 3622 YORK
1349 EXETER 4523 METROPOLITAN 3624 YORK
1414 EXETER4602 METROPOLITAN3719 YORK
1423 EXETER 4606 METROPOLITAN 3807 YORK
1502 EXETER 4618 METROPOLITAN 4226 YORK
2314 EXETER 2414 MEYERS 4705 ZEALAND
2319 EXETER 2422 MEYERS 4737 ZEALAND
2322 EXETER 2423 MEYERS 4741 ZEALAND
2327 EXETER 2505 MEYERS 4742 ZEALAND
2510 EXETER 2506 MEYERS 4745 ZEALAND
2522 EXETER 2509 MEYERS 4807 ZEALAND
2530 EXETER 2522 MEYERS 4812 ZEALAND
2530 EXETER 2522 MEYERS 4812 ZEALAND 2538 EXETER 2602 MEYERS 4816 ZEALAND
2530 EXETER 2522 MEYERS 4812 ZEALAND 2538 EXETER 2602 MEYERS 4816 ZEALAND 2602 EXETER 2609 MEYERS 4820 ZEALAND
2530 EXETER 2522 MEYERS 4812 ZEALAND 2538 EXETER 2602 MEYERS 4816 ZEALAND

KEY FOCUS AREA:	E-Gov
AGENDA DATE:	October 14, 2015
COUNCIL DISTRICT(S):	All
DEPARTMENT:	Fair Housing
CMO:	A. C. Gonzalez, 670-3297
MAPSCO:	N/A

SUBJECT

Authorize (1) the acceptance of a grant from the U.S. Department of Housing and Urban Development (HUD) for the Fair Housing Assistance Program (FHAP) to process, investigate and conciliate housing discrimination complaints, administrative costs and HUD required staff training for the period October 1, 2015 through September 30, 2016; and (2) the execution of the cooperative grant agreement and any other documents related to the grant - Not to exceed \$274,825 - Financing: U.S. Department of Housing and Urban Development Grant Funds

BACKGROUND

On November 15, 1991, the U.S. Department of Housing and Urban Development notified the Fair Housing Office that the City of Dallas Fair Housing Ordinance is substantially equivalent to the Federal Act. Certification of substantial equivalency qualifies the City for federal funding for fair housing enforcement, education and outreach.

On September 1, 1992, a Cooperative Agreement between the City and the U.S. Department of Housing and Urban Development was executed whereby the City became a Fair Housing Assistance Program agency and began participating in the U.S. Department of Housing and Urban Development Fair Housing Assistance Program. This program provides funding for substantially equivalent fair housing agencies.

The funding allows the U.S. Department of Housing and Urban Development to refer housing discrimination complaints of Dallas origin to the City for processing, while the U.S. Department of Housing and Urban Development monitors the City's performance. On August 26, 1992, the City Council approved the first of twenty-four Cooperative Agreements with the U.S. Department of Housing and Urban Development. Since December 1992, the U.S. Department of Housing and Urban Development has provided the City \$5,962,277 under this program.

BACKGROUND (Continued)

Thus far, the funds have been used to partially fund the investigation of 2,383 housing discrimination complaints, to lease computer equipment that is compatible and is required by the U.S. Department of Housing and Urban Development, to attend the U.S. Department of Housing and Urban Development required training seminars, and to enhance Fair Housing education and outreach.

On August 26, 2015, the City was notified that it would receive \$274,825 in Comprehensive Funding Approach funds for Fiscal Year 2015-16. These funds are to be used for Fair Housing Office case investigation and processing, administrative costs, and training and professional development.

PRIOR ACTION/REVIEW (COUNCIL, BOARDS, COMMISSIONS)

Authorized a Cooperative Agreement for FHAP funding for FY 2010-11 on September 22, 2010, by Resolution No. 10-2359.

Authorized a Cooperative Agreement for FHAP funding for FY 2011-12 on September 28, 2011, by Resolution No. 11-2537.

Authorized a Cooperative Agreement for FHAP funding for FY 2012-13 on September 26, 2012, by Resolution No. 12-2363.

Authorized a Cooperative Agreement for FHAP funding for FY 2013-14 on October 23, 2013, by Resolution No. 13-1827.

Authorized a Cooperative Agreement for FHAP funding for FY 2014-15 on October 22, 2014, by Resolution No. 14-1788.

Information about this item will be provided to the Housing Committee on October 5, 2015.

FISCAL INFORMATION

\$274,825 - U. S. Department of Housing and Urban Development Grant Funds

October 14, 2015

WHEREAS, the Fair Housing Ordinance, Chapter 20A of the Dallas City Code, was amended on November 7, 1990 and September 25, 1991 for the purpose of obtaining certification from the U.S. Department of Housing and Urban Development (HUD) that the City of Dallas is a fair housing agency operating substantially equivalent to HUD; and

WHEREAS, on June 12, 1992, the U.S. Department of Housing and Urban Development granted the City of Dallas interim certification as a substantially equivalent fair housing agency; and

WHEREAS, on April 24, 1995, the U.S. Department of Housing and Urban Development granted the City of Dallas final certification as a substantially equivalent fair housing agency; and

WHEREAS, on August 26, 2015, the U.S. Department of Housing and Urban Development granted the City Fair Housing Assistance Program Comprehensive Funding Approach funds for Fiscal Year 2015-16 in the amount of \$274,825;

NOW, THEREFORE,

BE IT RESOLVED BY THE CITY COUNCIL OF THE CITY OF DALLAS:

Section 1. That the City Manager is hereby authorized to **(1)** accept a grant from the U.S. Department of Housing and Urban Development (HUD) for the Fair Housing Assistance Program (FHAP) (Grant No. FF206K156005, CFDA No. 14.401) to process, investigate and conciliate housing discrimination complaints, administrative costs and HUD required staff training for the period October 1, 2015 through September 30, 2016 in the amount of \$274,825; and **(2)** the execution of the cooperative grant agreement and any other documents related to the grant, subject to approval as to form by the City Attorney.

Section 2. That the City Manager is hereby authorized to establish appropriations in Fund F471, Department MGT, Unit 1793, in an amount not to exceed \$274,825 (Schedule A).

Section 3. That the Chief Financial Officer be authorized to receive and deposit grant funds in Fund F471, Department MGT, Unit 1793, Revenue Source 6506, in an amount not to exceed \$274,825.

Section 4. That the Chief Financial Officer be authorized to disburse funds from Fund F471, Department MGT, Unit 1793, various Object Codes, in an amount not to exceed \$274,825 in accordance with the cooperative grant agreement.

October 14, 2015

Section 5. That the City Manager is hereby authorized to reimburse the U.S. Department of Housing and Urban Development (HUD) any expenditure identified as ineligible. The City Manager shall notify the appropriate City Council Committee of expenditures identified as ineligible no later than 30 days after the reimbursement.

Section 6. That the City Manager shall keep the appropriate City Council Committee informed of all final HUD monitoring reports no later than 30 days after the receipt of the report.

Section 7. That this resolution shall take effect immediately from and after its passage in accordance with the provisions of the Charter of the City of Dallas, and it is accordingly so resolved.