### FEBRUARY 8, 2017 CITY COUNCIL AGENDA CERTIFICATION

This certification is given pursuant to Chapter XI, Section 9 of the City Charter for the City Council Agenda dated February 8, 2017. We hereby certify, as to those contracts, agreements, or other obligations on this Agenda authorized by the City Council for which expenditures of money by the City are required, that all of the money required for those contracts, agreements, and other obligations is in the City treasury to the credit of the fund or funds from which the money is to be drawn, as required and permitted by the City Charter, and that the money is not appropriated for any other purpose.

T.C. Broadnax

City Manager

Elizabeth Reich

Chief Financial Officer

1/27/17

Date

RECEIVED

2817 JAN 27 PM 4:51 CITY SEGRETARY DAILES, TEXAS



# COUNCIL AGENDA

February 8, 2017
Date

(For General Information and Rules of Courtesy, Please See Opposite Side.)
(La Información General Y Reglas De Cortesía Que Deben Observarse
Durante Las Asambleas Del Consejo Municipal Aparecen En El Lado Opuesto, Favor De Leerlas.)

#### **General Information**

The Dallas City Council regularly meets on Wednesdays beginning at 9:00 a.m. in the Council Chambers, 6th floor, City Hall, 1500 Marilla. Council agenda meetings are broadcast live on WRR-FM radio (101.1 FM) and on Time Warner City Cable Channel 16. Briefing meetings are held the first and third Wednesdays of each month. Council agenda (voting) meetings are held on the second and fourth Wednesdays. Anyone wishing to speak at a meeting should sign up with the City Secretary's Office by calling (214) 670-3738 by 5:00 p.m. of the last regular business day preceding the meeting. Citizens can find out the name of their representative and their voting district by calling the City Secretary's Office.

If you need interpretation in Spanish language, please contact the City Secretary's Office at 214-670-3738 with a 48 hour advance notice.

Sign interpreters are available upon request with a 48-hour advance notice by calling (214) 670-3738 V/TDD. The City of Dallas is committed to compliance with the Americans with Disabilities Act. *The Council agenda is available in alternative formats upon request*.

If you have any questions about this agenda or comments or complaints about city services, call 311.

#### **Rules of Courtesy**

City Council meetings bring together citizens of many varied interests and ideas. To insure fairness and orderly meetings, the Council has adopted rules of courtesy which apply to all members of the Council, administrative staff, news media, citizens and visitors. These procedures provide:

- That no one shall delay or interrupt the proceedings, or refuse to obey the orders of the presiding officer.
- All persons should refrain from private conversation, eating, drinking and smoking while in the Council Chamber.
- Posters or placards must remain outside the Council Chamber.
- No cellular phones or audible beepers allowed in Council Chamber while City Council is in session.

"Citizens and other visitors attending City Council meetings shall observe the same rules of propriety, decorum and good conduct applicable to members of the City Council. Any person making personal, impertinent, profane or slanderous remarks or who becomes boisterous while addressing the City Council or while attending the City Council meeting shall be removed from the room if the sergeant-at-arms is so directed by the presiding officer, and the person shall be barred from further audience before the City Council during that session of the City Council. If the presiding officer fails to act, any member of the City Council may move to require enforcement of the rules, and the affirmative vote of a majority of the City Council shall require the presiding officer to act." Section 3.3(c) of the City Council Rules of Procedure.

#### Información General

El Ayuntamiento de la Ciudad de Dallas se reúne regularmente los miércoles en la Cámara del Ayuntamiento en el sexto piso de la Alcaldía, 1500 Marilla, a las 9 de la mañana. Las reuniones informativas se llevan a cabo el primer y tercer miércoles del mes. Estas audiencias se transmiten en vivo por la estación de radio WRR-FM 101.1 y por cablevisión en la estación *Time Warner City Cable* Canal 16. El Ayuntamiento Municipal se reúne el segundo y cuarto miércoles del mes para tratar asuntos presentados de manera oficial en la agenda para su aprobación. Toda persona que desee hablar durante la asamblea del Ayuntamiento, debe inscribirse llamando a la Secretaría Municipal al teléfono (214) 670-3738, antes de las 5:00 pm del último día hábil anterior a la reunión. Para enterarse del nombre de su representante en el Ayuntamiento Municipal y el distrito donde usted puede votar, favor de llamar a la Secretaría Municipal.

Si necesita interpretación en idioma español, por favor comuníquese con la oficina de la Secretaria del Ayuntamiento al 214-670-3738 con notificación de 48 horas antes.

Intérpretes para personas con impedimentos auditivos están disponibles si lo solicita con 48 horas de anticipación llamando al (214) 670-3738 (aparato auditivo V/TDD). La Ciudad de Dallas está comprometida a cumplir con el decreto que protege a las personas con impedimentos, *Americans with Disabilties Act.* La agenda del Ayuntamiento está disponible en formatos alternos si lo solicita.

Si tiene preguntas sobre esta agenda, o si desea hacer comentarios o presentar quejas con respecto a servicios de la Ciudad, llame al 311.

#### Reglas de Cortesía

Las asambleas del Ayuntamiento Municipal reúnen a ciudadanos de diversos intereses e ideologías. Para asegurar la imparcialidad y el orden durante las asambleas, el Ayuntamiento ha adoptado ciertas reglas de cortesía que aplican a todos los miembros del Ayuntamiento, al personal administrativo, personal de los medios de comunicación, a los ciudadanos, y a visitantes. Estos reglamentos establecen lo siguiente:

- Ninguna persona retrasará o interrumpirá los procedimientos, o se negará a obedecer las órdenes del oficial que preside la asamblea.
- Todas las personas deben de abstenerse de entablar conversaciones, comer, beber y fumar dentro de la cámara del Ayuntamiento.
- Anuncios y pancartas deben permanecer fuera de la cámara del Ayuntamiento.
- No se permite usar teléfonos celulares o enlaces electrónicos (pagers) audibles en la cámara del Ayuntamiento durante audiencias del Ayuntamiento Municipal.

"Los ciudadanos y visitantes presentes durante las asambleas del Ayuntamiento Municipal deben de obedecer las mismas reglas de comportamiento, decoro y buena conducta que se aplican a los miembros del Ayuntamiento Municipal. Cualquier persona que haga comentarios impertinentes, utilice vocabulario obsceno o difamatorio, o que al dirigirse al Ayuntamiento lo haga en forma escandalosa, o si causa disturbio durante la asamblea del Ayuntamiento Municipal, será expulsada de la cámara si el oficial que esté presidiendo la asamblea así lo ordena. Además, se le prohibirá continuar participando en la audiencia ante el Ayuntamiento Municipal. Si el oficial que preside la asamblea no toma acción, cualquier otro miembro del Ayuntamiento Municipal puede tomar medidas para hacer cumplir las reglas establecidas, y el voto afirmativo de la mayoría del Ayuntamiento Municipal precisará al oficial que esté presidiendo la sesión a tomar acción." Según la sección 3.3(c) de las reglas de procedimientos del Ayuntamiento.

#### Handgun Prohibition Notice for Meetings of Government Entities

"Pursuant to Section 30.06, Penal Code (trespass by license holder with a concealed handgun), a person licensed under Subchapter H, Chapter 411, Government Code (handgun licensing law), may not enter this property with a concealed handgun."

"De acuerdo con la sección 30.06 del código penal (ingreso sin autorización de un titular de una licencia con una pistola oculta), una persona con licencia según el subcapitulo h, capitulo 411, código del gobierno (ley sobre licencias para portar pistolas), no puede ingresar a esta propiedad con una pistola oculta."

"Pursuant to Section 30.07, Penal Code (trespass by license holder with an openly carried handgun), a person licensed under Subchapter H, Chapter 411, Government Code (handgun licensing law), may not enter this property with a handgun that is carried openly."

"De acuerdo con la sección 30.07 del código penal (ingreso sin autorización de un titular de una licencia con una pistola a la vista), una persona con licencia según el subcapitulo h, capitulo 411, código del gobierno (ley sobre licencias para portar pistolas), no puede ingresar a esta propiedad con una pistola a la vista."

#### AGENDA CITY COUNCIL MEETING WEDNESDAY, FEBRUARY 8, 2017 ORDER OF BUSINESS

Agenda items for which individuals have registered to speak will be considered <u>no earlier</u> than the time indicated below:

9:00 a.m. INVOCATION AND PLEDGE OF ALLEGIANCE
OPEN MICROPHONE

MINUTES Item 1

CONSENT AGENDA Items 2 - 17

#### ITEMS FOR INDIVIDUAL CONSIDERATION

No earlier Items 18 - 22 than 9:15 a.m.

#### **PUBLIC HEARINGS AND RELATED ACTIONS**

1:00 p.m. Items 23 - 37

NOTE: A revised order of business may be posted prior to the date of the council meeting if necessary.

#### **AGENDA**

#### CITY COUNCIL MEETING

**FEBRUARY 8, 2017** 

CITY OF DALLAS

1500 MARILLA

#### **COUNCIL CHAMBERS, CITY HALL**

DALLAS, TEXAS 75201

9:00 A. M.

Invocation and Pledge of Allegiance (Council Chambers)

Agenda Item/Open Microphone Speakers

#### **VOTING AGENDA**

1. Approval of Minutes of the January 18, 2017 City Council Meeting

#### CONSENT AGENDA

#### Aviation

2. Authorize a second amendment to a certain lease of land and facilities with Piedmont/Hawthorne Holdings, Inc. for the addition of approximately 15,274 square feet of land for a three-year period and for the development of a temporary aviation canopy/aircraft hangar tent at Dallas Love Field - Estimated Revenue: \$31,177 (over the three-year period)

#### **Business Development & Procurement Services**

3. Authorize a three-year service contract for cathodic protection system surveys and inspections for Water Utilities - Russell Corrosion Consultants, LLC, most advantageous proposer of five - Not to exceed \$162,650 - Financing: Water Utilities Current Funds (subject to annual appropriations)

#### **CONSENT AGENDA** (Continued)

#### **Business Development & Procurement Services (Continued)**

- 4. Authorize a three-year service contract for scale repair, calibration, and maintenance services Nicol Scales L.P. dba Nicol Scales & Measurement, single bid Not to exceed \$371,205 Financing: Current Funds (\$134,210), Water Utilities Current Funds (\$179,465), and Sanitation Current Funds (\$57,530) (subject to annual appropriations)
- 5. Authorize a three-year service contract to provide grounds maintenance and xeriscaping for Water Utilities facilities Good Earth Corporation in the amount of \$789,390 and Texas Blooms Organic Landscape Company in the amount of \$213,335, most advantageous proposers of two Total not to exceed \$1,002,725 Financing: Water Utilities Current Funds (subject to annual appropriations)
- 6. Authorize a three-year master agreement for printer toner and cartridges Barbarian USA, Inc. in the amount of \$939,682, The Office Pal, Inc. in the amount of \$206,824, Printer Components, Inc. in the amount of \$27,260, Encon Systems Ltd., Inc. in the amount of \$6,204, and Printing Supplies USA LLC in the amount of \$2,000, lowest responsible bidders of fourteen Total not to exceed \$1,181,970 Financing: Current Funds (\$940,024), Water Utilities Current Funds (\$173,887), Sanitation Current Funds (\$33,259), Aviation Current Funds (\$19,500), Stormwater Drainage Management Current Funds (\$7,700), and Convention and Event Services Current Funds (\$7,600)

#### **Code Compliance**

7. Authorize three-year service agreement contracts with various veterinary clinics/hospitals, corporations, private organizations, non-profit organizations and other businesses to participate in the Authorized Registrar Program to collect the annual registration fee and issue a registration tag for a dog or cat for the City of Dallas - Not to exceed \$300,000 - Financing: Current Funds (subject to annual appropriations)

#### **Economic Development**

- 8. Authorize a public hearing to be held on February 22, 2017, to receive comments concerning the City of Dallas' participation in the Texas Enterprise Zone Program pursuant to the Texas Enterprise Zone Act, Chapter 2303 Texas Government Code, as revised, in order to allow the nomination of The Neiman Marcus Group LLC, 4121 Pinnacle Point Drive, 1700 Pacific Avenue, 1201 Elm Street and 1618 Main Street as an Enterprise Zone Project Financing: No cost consideration to the City
- 9. Authorize (1) rescinding Resolution No. 15-0291, previously approved on February 11, 2015, which authorized a 75 percent real property tax abatement agreement for 8 years with PIHV Mountain Creek, LLC; and (2) a 75 percent business personal property tax abatement agreement for 8 years with PIHV Mountain Creek, LLC and/or CarbonLITE Recycling, LLC on new business personal property to be located at 4685 Mountain Creek Parkway within Mountain Creek Neighborhood Empowerment Zone No. 1 in Dallas Revenue: First year revenue estimated at \$83,688; eight-year revenue estimated at \$546,224 (Estimated revenue foregone for eight-year business personal property tax abatement estimated at \$1,638,672)

#### **CONSENT AGENDA** (Continued)

#### **Mobility and Street Services**

10. Authorize (1) the receipt and deposit of funds in the amount of \$20,874 from Trammell Crow Company for material, equipment and labor provided by the City related to the construction of a traffic signal modification at Woodall Rodgers Freeway and Pearl Street; and (2) an increase in appropriations in the amount of \$20,874 in the Capital Projects Reimbursement Fund - Not to exceed \$20,874 - Financing: Capital Projects Reimbursement Funds

#### **Sustainable Development and Construction**

- 11. Authorize the quitclaim of 68 properties acquired by the taxing authorities from the Tax Foreclosure Sheriff's Sale to the highest bidders; and authorize the execution of release of liens for any non-tax liens that may have been filed by the City and were included in the foreclosure judgment (list attached) Revenue: \$790,865
- 12. Authorize a sixteen-year lease agreement with Dallas Area Rapid Transit for approximately 1,068 square feet of office space located at 2111 South Corinth Street, Suite 109, to be used as the South Oak Cliff Community Court for the period February 1, 2017 through January 31, 2033 Not to exceed \$138,601 (\$138,600 one-time payment for leasehold improvements and a \$1 one-time payment for rent) Financing: Convention and Event Services Current Funds

#### **Water Utilities**

- 13. Authorize (1) a Project Specific Agreement with Dallas County for the design, right-of-way acquisition and construction of approximately 5,500 feet of 96-inch diameter water transmission pipeline located along Wintergreen Road between Main Street and Cockrell Hill Road; and (2) payment to Dallas County for the City's share of right-of-way acquisition and construction costs for Phase I of the project along Wintergreen Road from the intersection of Main Street and Wintergreen Road to approximately 1,300 feet east Not to exceed \$2,120,000 Financing: Water Utilities Capital Improvement Funds
- 14. Authorize a contract with Freese and Nichols, Inc. to provide engineering services for the City of Dallas Comprehensive Wastewater Collection System Assessment Update Not to exceed \$2,167,680 Financing: Water Utilities Capital Construction Funds
- 15. Authorize a contract for the construction of improvements to water meter vaults at three locations (list attached) Oscar Renda Contracting, Inc., lowest responsible bidder of four Not to exceed \$4,000,000 Financing: Water Utilities Capital Construction Funds
- 16. Authorize a contract for the installation of water and wastewater mains at 31 locations (list attached) Ark Contracting Services, LLC, lowest responsible bidder of four Not to exceed \$13,377,380 Financing: Street and Alley Improvement Funds (\$673,745) and Water Utilities Capital Improvement Funds (\$12,703,635)

#### **CONSENT AGENDA** (Continued)

#### Water Utilities (Continued)

17. Authorize Supplemental Agreement No. 3 to the professional services contract with CH2M Hill Engineers, Inc. to provide additional construction management services for construction contracts related to water quality improvements at the Elm Fork Water Treatment Plant and the Bachman Water Treatment Plant and improvements at the Walcrest Pump Station - Not to exceed \$2,397,035, from \$10,686,454 to \$13,083,489 - Financing: Water Utilities Capital Improvement Funds

#### ITEMS FOR INDIVIDUAL CONSIDERATION

#### **City Secretary's Office**

18. Consideration of appointments to boards and commissions and the evaluation and duties of board and commission members (List of nominees is available in the City Secretary's Office)

#### ITEMS FOR FURTHER CONSIDERATION

#### **Housing/Community Services**

- 19. Authorize (1) approval of the development plan submitted to the Dallas Housing Acquisition and Development Corporation by C & C Corporation for the construction of houses; (2) the sale of 10 vacant lots (list attached) from Dallas Housing Acquisition and Development Corporation to C & C Corporation; and (3) execution of a release of lien for any non-tax liens on the 10 properties that may have been filed by the City Financing: No cost consideration to the City
- 20. Authorize (1) approval of the development plan submitted to the Dallas Housing Acquisition and Development Corporation by Confia Homes, L.L.C. for the construction of houses; (2) the sale of 6 vacant lots (list attached) from Dallas Housing Acquisition and Development Corporation to Confia Homes, L.L.C.; and (3) execution of a release of lien for any non-tax liens on the 6 properties that may have been filed by the City Financing: No cost consideration to the City

#### DESIGNATED PUBLIC SUBSIDY MATTERS

#### **Economic Development**

21. Authorize a Chapter 380 e-commerce sales tax grant agreement with Chewy, Inc., a Delaware Corporation, to provide a 10-year e-commerce grant equal to 50 percent of the e-commerce sales taxes paid annually by Chewy.com customers to the City of Dallas for a ten year period beginning March 1, 2017 through February 28, 2027 from its leased facility at 7243 Grady Niblo Road in Dallas, in accordance with the City's Revised Public/Private Partnership Program - Revenue: First year revenue estimated at \$400,000; ten-year revenue is not capped but is estimated to be approximately \$7,015,939 (Estimated ten-year grant agreement payment of \$7,015,939) - Financing: Current Funds (subject to future appropriations)

#### ITEMS FOR INDIVIDUAL CONSIDERATION (Continued)

DESIGNATED PUBLIC SUBSIDY MATTERS (Continued)

#### **Sustainable Development and Construction**

22. Authorize an historic preservation tax exemption for the Lakewood Theater building located at 1825 Abrams Road for a ten-year period on the added value of the land and structure - Revenue Foregone: First year tax revenue foregone estimated at \$7,825 (Estimated revenue foregone over ten years is \$78,250)

#### PUBLIC HEARINGS AND RELATED ACTIONS

#### **Sustainable Development and Construction**

#### **ZONING CASES - CONSENT**

- 23. A public hearing to receive comments regarding an application for and an ordinance granting a CS Commercial Service District and a resolution accepting deed restrictions volunteered by the applicant on property zoned an R-7.5(A) Single Family District on the south line of Ravenview Road, east of Garden Springs Drive

  Recommendation of Staff and CPC: Approval, subject to deed restrictions volunteered by the applicant Z167-108(WE)
- 24. A public hearing to receive comments regarding an application for and an ordinance granting a Planned Development District for MU-3 Mixed Use District uses and a Utility or government installation other than listed limited to a courthouse and offices on property zoned an MU-3 Mixed Use District and Specific Use Permit No. 1507 for a radio, television or microwave tower on the southeast corner of Greenville Avenue and Blackwell Street

Recommendation of Staff and CPC: Approval, subject to a development plan and conditions

Z167-112(WE)

25. A public hearing to receive comments regarding an application for and an ordinance granting an MU-1 Mixed Use tract on property zoned an MF-2(A) Multifamily tract within Subdistrict 9 of Planned Development District No. 298, the Bryan Place Special Purpose District, on an internal lot northwest of the northwest line of Bryan Street and southwest of Burlew Street

Recommendation of Staff and CPC: Approval

Z167-118(SM)

#### **Sustainable Development and Construction** (Continued)

#### ZONING CASES - INDIVIDUAL

A public hearing to receive comments regarding an application for and an ordinance granting a Specific Use Permit for the sale of alcoholic beverages in conjunction with a general merchandise or food store greater than 3,500 square feet on property zoned a CR-D-1 Community Retail District with a D-1 Liquor Control Overlay on the northeast corner of Great Trinity Forest Way (Loop 12) and Jim Miller Road Recommendation of Staff: Approval for a two-year period with eligibility for automatic renewals for additional five-year periods, subject to site plan and conditions Recommendation of CPC: Approval for a two-year period, subject to site plan and conditions Z167-104(WE)

#### ZONING CASES - UNDER ADVISEMENT - INDIVIDUAL

27. A public hearing to receive comments regarding an application for a new subdistrict for Light Commercial/Office and restaurant with drive-in or drive-through service uses within the Light Commercial/Office Subdistrict of Planned Development District No. 631, the West Davis Special Purpose District and an R-7.5(A) Single Family District on property on the southwest corner of West Davis Street and North Westmoreland Road Recommendation of Staff and CPC: Denial

Z156-223(SM)

Note: This item was considered by the City Council at a public hearing on January 11, 2017, and was deferred until February 8, 2017, with the public hearing open

28. A public hearing to receive comments regarding an application for and an ordinance granting a Specific Use Permit for a mini-warehouse use on property zoned a CR-D Community Retail District with a D Liquor Control Overlay on the southeast corner of Military Parkway and North St. Augustine Road

<u>Recommendation of Staff and CPC</u>: <u>Approval</u> for a ten-year period with eligibility for automatic renewals for additional ten-year periods, subject to a site plan, elevations, and conditions

Z156-270(JM)

Note: This item was considered by the City Council at a public hearing on January 25, 2017, and was deferred until February 8, 2017, with the public hearing open

#### **Sustainable Development and Construction** (Continued)

#### ZONING CASES - UNDER ADVISEMENT - INDIVIDUAL (Continued)

29. A public hearing to receive comments regarding an application for (1) a CR Community Retail District with deed restrictions volunteered by the applicant, and (2) a Specific Use Permit for the sale of alcoholic beverages in conjunction with a general merchandise store 3,500 square feet or less on property zoned an NS(A)-D-1 Neighborhood Service District with a D-1 Liquor Control Overlay, with an ordinance granting a CR Community Retail District and a resolution accepting deed restrictions volunteered by the applicant on the west corner of South Beltline Road and Garden Grove Drive

<u>Recommendation of Staff</u>: <u>Approval</u> of a CR Community Retail District with deed restrictions volunteered by the applicant; and <u>approval</u> of a Specific Use Permit for a two-year period with eligibility for automatic renewals for additional five-year periods, subject to a revised site plan and conditions

<u>Recommendation of CPC</u>: <u>Approval</u> of a CR Community Retail District with deed restrictions volunteered by the applicant; and <u>denial</u> of a Specific Use Permit Z156-289(JM)

Note: This item was considered by the City Council at a public hearing on January 11, 2017, and was deferred until February 8, 2017, with the public hearing open

30. A public hearing to receive comments regarding an application for and an ordinance granting the renewal of Specific Use Permit No. 2099 for the sale of alcoholic beverages in conjunction with a general merchandise or food store 3,500 square feet or less on property zoned a CR-D-1 Community Retail District with a D-1 Liquor Control Overlay and deed restrictions on the southwest corner of Great Trinity Forest Way and North Jim Miller Road

<u>Recommendation of Staff</u>: <u>Approval</u> for a two-year period with eligibility for automatic renewals for additional five-year periods, subject to conditions

<u>Recommendation of CPC</u>: <u>Approval</u> for a three-year period, subject to conditions Z156-310(OTH)

Note: This item was considered by the City Council at a public hearing on January 11, 2017, and was deferred until February 8, 2017, with the public hearing open

31. A public hearing to receive comments regarding an application for and an ordinance granting an amendment to Planned Development District No. 937 for R-7.5(A) Single Family District uses and an open-enrollment charter school on the southwest corner of Korgan Street and South Ewing Avenue

<u>Recommendation of Staff and CPC</u>: <u>Approval</u>, subject to conditions Z156-328(WE)

Note: This item was considered by the City Council at a public hearing on November 9, 2016, and was deferred until February 8, 2017, with the public hearing open

#### **Sustainable Development and Construction** (Continued)

#### ZONING CASES - UNDER ADVISEMENT - INDIVIDUAL (Continued)

32. A public hearing to receive comments regarding an application for and an ordinance granting an MF-1(A) Multifamily District on property zoned an NS(A) Neighborhood Service District, on the south corner of Sam Houston Road and Masters Drive Recommendation of Staff and CPC: Approval

Z156-345(PD)

Note: This item was considered by the City Council at public hearings on January 11, 2017 and January 25, 2017, and was deferred until February 8, 2017, with the public hearing open

33. A public hearing to receive comments regarding an application for and an ordinance granting an R-7.5(A) Single Family District on property zoned a CR-D-1 Community Retail District with a D-1 Liquor Control Overlay and deed restrictions on the northwest corner of Haymarket Road and Oakwood Drive

Recommendation of Staff and CPC: Approval with retention of the D-1 Liquor Control Overlay

Z156-347(LE)

Note: This item was considered by the City Council at a public hearing on January 11, 2017, and was deferred until February 8, 2017, with the public hearing open

34. A public hearing to receive comments regarding an application for and an ordinance granting a CS Commercial Service District on property zoned an R-7.5(A) Single Family District, on the south side of Crown Road, east of Newberry Street

Recommendation of Staff and CPC: Approval

Z167-111(AR)

Note: This item was considered by the City Council at a public hearing on January 25, 2017, and was deferred until February 8, 2017, with the public hearing open

#### DESIGNATED ZONING CASES - INDIVIDUAL

35. A public hearing to receive comments regarding an application for and an ordinance granting an MU-3 Mixed Use District and a resolution accepting deed restrictions volunteered by the applicant on property zoned a GO(A) General Office District, on the east line of North Central Expressway, north of Meadow Road

Recommendation of Staff and CPC: Approval, subject to deed restrictions volunteered by the applicant

Z167-103(JM)

#### MISCELLANEOUS HEARINGS

#### **Housing/Community Services**

- 36. A public hearing to receive comments on the proposed sale of one unimproved property acquired by the taxing authorities from the Sheriff to City Wide Community Development Corporation, a qualified non-profit organization; and, at the close of the public hearing, authorize the City Manager to: (1) quitclaim one unimproved property to City Wide Community Development Corporation, under the HB110 process of the City's Land Transfer Program; and (2) release the City's non-tax liens included in the foreclosure judgment and post-judgment non-tax liens, if any (list attached) Revenue: \$1,000
- 37. A public hearing to receive comments on the proposed sale of four unimproved properties acquired by the taxing authorities from the Sheriff to South Dallas Fair Park Innercity Community Development Corporation, a qualified non-profit organization; and, at the close of the public hearing, authorize the City Manager to: (1) quitclaim four unimproved properties (list attached) to South Dallas Fair Park Innercity Community Development Corporation, under the HB110 process of the City's Land Transfer Program; and (2) release the City's non-tax liens included in the foreclosure judgment and post-judgment non-tax liens, if any (list attached) Revenue: \$4,000

## Tax Foreclosed and Seizure Warrant Property Resales Agenda Item # 11

Parce <u>No.</u>			Council <u>District</u>	<u>Zoning</u>	Parcel <u>Size</u>	Struck off <u>Amount</u>	# Bids <u>Rec'd</u>	Minimum Bid <u>Amount</u>	Highest Bid <u>Amount</u>	<u>DCAD</u>	Highest <u>Bidder</u>
1	8337 Alto Garden	I	5	R-7.5(A)	.1747	\$45,120.00	19	\$5,000.00	\$45,000.00	\$44,000.00	Baldemar Olivas and Armida Ochoa
2	2411 Anderson	- 1	7	PD-595	.0561	\$8,554.00	7	\$3,000.00	\$11,500.00	\$10,930.00	Francisco J. Celis
3	1917 E. Ann Arbor	V	4	CR	.1583	\$74,841.00	2	\$3,000.00	\$3,149.00	\$20,690.00	Carlos Sanchez
4	3703 Armor	V	4	CS	.2409	\$4,781.00	6	\$1,000.00	\$3,160.00	\$5,000.00	Butch Benavides
5	3807 Arocha	V	4	CS	.1905	\$5,000.00	4	\$1,000.00	\$2,400.00	\$5,000.00	Benito Mojica
6	3736 Atlanta	V	7	PD-595	.1249	\$6,000.00	4	\$1,000.00	\$2,393.00	\$6,000.00	Title & Title Properties, LLC
7	714 N. Beacon	I	14	PD-397	.1623	\$149,710.00	20	\$30,000.00	\$111,138.63	\$149,710.00	WTL Fitzhugh Investment Group, LLC
8	6014 Blunter	V	8	R-5(A)	.2811	\$10,800.00	4	\$500.00	\$2,652.99	\$10,000.00	Luis Ramirez
9	2202 Bonnie Vie	w V	4	R-7.5Á	.1850	\$18,211.30	13	\$1,000.00	\$4,500.00	\$5,400.00	Katrina Pitre
10	2210 Bonnie Vie	w V	4	R-7.5(A)	.1217	\$18,211.30	19	\$1,000.00	\$16,100.00	\$5,400.00	Corrie Harbert
11	2214 Bonnie Vie	w V	4	R-7.5(A)	.1239	\$18,211.30	18	\$1,000.00	\$6,700.00	\$5,400.00	Gabriel Perez
12	4126 Bonnie Vie	w V	4	R-5(A)	.2829	\$10,000.00	4	\$2,000.00	\$4,975.00	\$10,000.00	Nextlots Now, L.L.C.
13	2706 Britton	- 1	4	CR	.2142	\$9,497.00	8	\$2,000.00	\$13,760.00	\$12,050.00	Amir Azam
14	4430 Canal	V	7	PD-595	.0946	\$3,750.00	1	\$1,000.00	\$2,682.00	\$3,750.00	Miranda Pereyda
15	2647 Carpenter	V	7	PD-595	.1773	\$16,705.00	2	\$1,000.00	\$1,500.00	\$6,000.00	Jeffrey D. Smith
16	2554 Cedar Crest	V	4	NS(A)	.2887	\$9,487.00	9	\$3,000.00	\$8,900.00	\$12,580.00	Jose Žaragosa
17	4708 Collins	V	7	PD 595	.1275	\$1,122.00	2	\$1,000.00	\$5,500.00	\$5,000.00	Francisco J. Celis
18	4611 Collins	V	7	PD 595	.0924	\$10,820.00	1	\$1,000.00	\$1,000.00	\$3,750.00	Tres Bendiciones LLC
19	2807 Colonial	V	7	PD-595	.1101	\$1,421.00	6	\$1,000.00	\$8,788.00	\$12,000.00	Watts Capital Group LLC and Manchester Realty, LLC
20	4224 Colonial	V	7	PD-595	.1996	\$1,954.00	5	\$1,000.00	\$3,799.00	\$7,830.00	The Johnnie Walker Blue Trust
21	4600 Colonial	V	7	PD-595	.1147	\$4,500.00	2	\$1,000.00	\$2,100.00	\$4,500.00	Lane Topletz
22	5125 Corrigan	ı	8	R-7.5(A)	.2078	\$26,610.00	14	\$3,000.00	\$24,900.00	\$28,330.00	Jose Zaragosa
23	3041 Edd Rd	V	8	R-7.5(A)		\$79,410.00	11	\$15,000.00	\$38,751.00	\$70,000.00	Ivan Hernandez and Alejandro Hernandez
24	4603 Electra	V	7	PD-595	.1147	\$28,200.00	2	\$1,000.00	\$2,200.00	\$28,200.00	Benito Mojica
25	2719 S. Ewing	V	4	CR	.0547	\$2,066.00	3	\$1,000.00	\$2,780.00	\$5,500.00	Miranda Pereyda
26	4406 Fernwood	V	4	R-7.5(A)	.5665	\$13,465.00	7	\$2,000.00	\$6,000.00	\$15,750.00	Gaba Group, LLC
27	2622 Fernwood	V	4	R-7.5(A)	.2104	\$10,461.00	8	\$1,000.00	\$13,225.00	\$26,260.00	Guel Family Builders, Inc.
28	9255 Fireside	V	8	R-7.5(A)	.2296	\$14,253.00	13	\$2,000.00	\$18,375.00	\$22,480.00	Guel Family Builders, Inc.
29	3211 Goldspier	V	7	PD-595	.1300	\$1,657.00	1	\$1,000.00	\$3,500.00	\$6,000.00	Faysha Enterprises, LLC
30	1445 Harlandale	V	4	R-7.5(A)	.1847	\$20,133.00	11	\$1,000.00	\$12,050.00	\$11,500.00	Guel Family Builders, Inc.
31	1631 Herald	V	7	PD-595	.1147	\$4,500.00	1	\$1,000.00	\$1,119.00	\$4,500.00	Title & Title Properties, LLC
32	3908 Holmes	V	7	PD-595	.1267	\$4,970.00	1	\$1,000.00	\$1,119.00	\$4,970.00	Title & Title Properties, LLC
33	415 E. Illinois	V	4	R-7.5(A)	.8609	\$9,245.73	8	\$4,000.00	\$22,222.00	\$37,880.00	County Land & Water LLC
34	3460 Kellogg	I	4	R-5(A)	.2159	\$30,180.00	13	\$3,000.00	\$31,000.00	\$34,530.00	Rafael Ruiz Milan and Miguel Espinoza Ocana
35 36	2524 Kool 3316 Linfield	I V	8 4	R-5(A) R-7.5(A)	.1449 .8507	\$39,146.01 \$16,355.00	9 3	\$20,000.00 \$1,000.00	\$65,000.00 \$12,375.00	\$109,990.00 \$12,000.00	Ciel Elizalde Nextlots Now, L.L.C.

## Tax Foreclosed and Seizure Warrant Property Resales Agenda Item # 11 (Continued)

Parce <u>No.</u>		Vac/ Imp	Council <u>District</u>	Zoning	Parcel <u>Size</u>	Struck off <u>Amount</u>	# Bids <u>Rec'd</u>	Minimum Bid <u>Amount</u>	Highest Bid <u>Amount</u>	DCAD	Highest <u>Bidder</u>
37	2319 Marburg	V	7	PD-595	.1761	\$2,781.00	5	\$1,000.00	\$3,500.00	\$6,000.00	Rafael Ruiz Milan and Miguel Espinoza Ocana
38	5832 Margewood	V b	3	R-7.5(A)	.6019	\$18,575.00	5	\$2,000.00	\$12,250.00	\$22,550.00	Cesar Carillo
39	2903 Maryland	V	4	R-7.5(A)		\$13,000.00	8	\$1,000.00	\$14,603.00	\$13,000.00	Amir Azam
40	4502 Maryland	V	4	R-7.5(A)	.1721	\$30,178.00	7	\$1,000.00	\$14,000.00	\$12,500.00	Corrie Harbert
41	4223 Metropolita	n V	7	PD-595	.1494	\$1,752.00	6	\$1,000.00	\$2,705.20	\$5,000.00	Kimiaki Itamura
42	3621 Meyers	V	7	PD-595	.1301	\$12,821.00	3	\$1,000.00	\$2,165.00	\$5,000.00	Butch Benavides
43	2743 Modree	I	4	R-7.5(A)	.2487	\$29,113.00	21	\$5,000.00	\$33,000.00	\$30,020.00	Rafael Ruiz Milan and Miguel Espinoza Ocana
44	2318 Moffatt	- 1	4	R-7.5(A)	.1628	\$9,990.00	4	\$3,000.00	\$10,990.00	\$9,990.00	Juan Gonzalez
45	6011 Park Mano	r I	8	R-5(A)	.1622	\$30,142.00	12	\$10,000.00	\$27,900.00	\$40,020.00	For Greater Purpose, LLC
46	2700 Pennsylvania	V	7	PD-595	.1492	\$3,973.00	5	\$1,000.00	\$5,000.00	\$6,500.00	Paula Rivera
47	2522 Pine	V	7	PD-595	.1678	\$2,572.00	3	\$1,000.00	\$4,220.00	\$6,000.00	Kimiaki Itamura
48	2217 Porterfield	V	4	R-7.5(A)	.2170	\$18,293.32	6	\$1,000.00	\$4,777.00	\$2,250.00	Phoenician Real Estate Investments
49	2205 Porterfield	V	4	R-7.5(A)		\$18,293.32	8	\$1,000.00	\$4,777.00	\$2,250.00	Phoenician Real Estate Investments
50	2218 Porterfield	V	4	R-7.5(A)		\$18,293.32	5	\$1,000.00	\$4,777.00	\$2,250.00	Phoenician Real Estate Investments
51	2213 Porterfield	V	4	R-7.5(A)		\$18,293.32	7	\$1,000.00	\$4,777.00	\$2,250.00	Phoenician Real Estate Investments
52	2214 Porterfield	V	4	R-7.5(A)		\$18,293.32	5	\$1,000.00	\$4,777.00	\$2,250.00	Phoenician Real Estate Investments
53	2209 Porterfield	V	4	R-7.5(A)		\$18,293.32	8	\$1,000.00	\$4,777.00	\$2,250.00	Phoenician Real Estate Investments
54	2221 Porterfield	V	4	R-7.5(A)		\$18,293.32	7	\$1,000.00	\$4,777.00	\$2,250.00	Phoenician Real Estate Investments
55	2206 Porterfield	V	4	R-7.5(A)		\$18,293.32	5	\$1,000.00	\$4,777.00	\$2,250.00	Phoenician Real Estate Investments
56	2210 Porterfield	V	4	R-7.5(A)	.2322	\$18,293.32	5	\$1,000.00	\$4,777.00	\$2,250.00	Phoenician Real Estate Investments
57	2222 Porterfield	V	4	R-7.5(A)	.2329	\$18,293.32	6	\$1,000.00	\$4,777.00	\$2,250.00	Phoenician Real Estate Investments
58	2200 Royal Oaks Lot M	s V	8	R-10(A)	.2444	\$43,200.00	8	\$1,000.00	\$8,650.00	\$14,400.00	Araceli Martinez
59	2200 Royal Oaks Lot N	s V	8	R-10(A)	.2354	\$43,200.00	7	\$1,000.00	\$8,650.00	\$14,400.00	Araceli Martinez
60	15440 Seagoville	e V	8	R-7.5(A)	.1255	\$11,130.00	3	\$3,000.00	\$8,650.00	\$17,000.00	Araceli Martinez
61	1224 Seminole	V	8	R-7.5(A)		\$7,223.00	3	\$3,000.00	\$6,475.00	\$17,500.00	Nextlots Now, L.L.C.
62	1 Sparrow	V	8	A(A)		\$9,468.51	1	\$15,000.00	\$20,001.00	\$41,360.00	Jasmine Ruvalcaba
63	(aka 2000Plainfie 3103 Spurlock	eld) V	2	R-7.5(A)	.1660	\$21,179.00	9	\$3,000.00	\$18,375.00	\$31,590.00	Guel Family Builders,
0.4	4.400.04."	.,		D 7 5 (A)	4700	<b>#44 500 00</b>	40	<b>#4</b> 000 00	<b>#F FOF 00</b>	<b>#44 500 00</b>	Inc.
64	1439 Stella	V	4	R-7.5(A)		\$11,500.00	10	\$1,000.00	\$5,525.00	\$11,500.00	Cesar Carillo
65	8113 Suetelle	V	8	R-7.5(A)		\$19,250.00	3	\$2,000.00	\$5,510.00	\$19,250.00	David Menn
66 67	1438 Waweenoo		4	R-7.5(A)		\$18,592.00	6	\$1,000.00	\$6,001.99	\$43,200.00	Maria D. Martinez
67 68	3911 Wilder 4039 Wind River	· V	7 4	PD-595 R-7.5(A)	.1293 .1935	\$7,000.00 \$32,460.00	7 7	\$250.00 \$1,000.00	\$2,235.06 \$6,375.00	\$6,000.00 \$10,800.00	Maria Luisa Ruiz Nextlots Now L.L.C.

## Water Meter Vault Improvements Agenda Item # 15

Facility Name	Council District				
Cypress Waters Meter Vault	6				
Jamison Meter Vault	6				
Hackberry Pump Station	Outside City Limits				

#### **Installation of Water and Wastewater Mains**

Agenda Item # 16

#### **District 1**

\*Burlington Boulevard from Chalmers Street to Zeb Street \*Granger Street from Brookhaven Drive to Goyens Drive Rio Vista Court from Rio Vista Drive to end Rio Vista Drive from Stemmons Avenue to Handley Drive Zang Boulevard from Page Avenue north

#### **District 2**

Collier Street from Ring Street northeast

\*\*Corinth Street from Good Latimer Expressway to Bourbon Street
Hay Street and Ring Street from Collier Street north
McKee Street from Wall Street to Akard Street

#### **District 4**

Avenue L from 11th Street to Childs Street
\*Garrison Street from Exeter Avenue to Wilhurt Avenue
\*Modree Avenue from Bonnie View Road to Haas Drive

#### District 5

\*Milverton Drive from Greendale Drive to Holcomb Road

#### District 6

Pluto Street from Singleton Boulevard to Schofield Drive

#### District 7

Cypress Avenue from Scyene Road to Briggs Street

- \*\*Michael Lane from Oates Drive to Klondike Drive
- \*\*(Corinth Street from Good Latimer Expressway to Bourbon Street) (See District 2)

#### **District 8**

\*Clearwood Drive from Polk Street to Racine Drive

#### **Installation of Water and Wastewater Mains**

Agenda Item # 16 (Continued)

#### **District 9**

Alley between Highwood Drive and Materhorn Drive from Shiloh Road to Materhorn Drive

Blue Valley Lane from Lakefair Circle west

- \*Wakefield Circle from Wakefield Street to end
- \*Watterson Drive from Delford Circle to Barnes Bridge Road
- \*\*(Michael Lane from Oates Drive to Klondike Drive)
  (See District 7)

#### **District 10**

Liptonshire Drive at Liptonshire cul-de-sac

#### **District 13**

- \*Bowman Boulevard from Rickshaw Drive to Walnut Hill Lane
- \*Preston Park Drive from Stanford Avenue to Lovers Lane
- \*Rickshaw Drive from Bowman Boulevard to Glenrio Lane

Townsend Drive from Cox Lane to Vinecrest Drive

Walnut Hill Lane from Bowman Boulevard west

#### **District 14**

- \*Arrowhead Drive from Stonebridge Drive northwest
- \*Homer Street from alley north of Miller Avenue south
- \*Jackson Street from Houston Street to Austin Street

#### **Outside City Limits**

County Road 322 (future FM 3486)

<sup>\*</sup>Includes funding participation from Mobility and Street Services

<sup>\*\*</sup>Project limits in more than one Council District

## Land Bank (DHADC) Sale of Lots to C & C Corporation Agenda Item # 19

Property Address	<u>Mapsco</u>	Council <u>District</u>	Amount of <u>Non-Tax Liens</u>
1. 2630 Camel	66N	8	\$ 4,948.24
2. 4534 Cherbourg	56Z	7	\$ 3,983.66
3. 4549 Cherbourg	56Z	7	\$ 6,109.79
4. 4640 Cherbourg	57W	7	\$ 9,444.73
5. 4559 Corregidor	56Z	7	\$ 9,243.24
<ol><li>6. 2323 Fatima</li></ol>	65R	8	\$ 909.45
<ol> <li>2639 Fatima</li> </ol>	66N	8	\$ 9,411.56
8. 2825 Gooch	66N	8	\$16,262.89
9. 2719 Pall Mall	66N	8	\$ 7,839.11
10. 7903 Trojan	56V	7	\$ 6,727.99

## Land Bank (DHADC) Sale of Lots to Confia Homes, L.L.C. Agenda Item # 20

Property Address	<u>Mapsco</u>	Council <u>District</u>	Amount of Non-Tax Liens
1. 3107 Reynolds	47J	2	\$39,303.21
2. 2021 N. Montclair	44S	6	\$14,082.47
3. 1826 Duluth	44N	6	\$ 2,868.55
4. 3321 Nomas	43K	6	\$15,150.73
5. 2611 Kool	66N	8	\$ 7,948.74
<ol><li>4006 Soloman</li></ol>	43F	6	\$17,372.42

## Tax Foreclosure and Seizure Property Resale Agenda Item # 36

Paro <u>No.</u>	cel <u>Address</u>	Non-Profit Organization	<u>Mapsco</u>	DCAD Amount	Sale <u>Amount</u>	Vac/ Imp	Zoning	Council <u>District</u>
1.	3831 Opal	City Wide Community Development Corporation	65C	\$7,000	\$1,000.00	V	R-7.5(A)	4

#### Tax Foreclosure and Seizure Property Resale Agenda Item # 37

Par <u>No.</u>	cel <u>Address</u>	Non-Profit Organization	<u>Mapsco</u>	DCAD Amount	Sale <u>Amount</u>	Vac/ <u>Imp</u>	<u>Zoning</u>	Council District
1.	4015 Metropolitan	South Dallas Fair Park Innercity Community Development Corporation	46R	\$5,000	\$1,000.00	V	PD-595	7
2.	4339 Metropolitan	South Dallas Fair Park Innercity Community Development Corporation	46R	\$5,000	\$1,000.00	V	PD-595	7
3.	3614 Carl	South Dallas Fair Park Innercity Community Development Corporation	46Q	\$5,000	\$1,000.00	V	PD-595	7
4.	3810 Carl	South Dallas Fair Park Innercity Community Development Corporation	46Q	\$5,000	\$1,000.00	V	PD-595	7

#### **EXECUTIVE SESSION NOTICE**

A closed executive session may be held if the discussion of any of the above agenda items concerns one of the following:

- 1. seeking the advice of its attorney about pending or contemplated litigation, settlement offers, or any matter in which the duty of the attorney to the City Council under the Texas Disciplinary Rules of Professional Conduct of the State Bar of Texas clearly conflicts with the Texas Open Meetings Act. [Tex. Govt. Code §551.071]
- 2. deliberating the purchase, exchange, lease, or value of real property if deliberation in an open meeting would have a detrimental effect on the position of the city in negotiations with a third person. [Tex. Govt. Code §551.072]
- 3. deliberating a negotiated contract for a prospective gift or donation to the city if deliberation in an open meeting would have a detrimental effect on the position of the city in negotiations with a third person. [Tex. Govt. Code §551.073]
- 4. deliberating the appointment, employment, evaluation, reassignment, duties, discipline, or dismissal of a public officer or employee; or to hear a complaint or charge against an officer or employee unless the officer or employee who is the subject of the deliberation or hearing requests a public hearing. [Tex. Govt. Code §551.074]
- 5. deliberating the deployment, or specific occasions for implementation, of security personnel or devices. [Tex. Govt. Code §551.076]
- 6. discussing or deliberating commercial or financial information that the city has received from a business prospect that the city seeks to have locate, stay or expand in or near the city and with which the city is conducting economic development negotiations; or deliberating the offer of a financial or other incentive to a business prospect. [Tex Govt. Code §551.087]

ITEM		IND							
#	OK	DEF	DISTRICT	TYPE		DOLLARS	LOCAL	MWBE	DESCRIPTION
1			All	V	NA	NA	NA	NA	Approval of Minutes of the January 18, 2017 City Council Meeting
2			2 All	С	AVI PBD, WTR	REV \$31,176.72 \$162,650.00	NA 0.00%	NA 24.00%	Authorize a second amendment to a certain lease of land and facilities with Piedmont/Hawthorne Holdings, Inc. for the addition of approximately 15,274 square feet of land for a three-year period and for the development of a temporary aviation canopy/aircraft hangar tent at Dallas Love Field - Estimated Revenue: \$31,177 (over the three-year period)  Authorize a three-year service contract for cathodic protection system surveys and inspections for Water Utilities - Russell Corrosion Consultants, LLC, most advantageous proposer of five - Not to exceed \$162,650 - Financing: Water Utilities Current Funds (subject to annual appropriations)
4			All	С	PBD, CCS, FIR, POL, SAN, WTR	\$371,205.00	100.00%	0.00%	Authorize a three-year service contract for scale repair, calibration, and maintenance services - Nicol Scales L.P. dba Nicol Scales & Measurement, single bid - Not to exceed \$371,205 - Financing: Current Funds (\$134,210), Water Utilities Current Funds (\$179,465), and Sanitation Current Funds (\$57,530) (subject to annual appropriations)
5			All	С	PBD, WTR	\$1,002,724.51	81.25%	18.75%	Authorize a three-year service contract to provide grounds maintenance and xeriscaping for Water Utilities facilities - Good Earth Corporation in the amount of \$789,390 and Texas Blooms Organic Landscape Company in the amount of \$213,335, most advantageous proposers of two - Total not to exceed \$1,002,725 - Financing: Water Utilities Current Funds (subject to annual appropriations)
6			All	С	PBD, AVI, CES, FIR, POL, SAN, TWM, WTR	\$1,181,969.32	0.00%	79.50%	
7			All	O	ccs	\$300,000.00	NA	NA	Authorize three-year service agreement contracts with various veterinary clinics/hospitals, corporations, private organizations, non-profit organizations and other businesses to participate in the Authorized Registrar Program to collect the annual registration fee and issue a registration tag for a dog or cat for the City of Dallas - Not to exceed \$300,000 - Financing: Current Funds (subject to annual appropriations)
8			3, 14	С	ECO	NC	NA	NA	Authorize a public hearing to be held on February 22, 2017, to receive comments concerning the City of Dallas' participation in the Texas Enterprise Zone Program pursuant to the Texas Enterprise Zone Act, Chapter 2303 Texas Government Code, as revised, in order to allow the nomination of The Neiman Marcus Group LLC, 4121 Pinnacle Point Drive, 1700 Pacific Avenue, 1201 Elm Street and 1618 Main Street as an Enterprise Zone Project - Financing: No cost consideration to the City
9			3	С	ECO	NC	NA	NA	Authorize (1) rescinding Resolution No. 15-0291, previously approved on February 11, 2015, which authorized a 75 percent real property tax abatement agreement for 8 years with PIHV Mountain Creek, LLC; and (2) a 75 percent business personal property tax abatement agreement for 8 years with PIHV Mountain Creek, LLC and/or CarbonLITE Recycling, LLC on new business personal property to be located at 4685 Mountain Creek Parkway within Mountain Creek Neighborhood Empowerment Zone No. 1 in Dallas - Revenue: First year revenue estimated at \$83,688; eight-year revenue estimated at \$546,224 (Estimated revenue foregone for eight-year business personal property tax abatement estimated at \$1,638,672)
10			14	С	STS	GT	NA	NA	Authorize (1) the receipt and deposit of funds in the amount of \$20,874 from Trammell Crow Company for material, equipment and labor provided by the City related to the construction of a traffic signal modification at Woodall Rodgers Freeway and Pearl Street; and (2) an increase in appropriations in the amount of \$20,874 in the Capital Projects Reimbursement Fund - Not to exceed \$20,874 - Financing: Capital Projects Reimbursement Funds
11			2, 3, 4, 5, 7, 8, 14	С	DEV	REV \$790,864.87	NA	NA	Authorize the quitclaim of 68 properties acquired by the taxing authorities from the Tax Foreclosure Sheriff's Sale to the highest bidders; and authorize the execution of release of liens for any non-tax liens that may have been filed by the City and were included in the foreclosure judgment - Revenue: \$790,865

ITEM										
#	ОК	DEF	DISTRICT	TYPE	DEPT.	DOLLARS	LOCAL	MWBE	DESCRIPTION	
12			4	С	DEV, ATT, CES	\$138,601.00	NA	NA	Authorize a sixteen-year lease agreement with Dallas Area Rapid Transit for approximately 1,068 square feet of office space located at 2111 South Corinth Street, Suite 109, to be used as the South Oak Cliff Community Court for the period February 1, 2017 through January 31, 2033 - Not to exceed \$138,601 (\$138,600 one-time payment for leasehold improvements and a \$1 one-time payment for rent) - Financing: Convention and Event Services Current Funds	
									Authorize (1) a Project Specific Agreement with Dallas County for the design, right-of-way acquisition and construction of approximately 5,500 feet of 96-inch diameter water transmission pipeline located along Wintergreen Road between Main Street and Cockrell Hill Road; and (2) payment to Dallas County for the City's share of right-of-way acquisition and construction costs for Phase I of the project along Wintergreen Road from the intersection of Main Street and Wintergreen Road to approximately 1,300 feet east - Not to exceed \$2,120,000 - Financing: Water Utilities Capital Improvement	
13	-		Outside	С	WTR	\$2,120,000.00	NA	NA	Funds  Authorize a contract with Freese and Nichols, Inc. to provide engineering services for the City of Dallas Comprehensive	
14			All	С	WTR	\$2,167,680.00	90.56%	25.67%	Wastewater Collection System Assessment Update - Not to exceed \$2,167,680 - Financing: Water Utilities Capital Construction Funds	
15			6, Outside	С	WTR	\$4,000,000.00	0.00%	18.24%	Authorize a contract for the construction of improvements to water meter vaults at three locations - Oscar Renda Contracting, Inc., lowest responsible bidder of four - Not to exceed \$4,000,000 - Financing: Water Utilities Capital Construction Funds	
16			1, 2, 4, 5, 6, 7, 8, 9, 10, 13, 14, Outside	O	WTR, STS	\$13,377,380.00	22.35%	27.31%	Authorize a contract for the installation of water and wastewater mains at 31 locations - Ark Contracting Services, LLC, lowest responsible bidder of four - Not to exceed \$13,377,380 - Financing: Street and Alley Improvement Funds (\$673,745) and Water Utilities Capital Improvement Funds (\$12,703,635)	
17			6, 11, Outside	О .	WTR	\$2,397,035.00	98.54%	26.00%	Authorize Supplemental Agreement No. 3 to the professional services contract with CH2M Hill Engineers, Inc. to provide additional construction management services for construction contracts related to water quality improvements at the Elm Fork Water Treatment Plant and the Bachman Water Treatment Plant and improvements at the Walcrest Pump Station - Not to exceed \$2,397,035, from \$10,686,454 to \$13,083,489 - Financing: Water Utilities Capital Improvement Funds  Consideration of appointments to boards and commissions and the evaluation and duties of board and commission	
18	-		N/A	I	SEC	NC	N/A	N/A	members (List of nominees is available in the City Secretary's Office)	
19			7, 8	I	HOU	NC	NA	NA	Authorize (1) approval of the development plan submitted to the Dallas Housing Acquisition and Development Corporation by C & C Corporation for the construction of houses; (2) the sale of 10 vacant lots from Dallas Housing Acquisition and Development Corporation to C & C Corporation; and (3) execution of a release of lien for any non-tax liens on the 10 properties that may have been filed by the City - Financing: No cost consideration to the City	
20			2, 6, 8	I	HOU	NC	NA	NA	Authorize (1) approval of the development plan submitted to the Dallas Housing Acquisition and Development Corporation by Confia Homes, L.L.C. for the construction of houses; (2) the sale of 6 vacant lots from Dallas Housing Acquisition and Development Corporation to Confia Homes, L.L.C.; and (3) execution of a release of lien for any non-tax liens on the 6 properties that may have been filed by the City - Financing: No cost consideration to the City	
21			3	1	ECO	\$7,015,939.00	NA	NA	Authorize a Chapter 380 e-commerce sales tax grant agreement with Chewy, Inc., a Delaware Corporation, to provide a 10-year e-commerce grant equal to 50 percent of the e-commerce sales taxes paid annually by Chewy.com customers to the City of Dallas for a ten year period beginning March 1, 2017 through February 28, 2027 from its leased facility at 7243 Grady Niblo Road in Dallas, in accordance with the City's Revised Public/Private Partnership Program - Revenue: First year revenue estimated at \$400,000; ten-year revenue is not capped but is estimated to be approximately \$7,015,939 (Estimated ten-year grant agreement payment of \$7,015,939) - Financing: Current Funds (subject to future appropriations)	
22			14	ı	DEV	REV \$-7,825	NA	NA	Authorize an historic preservation tax exemption for the Lakewood Theater building located at 1825 Abrams Road for a ten-year period on the added value of the land and structure - Revenue Foregone: First year tax revenue foregone estimated at \$7,825 (Estimated revenue foregone over ten years is \$78,250)	

ITEM	TEM IND								
#	OK	DEF	DISTRICT	TYPE	DEPT.	DOLLARS	LOCAL	MWBE	DESCRIPTION
									A public hearing to receive comments regarding an application for and an ordinance granting a CS Commercial Service District and a resolution accepting deed restrictions volunteered by the applicant on property zoned an R-7.5(A) Single
23	<u> </u>		8	PH	DEV	NC	NA	NA	Family District on the south line of Ravenview Road, east of Garden Springs Drive
24			13	PH	DEV	NC	NA	NA	A public hearing to receive comments regarding an application for and an ordinance granting a Planned Development District for MU-3 Mixed Use District uses and a Utility or government installation other than listed limited to a courthouse and offices on property zoned an MU-3 Mixed Use District and Specific Use Permit No. 1507 for a radio, television or microwave tower on the southeast corner of Greenville Avenue and Blackwell Street
25			2	PH	DEV	NC	NA	NA	A public hearing to receive comments regarding an application for and an ordinance granting an MU-1 Mixed Use tract on property zoned an MF-2(A) Multifamily tract within Subdistrict 9 of Planned Development District No. 298, the Bryan Place Special Purpose District, on an internal lot northwest of the northwest line of Bryan Street and southwest of Burlew Street A public hearing to receive comments regarding an application for and an ordinance granting a Specific Use Permit for the
26			8	PH	DEV	NC	NA	NA	sale of alcoholic beverages in conjunction with a general merchandise or food store greater than 3,500 square feet on property zoned a CR-D-1 Community Retail District with a D-1 Liquor Control Overlay on the northeast corner of Great Trinity Forest Way (Loop 12) and Jim Miller Road
27			1	PH	DEV	NC	NA	NA	A public hearing to receive comments regarding an application for a new subdistrict for Light Commercial/Office and restaurant with drive-in or drive-through service uses within the Light Commercial/Office Subdistrict of Planned Development District No. 631, the West Davis Special Purpose District and an R-7.5(A) Single Family District on property on the southwest corner of West Davis Street and North Westmoreland Road
28			7	PH	DEV	NC	NA	NA	A public hearing to receive comments regarding an application for and an ordinance granting a Specific Use Permit for a mini-warehouse use on property zoned a CR-D Community Retail District with a D Liquor Control Overlay on the southeast corner of Military Parkway and North St. Augustine Road
29			8	PH	DEV	NC	NA	NA	A public hearing to receive comments regarding an application for (1) a CR Community Retail District with deed restrictions volunteered by the applicant, and (2) a Specific Use Permit for the sale of alcoholic beverages in conjunction with a general merchandise store 3,500 square feet or less on property zoned an NS(A)-D-1 Neighborhood Service District with a D-1 Liquor Control Overlay, with an ordinance granting a CR Community Retail District and a resolution accepting deed restrictions volunteered by the applicant on the west corner of South Beltline Road and Garden Grove Drive
30			8	PH	DEV	NC	NA	NA	A public hearing to receive comments regarding an application for and an ordinance granting the renewal of Specific Use Permit No. 2099 for the sale of alcoholic beverages in conjunction with a general merchandise or food store 3,500 square feet or less on property zoned a CR-D-1 Community Retail District with a D-1 Liquor Control Overlay and deed restrictions on the southwest corner of Great Trinity Forest Way and North Jim Miller Road
31			4	PH	DEV	NC	NA	NA	A public hearing to receive comments regarding an application for and an ordinance granting an amendment to Planned Development District No. 937 for R-7.5(A) Single Family District uses and an open-enrollment charter school on the southwest corner of Korgan Street and South Ewing Avenue
32			7	PH	DEV	NC	NA	NA	A public hearing to receive comments regarding an application for and an ordinance granting an MF-1(A) Multifamily District on property zoned an NS(A) Neighborhood Service District, on the south corner of Sam Houston Road and Masters Drive
33			8	PH	DEV	NC	NA	NA	A public hearing to receive comments regarding an application for and an ordinance granting an R-7.5(A) Single Family District on property zoned a CR-D-1 Community Retail District with a D-1 Liquor Control Overlay and deed restrictions on the northwest corner of Haymarket Road and Oakwood Drive
34			6	PH	DEV	NC	NA	NA	A public hearing to receive comments regarding an application for and an ordinance granting a CS Commercial Service District on property zoned an R-7.5(A) Single Family District, on the south side of Crown Road, east of Newberry Street
35			13	PH	DEV	NC	NA	NA	A public hearing to receive comments regarding an application for and an ordinance granting an MU-3 Mixed Use District and a resolution accepting deed restrictions volunteered by the applicant on property zoned a GO(A) General Office District, on the east line of North Central Expressway, north of Meadow Road

ITEM		IND	1							
#	OK	DEF	F DISTRICT TYPE DEPT. DOLLA		DOLLARS	LOCAL MWBE		DESCRIPTION		
36			4	РН	HOU	REV \$1,000	NA		A public hearing to receive comments on the proposed sale of one unimproved property acquired by the taxing authorities from the Sheriff to City Wide Community Development Corporation, a qualified non-profit organization; and, at the close of the public hearing, authorize the City Manager to: (1) quitclaim one unimproved property to City Wide Community Development Corporation, under the HB110 process of the City's Land Transfer Program; and (2) release the City's non-tax liens included in the foreclosure judgment and post-judgment non-tax liens, if any - Revenue: \$1,000	
37			7	PH	HOU	REV \$4,000	NA	NA	A public hearing to receive comments on the proposed sale of four unimproved properties acquired by the taxing authorities from the Sheriff to South Dallas Fair Park Innercity Community Development Corporation, a qualified non-profit organization; and, at the close of the public hearing, authorize the City Manager to: (1) quitclaim four unimproved properties to South Dallas Fair Park Innercity Community Development Corporation, under the HB110 process of the City's Land Transfer Program; and (2) release the City's non-tax liens included in the foreclosure judgment and post-judgment non-tax liens, if any - Revenue: \$4,000	

TOTAL \$34,235,183.83

#### **AGENDA ITEM #2**

**KEY FOCUS AREA:** Economic Vibrancy

AGENDA DATE: February 8, 2017

COUNCIL DISTRICT(S): 2

**DEPARTMENT:** Aviation

CMO: Theresa O'Donnell, 670-3309

MAPSCO: 34E

#### **SUBJECT**

Authorize a second amendment to a certain lease of land and facilities with Piedmont/Hawthorne Holdings, Inc. for the addition of approximately 15,274 square feet of land for a three-year period and for the development of a temporary aviation canopy/aircraft hangar tent at Dallas Love Field - Estimated Revenue: \$31,177 (over the three-year period)

#### **BACKGROUND**

The proposed second lease amendment with Piedmont/Hawthorne Holdings, Inc., will add approximately 0.35 acres (15,274 sf) of land for the three (3) year period for the development of a temporary aviation canopy/aircraft hangar tent (see exhibit A). This temporary canopy is to provide shelter for an existing 737-800 class aircraft. The current leased property is supporting aircrafts and will see an increase in activity over the next three (3) years. The temporary canopy will provide ground crews and aircraft protection from weather and will reduce impacts to schedules due to weather related delays. The proposed temporary canopy will be comprised of aluminum & high tension fabric and located at the Raytheon facility at Dallas Love Field. Piedmont/Hawthorne Holdings, Inc., will develop, construct, utilize and complete removal of the proposed temporary canopy and restore the additional leased land to its prior condition, as requested by the City, on or before the completion of the three (3) year period (see exhibit B).

#### PRIOR ACTION/REVIEW (COUNCIL, BOARDS, COMMISSIONS)

Authorized the original Lease on July 11, 1984, by Resolution No. 84-2239.

Authorized the First Amendment on November 11, 1998, by Resolution No. 98-3260.

Information about this item will be provided to the Economic Development Committee on February 6, 2017.

#### **FISCAL INFORMATION**

\$31,176.72 - Estimated Revenue (over the three-year period)

FY017 - \$6,062.14 Estimated Revenue

FY018 - \$10,392.24 Estimated Revenue

FY019 - \$10,392.24 Estimated Revenue

FY020 - \$4,330.10 Estimated Revenue

# Exhibit A

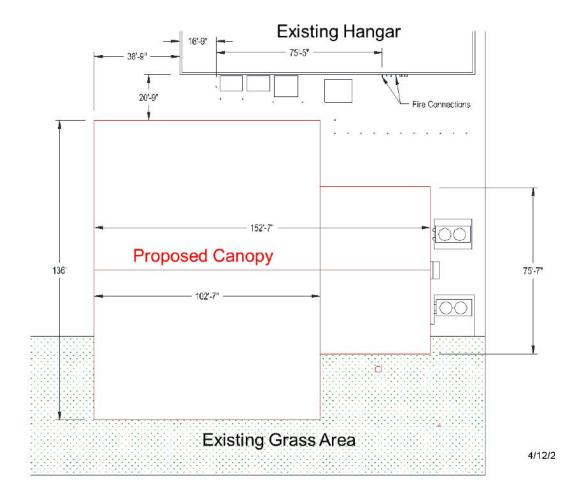


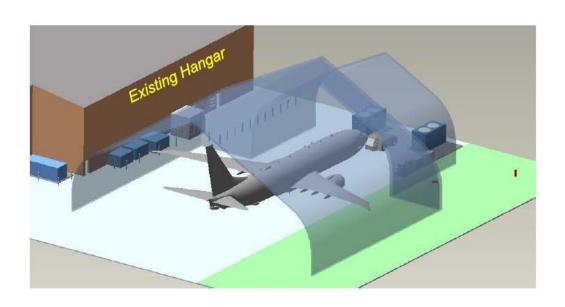
Figure 2- Location of Proposed Canopy



Figure 3 - Location of Proposed Canopy

# Exhibit B





**WHEREAS**, the City of Dallas owns that certain airport in Dallas more commonly known as Dallas Love Field; and,

**WHEREAS,** on July 11, 1984, the City of Dallas entered into that certain Lease of Land and Facilities at Dallas Love Field with Associated Air Center, Inc., as assigned to Piedmont/Hawthorne Holdings, Inc.; and,

**WHEREAS,** Piedmont/Hawthorne Holdings, Inc., has requested additional land for the development of a temporary aviation canopy/aircraft hangar tent; and,

**WHEREAS**, the Department of Aviation desires to lease approximately 0.35 acres (15,274 sq. ft.) of land to Piedmont/Hawthorne Holdings, Inc., for a three (3) year period, and for the development of a temporary aviation canopy.

Now, Therefore,

#### BE IT RESOLVED BY THE CITY COUNCIL OF THE CITY OF DALLAS:

**Section 1.** That the City Manager, upon approval as to form by the City Attorney, is hereby authorized to execute a Second Amendment with Piedmont/Hawthorne Holdings, Inc. for the addition of approximately 0.35 acres (15,274 sq. ft.) of land at Dallas Love Field for a three-year period.

**Section 2.** That the key terms and conditions of the second amendment are:

- (a) The additional 0.35 acres (15,274 sq.ft.) of land shall be leased for a term of three (3) years from the effective date of the second amendment.
- (b) The ground lease rental rate shall commence at \$0.80 per sq. ft. for improved ground and \$0.65 per sq.ft. for unimproved ground.
- (c) Piedmont/Hawthorne Holdings, Inc. will develop, construct, utilize and complete removal of the proposed temporary canopy/aircraft hangar tent and restore the additional leased land to its prior condition, as requested by the City, on or before the completion of the three (3) year period.

**Section 3.** That the Chief Financial Officer is hereby authorized to deposit all revenues received to: AVI Operating Fund 0130, Dept. AVI, Unit 7725, Revenue Source 7814.

**Section 4.** That this resolution shall take effect immediately from and after its passage in accordance with the provisions of the Charter of the City of Dallas, and it is accordingly so resolved.

#### **AGENDA ITEM #3**

**KEY FOCUS AREA**: E-Gov

AGENDA DATE: February 8, 2017

COUNCIL DISTRICT(S): All

**DEPARTMENT:** Business Development & Procurement Services

Water Utilities

CMO: Elizabeth Reich, 670-7804

Mark McDaniel, 670-3256

MAPSCO: N/A

**SUBJECT** 

Authorize a three-year service contract for cathodic protection system surveys and inspections for Water Utilities - Russell Corrosion Consultants, LLC, most advantageous proposer of five - Not to exceed \$162,650 - Financing: Water Utilities Current Funds (subject to annual appropriations)

## **BACKGROUND**

This action does not encumber funds; the purpose of a service contract is to establish firm pricing for services, for a specific term, which are ordered on an as needed basis.

This service contract will allow Water Utilities (DWU) to provide National Association of Corrosion Engineers certified inspection and testing of corrosion protection systems currently operating within the City's potable pipeline system. This contract will include annual inspections as well as locate and determine repair needs. Cathodic protection systems protect a wide range of metallic pipelines in various environments. The corrosion protection system works to extend the life of the existing infrastructure by protecting the internal and external steel components of water mains from corrosion. Currently DWU has approximately 29 miles of large diameter water mains protected by cathodic protection systems.

In this solicitation Business Development and Procurement Services required bidders to submit a response using unit pricing. This bid resulted in a 2.83 percent increase over comparable unit prices for services for the bid awarded in 2013.

## **BACKGROUND (Continued)**

A five member evaluation committee from the following departments reviewed and evaluated the proposals:

- Trinity Watershed Management (1)
- Water Utilities (2)
- Business Development and Procurement Services (2)\*

\*Business Development and Procurement Services only evaluated cost and the Business Inclusion and Development Plan.

The committee selected the successful respondent on the basis of demonstrated competence and qualifications under the following criteria:

•	Cost	40 points
•	Experience	30 points
•	Approach	15 points
•	Business Inclusion and Development Plan	15 points

As part of the solicitation process and in an effort to increase competition, Business Development and Procurement Services (BDPS) used its procurement system to send out 1,376 email bid notifications to vendors registered under respective commodities. To further increase competition, BDPS uses historical solicitation information, the internet, and vendor contact information obtained from user departments to contact additional vendors by phone. Additionally, in an effort to secure more bids, BDPS' ResourceLINK Team (RLT) sent notifications to 25 chambers of commerce, the DFW Minority Business Council, and the Women's Business Council – Southwest, to ensure maximum vendor outreach.

The recommended vendors meet the wage floor rate of \$10.37 (for applicable service component) approved by City Council on November 10, 2015, by Resolution No. 15-2141.

## PRIOR ACTION/REVIEW (COUNCIL, BOARDS, COMMISSIONS)

On May 22, 2013, City Council authorized a three-year service contract to conduct corrosion inspections of water mains by Resolution No. 13-0800.

Information about this item will be provided to the Budget, Finance, and Audit Committee on February 6, 2017.

#### FISCAL INFORMATION

\$162,650.00 - Water Utilities Currents Funds (subject to annual appropriations)

## M/WBE INFORMATION

344 - Vendors contacted

344 - No response

- 0 Response (Bid)
- 0 Response (No bid)
- 0 Successful

The recommended awardee has fulfilled the good faith requirements set forth in the Business Inclusion and Development (BID) Plan adopted by Council Resolution No. 08-2826, as amended.

## **ETHNIC COMPOSITION**

## Russell Corrosion Consultants, LLC

White Male	15	White Female	3
Black Male	1	Black Female	0
Hispanic Male	2	Hispanic Female	0
Other Male	5	Other Female	0

### PROPOSAL INFORMATION

Business Development and Procurement Services received the following proposals from solicitation number BMZ1610. We opened them on July 8, 2016. We recommend the City Council award this service contract in its entirety to the most advantageous proposer.

<sup>\*</sup>Denotes successful proposer

<u>Proposers</u>	<u>Address</u>	<u>Score</u>	<u>Amount</u>
*Russell Corrosion Consultants, LLC	7130 Minstrel Way Suite 230 Columbia, MD 21045	93.67	\$162,650.00
Allied Corrosion, Inc.	1550 Cobb Industrial Dr. Marietta, GA 30066	70.68	\$178,960.00
Dreiym Engineering PLLC	12514 Colony Hill Ln. Houston, TX 77014	61.42	\$249,411.93
Corrpro Companies, Inc.	7000 B Hollister St. Houston, TX 77040	71.72	\$329,854.70

# **PROPOSAL INFORMATION (Continued)**

<u>Proposers</u>	<u>Address</u>	<u>Score</u>	<u>Amount</u>
Kleinfelder, Inc.	7805 Mesquite Bend Dr. Suite 100 Irving, TX 75063	67.34	\$443,500.00

# <u>OWNER</u>

# **Russell Corrosion Consultants, LLC**

Thomas Ziegenfuss, President Richard Grant, Vice President Mitch Hulet, Secretary Ed Czekaj, Treasurer

## **BUSINESS INCLUSION AND DEVELOPMENT PLAN SUMMARY**

PROJECT: Authorize a three-year service contract for cathodic protection system surveys and inspections for Water Utilities - Russell Corrosion Consultants, LLC, most advantageous proposer of five - Not to exceed \$162,650 - Financing: Water Utilities Current Funds (subject to annual appropriations)

Russell Corrosion Consultants, LLC is a non-local, non-minority firm, has signed the "Business Inclusion & Development" documentation, and proposes to use the following sub-contractors.

PROJECT CATEGORY: Other Services

#### LOCAL/NON-LOCAL CONTRACT SUMMARY

	<u>Amount</u>	<u>Percent</u>
Total local contracts	\$0.00	0.00%
Total non-local contracts	\$162,650.00	100.00%
TOTAL CONTRACT	\$162,650.00	100.00%

## **LOCAL/NON-LOCAL M/WBE PARTICIPATION**

#### **Local Contractors / Sub-Contractors**

None

#### Non-Local Contractors / Sub-Contractors

Non-local	<u>Certification</u>	<u>Amount</u>	<u>Percent</u>
Alliance Geotechnical Group	BMDB94986Y0117	\$14,036.00	8.63%
Texoma Corrision Services	NMMB64282N0217	\$25,000.00	15.37%
Total Minority - Non-local		\$39,036.00	24.00%

#### **TOTAL M/WBE CONTRACT PARTICIPATION**

	<u>Local</u>	<u>Percent</u>	Local & Non-Local	<u>Percent</u>
African American	\$0.00	0.00%	\$14,036.00	8.63%
Hispanic American	\$0.00	0.00%	\$0.00	0.00%
Asian American	\$0.00	0.00%	\$0.00	0.00%
Native American	\$0.00	0.00%	\$25,000.00	15.37%
WBE	\$0.00	0.00%	\$0.00	0.00%
Total	\$0.00	0.00%	\$39,036.00	24.00%

**WHEREAS**, on May 22, 2013, City Council authorized a three-year service contract to conduct corrosion inspections of water mains by Resolution No. 13-0800;

#### NOW, THEREFORE,

#### BE IT RESOLVED BY THE CITY COUNCIL OF THE CITY OF DALLAS:

**Section 1.** That the City Manager is authorized to execute a service contract with Russell Corrosion Consultants, LLC (VS0000060612) for cathodic protection system surveys and inspections for Water Utilities, for a term of three years in an amount not to exceed \$162,650.00, upon approval as to form by the City Attorney. If the service was bid or proposed on an as needed, unit price basis for performance of specified tasks, payment to Russell Corrosion Consultants, LLC shall be based only on the amount of the services directed to be performed by the City and properly performed by Russell Corrosion Consultants, LLC under the contract.

**Section 2.** That the Chief Financial Officer is hereby authorized to disburse funds in an amount not to exceed \$162,650.00 (subject to annual appropriations) from Service Contract number BMZ1610.

**Section 3.** That this resolution shall take effect immediately from and after its passage in accordance with the provisions of the Charter of the City of Dallas, and it is accordingly so resolved.

#### **AGENDA ITEM #4**

**KEY FOCUS AREA**: E-Gov

AGENDA DATE: February 8, 2017

COUNCIL DISTRICT(S): All

**DEPARTMENT:** Business Development & Procurement Services

Code Compliance

Fire Police

Sanitation Services Water Utilities

CMO: Elizabeth Reich, 670-7804

Joey Zapata, 670-3009 Eric Campbell, 670-3255 Mark McDaniel, 670-3256

MAPSCO: N/A

\_\_\_\_\_

## **SUBJECT**

Authorize a three-year service contract for scale repair, calibration, and maintenance services - Nicol Scales L.P. dba Nicol Scales & Measurement, single bid - Not to exceed \$371,205 - Financing: Current Funds (\$134,210), Water Utilities Current Funds (\$179,465), and Sanitation Current Funds (\$57,530) (subject to annual appropriations)

#### **BACKGROUND**

This action does not encumber funds; the purpose of a service contract is to establish firm pricing for services, for a specific term, which are ordered on an as needed basis.

This service contract will allow for scale repair, calibration, and maintenance services to be used by Water Utilities, Sanitation Services, Fire-Rescue, and other City departments.

Scales at Sanitation Services locations are used to weigh trash collected by City vehicles, dropped off by residents and other municipalities. Over 1,000 vehicles are weighed at the landfill and transfer stations daily. Performance and accuracy of these scales is critical to the daily flow of waste into the landfill. The scales used by Fire-Rescue are portable and used to weigh approximately 370 pieces of equipment such as fire engines, aerial ladder trucks, ambulances, trailers and auxiliary units stationed throughout the City. Weighing these vehicles ensures proper braking and loading.

## **BACKGROUND (Continued)**

In this solicitation, Business Development and Procurement Services required bidders to submit a response using unit pricing. This bid resulted in no change in pricing compared to the bid awarded in 2012.

As part of the solicitation process and in an effort to increase competition, Business Development and Procurement Services (BDPS) used its procurement system to send out 499 email bid notifications to vendors registered under respective commodities. To further increase competition, BDPS uses historical solicitation information, the internet, and vendor contact information obtained from user departments to contact additional vendors by phone. Additionally, in an effort to secure more bids, BDPS' ResourceLINK Team (RLT) sent notifications to 25 chambers of commerce, the DFW Minority Business Council, and the Women's Business Council – Southwest, to ensure maximum vendor outreach.

The recommended vendor meets the wage floor rate of \$10.37 approved by City Council on November 10, 2015, by Resolution No. 15-2141.

## PRIOR ACTION/REVIEW (COUNCIL, BOARDS, COMMISSIONS)

On April 11, 2012, City Council authorized a three-year service contract for truck scale repair and maintenance for Sanitation Services and Fire-Rescue by Resolution No. 12-1019.

On June 10, 2015, City Council authorized the rejection of bids received for scale repair and maintenance for various City weigh stations; and the re-advertisement for new bids by Resolution No. 15-1047.

Information about this item will be provided to the Budget, Finance, and Audit Committee on February 6, 2017.

#### **FISCAL INFORMATION**

\$134,210.00 - Current Funds (subject to annual appropriations)

\$179,465.00 - Water Utilities Current Funds (subject to annual appropriations)

\$ 57,530.00 - Sanitation Current Funds (subject to annual appropriations)

#### M/WBE INFORMATION

101 - Vendors contacted

101 - No response

0 - Response (Bid)

0 - Response (No Bid)

0 - Successful

## M/WBE INFORMATION (Continued)

The recommended awardees have fulfilled the good faith requirements set forth in the Business Inclusion and Development (BID) Plan adopted by Council Resolution No. 08-2826, as amended.

## **ETHNIC COMPOSITION**

## Nicol Scales, L.P. dba Nicol Scales & Measurement

White Male	27	White Female	1
Black Male	1	Black Female	1
Hispanic Male	3	Hispanic Female	2
Other Male	0	Other Female	0

#### **BID INFORMATION**

Business Development and Procurement Services received the following bid from solicitation number BN1631. We opened it on October 7, 2016. We recommend the City Council award this service contract in its entirety to the only bidder.

<u>Bidders</u>	<u>Address</u>	Amount of Bid
*Nicol Scales, L.P. dba Nicol Scales & Measurement	7239 Envoy Ct. Dallas, TX 75247	\$371,205.00

**Note:** A single bid review process has been conducted by Business Development and Procurement Services and no exceptions have been found.

## <u>OWNER</u>

#### Nicol Scales, L.P. dba Nicol Scales & Measurement

Theodore Tobolka, President Steve Ford, Vice President

#### **BUSINESS INCLUSION AND DEVELOPMENT PLAN SUMMARY**

PROJECT: Authorize a three-year service contract for scale repair, calibration, and maintenance services - Nicol Scales L.P. dba Nicol Scales & Measurement, single bid - Not to exceed \$371,205 - Financing: Current Funds (\$134,210), Water Utilities Current Funds (\$179,465), and Sanitation Current Funds (\$57,530) (subject to annual appropriations)

Nicol Scales L.P dba Nicol Scales & Measurement is a local, non-minority firm, has signed the "Business Inclusion & Development" documentation, and proposes to use their own workforce.

PROJECT CATEGORY: Other Services

\_\_\_\_\_\_

#### LOCAL/NON-LOCAL CONTRACT SUMMARY

	Amount	<u>Percent</u>
Total local contracts	\$371,205.00	100.00%
Total non-local contracts	\$0.00	0.00%
TOTAL CONTRACT	\$371,205.00	100.00%

#### **LOCAL/NON-LOCAL M/WBE PARTICIPATION**

**Local Contractors / Sub-Contractors** 

None

Non-Local Contractors / Sub-Contractors

None

### **TOTAL M/WBE CONTRACT PARTICIPATION**

	<u>Local</u>	<u>Percent</u>	Local & Non-Local	<u>Percent</u>
African American	\$0.00	0.00%	\$0.00	0.00%
Hispanic American	\$0.00	0.00%	\$0.00	0.00%
Asian American	\$0.00	0.00%	\$0.00	0.00%
Native American	\$0.00	0.00%	\$0.00	0.00%
WBE	\$0.00	0.00%	\$0.00	0.00%
Total	\$0.00	0.00%	\$0.00	0.00%

**WHEREAS,** on April 11, 2012, City Council authorized a three year service contract for truck scale repair and maintenance by Resolution No. 12-1019; and,

**WHEREAS,** on April 28, 2015, Administrative Action No. 15-5811 authorized an increase of funds and an extension to the service contract for six months from April 17, 2015 to October 17, 2015; and,

**WHEREAS,** on June 10, 2015, City Council authorized the rejection of bids received for scale repair and maintenance for various City weigh stations; and the re-advertisement for new bids by Resolution No. 15-1047; and,

**WHEREAS,** on October 15, 2015, Administrative Action No. 15-6893 authorized an extension to the service contract for six months from October 18, 2015 to April 17, 2016; and,

**WHEREAS**, on July 5, 2016, Administrative Action No. 16-6239 authorized an extension to the service contract for six months from April 18, 2016 to October 17, 2016; and,

**WHEREAS,** on October 31, 2016, Administrative Action No. 16-6830 authorized an extension to the service contract for six months from October 18, 2016 to April 17, 2017;

### NOW, THEREFORE,

#### BE IT RESOLVED BY THE CITY COUNCIL OF THE CITY OF DALLAS:

**Section 1.** That the City Manager is authorized to execute a service contract with Nicol Scales, L.P. dba Nicol Scales & Measurement (005816) for scale repair, calibration, and maintenance services for a term of three years in an amount not to exceed \$371,205.00, upon approval as to form by the City Attorney. If the service was bid or proposed on an as needed, unit price basis for performance of specified tasks, payment to Nicol Scales, L.P. dba Nicol Scales & Measurement shall be based only on the amount of the services directed to be performed by the City and properly performed by Nicol Scales, L.P dba Nicol Scales & Measurement under the contract.

**Section 2.** That the Chief Financial Officer is hereby authorized to disburse funds in an amount not to exceed \$371,205.00 (subject to annual appropriations) from Service Contract number BN1631.

**Section 3.** That this resolution shall take effect immediately from and after its passage in accordance with the provisions of the Charter of the City of Dallas, and it is accordingly so resolved.

#### **AGENDA ITEM #5**

E-Gov **KEY FOCUS AREA:** 

AGENDA DATE: February 8, 2017

COUNCIL DISTRICT(S): ΑII

**Business Development & Procurement Services DEPARTMENT:** 

Water Utilities

CMO: Elizabeth Reich, 670-7804

Mark McDaniel, 670-3256

MAPSCO: N/A

**SUBJECT** 

Authorize a three-year service contract to provide grounds maintenance and xeriscaping for Water Utilities facilities - Good Earth Corporation in the amount of \$789,390 and Texas Blooms Organic Landscape Company in the amount of \$213,335, most advantageous proposers of two - Total not to exceed \$1,002,725 - Financing: Water Utilities Current Funds (subject to annual appropriations)

## BACKGROUND

This action does not encumber funds; the purpose of a service contract is to establish firm pricing for services, for a specific term, which are ordered on an as needed basis.

This service contract will provide grounds maintenance and xeriscaping for Water Utilities facilities. This service contract will furnish all mowing, trimming, edging, flower beds, mulching, and xeriscaping services. Xeriscaping is landscaping and gardening that reduces or eliminates the need for supplemental water from irrigation. promoted in regions that do not have easily accessible, plentiful, or reliable supplies of fresh water.

A seven member committee from the following departments reviewed and evaluated the proposals:

•	Water Utilities	(3)
•	Mobility & Street Services	(1)
_	Doult O Decreation	(4)

Park & Recreation Business Development and Procurement Services  $(2)^*$ 

<sup>\*</sup>Business Development and Procurement Services only evaluated cost and the Business Inclusion and Development Plan.

## **BACKGROUND (Continued)**

The committee selected the successful respondent on the basis of demonstrated competence and qualifications under the following criteria:

•	Experience/qualifications	30%
•	Cost	30%
•	Staffing plan/approach	25%
•	Business Development and Inclusion Plan	15%

As part of the solicitation process and in an effort to increase competition, Business Development and Procurement Services (BDPS) used its procurement system to send out 718 email bid notifications to vendors registered under respective commodities. To further increase competition, BDPS uses historical solicitation information, the internet, and vendor contact information obtained from user departments to contact additional vendors by phone. Additionally, in an effort to secure more bids, BDPS' ResourceLINK Team (RLT) sent notifications to 25 chambers of commerce, the DFW Minority Business Council, and the Women's Business Council – Southwest, to ensure maximum vendor outreach.

The recommended vendor meets the wage floor rate of \$10.37 approved by City Council on November 10, 2015, by Resolution No. 15-2141.

## PRIOR ACTION/REVIEW (COUNCIL, BOARDS, COMMISSIONS)

Information about this item will be provided to the Budget, Finance, and Audit Committee on February 6, 2017.

#### FISCAL INFORMATION

\$1,002,724.51 – Water Utilities Current Funds (subject to annual appropriations)

#### M/WBE INFORMATION

- 101 Vendors contacted
- 101 No response
  - 0 Response (Bid)
  - 0 Response (No bid)
  - 0 Successful

The recommended awardees have fulfilled the good faith requirements set forth in the Business Inclusion and Development (BID) Plan adopted by Council Resolution No. 08-2826, as amended.

## **ETHNIC COMPOSITION**

## Good Earth Corporation

White Male	19	White Female	3
Black Male	36	Black Female	3
Hispanic Male	116	Hispanic Female	21
Other Male	0	Other Female	0

## Texas Blooms Organic Landscape Company

White Male	0	White Female	6
Black Male	0	Black Female	0
Hispanic Male	2	Hispanic Female	0
Other Male	0	Other Female	0

## PROPOSAL INFORMATION

Business Development and Procurement Services received the following proposals from solicitation number BCZ1602. We opened them on July 15, 2016. We recommend the City Council award this service contract by group to the most advantageous proposers. Information related to this solicitation is available upon request.

<sup>\*</sup>Denotes successful proposers

<u>Proposers</u>	<u>Address</u>	<u>Amount</u>
*Good Earth Corporation	8020 Heinen Dr. Dallas, TX 75227	Multiple Groups
*Texas Blooms Organic Landscape Company	6490 Ridgemont Dr. Dallas, TX 75214	Multiple Groups

## <u>OWNERS</u>

## **Good Earth Corporation**

Ron Points, President

## **Texas Blooms Organic Landscape Company**

Patti Lancaster, President

## **BUSINESS INCLUSION AND DEVELOPMENT PLAN SUMMARY**

PROJECT: Authorize a three-year service contract to provide grounds maintenance and xeriscaping for Water Utilities facilities - Good Earth Corporation in the amount of \$789,390 and Texas Blooms Organic Landscape Company in the amount of \$213,335, most advantageous proposers of two - Total not to exceed \$1,002,725 - Financing: Water Utilities Current Funds (subject to annual appropriations)

Good Earth Corporation is a local, non-minority firm, has signed the "Business Inclusion & Development" documentation, and proposes to use the following sub-contractor. Texas Blooms Organic Landscape Company is a local, non-minority firm, has signed the "Business Inclusion & Development" documentation, and propose to use their own workforce.

PROJECT CATEGORY: Other Services

## LOCAL/NON-LOCAL CONTRACT SUMMARY

	<u>Amount</u>	<u>Percent</u>
Total local contracts	\$814,724.51	81.25%
Total non-local contracts	\$188,000.00	18.75%
TOTAL CONTRACT	\$1,002,724.51	100.00%

#### LOCAL/NON-LOCAL M/WBE PARTICIPATION

#### **Local Contractors / Sub-Contractors**

None

#### Non-Local Contractors / Sub-Contractors

Non-local	<b>Certification</b>	<u>Amount</u>	<u>Percent</u>
Sun Coast Resources, Inc	WFWB63943N0117	\$188,000.00	100.00%
Total Minority - Non-local		\$188,000.00	100.00%

#### TOTAL M/WBE CONTRACT PARTICIPATION

	<u>Local</u>	<u>Percent</u>	Local & Non-Local	<u>Percent</u>
African American	\$0.00	0.00%	\$0.00	0.00%
Hispanic American	\$0.00	0.00%	\$0.00	0.00%
Asian American	\$0.00	0.00%	\$0.00	0.00%
Native American	\$0.00	0.00%	\$0.00	0.00%
WBE	\$0.00	0.00%	\$188,000.00	18.75%
Total	\$0.00	0.00%	\$188,000.00	18.75%

#### BE IT RESOLVED BY THE CITY COUNCIL OF THE CITY OF DALLAS:

**Section 1.** That the City Manager is authorized to execute a service contract with Good Earth Corporation (510006) in the amount of \$789,390.00 and Texas Blooms Organic Landscape Company (346030) in the amount of \$213,334.51 for grounds maintenance and xeriscaping for Water Utilities facilities for a term of three years in a total amount not to exceed \$1,002,724.51, upon approval as to form by the City Attorney. If the service was bid or proposed on an as needed, unit price basis for performance of specified tasks, payment to Good Earth Corporation and Texas Blooms Organic Landscape Company shall be based only on the amount of the services directed to be performed by the City and properly performed by Good Earth Corporation and Texas Blooms Organic Landscape Company under the contract.

**Section 2.** That the Chief Financial Officer is hereby authorized to disburse funds in an amount not to exceed \$1,002,724.51 (subject to annual appropriations) from Service Contract number BCZ1602.

**Section 3.** That this resolution shall take effect immediately from and after its passage in accordance with the provisions of the Charter of the City of Dallas, and it is accordingly so resolved.

#### **AGENDA ITEM #6**

**KEY FOCUS AREA**: E-Gov

AGENDA DATE: February 8, 2017

COUNCIL DISTRICT(S): All

**DEPARTMENT:** Business Development & Procurement Services

Aviation

Convention and Event Services

Fire Police

Sanitation Services

Trinity Watershed Management

Water Utilities

CMO: Elizabeth Reich, 670-7804

Theresa O'Donnell, 671-9195 Joey Zapata, 670-3009 Eric Campbell, 670-3255

Mark McDaniel, 670-3256

MAPSCO: N/A

## **SUBJECT**

Authorize a three-year master agreement for printer toner and cartridges - Barbarian USA, Inc. in the amount of \$939,682, The Office Pal, Inc. in the amount of \$206,824, Printer Components, Inc. in the amount of \$27,260, Encon Systems Ltd., Inc. in the amount of \$6,204, and Printing Supplies USA LLC in the amount of \$2,000, lowest responsible bidders of fourteen - Total not to exceed \$1,181,970 - Financing: Current Funds (\$940,024), Water Utilities Current Funds (\$173,887), Sanitation Current Funds (\$33,259), Aviation Current Funds (\$19,500), Stormwater Drainage Management Current Funds (\$7,700), and Convention and Event Services Current Funds (\$7,600)

## **BACKGROUND**

This action does not encumber funds; the purpose of a master agreement is to establish firm pricing for goods, for a specific term, which are ordered on an as needed basis.

This master agreement will allow for the purchase of printer toner and cartridges for various desktop printers located throughout the City. Desktop printers are essential to provide efficient customer service necessary to print documents such as payment receipts and other legal documents. Desktop printers are also used in secure and remote areas by departments such as Police and Fire-Rescue.

## **BACKGROUND (Continued)**

Although the City has standardized its printing, fax and general scanning functions through its 626 Multi-Functional Devices (MFDs), it is still necessary to maintain a small number of desktop printers to effectively provide services in remote facilities and where staff delivers services to customers through face-to-face transactions. The current MFDs contract provides the City turn-key service to include technical and maintenance support in addition to toner supplies specific to the MFDs under contract.

The printers ensure privacy and most efficient delivery of services such as:

- Photos of suspects for identification and line ups
- Court evidence
- Search warrants
- Fire code inspection reports
- Accident investigation reports
- Logging of emergency response activities
- Notices at Water Utilities' facilities and plants
- Systems, Applications, Products (SAP) network printers
- Confidential memos and performance plans

As part of the solicitation process and in an effort to increase competition, Business Development and Procurement Services (BDPS) used its procurement system to send out 1,298 email bid notifications to vendors registered under respective commodities. To further increase competition, BDPS uses historical solicitation information, the internet, and vendor contact information obtained from user departments to contact additional vendors by phone. Additionally, in an effort to secure more bids, BDPS' ResourceLINK Team (RLT) sent notifications to 25 chambers of commerce, the DFW Minority Business Council, and the Women's Business Council – Southwest, to ensure maximum vendor outreach.

## PRIOR ACTION/REVIEW (COUNCIL BOARDS, COMMISSIONS)

On September 12, 2012, City Council authorized a two-year master agreement for printer toners and cartridges by Resolution No. 12-2232.

On February 26, 2014, City Council authorized a three-year master agreement for printer toners and cartridges by Resolution No. 14-0367.

Information about this item will be provided to the Budget, Finance, and Audit Committee on February 6, 2017.

#### FISCAL INFORMATION

- \$940,023.32 Current Funds
- \$173,887.00 Water Utilities Current Funds
- \$ 33,259.00 Sanitation Current funds
- \$ 19,500.00 Aviation Current Funds
- \$ 7,700.00 Stormwater Drainage Management Current Funds
- \$ 7,600.00 Convention and Event Services Current Funds

## M/WBE INFORMATION

- 175 Vendors contacted
- 172 No response
  - 3 Response (Bid)
  - 0 Response (No bid)
  - 1 Successful

The recommended awardees have fulfilled the good faith requirements set forth in the Business Inclusion and Development (BID) Plan adopted by Council Resolution No. 08-2826 as amended.

## **ETHNIC COMPOSITION**

#### Barbarian USA, Inc.

0	White Female	0
0	Black Female	0
0	Hispanic Female	0
5	Other Female	2
	0	0 Black Female 0 Hispanic Female

#### The Office Pal, Inc.

White Male	4	White Female	5
Black Male	0	Black Female	0
Hispanic Male	0	Hispanic Female	0
Other Male	0	Other Female	0

### Printer Components, Inc.

White Male	6	White Female	2
Black Male	0	Black Female	0
Hispanic Male	0	Hispanic Female	0
Other Male	0	Other Female	0

## **ETHNIC COMPOSITION (Continued)**

## Encon Systems Ltd., Inc.

White Male	8	White Female	7
Black Male	0	Black Female	1
Hispanic Male	2	Hispanic Female	2
Other Male	1	Other Female	0

## **Printing Supplies USA LLC**

White Male	0	White Female	0
Black Male	0	Black Female	0
Hispanic Male	0	Hispanic Female	0
Other Male	2	Other Female	1

## **BID INFORMATION**

Business Development and Procurement Services received the following bids from solicitation number BX1609. We opened them on July 8, 2016. We recommend the City Council award this master agreement to the lowest responsive and responsible bidders by group. Information related to this solicitation is available upon request.

<sup>\*</sup>Denotes successful bidders

<u>Bidders</u>	<u>Address</u>	Amount of Bid
*Barbarian USA, Inc.	16422 Stuebner Airline Rd. Spring, TX 77379	Multiple Groups
*The Office Pal, Inc.	1000 Airport Rd. Lakewood, NJ 08701	Multiple Groups
*Printer Components, Inc.	100 Photikon Dr. Suite #2 Fairport, NY 14450	Multiple Groups
*Encon Systems Ltd., Inc.	420 N. Town East Blvd. Sunnyvale, TX 75182	Multiple Groups
*Printing Supplies USA LLC	666 Plainsboro Rd. Suite #1237 Plainsboro, NJ 08536	Multiple Groups

# **BID INFORMATION (Continued)**

<u>Bidders</u>	<u>Address</u>	Amount of Bid
ELP Enterprises, Inc. dba MC Business Products	9346 Rosstown Way Houston, TX 77080	Multiple Groups
Enhanced Laser Products	9075 Katy Frwy. Houston,TX 77024	Multiple Groups
LD Products, Inc.	3700 Cover St. Long Beach, CA 90808	Multiple Groups
Limitless Products LLC dba Limitless Office Products	1106 Commerce Dr. Richardson, TX 75081	Multiple Groups
Netsync Network Solutions	1920 Hutton Ct. Suite #400 Farmers Branch, TX 75234	Multiple Groups
Smart Group Systems	1801 Gateway Blvd. Suite #203 Richardson, TX 75080	Multiple Groups
Ames Holding Corporation dba Hill Country Computer	791 N. Highway 77 #132 Suite 501C Waxahachie, TX 75165	Non-responsive**
The Printer Depot	10990 Petal Suite #300 Dallas, TX 75238	Non-responsive**
Tex Toners	1825 W. Walnut Hill Ln. Suite #120 Irving, TX 75038	Non-responsive**

<sup>\*\*</sup> Ames Holding Corporation dba Hill Country Computer, The Printer Depot, and Tex Toners were deemed non-responsive due to not meeting bid specifications.

# **OWNERS**

Barbarian USA, Inc.

Neena Chainani, President

The Office Pal, Inc.

Moses Schwertz, President

**Printer Components, Inc.** 

Richard Fritz, President

**Encon Systems Ltd., Inc.** 

Deborah Hovitz, President

**Printing Supplies USA LLC** 

Luke Xu, President

## **BUSINESS INCLUSION AND DEVELOPMENT PLAN SUMMARY**

PROJECT: Authorize a three-year master agreement for printer toner and cartridges - Barbarian USA, Inc. in the amount of \$939,682, The Office Pal, Inc. in the amount of \$206,824, Printer Components, Inc. in the amount of \$27,260, Encon Systems Ltd., Inc. in the amount of \$6,204, and Printing Supplies USA LLC in the amount of \$2,000, lowest responsible bidders of fourteen - Total not to exceed \$1,181,970 - Financing: Current Funds (\$940,024), Water Utilities Current Funds (\$173,887), Sanitation Current Funds (\$33,259), Aviation Current Funds (\$19,500), Stormwater Drainage Management Current Funds (\$7,700), and Convention and Event Services Current Funds (\$7,600)

Barbarian USA, Inc. is a non-local, minority firm, has signed the "Business Inclusion & Development" documentation, and proposes to use their own workforce. The Office Pal, Inc., Printer Components, Inc., Encon Systems Ltd., Inc. and Printing Supplies USA LLC, are non-local, non-minority firms, have signed the "Business Inclusion & Development" documentation, and propose to use their own workforces.

PROJECT CATEGORY: Goods

# LOCAL/NON-LOCAL CONTRACT SUMMARY

	<u>Amount</u>	<u>Percent</u>
Total local contracts	\$0.00	0.00%
Total non-local contracts	\$1,181,969.32	100.00%
TOTAL CONTRACT	\$1,181,969.32	100.00%

#### LOCAL/NON-LOCAL M/WBE PARTICIPATION

**Local Contractors / Sub-Contractors** 

None

#### **Non-Local Contractors / Sub-Contractors**

Non-local	Certification	<u>Amount</u>	<b>Percent</b>
Barbarian USA Inc	PMMB45437N1118	\$939,681.81	79.50%
Total Minority - Non-local		\$939,681.81	79.50%

# **TOTAL M/WBE CONTRACT PARTICIPATION**

	<u>Local</u>	<u>Percent</u>	Local & Non-Local	<u>Percent</u>
African American	\$0.00	0.00%	\$0.00	0.00%
Hispanic American	\$0.00	0.00%	\$0.00	0.00%
Asian American	\$0.00	0.00%	\$939,681.81	79.50%
Native American	\$0.00	0.00%	\$0.00	0.00%
WBE	\$0.00	0.00%	\$0.00	0.00%
Total	\$0.00	0.00%	\$939.681.81	79.50%

**WHEREAS**, on September 12, 2012, City Council authorized a two-year master agreement for printer toners and cartridges by Resolution No. 12-2232; and,

**WHEREAS**, on February 26, 2014, City Council authorized a three-year master agreement for printer toners and cartridges by Resolution No. 14-0367;

#### NOW, THEREFORE,

#### BE IT RESOLVED BY THE CITY COUNCIL OF THE CITY OF DALLAS:

**Section 1.** That a master agreement for the purchase of printer toner and cartridges is authorized with Barbarian USA, Inc. (VS0000082791) in the amount of \$939,681.81, The Office Pal, Inc. (VS0000049259) in the amount of \$206,824.00, Printer Components, Inc. (VS0000082231) in the amount of \$27,259.51, Encon Systems Ltd., Inc. (VS0000056987) in the amount of \$6,204.00, and Printing Supplies USA LLC (VS0000060337) in the amount of \$2,000.00 for a term of three years in a total amount not to exceed \$1,181,969.32.

**Section 2.** That the Purchasing Agent is authorized, upon appropriate request and documented need by a user department, to issue a purchase order for printer toner and cartridges. If a written contract is required or requested for any or all purchases of printer toner and cartridges under the master agreement instead of individual purchase orders, the City Manager is authorized to execute the contract upon approval as to form by the City Attorney.

**Section 3.** That the Chief Financial Officer is hereby authorized to disburse funds in an amount not to exceed \$1,181.969.32 from Master Agreement number BX1609.

**Section 4.** That this resolution shall take effect immediately from and after its passage in accordance with the provisions of the Charter of the City of Dallas, and it is accordingly so resolved.

#### **AGENDA ITEM #7**

**KEY FOCUS AREA:** Clean, Healthy Environment

AGENDA DATE: February 8, 2017

COUNCIL DISTRICT(S): All

**DEPARTMENT:** Code Compliance

CMO: Joey Zapata, 670-3009

MAPSCO: N/A

## **SUBJECT**

Authorize three-year service agreement contracts with various veterinary clinics/hospitals, corporations, private organizations, non-profit organizations and other businesses to participate in the Authorized Registrar Program to collect the annual registration fee and issue a registration tag for a dog or cat for the City of Dallas - Not to exceed \$300,000 - Financing: Current Funds (subject to annual appropriations)

## **BACKGROUND**

The service agreement contracts will allow any veterinary clinic/hospital, corporation, private organization, non-profit or other businesses to participate in the Authorized Registrar Program. As an Authorized Registrar the contracted businesses will issue animal licenses in accordance with City Code to Dallas residents and collect the appropriate annual registration fee. The pet owner is required to present a current certificate of rabies vaccination or verification by a licensed veterinarian as to the health reasons for non-vaccination prior to the issuance of the license.

The program is open to all businesses willing to issue registration tags on behalf of the City of Dallas who enters into a service agreement and abides by the Code requirements; and therefore to encourage as many businesses in the City as possible to participate in the process of registering animals to preserve and protect the public health and safety. This program is exempt from competitive bid pursuant to Section 252.022 (2) of the Local Government Code. The City will pay participating businesses a \$1.00 service charge for each pet registration license sold. The service charge will be paid net revenues.

## PRIOR ACTION/REVIEW (COUNCIL, BOARDS, COMMISSIONS)

The Quality of Life and Environment Committee was briefed by memorandum regarding this item.

# **FISCAL INFORMATION**

\$300,000 - Current Funds (subject to annual appropriations)

**WHEREAS,** on December 1, 2016, MASCDASPETREG was established to allow the City to enter into three year service agreement contracts that allow various veterinary clinics/hospitals, corporations, private organizations, non-profit organizations and other businesses to participate in the Authorized Registrar Program and issue animal licenses in accordance with the City Code; and

**WHEREAS**, the Boston Consulting Group strategic plan recommended 46,000 low cost spay/neuter surgeries and the Department of Code Compliance anticipates additional vendors will participate in the Authorized Registrar Program as a result of the additional animals served; and

**WHEREAS**, the City anticipates additional vendors will participate in the Authorized Registrar Program and must be prepared on an as-needed basis to enter into service agreement contracts with all willing providers to manage this program;

#### NOW, THEREFORE,

#### BE IT RESOLVED BY THE CITY COUNCIL OF THE CITY OF DALLAS:

**Section 1.** That the City Manager is hereby authorized to enter into three year service agreement contracts, approved as to form by the City Attorney with various veterinary clinics/hospitals, corporations, private organizations, non-profit organizations and other businesses to participate in the Authorized Registrar Program and issue animal licenses in accordance with the City Code.

**Section 2.** That the Chief Financial Officer is hereby authorized to disburse funds in accordance with the terms and conditions of the contract as follows (subject to annual appropriations):

FUND DEPT UNIT OBJ MASC AMOUNT VENDOR 0001 CCS 3476 3371 MASCDASPETREG \$300,000 VARIES

**Section 3.** That this resolution shall take effect immediately from and after its passage in accordance with the provisions of the Charter of the City of Dallas, and it is accordingly so resolved.

### **AGENDA ITEM #8**

**KEY FOCUS AREA:** Economic Vibrancy

AGENDA DATE: February 8, 2017

COUNCIL DISTRICT(S): 3, 14

**DEPARTMENT:** Office of Economic Development

CMO: Mark McDaniel, 670-3256

**MAPSCO**: 42 Z 45 K 45 L 45 L Q

### **SUBJECT**

Authorize a public hearing to be held on February 22, 2017, to receive comments concerning the City of Dallas' participation in the Texas Enterprise Zone Program pursuant to the Texas Enterprise Zone Act, Chapter 2303 Texas Government Code, as revised, in order to allow the nomination of The Neiman Marcus Group LLC, 4121 Pinnacle Point Drive, 1700 Pacific Avenue, 1201 Elm Street and 1618 Main Street as an Enterprise Zone Project - Financing: No cost consideration to the City

### **BACKGROUND**

The City Council is asked to authorize a public hearing to take place on February 22, 2017, for the purpose of receiving citizen comments on the City's participation in the Texas Enterprise Zone Program, as required by the Texas Enterprise Zone Act, Chapter 2303 Texas Government Code. Upon completing the public hearing, Council will then be asked to approve an ordinance to ordain the City of Dallas participation in the Texas Enterprise Zone Program. The recent adoption of new guidelines and criteria for the Public/Private Partnership Program necessitates the new ordinance and public hearing.

The City of Dallas has been approached by The Neiman Marcus Group LLC (Neiman Marcus) to nominate by ordinance, its application for an Enterprise Project designation to the Governor's Office of Economic Development and Tourism. The designation will allow for a rebate of state sales and use tax refunds on qualified expenditures of up to \$2,500 per job created or retained.

Four Neiman Marcus locations will be pertinent to the application. Neiman Marcus' Pinnacle Park facility, located at 4121 Pinnacle Point Drive, Dallas, Texas, is within an Enterprise Zone and serves chiefly as a fulfillment and consolidation center. The facility houses "ship alone" products for Neiman Marcus' direct and Horchow divisions.

### **BACKGROUND** (Continued)

The Pinnacle Park facility also consolidates all shipments for Neiman Marcus business units that are shipped from vendors located within the state of Texas and has expanded its operations to include fulfillment and distribution services for the Last Call division and Neiman Marcus' new business offering branded, "off-price" merchandise. Neiman Marcus Downtown Headquarters (1618 Main Street), Renaissance Tower (1201 Elm Street) and the 1700 Pacific Avenue offices in downtown Dallas are not located within an Enterprise Zone. These three locations house the executives and buyers who manage the Last Call division, as well as other administrative personnel who provide the support functions for the Pinnacle Park facility.

Between October 2016 and December 2021, Neiman Marcus anticipates spending over \$5 million in capital investments to renovate and update its Pinnacle Park, Downtown Headquarters, Renaissance Tower, and Pacific Avenue locations. These planned investments include, but may not be limited to, the following: upgraded elevator shuttles and conveying equipment for added comfort and employee mobility, HVAC System and its controls, sewer lines and related necessary plumbing renovations, and an emergency generator improving employee and facility safety. In addition, the offices of the Downtown Headquarters location, along with Pinnacle Park, will also receive substantial renovations.

Neiman Marcus currently employs over 1,100 full time jobs at the four Dallas facilities noted and plans to apply for the retention designation of the Enterprise Zone program, identifying 500 jobs to be retained for this State of Texas benefit. This project has no cost consideration to the City of Dallas. The four Neiman Marcus locations are in non-target areas; however the proposal does conform with the Public Private Program Guidelines and Criteria in that it involves an investment of over \$5 million and more than 100 jobs.

The Texas Enterprise Zone Program is an economic development tool for local communities to partner with the State of Texas to promote job creation and significant private investment that will assist economically distressed areas of the state. Approved projects are eligible to apply for state sales and use tax refunds on qualified expenditures. The level and amount of refund is related to the capital investment and jobs created at the qualified business site. The Enterprise Zone Program is administered through the Office of the Governor, Economic Development Bank.

The program allows for a 90-day period prior to the application being submitted, and a five-year window of benefit for a project. The 90-day window for this project started October 18, 2016 and the end of the project designation will be March 1, 2022. This project involves 500 jobs allocated to the program and a maximum refund of \$2,500 per job. The company anticipates receiving a maximum potential refund of \$1,250,000 should it receive a designation.

### **BACKGROUND** (Continued)

Projects may be physically located in or outside of an Enterprise Zone to qualify for the program. If located within an Enterprise Zone, the company must commit that at least 25 percent of their retained employees will meet economically disadvantaged or enterprise zone residency requirements. If located outside of a zone, the company must commit that at least 35 percent of their new employees will meet economically disadvantaged or enterprise zone residency requirements.

### ESTIMATED SCHEDULE OF THE DESIGNATION

Begin window for benefit October 2016

Benefit window ends March 2022

### PRIOR ACTION/REVIEW (COUNCIL, BOARDS, COMMISSIONS)

Information about this item was provided to the Economic Development Committee on January 17, 2017.

### **FISCAL INFORMATION**

No cost consideration to the City

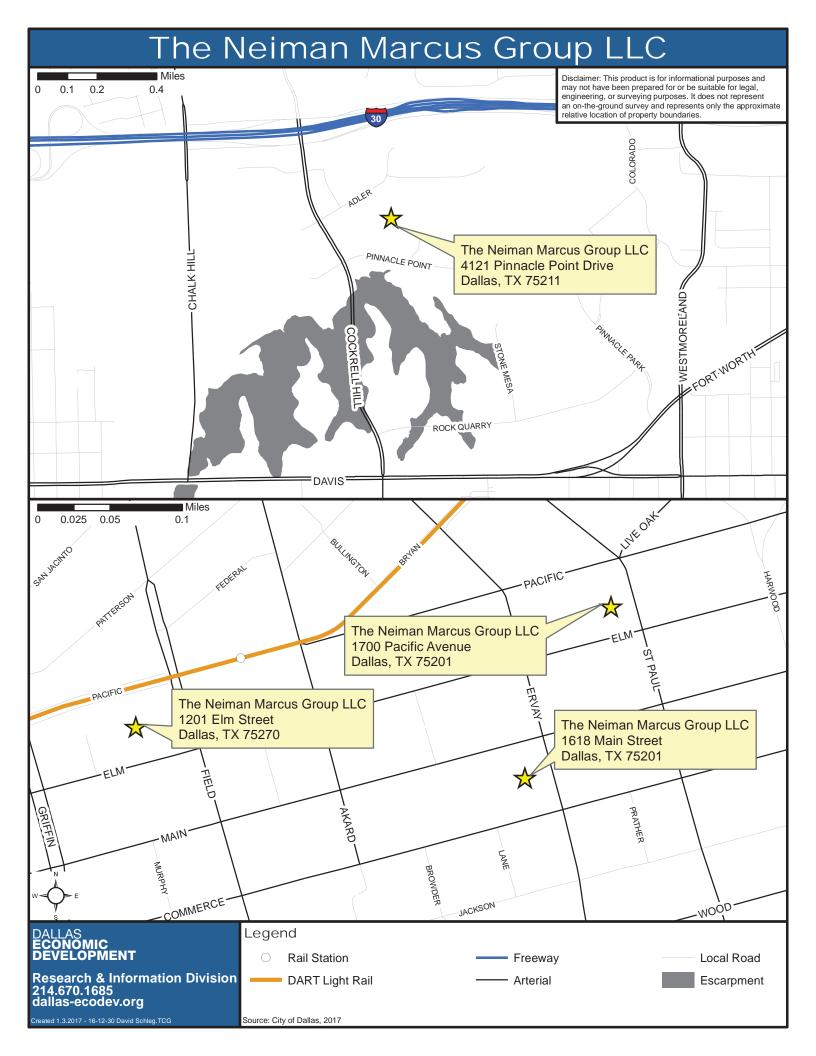
### <u>OWNER</u>

### The Neiman Marcus Group LLC

Dani Rizal, Manager, Sales/Use Tax and Property Tax

### **MAP**

Attached.



**WHEREAS**, the City Council of the City of Dallas, Texas recognizes the importance of its role in local economic development; and

WHEREAS, the City Council adopted its Public/Private Partnership Guidelines and criteria on December 14, 2016 by Resolution No. 16-1984, wherein the City elected to continue its participation in tax abatements and other incentive programs including programs for loans and grants for economic development and established Guidelines and Criteria for the Public Private Partnership Program governing those economic development programs and incentive agreements to be entered into by the City as required by the Property Redevelopment and Tax Abatement Act, as amended, V.T.C.A. Tax Code, Chapter 312 ("Act"); and

**WHEREAS,** the City wishes to continue its participation in the Texas Enterprise Zone Program pursuant to the Texas Enterprise Zone Act, Chapter 2303, Texas Government Code (Act) as revised; and

**WHEREAS**, the City has determined that The Neiman Marcus Group LLC, 4121 Pinnacle Point Drive, 1700 Pacific Avenue, 1201 Elm Street and 1618 Main Street in Dallas sites as described by the map attached as **"Exhibit A"** meets the criteria for designation as a Texas Enterprise Zone project; and

WHEREAS, the Act further requires that prior to the adoption of the ordinance providing for the participation in the Texas Enterprise Zone Program as authorized by the Act, the city must hold a public hearing on the participation in the program and find that participation in the program is feasible and practical and would be of benefit to the community and providing interested persons the opportunity to speak and present evidence for or against the designation; and

**WHEREAS**, the City desires by the calling and holding of such public hearing to provide a reasonable opportunity for any owner of property located within the city, any other taxing districts, and any other interested persons to speak for or against the participation in the Texas Enterprise Zone Program.

NOW, THEREFORE,

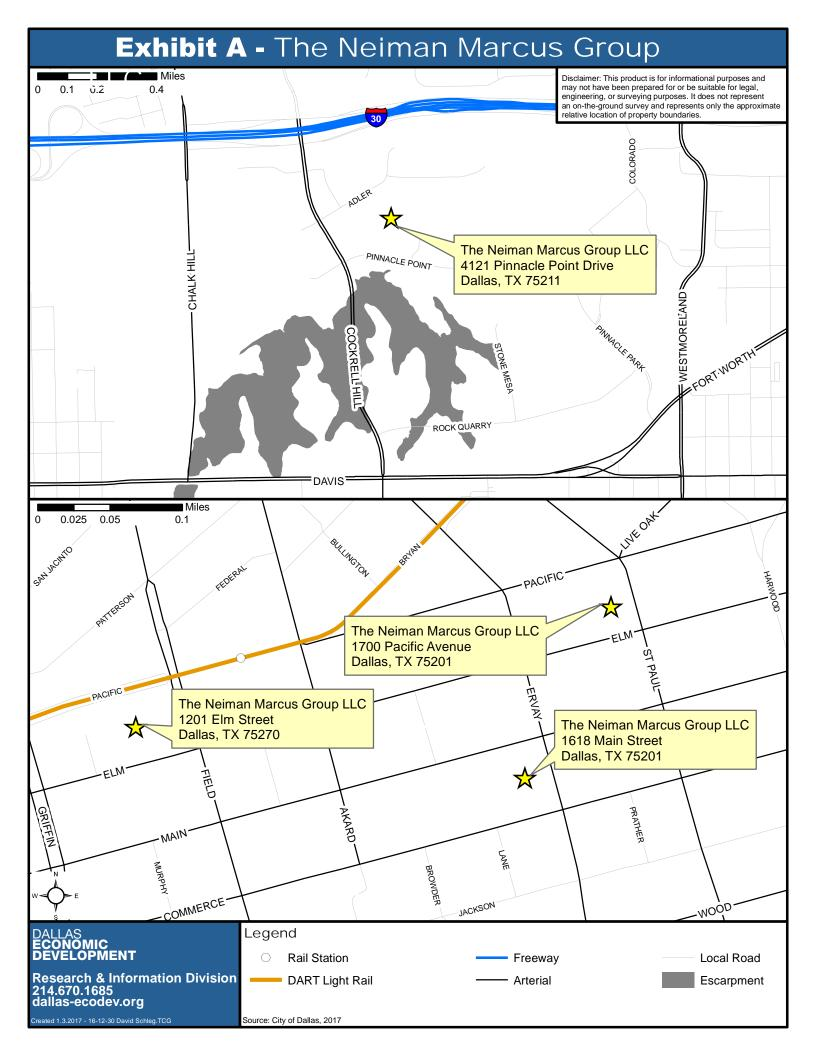
BE IT RESOLVED BY THE CITY COUNCIL OF THE CITY OF DALLAS:

**Section 1.** That a public hearing shall be held at 1:00 P.M. on February 22, 2017, in the City Council Chambers, Dallas City Hall, 6th floor, 1500 Marilla Street, Dallas, Texas, at which time any interested person may appear and speak for or against the city's participation in the Texas Enterprise Zone Program; and at the close of the public hearing the City Council shall consider:

- (1) An ordinance ordaining the city's participation in the Texas Enterprise Zone Program.
- (2) The nomination of The Neiman Marcus Group LLC for enterprise project status.

**Section 2.** That notice of such public hearing shall be published in the official newspaper of the City of Dallas not later than seven (7) days prior to the date of such hearing, and that written notice of such hearing along with a copy of this resolution shall be delivered in writing to the Economic Development Bank.

**Section 3.** That this resolution shall take effect immediately from and after its passage in accordance with the provisions of the Charter of the City of Dallas, and it is accordingly so resolved.



### **AGENDA ITEM #9**

**KEY FOCUS AREA:** Economic Vibrancy

**AGENDA DATE:** February 8, 2017

COUNCIL DISTRICT(S): 3

**DEPARTMENT:** Office of Economic Development

CMO: Mark McDaniel, 670-3256

MAPSCO: 61A M

### **SUBJECT**

Authorize (1) rescinding Resolution No. 15-0291, previously approved on February 11, 2015, which authorized a 75 percent real property tax abatement agreement for 8 years with PIHV Mountain Creek, LLC; and (2) a 75 percent business personal property tax abatement agreement for 8 years with PIHV Mountain Creek, LLC and/or CarbonLITE Recycling, LLC on new business personal property to be located at 4685 Mountain Creek Parkway within Mountain Creek Neighborhood Empowerment Zone No. 1 in Dallas - Revenue: First year revenue estimated at \$83,688; eight-year revenue estimated at \$546,224 (Estimated revenue foregone for eight-year business personal property tax abatement estimated at \$1,638,672)

### **BACKGROUND**

For the past year, city staff has been in discussions with CarbonLITE Recycling, LLC (CarbonLITE) about the development of a new recycling operation within the City of Dallas. In the fall of 2016, the company chose a newly constructed 225,000 square foot facility located at 4685 Mountain Creek Parkway which was developed by the Pauls Corporation and owned by PIHV Mountain Creek, LLC. On February 11, 2015, pursuant to Resolution No. 15-0291, the City Council authorized a 75 percent real property tax abatement agreement for 8 years with PIHV Mountain Creek, LLC associated with the development of the facility.

Due to the substantial investment associated with its new manufacturing equipment, CarbonLITE requests that the City Council rescind the previously approved real property tax abatement in favor of authorizing a comparable 75 percent business personal property tax abatement agreement for 8 years. CarbonLITE anticipates an investment of \$5 million in tenant improvements at the property as well as approximately \$46 million for new manufacturing equipment and production systems. Additionally, the company anticipates creating up to 110 new jobs at the facility and has agreed to maintain at least 100 jobs at the facility.

### **BACKGROUND** (Continued)

CarbonLITE is one of the largest producers of food-grade post-consumer recycled polyethylene terephthalate (PET) in the world. The company specializes in processing used plastic bottles into bottle-grade PET resin flakes and pellets that can then be used to manufacture new plastic beverage bottles and other products. CarbonLITE's 220,000 square foot Riverside, CA manufacturing/recycling facility processes more than two billion plastic bottles annually.

Net fiscal impact from the project after incentives is estimated at \$323,942 over 10 years \$1,749,941 over 20 years. This proposed project conforms to minimum eligibility criteria for the City's Public/Private Partnership Program Guidelines and Criteria as it has a private investment exceeding \$5 million and creates more than 100 jobs. Staff recommends the proposed incentives be approved.

### **ESTIMATED SCHEDULE OF THE PROJECT**

Began Construction January 2016
Complete Construction May 2017

### PRIOR ACTION/REVIEW (COUNCIL, BOARDS, COMMISSIONS)

Information about this item was provided to the Economic Development Committee on January 17, 2017.

### FISCAL INFORMATION

No cost consideration to the City

### OWNER(S)

PIHV Mountain Creek, LLC

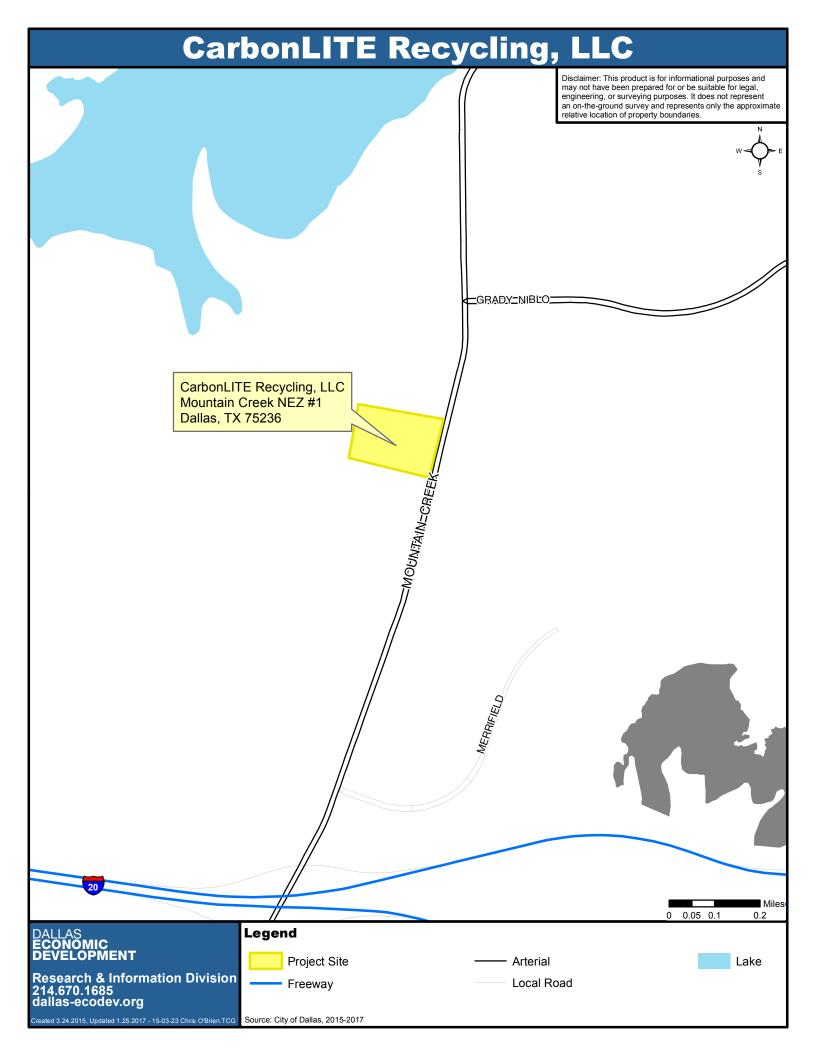
Christopher Manley, CFO

CarbonLITE Recycling, LLC

Rick Zirkler, Executive Vice President

### MAP

Attached.



**WHEREAS**, the City recognizes the importance of its role in local economic development; and

WHEREAS, on December 14, 2016, pursuant to Resolution No. 16-1984, the City Council elected to continue its participation in tax abatement and established appropriate Public/Private Partnership Program Guidelines and Criteria governing tax abatement agreements to be entered into by the City as required by the Property Redevelopment and Tax Abatement Act, as amended, V.T.C.A. Tax Code, Chapter 312 (the "Act") by Resolution No. 10-1731; and

**WHEREAS,** Chapter 378 of the Local Government Code allows the City to create a neighborhood empowerment zone if the City finds that the creation of the zone would promote: (1) the creation or rehabilitation of affordable housing in the zone, or (2) an increase in economic development in the zone, or (3) an increase in the quality of social services, education or public safety provided to the residents of the zone; and

**WHEREAS,** on February 11, 2015, pursuant to Resolution No. 15-0290, City Council designated approximately 15.1 acres of property located on the west side of Mountain Creek Parkway, in Dallas, Texas, Mountain Creek Neighborhood Empowerment Zone No. 1 ("Mountain Creek NEZ No. 1") to promote an increase in economic development in the zone; and

**WHEREAS,** Section 378.004 of the Local Government Code empowers municipalities to enter into agreements abating municipal property taxes on property in a neighborhood empowerment zone subject to the duration limits of Section 312.2004 of the Local Government Code, Tax Code; and

WHEREAS, on February 11, 2015, pursuant to Resolution No. 15-0291, City Council authorized a 75 percent real property tax abatement agreement for 8 years with PIHV Mountain Creek, LLC, a Delaware Limited Partnership affiliated with The Pauls Corporation for the development of a speculative warehouse development consisting of approximately 225,000 square feet located within Mountain Creek NEZ No. 1; and

WHEREAS, the City desires to rescind Resolution No. 15-0291 and enter into a business personal property tax abatement agreement with PIHV Mountain Creek, LLC and/or CarbonLITE Recycling, LLC for added value to business personal property located within Mountain Creek NEZ No. 1.

NOW, THEREFORE,

BE IT RESOLVED BY THE CITY COUNCIL OF THE CITY OF DALLAS:

**Section 1.** That the City Manager upon approval as to form by the City Attorney is hereby authorized to execute a business personal property tax abatement agreement PIHV Mountain Creek, LLC and/or CarbonLITE Recycling, LLC and/or its affiliates for added value to the business personal property in accordance with Chapter 378 of the Local Government Code and the City's Public/Private Partnership Guidelines and Criteria.

**Section 2.** That the approval and execution of the tax abatement agreement by the City is not conditional upon approval and execution of any other tax abatement agreement by any other taxing entity.

**Section 3.** That the property which will be described in the tax abatement agreement, attached hereto as **Exhibit A (Metes and Bounds)** and depicted on the attached site map as **Exhibit B (Map - the "Property")**, is located within Mountain Creek NEZ No. 1.

**Section 4.** That the tax abatement agreement shall provide, among other provisions, the following:

- (a) The Property subject to tax abatement shall be located entirely within Mountain Creek NEZ No. 1.
- (b) None of the Property subject to tax abatement is owned or leased by a member of the City Council of the City of Dallas or by a member of the City Plan Commission.
- (c) That the development of the Property will conform to all requirements of the City's zoning ordinance, and that the use of the Property is consistent with the general purpose of encouraging development or redevelopment in the zone during the period the tax abatement is in effect.
- (d) The City will provide a 75 percent abatement of the added value to the business personal property for a period of eight years for business personal property located within Mountain Creek NEZ No. 1. The tax abatement will commence on January 1, 2018.
- (e) That a minimum of \$5,000,000 in expenditures associated with the improvements to the property will be substantially completed by December 31, 2017. The Director of the Office of Economic Development may, at his sole discretion, extend the substantial completion date for a period up to six months for just cause.

### Section 4. (Continued)

- (f) That a proportionate percentage of the property tax revenue lost as a result of the tax abatement agreement will be recaptured by the City if improvements to real property and/or job creation numbers are not made as provided by the tax abatement agreement.
- (g) A description of the kind, number, location and costs of all proposed improvements to the Property will be provided to the Office of Economic Development.
- (h) That access to the Property will be provided to allow for the inspection by City inspectors and officials to ensure that the improvements or repairs are made according to the specification and terms of the tax abatement agreement.
- (i) A requirement that the owner of the Property subject to tax abatement certify annually that the owner is in compliance with each applicable term of the agreement.
- (j) That the City may terminate or modify the agreement if the property owner fails to comply with the agreement.
- (k) That the tax abatement agreement shall be personal to PIHV Mountain Creek, LLC and/or CarbonLITE Recycling, LLC and shall only be assignable upon written approval of the assignment by the City's Director of the Office of Economic Development.

**Section 5.** That CarbonLITE Recycling, LLC and/or its affiliates shall agree to create a minimum of 100 jobs at the property within Mountain Creek NEZ No. 1 in Dallas by December 31, 2018 and maintain the jobs during the tax abatement period.

**Section 6.** That Resolution No. 15-0291, approved on February 11, 2015, is hereby rescinded.

**Section 7.** That this resolution shall take effect immediately from and after its passage in accordance with the provisions of the Charter of the City of Dallas, and it is accordingly so resolved.

### **EXHIBIT A**

DESCRIPTION, of a 15.101 acre tract of land situated in the John J. Blair Survey, Abstract No. 211, Dallas County, Texas and in City Block 6113, Official Numbers of the City of Dallas, Texas; said tract being all of that certain tract of land described in General Warranty Deed to E.R. Carpenter, L.P. recorded in Instrument No. 20070280585 of the Official Public Records of Dallas County, Texas; said 15.101 acre tract being more particularly described as follows:

BEGINNING, at a 1/2-inch iron rod with "PACHECO KOCH" cap found for corner in the northwest right-of-way line of Mountain Creek Parkway (a 100-foot wide public right-of-way); said point being North 13 degrees, 44 minutes, 55 seconds East, a distance of 179.25 feet from the northeast corner of Lot 3, Block 211/6113, Mountain Creek Business Park Building No. 3 Addition, an addition to the City of Dallas, Texas according to the plat recorded in Volume 2004136, Page 31 of said Official Public Records;

THENCE, North 76 degrees, 15 minutes, 05 seconds West, departing the said northwest line of Mountain Creek Parkway, a distance of 963.54 feet to a 3 1/4-inch aluminum disk stamped "PACHECO KOCH" set for corner in a southeast line of that certain tract of land described in Special Warranty Deed to ExTex Laporte L.P. recorded in Volume 2002082, Page 3283 of the Deed Records of Dallas County, Texas; said point being North 10 degrees, 03 minutes, 10 seconds East, a distance of 179.63 feet from the northwest corner of said Lot 3;

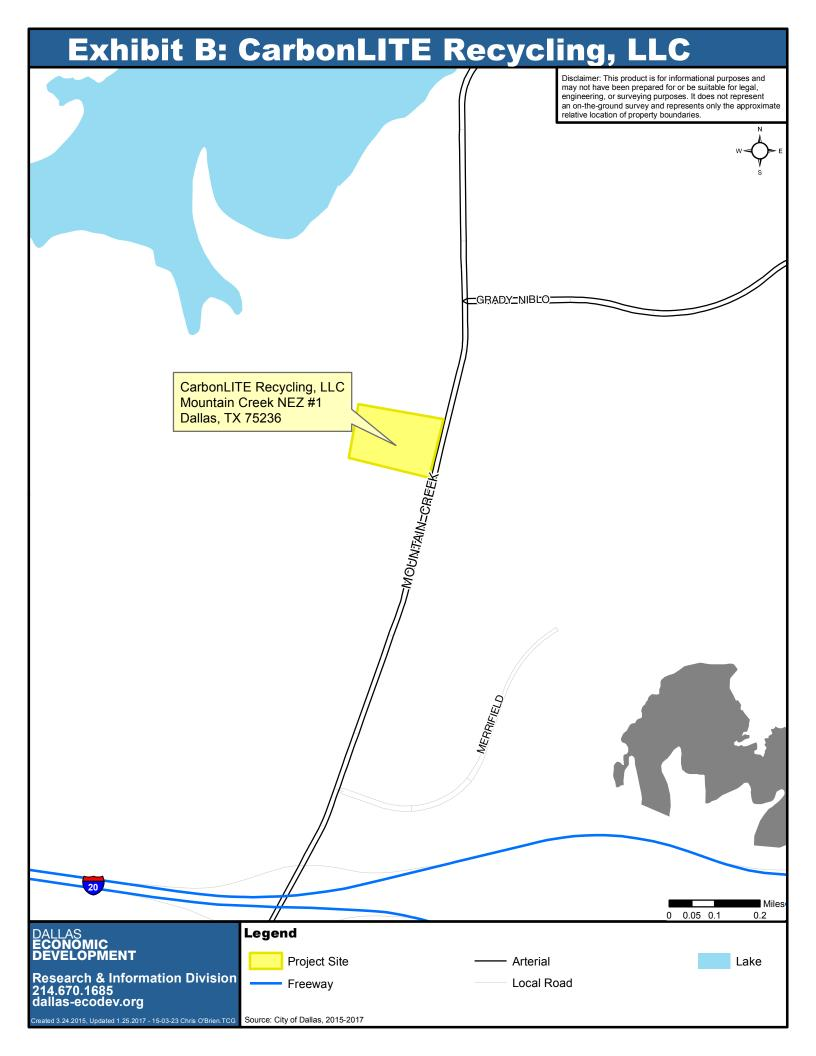
THENCE, North 10 degrees, 03 minutes, 10 seconds East, along the said southeast line of the ExTex Laporte L.P. tract, a distance of 636.65 feet to a 1/2-inch iron rod with "PACHECO KOCH" cap found for corner; said point being the southwest corner of a 75-foot wide Drainage Easement recorded in Volume 2002039, Page 6393 of said Deed Records; said point also being the southwest corner of that certain tract of land described as Exhibit "D", "Tract VI" in Special Warranty Deed to Mountain Creek Business Park Association, Inc. recorded in Volume 2003009, Page 7341 of said Deed Records;

THENCE, South 79 degrees, 56 minutes, 50 seconds East, departing the said southeast line of the ExTex Laporte, L.P. tract and along the southwest line of said Drainage Easement and said "Tract VI", a distance of 987.85 feet to a 1/2-inch iron rod with "PACHECO KOCH" cap found at an angle point;

THENCE, South 76 degrees, 15 minutes, 05 seconds East, continuing along said southwest line of the Drainage Easement and "Tract VI", a distance of 18.79 feet to a 1/2-inch iron rod with "PACHECO KOCH" cap found for corner in the said northwest line of Mountain Creek Parkway; said point being the southeast corner of said Drainage Easement and said "Tract VI":

THENCE, South 13 degrees, 44 minutes, 55 seconds West, along the said northwest line of Mountain Creek Parkway, a distance of 699.01 feet to the POINT OF BEGINNING;

CONTAINING, 657,788 square feet or 15.101 acres of land, more or less.



### **AGENDA ITEM #10**

**KEY FOCUS AREA:** Economic Vibrancy

AGENDA DATE: February 8, 2017

COUNCIL DISTRICT(S): 14

**DEPARTMENT:** Mobility and Street Services

**CMO:** Jill A. Jordan, P.E., 670-5299

MAPSCO: 45F

### **SUBJECT**

Authorize (1) the receipt and deposit of funds in the amount of \$20,874 from Trammell Crow Company for material, equipment and labor provided by the City related to the construction of a traffic signal modification at Woodall Rodgers Freeway and Pearl Street; and (2) an increase in appropriations in the amount of \$20,874 in the Capital Projects Reimbursement Fund - Not to exceed \$20,874 - Financing: Capital Projects Reimbursement Funds

### **BACKGROUND**

Trammell Crow Company is modifying an existing intersection at Woodall Rodgers Freeway and Pearl Street by relocating one traffic signal pole and installing a new control cabinet. The modification of this traffic signal is included in the project costs. The traffic signal will be constructed by the developer as part of the overall project.

In order to remain consistent with existing traffic signal equipment in the City system, City forces will provide material and equipment for the intersection, as well as the labor to prepare the traffic control cabinet and the timing of the signal. Trammell Crow Company has agreed to pay the full cost for all City material, equipment and labor towards the project.

Trammell Crow Company understands that, upon City Council approval of the required funding, funds in the amount of \$20,873.28 are to be deposited with the City of Dallas before any signal-related materials or labor can be provided by the City.

It is understood that the final construction costs will be determined by the City upon completion of the project, and that Trammell Crow Company will be billed for any amount over the prepayment amount or refunded any unused funds.

### **BACKGROUND (Continued)**

This estimate includes all City of Dallas signal equipment, materials and labor associated with modifications of the signalized location.

Intersection Council District

Woodall Rodgers Freeway and Pearl Street

14

### **ESTIMATED SCHEDULE OF PROJECT**

Began Construction January 2016
Complete Construction December 2018

### PRIOR ACTION/REVIEW (COUNCIL, BOARDS, COMMISSIONS)

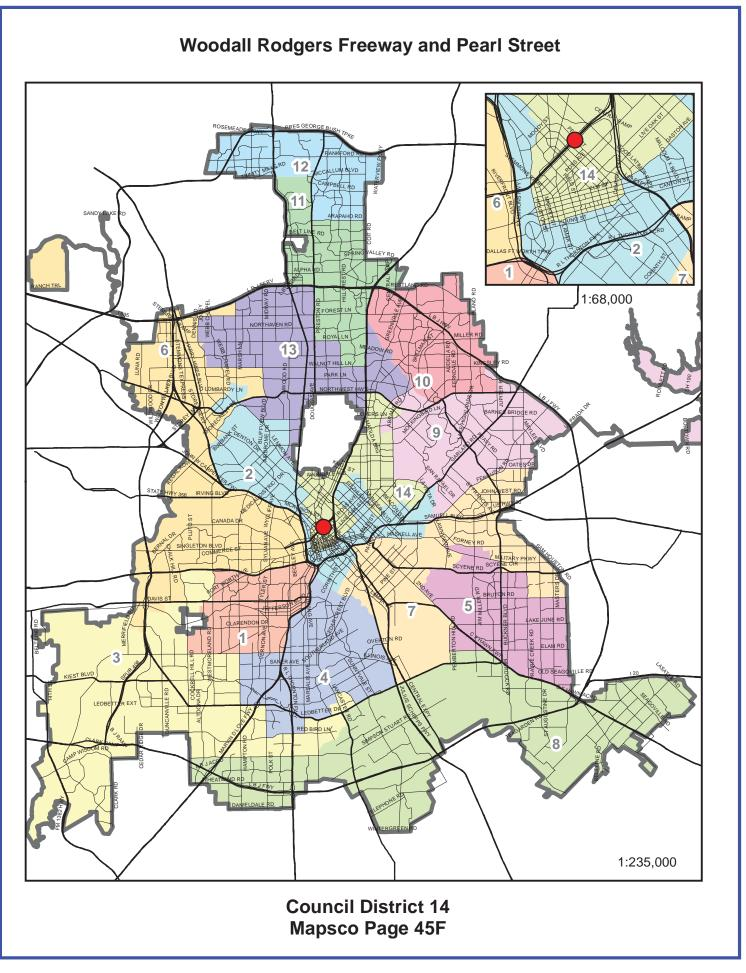
Information about this item will be provided to the Transportation and Trinity River Project Committee on February 13, 2017.

### FISCAL INFORMATION

Capital Projects Reimbursement Funds - \$20,873.28

### **MAP**

Attached



**WHEREAS**, Trammell Crow Company is reconstructing the intersection at Woodall Rodgers Freeway and Pearl Street; and,

**WHEREAS**, the development requires the reconstruction of an existing traffic signal at the intersection of Woodall Rodgers Freeway and Pearl Street; and,

**WHEREAS**, Trammell Crow Company has agreed to reimburse the City of Dallas for material, equipment and labor costs related to the construction of the traffic signal.

Now, Therefore,

### BE IT RESOLVED BY THE CITY COUNCIL OF THE CITY OF DALLAS:

**Section 1.** That the Chief Financial Officer is hereby authorized to receive and deposit funds from Trammell Crow Company for material, equipment and labor costs related to the construction of the traffic signal being modified at the intersection of Woodall Rodgers Freeway and Pearl Street in an amount not to exceed \$20,873.28 in the Capital Projects Reimbursement Fund 0556, Dept. STS, Unit W161, Revenue Source 8492.

- **Section 2.** That the City Manager is hereby authorized to increase appropriations in the Capital Projects Reimbursement Fund 0556, Dept. STS, Unit W161, Obj. 4820, Act. THRG, Program TPW16117 in an amount not to exceed \$20,873.28.
- **Section 3.** That the Chief Financial Officer is hereby authorized to disburse funds received from Trammell Crow Company in the amount of \$20,873.28 from Fund 0556, Dept. STS, Unit W161, Obj. 4820, Act. THRG, Program TPW16117 for services related to the construction of the new traffic signal.
- **Section 4.** That this resolution shall take effect immediately from and after its passage in accordance with the provisions of the Charter of the City of Dallas, and it is accordingly so resolved.

### **AGENDA ITEM #11**

**KEY FOCUS AREA:** Economic Vibrancy

AGENDA DATE: February 8, 2017

**COUNCIL DISTRICT(S):** 2, 3, 4, 5, 7, 8, 14

**DEPARTMENT:** Sustainable Development and Construction

CMO: Mark McDaniel, 670-3256

MAPSCO: 46C R T U W X Y Z 47J N 54V 55L N P R S T V W 56B C G T

W X 58M 62A 64H 65C D E F G 66A E N Q 68C G M 69A-T V

70J

### **SUBJECT**

Authorize the quitclaim of 68 properties acquired by the taxing authorities from the Tax Foreclosure Sheriff's Sale to the highest bidders; and authorize the execution of release of liens for any non-tax liens that may have been filed by the City and were included in the foreclosure judgment (list attached) - Revenue: \$790,865

### **BACKGROUND**

This item authorizes the quitclaim of 68 properties that were foreclosed by the Sheriff's Department for unpaid taxes pursuant to judgments or seizure warrants from a District Court and the release of liens for any non-tax liens that may have been filed by the City and were included in the foreclosure judgment. These properties are being sold to the highest bidders and will return to the tax rolls upon conveyance.

Successful bidders are required to sign a certification stating that they are not purchasing these properties on behalf of the foreclosed owners and that they have no debts owed to the City, no pending code violations, and are not chronic code violators.

All properties were reviewed by the Housing Department for infill housing and were not desired for that program.

### PRIOR ACTION/REVIEW (COUNCIL, BOARDS, COMMISSIONS)

Information about this item will be provided to the Economic Development Committee on February 6, 2017.

### FISCAL INFORMATION

Revenue- \$790,864.87

### **OWNERS**

### **County Land & Water LLC**

Wayne Prokay, Managing Member

### Faysha Enterprises, LLC

Sharlene Alexander, Managing Member

### For Greater Purpose, LLC

Emmanuel George, Managing Member

### Gaba Group, LLC

Alan Galvan, Managing Member

### **Guel Family Builders, Inc.**

Felipe Guel, Managing Member

### **Manchester Realty, LLC**

Devan Earle, Managing Member

### **Nextlots Now L.L.C.**

Lee J. Schmitt, Managing Member

### **Phoenician Real Estate Investments**

Scottie Smith, Managing Member

### **Title & Title Properties, LLC**

W. Justin Title, Managing Member

### **Tres Bendiciones LLC**

Marco Sorto, Managing Member

### **Watts Capital Group LLC**

Leo Watts, Managing Member

### WTL Fitzhugh Investment Group, LLC

Chi Wai Lai, Managing Member

Alejandro Hernandez

Amir Azam

Araceli Martinez

Armida Ochoa

### **Baldemar Olivas** Benito Mojica **Butch Benavides** Carlos Sanchez Cesar Carillo Ciel Elizalde Corrie Harbert David Menn Francisco J. Celis Gabriel Perez Ivan Hernandez Jasmine Ruvalcaba Jeffrey D. Smith Jose Zaragosa Juan Gonzalez Katrina Pitre Kimiaki Itamura Lane Topletz Luis Ramirez Maria D. Martinez Maria Luisa Ruiz Miguel Espinoza Ocana

**OWNERS** (Continued)

### **OWNERS** (Continued)

Miranda Pereyda

Paula Rivera

Rafael Ruiz Milan

The Johnnie Walker Blue Trust

### <u>MAP</u>

Attached

# TAX FORECLOSED AND SEIZURE WARRANT PROPERTY RESALES PROPERTY LIST

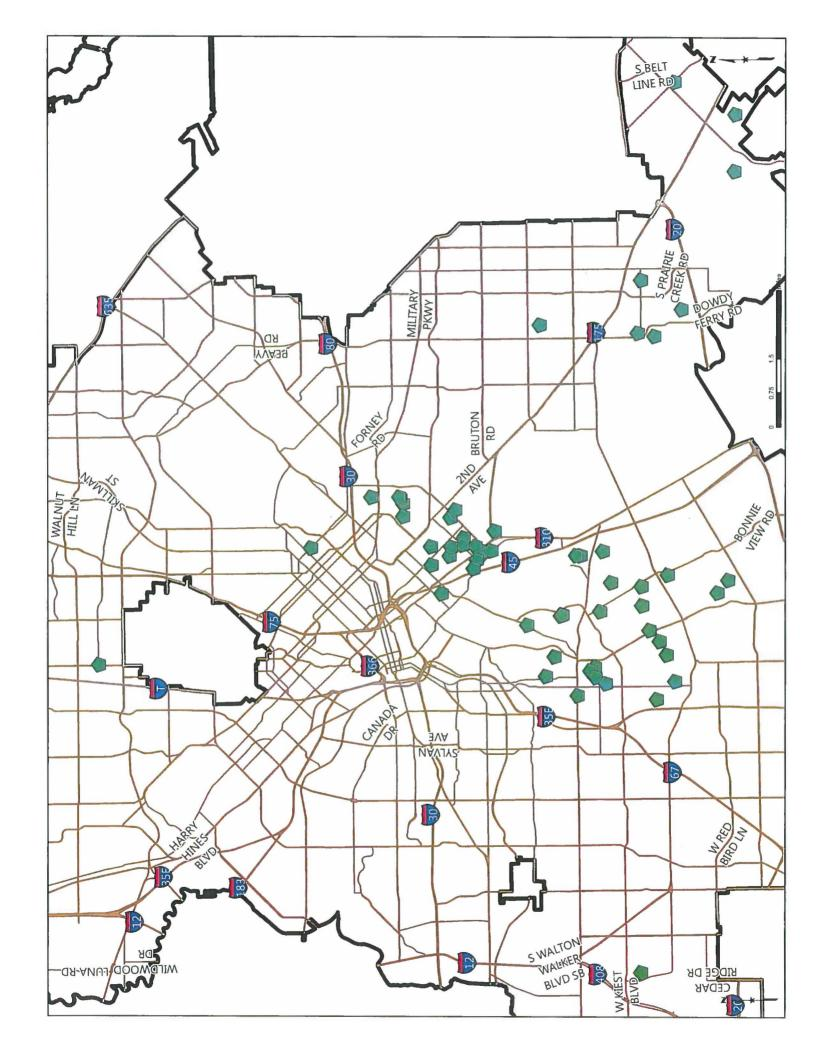
r	Т	ī	1	1	1			_		į.	_	_	_					_	·		-		
HIGHEST BIDDER	Baldemar Olivas and Armida Ochoa	Francisco J. Celis	Carlos Sanchez	Butch Benavides	Benito Mojica	Title & Title Properties,	WTL Fitzhugh Investment Group, LLC	Luis Ramirez	Katrina Pitre	Corrie Harbert	Gabriel Perez	Nextlots Now, L.L.C.	Amir Azam	Miranda Pereyda	Jeffrey D. Smith	Jose Zaragosa	Francisco J. Celis	Tres Bendiciones LLC	Watts Capital Group LLC and Manchester Realty,LLC	The Johnnie Walker Blue Trust	Lane Topletz	Jose Zaragosa	Ivan Hernandez and Alejandro Hernandez
DCAD	\$44,000.00	\$10,930.00	\$20,690.00	\$5,000.00	\$5,000.00	\$6,000.00	\$149,710.00	\$10,000.00	\$5,400.00	\$5,400.00	\$5,400.00	\$10,000.00	\$12,050.00	\$3,750.00	\$6,000.00	\$12,580.00	\$5,000.00	\$3,750.00	\$12,000.00	\$7,830.00	\$4,500.00	\$28,330.00	\$70,000.00
HIGHEST BID AMOUNT	\$45,000.00	\$11,500.00	\$3,149.00	\$3,160.00	\$2,400.00	\$2,393.00	\$111,138.63	\$2,652.99	\$4,500.00	\$16,100.00	\$6,700.00	\$4,975.00	\$13,760.00	\$2,682.00	\$1,500.00	\$8,900.00	\$5,500.00	\$1,000.00	\$8,788.00	\$3,799.00	\$2,100.00	\$24,900.00	\$38,751.00
MINIMUM	\$5,000.00	\$3,000.00	\$3,000.00	\$1,000.00	\$1,000.00	\$1,000.00	\$30,000.00	\$500.00	\$1,000.00	\$1,000.00	\$1,000.00	\$2,000.00	\$2,000.00	\$1,000.00	\$1,000.00	\$3,000.00	\$1,000.00	\$1,000.00	\$1,000.00	\$1,000.00	\$1,000.00	\$3,000.00	\$15,000.00
# BIDS	6	7	2	Q	4	4	20	4	13	19	18	4	80	F.	2	6	2	-	9	2	2	14	1
STRUCKOFF	\$45,120.00	\$8,554.00	\$74,841.00	\$4,781.00	\$5,000.00	\$6,000.00	\$149,710.00	\$10,800.00	\$18,211.30	\$18,211.30	\$18,211.30	\$10,000.00	\$9,497.00	\$3,750.00	\$16,705.00	\$9,487.00	\$1,122.00	\$10,820.00	\$1,421.00	\$1,954.00	\$4,500.00	\$26,610.00	\$79,410.00
PARCEL	.1747	.0561	.1583	.2409	.1905	.1249	.1623	.2811	.1850	.1217	.1239	.2829	.2142	.0946	.1773	.2887	.1275	.0924	.1101	.1996	.1147	.2078	6.7500
ZONING	R-7.5(A)	PD-595	CR	SS	SS	PD-595	PD-397	R-5(A)	R-7.5A	R-7.5(A)	R-7.5(A)	R-5(A)	CR	PD-595	PD-595	NS(A)	PD 595	PD 595	PD-595	PD-595	PD-595	R-7.5(A)	R-7.5(A)
COUNCIL	05	20	04	04	04	07	14	80	04	04	04	04	04	07	07	04	07	07	07	07	07	90	08
VAC/	-	-	>	>	>	>	_	>	>	>	>	>	_	>	>	>	>	>	>	>	>	-	>
STREET ADDRESS	8337 ALTO GARDEN	2411 ANDERSON	1917 E. ANN ARBOR	3703 ARMOR	3807 AROCHA	3736 ATLANTA	714 N. BEACON	6014 BLUNTER	2202 BONNIE VIEW	2210 BONNIE VIEW	2214 BONNIE VIEW	4126 BONNIE VIEW	2706 BRITTON	4430 CANAL	2647 CARPENTER	2554 CEDAR CREST	4708 COLLINS	4611 COLLINS	2807 COLONIAL	4224 COLONIAL	4600 COLONIAL	5125 CORRIGAN	3041 EDD RD
ITEM	-	2	8	4	2	9	2	æ	6	10	11	12	13	14	15	16	17	18	19	20	21	22	23
P													_				$\overline{}$						

# TAX FORECLOSED AND SEIZURE WARRANT PROPERTY RESALES PROPERTY LIST

										e	
ITEM	6 6 4 1 1	VAC/	COUNCIL		PARCEL	STRUCKOFF	200	MINIMUM	HIGHEST	C C	andia Fancia
#	AGO3 ELECTRA	- N	רסואונים	PD-595	1147	\$28 200 00	# DID3	\$1,000,00	\$2 200 00	\$28 200 00	Benito Mojica
25	2719 S. EWING	>	04	CR	.0547	\$2,066.00	l 60	\$1,000.00	\$2,780.00	\$5,500.00	Miranda Pereyda
26	4406 FERNWOOD	>	04	R-7.5(A)	.5665	\$13,465.00	7	\$2,000.00	\$6,000.00	\$15,750.00	Gaba Group, LLC
27	2622 FERNWOOD	>	04	R-7.5(A)	.2104	\$10,461.00	00	\$1,000.00	\$13,225.00	\$26,260.00	Guel Family Builders, Inc.
28	9255 FIRESIDE	>	90	R-7.5(A)	.2296	\$14,253.00	13	\$2,000.00	\$18,375.00	\$22,480.00	Guel Family Builders, Inc.
29	3211 GOLDSPIER	>	20	PD-595	.1300	\$1,657.00	-	\$1,000.00	\$3,500.00	\$6,000.00	Faysha Enterprises, LLC
30	1445 HARLANDALE	>	04	R-7.5(A)	.1847	\$20,133.00	11	\$1,000.00	\$12,050.00	\$11,500.00	Guel Family Bilders, Inc.
31	1631 HERALD	>	20	PD-595	.1147	\$4,500.00	-	\$1,000.00	\$1,119.00	\$4,500.00	Title & Title Properties, LLC
32	3908 HOLMES	>	20	PD-595	.1267	\$4,970.00	-	\$1,000.00	\$1,119.00	\$4,970.00	Title & Title Properties, LLC
33	415 E. ILLINOIS	>	904	R-7.5(A)	6098.	\$9,245.73	80	\$4,000.00	\$22,222.00	\$37,880.00	County Land & Water LLC
34	3460 KELLOGG	_	04	R-5(A)	.2159	\$30,180.00	13	\$3,000.00	\$31,000.00	\$34,530.00	Rafael Ruiz Milan and Miguel Espinoza Ocana
35	2524 KOOL	_	90	R-5(A)	.1449	\$39,146.01	6	\$20,000.00	\$65,000.00	\$109,990.00	Ciel Elizalde
36	3316 LINFIELD	>	04	R-7.5(A)	.8507	\$16,355.00	3	\$1,000.00	\$12,375.00	\$12,000.00	Nextlots Now, L.L.C.
37	2319 MARBURG	>	20	PD-595	.1761	\$2,781.00	5	\$1,000.00	\$3,500.00	\$6,000.00	Rafael Ruiz Milan and Miguel Espinoza Ocana
38	5832 MARGEWOOD	^	03	R-7.5(A)	.6019	\$18,575.00	5	\$2,000.00	\$12,250.00	\$22,550.00	Cesar Carillo
39	2903 MARYLAND	^	04	R-7.5(A)	1.8810	\$13,000.00	8	\$1,000.00	\$14,603.00	\$13,000.00	Amir Azam
40	4502 MARYLAND	>	04	R-7.5(A)	.1721	\$30,178.00	7	\$1,000.00	\$14,000.00	\$12,500.00	Corrie Harbert
41	4223 METROPOLITAN	>	20	PD-595	.1494	\$1,752.00	9	\$1,000.00	\$2,705.20	\$5,000.00	Kimiaki Itamura
42	3621 MEYERS	>	20	PD-595	.1301	\$12,821.00	3	\$1,000.00	\$2,165.00	\$5,000.00	Butch Benavides
43	2743 MODREE	1	04	R-7.5(A)	.2487	\$29,113.00	21	\$5,000.00	\$33,000.00	\$30,020.00	Rafael Ruiz Milan and Miguel Espinoza Ocana
44	2318 MOFFATT	Т	04	R-7.5(A)	.1628	\$9,990.00	4	\$3,000.00	\$10,990.00	\$9,990.00	Juan Gonzalez
45	6011 PARK MANOR	-	90	R-5(A)	.1622	\$30,142.00	12	\$10,000.00	\$27,900.00	\$40,020.00	For Greater Purpose, LLC
46	2700 PENNSYLVANIA	>	20	PD-595	.1492	\$3,973.00	5	\$1,000.00	\$5,000.00	\$6,500.00	Paula Rivera
47	2522 PINE	>	20	PD-595	.1678	\$2,572.00	3	\$1,000.00	\$4,220.00	\$6,000.00	Kimiaki Itamura

# TAX FORECLOSED AND SEIZURE WARRANT PROPERTY RESALES PROPERTY LIST

	a)	a.	d)	d)	a)	an a	d)	a.	m.	d)						o i					
HIGHEST BIDDER	Phoenician Real Estate Investments	Phoenician Real Estate Investments	Phoenician Real Estate Investments	Phoenician Real Estate Investments	Phoenician Real Estate Investments	Phoenician Real Estate Investments	Phoenician Real Estate Investments	Phoenician Real Estate Investments	Phoenician Real Estate Investments	Phoenician Real Estate Investments	Araceli Martinez	Araceli Martinez	Araceli Martinez	Nextlots Now, L.L.C.	Jasmine Ruvalcaba	Guel Family Builders, Inc.	Cesar Carillo	David Menn	Maria D. Martinez	Maria Luisa Ruiz	Nextlots Now L.L.C.
DCAD	\$2,250.00	\$2,250.00	\$2,250.00	\$2,250.00	\$2,250.00	\$2,250.00	\$2,250.00	\$2,250.00	\$2,250.00	\$2,250.00	\$14,400.00	\$14,400.00	\$17,000.00	\$17,500.00	\$41,360.00	\$31,590.00	\$11,500.00	\$19,250.00	\$43,200.00	\$6,000.00	\$10,800.00
HIGHEST BID AMOUNT	\$4,777.00	\$4,777.00	\$4,777.00	\$4,777.00	\$4,777.00	\$4,777.00	\$4,777.00	\$4,777.00	\$4,777.00	\$4,777.00	\$8,650.00	\$8,650.00	\$8,650.00	\$6,475.00	\$20,001.00	\$18,375.00	\$5,525.00	\$5,510.00	\$6,001.99	\$2,235.06	\$6,375.00
MINIMUM	\$1,000.00	\$1,000.00	\$1,000.00	\$1,000.00	\$1,000.00	\$1,000.00	\$1,000.00	\$1,000.00	\$1,000.00	\$1,000.00	\$1,000.00	\$1,000.00	\$3,000.00	\$3,000.00	\$15,000.00	\$3,000.00	\$1,000.00	\$2,000.00	\$1,000.00	\$250.00	\$1,000.00
# BIDS	9	80	5	7	5	00	7	5	5	9	89	7	3	3	1	6	10	33	9	7	7
STRUCKOFF	\$18,293.32	\$18,293.32	\$18,293.32	\$18,293.32	\$18,293.32	\$18,293.32	\$18,293.32	\$18,293.32	\$18,293.32	\$18,293.32	\$43,200.00	\$43,200.00	\$11,130.00	\$7,223.00	\$9,468.51	\$21,179.00	\$11,500.00	\$19,250.00	\$18,592.00	\$7,000.00	\$32,460.00
PARCEL SIZE	.2170	.1895	.2319	.2170	.2322	.1166	.2170	.2962	.2322	.2329	.2444	.2354	.1255	.3148	10.3400	.1660	.1706	.3261	.1913	.1293	.1935
ZONING	R-7.5(A)	R-7.5(A)	R-7.5(A)	R-7.5(A)	R-7.5(A)	R-7.5(A)	R-7.5(A)	R-7.5(A)	R-7.5(A)	R-7.5(A)	R-10(A)	R-10(A)	R-7.5(A)	R-7.5(A)	A(A)	R-7.5(A)	R-7.5(A)	R-7.5(A)	R-7.5(A)	PD-595	R-7.5(A)
COUNCIL	04	04	04	04	04	04	04	04	04	04	08	80	08	08	08	02	04	08	04	07	04
VAC/	>	>	>	>	>	>	>	>	>	>	>	>	>	>	>	>	>	>	>	>	>
STREET ADDRESS	2217 PORTERFIELD	2205 PORTERFIELD	2218 PORTERFIELD	2213 PORTERFIELD	2214 PORTERFIELD	2209 PORTERFIELD	2221 PORTERFIELD	2206 PORTERFIELD	2210 PORTERFIELD	2222 PORTERFIELD	2200 ROYAL OAKS LOT M	2200 ROYAL OAKS LOT N	15440 SEAGOVILLE	1224 SEMINOLE	1 SPARROW (aka 2000Plainfield)	3103 SPURLOCK	1439 STELLA	8113 SUETELLE	1438 WAWEENOC	3911 WILDER	4039 WIND RIVER
ITEM #	48	49	20	51	52	53	54	55	56	22	58	59	09	61	62	63	64	65	99	29	89



WHEREAS, the City of Dallas ("City"), the State of Texas ("State"), the County of Dallas, ("County"), and/or Dallas Independent School District ("DISD") acquired Sheriff Deeds to properties ("Properties") at a sheriff tax sale ("the First Sale") authorized by a Judicial Foreclosure ("Judgment") in a District Court in Dallas County, Texas. The Sheriff's Deeds were recorded in the real property records of Dallas County, Texas as described on "Exhibit A," attached herein and incorporated by reference; and

**WHEREAS**, pursuant to the Texas Attorney General Opinion No. JM-1232 and Section 34.05(a) of the Texas Property Tax Code, the City may re-sell the Properties ("the Second Sale") subject to any right of redemption existing at the time of the Second Sale; and

**WHEREAS,** pursuant to the provisions of Chapter 34, Section 34.05 of the Texas Property Tax Code, a taxing entity is authorized to re-sell the Properties ("the Second Sale"); and

**WHEREAS**, by accepting its pro rata proceeds from the Second Sale, the State agrees to the transfer of Properties in which it has an interest; and

WHEREAS, the City Manager, acting on behalf of the County pursuant to a County Commissioner's Court Order, and acting on behalf of DISD pursuant to a School Board Resolution have the authority to execute Quitclaim Deeds to the purchasers of Properties at the Second Sale, and transfer any rights, title, or interests acquired or held by each taxing entity that was a party to the Judgment at the First Sale; and

**WHEREAS**, the Properties were advertised in the Dallas Morning News on the dates indicated on Exhibit A; and

**WHEREAS,** the City Council has previously approved the re-sale of other Properties where funds were not received, nor disbursed prior to the April 1, 2001 Tax Collection Consolidation with Dallas County; and

**WHEREAS**, the distribution of the proceeds from the resale of the Properties will be in accordance with Chapter 34, Section 34.06 of the Texas Property Tax Code; **Now**, **Therefore**,

BE IT RESOLVED BY THE CITY COUNCIL OF THE CITY OF DALLAS:

- **SECTION 1.** That upon receipt of the monetary consideration from the purchasers of the Properties listed on Exhibit A, and upon consent by the County and DISD, the City Manager upon approval as to form by the City Attorney and attested by the City Secretary, is hereby authorized to execute Quitclaim Deeds to the Properties, conveying to the purchasers the right, title, and interest acquired or held by each taxing entity that was a party to the Judgment, subject to any right of redemption, post-Judgment taxes and post Judgment non-municipal liens, and in accordance with the written agreement of the terms, conditions, and release of the taxing entities.
- **SECTION 2.** That the consideration received from the Second Sale shall be distributed pursuant to Chapter 34, Section 34.06 of the Texas Property Tax Code, and applied to the payment of the court costs, interest, and cost of sale and applied to the amount of delinquent taxes, penalties, and non-tax municipal liens as set forth in the Judgment and pursuant to the order of the court.
- **SECTION 3.** That all purchasers shall be responsible for the pro rata portion of property taxes for the remaining part of the current calendar year that will be assessed from the date of closing of the Second Sale. Purchasers shall also be responsible for any post-Judgment taxes, penalties and interest, pursuant to the Texas Property Tax Code, and post-Judgment non-municipal liens. The Properties shall be replaced on the tax rolls as of the date of execution of Quitclaim Deeds.
- **SECTION 4.** That to the extent authorized by law, any liens securing taxes referenced in Section 2 above are hereby released. That the City Manager, upon approval as to form by the City Attorney, is authorized to execute a release(s) of lien for any non-tax municipal lien(s) which (i) are included in the Judgments issued in the foreclosure suits filed by the City on the lot(s) shown on Exhibit "A"; or (ii) arise or are filed of record post Judgment and prior to the Second Sale by the City on the lot(s) shown on Exhibit "A".
- **SECTION 5.** That any and all proceeds from the Second Sale, including funds not received, nor disbursed prior to the April 1, 2001 Tax Collection Consolidation with Dallas County will be deposited to General Fund 0001, Department DEV, Balance Sheet Account 0519.
- **SECTION 6.** That upon receipt of the consideration from the Second Sale, the Chief Financial Officer is authorized to disburse the proceeds in accordance with Chapter 34, Section 34.06 of the Texas Property Tax Code. Calculations for disbursements shall be provided by the Director of Sustainable Development and Construction to the City of Dallas Land Based Receivables, the Dallas County District Clerk, and the Dallas County Tax Office from the account specified in Section 5, above.
- **SECTION 7.** That this resolution shall take effect immediately from and after its passage in accordance with the provisions of the Charter of the City of Dallas, and it is accordingly so resolved.

# TAX FORECLOSED AND SEIZURE WARRANT PROPERTY RESALES EXHIBIT A

				OWNED					
ITEM #	STREET ADDRESS	LEGAL DESCRIPTION	VAC/	BY TAXING ENTITIES	DMN DATES ADVERTISEMENT	# BIDS	MINIMUM	HIGHEST BID AMOUNT	HIGHEST BIDDER
<del></del>	8337 ALTO GARDEN	Lot 14, Block 6332	-	1, 2, 3	12/18 & 12/19	19	\$5,000.00	\$45,000.00	Baldemar Olivas and Armida Ochoa
2	2411 ANDERSON	Lot 39, Block 4/2541	-	1, 2, 3	12/18 & 12/19	7	\$3,000.00	\$11,500.00	Francisco J. Celis
m	1917 E. ANN ARBOR	A 64.6x69x10.85x34.3x150x64.6 foot tract (more or less), Block 4338	>	1, 2, 3	12/18 & 12/19	2	\$3,000.00	\$3,149.00	Carlos Sanchez
4	3703 ARMOR	Lot 15, Block C/6095	>	1, 2, 3	12/18 & 12/19	9	\$1,000.00	\$3,160.00	Butch Benavides
5	3807 AROCHA	Lot 17, Block C/6095	>	1, 2, 3	12/18 & 12/19	4	\$1,000.00	\$2,400.00	Benito Mojica
9	3736 ATLANTA	Lot 10, Block B/1715	>	1, 2, 3	12/18 & 12/19	4	\$1,000.00	\$2,393.00	Title & Title Properties, LLC
7	714 N. BEACON	Lot 11, Block 3/1865	_	1, 2, 3	12/18 & 12/19	20	\$30,000.00	\$111,138.63	WTL Fitzhugh Investment Group, LLC
8	6014 BLUNTER	Lot 13, Block 22/6890	>	1, 2, 3	12/18 & 12/19	4	\$500.00	\$2,652.99	Luis Ramirez
6	2202 BONNIE VIEW	Lot 4, Block B/7541	>	1, 2, 3	. 12/18 & 12/19	13	\$1,000.00	\$4,500.00	Katrina Pitre
10	2210 BONNIE VIEW	Lot 2, Block B/7541	>	1, 2, 3	12/18 & 12/19	19	\$1,000.00	\$16,100.00	Corrie Harbert
11	2214 BONNIE VIEW	Lot 3, Block B/7541	^	1, 2, 3	12/18 & 12/19	18	\$1,000.00	\$6,700.00	Gabriel Perez
12	4126 BONNIE VIEW	Being the northwest 58x220 feet of Lot 4, Block 6085	>	1, 2, 3	12/18 & 12/19	4	\$2,000.00	\$4,975.00	Nextlots Now, L.L.C.
13	2706 BRITTON	Lot 2, Block 33/4222	_	1, 2, 3	12/18 & 12/19	80	\$2,000.00	\$13,760.00	Amir Azam
14	4430 CANAL	Lot 13, Block 2/2413	^	1, 2, 3	12/18 & 12/19	1	\$1,000.00	\$2,682.00	Miranda Pereyda
15	2647 CARPENTER	Lot 6, Block 2/1748	^	1, 2, 3	12/18 & 12/19	2	\$1,000.00	\$1,500.00	Jeffrey D. Smith
16	2554 CEDAR CREST	Lot 3, Block B/7533	^	1, 2, 3	12/18 & 12/19	6	\$3,000.00	\$8,900.00	Jose Zaragosa
17	4708 COLLINS	Lot 4, Block A/2399	^	1, 2, 3	12/18 & 12/19	2	\$1,000.00	\$5,500.00	Francisco J. Celis
18	4611 COLLINS	Lot 29, Block 2416	>	1, 2, 3	12/18 & 12/19	1	\$1,000.00	\$1,000.00	Tres Bendiciones LLC
19	2807 COLONIAL	Northeast part of Lot 3, Block D/1131	>	1, 2, 3	12/18 & 12/19	9	\$1,000.00	\$8,788.00	Watts Capital Group LLC and Manchester Realty, LLC
20	4224 COLONIAL	Southeast 58 feet of Lot 4, Block G/1607	>	1, 2, 3	12/18 & 12/19	Ŋ	\$1,000.00	\$3,799.00	The Johnnie Walker Blue Trust
21	4600 COLONIAL	Part of Lot 1, Block H/1692	>	1, 2, 3	12/18 & 12/19	2	\$1,000.00	\$2,100.00	Lane Topletz

<sup>\*1=</sup>CITY, 2=DISD, 3=COUNTY, 4=STATE (All properties are located in the City of Dallas, Dallas County, Texas)

# TAX FORECLOSED AND SEIZURE WARRANT PROPERTY RESALES EXHIBIT A

ITEM	STREET ADDRESS	LEGAL DESCRIPTION	VAC/	OWNED BY TAXING ENTITIES	DMN DATES ADVERTISEMENT	# BIDS	MINIMUM	HIGHEST BID AMOUNT	HIGHEST BIDDER
22	5125 CORRIGAN	Lot 10, Block 3/6857	-	1, 2, 3	12/18 & 12/19	14	\$3,000.00	\$24,900.00	Jose Zaragosa
23	3041 EDD RD	Being a tract of land containing 6 3⁄4 acres of land out of the Robert Kleberg Survey	>	1, 2, 3	12/18 & 12/19	11	\$15,000.00	\$38,751.00	Ivan Hernandez and Alejandro Hernandez
24	4603 ELECTRA	Lot 16, Block E/1775	>	1, 2, 3	12/18 & 12/19	2	\$1,000.00	\$2,200.00	Benito Mojica
25	2719 S. EWING	Lot 4, Block 37	>	1, 2, 3	12/18 & 12/19	3	\$1,000.00	\$2,780.00	Miranda Pereyda
26	4406 FERNWOOD	Part of Lot 20, Block 29/4327	>	1, 2, 3	12/18 & 12/19	7	\$2,000.00	\$6,000.00	Gaba Group, LLC
27	2622 FERNWOOD	Lot 6, Block 25/4220	>	1, 2, 3	12/18 & 12/19	ω,	\$1,000.00	\$13,225.00	Guel Family Builders, Inc.
28	9255 FIRESIDE	Lot 27, Block 7819	>	1, 2, 3	12/18 & 12/19	13	\$2,000.00	\$18,375.00	Guel Family Builders, Inc.
29	3211 GOLDSPIER	Lot 12, Block B/4446	>	1, 2, 3	12/18 & 12/19	-	\$1,000.00	\$3,500.00	Faysha Enterprises, LLC
30	1445 HARLANDALE	Lot 13, Block 11/3742	>	1, 2, 3	12/18 & 12/19	1	\$1,000.00	\$12,050.00	Guel Family Bilders, Inc.
31	1631 HERALD	Lot 8, Block 5/2120	>	1, 2, 3	12/18 & 12/19	-	\$1,000.00	\$1,119.00	Title & Title Properties, LLC
32	3908 HOLMES	Lot 1, Block 1278	>	1, 2, 3	. 12/18 & 12/19	1	\$1,000.00	\$1,119.00	Title & Title Properties, LLC
33	415 E. ILLINOIS	Lots 3, 4 and 5, Block 27/3618	Λ	1, 2, 3	12/18 & 12/19	8	\$4,000.00	\$22,222.00	County Land & Water LLC
34	3460 KELLOGG	Lot 12, Block L/6078	-	1, 2, 3	12/18 & 12/19	13	\$3,000.00	\$31,000.00	Rafael Ruiz Milan and Miguel Espinoza Ocana
35	2524 KOOL	Lot 8, Block 8/6889	-	1, 2, 3	12/18 & 12/19	6	\$20,000.00	\$65,000.00	Ciel Elizalde
36	3316 LINFIELD	Lot 4, Block L/8618	^	1, 2, 3	12/18 & 12/19	3	\$1,000.00	\$12,375.00	Nextlots Now, L.L.C.
37	2319 MARBURG	Lot 13, Block 5/1758	^	1, 2, 3	12/18 & 12/19	5	\$1,000.00	\$3,500.00	Rafael Ruiz Milan and Miguel Espinoza Ocana
38	5832 MARGEWOOD	Part of Lot 8, Block 2/8028	>	1, 2, 3	12/18 & 12/19	2	\$2,000.00	\$12,250.00	Cesar Carillo
39	2903 MARYLAND	Lot 13, Block 3/4127	>	1, 2, 3	12/18 & 12/19	8	\$1,000.00	\$14,603.00	Amir Azam
40	4502 MARYLAND	Lot 1, Block 5/6010	>	1, 2, 3	12/18 & 12/19	7	\$1,000.00	\$14,000.00	Corrie Harbert

<sup>\*1=</sup>CITY, 2=DISD, 3=COUNTY, 4=STATE (All properties are located in the City of Dallas, Dallas County, Texas)

# TAX FORECLOSED AND SEIZURE WARRANT PROPERTY RESALES EXHIBIT A

				OWNED				HIGHEST	
ITEM #	STREET ADDRESS	LEGAL DESCRIPTION	VAC/	TAXING	DMN DATES ADVERTISEMENT	# BIDS	MINIMUM	BID	HIGHEST BIDDER
41	4223 METROPOLITAN	Lot 40, Block G/1822	>	1, 2, 3	12/18 & 12/19	9	\$1,000.00	\$2,705.20	Kimiaki Itamura
42	3621 MEYERS	Lot 15, Block 5/1964	>	1, 2, 3	12/18 & 12/19	8	\$1,000.00	\$2,165.00	Butch Benavides
43	2743 MODREE	Lot 16, Block B/5847	_	1, 2, 3	12/18 & 12/19	21	\$5,000.00	\$33,000.00	Rafael Ruiz Milan and Miguel Espinoza Ocana
44	2318 MOFFATT	Lot 12, Block 2/5851		1, 2, 3	12/18 & 12/19	4	\$3,000.00	\$10,990.00	Juan Gonzalez
45	6011 PARK MANOR	Lot 8, Block B/6868	-	1, 2, 3	12/18 & 12/19	12	\$10,000.00	\$27,900.00	For Greater Purpose, LLC
46	2700 PENNSYLVANIA	Lots 1 and 2, Block 33/1311	>	1, 2, 3	12/18 & 12/19	5	\$1,000.00	\$5,000.00	Paula Rivera
47	2522 PINE	Lot 1, Block 1745	>	1, 2, 3	12/18 & 12/19	က	\$1,000.00	\$4,220.00	Kimiaki Itamura
48	2217 PORTERFIELD	Lot 8, Block B/7541	>	1, 2, 3	12/18 & 12/19	9	\$1,000.00	\$4,777.00	Phoenician Real Estate Investments
49	2205 PORTERFIELD	Lot 5, Block B/7541	>	1, 2, 3	12/18 & 12/19	æ	\$1,000.00	\$4,777.00	Phoenician Real Estate Investments
20	2218 PORTERFIELD	Lot 7, Block C/7541	>	1, 2, 3	12/18 & 12/19	5	\$1,000.00	\$4,777.00	Phoenician Real Estate Investments
51	2213 PORTERFIELD	Lot 7, Block B/7541	>	1, 2, 3	12/18 & 12/19	7	\$1,000.00	\$4,777.00	Phoenician Real Estate Investments
52	2214 PORTERFIELD	Lot 6, Block C/7541	>	1, 2, 3	12/18 & 12/19	5	\$1,000.00	\$4,777.00	Phoenician Real Estate Investments
53	2209 PORTERFIELD	Lot 6, Block B/7541	>	1, 2, 3	12/18 & 12/19	80	\$1,000.00	\$4,777.00	Phoenician Real Estate Investments
54	2221 PORTERFIELD	Lot 9, Block B/7541	>	1, 2, 3	. 12/18 & 12/19	7	\$1,000.00	\$4,777.00	Phoenician Real Estate Investments
55	2206 PORTERFIELD	Lot 4 and 15 feet of Lots 1, 2 and 3, Block C/7541	>	1, 2, 3	12/18 & 12/19	5	\$1,000.00	\$4,777.00	Phoenician Real Estate Investments
26	2210 PORTERFIELD	Lot 5, Block C/7541	>	1, 2, 3	12/18 & 12/19	5	\$1,000.00	\$4,777.00	Phoenician Real Estate Investments
25	2222 PORTERFIELD	Lot 8, Block C/7541	>	1, 2, 3	12/18 & 12/19	9	\$1,000.00	\$4,777.00	Phoenician Real Estate Investments
58	2200 ROYAL OAKS LOT M	Lot M, Block A/8812	>	1, 2, 3	12/18 & 12/19	80	\$1,000.00	\$8,650.00	Araceli Martinez
59	2200 ROYAL OAKS LOT N	Lot N, Block A/8812	>	1, 2, 3	12/18 & 12/19	7	\$1,000.00	\$8,650.00	Araceli Martinez
09	15440 SEAGOVILLE	Lot 19, Block G/8819	>	1, 2, 3	12/18 & 12/19	က	\$3,000.00	\$8,650.00	Araceli Martinez

\*1=CITY, 2=DISD, 3=COUNTY, 4=STATE (All properties are located in the City of Dallas, Dallas County, Texas)

# TAX FORECLOSED AND SEIZURE WARRANT PROPERTY RESALES EXHIBIT A

				OWNED				HIGHEST	
STREET ADDRESS	U.	I EGAL DESCRIPTION	VAC/	TAXING	DMN DATES ADVERTISEMENT	# [2	MINIMUM	BID	HIGHEST BIDDER
1224 SEMINOLE		Lot 12, Block 5/7860	>	1, 2, 3	12/18 & 12/19	3	\$3,000.00	\$6,475.00	Nextlots Now, L.L.C.
1 SPARROW (aka 2000 Plainfield)		Block 8527	>	1, 2, 3	12/18 & 12/19	-	\$15,000.00	\$20,001.00	Jasmine Ruvalcaba
3103 SPURLOCK		Lot 21, Block F/2136	>	1, 2, 3	12/18 & 12/19	6	\$3,000.00	\$18,375.00	Guel Family Builders, Inc.
1439 STELLA		Lot 23, Block 2/3562	>	1, 2, 3	12/18 & 12/19	10	\$1,000.00	\$5,525.00	Cesar Carillo
8113 SUETELLE		East 100 feet of Lot 2, Block 1/7852	>	1, 2, 3	12/18 & 12/19	е	\$2,000.00	\$5,510.00	David Menn
1438 WAWEENOC		Lot 15, Block 7/4303	>	1, 2, 3	12/18 & 12/19	9	\$1,000.00	\$6,001.99	Maria D. Martinez
3911 WILDER		Northwest 10 feet of Lot 19 and the southeast 30 feet of Lot 20, Block F	>	1, 2, 3	12/18 & 12/19	7	\$250.00	\$2,235.06	Maria Luisa Ruiz
4039 WIND RIVER		Lot 23, Block 5/6002	>	1, 2, 3	12/18 & 12/19	7	\$1,000.00	\$6,375.00	Nextlots Now L.L.C.

### **AGENDA ITEM #12**

**KEY FOCUS AREA:** Economic Vibrancy

AGENDA DATE: February 8, 2017

COUNCIL DISTRICT(S): 4

**DEPARTMENT:** Sustainable Development and Construction

City Attorney's Office

Convention and Event Services

CMO: Mark McDaniel, 670-3256

Larry Casto, 670-3491

Theresa O'Donnell, 671-9195

MAPSCO: 55P

\_\_\_\_\_

### **SUBJECT**

Authorize a sixteen-year lease agreement with Dallas Area Rapid Transit for approximately 1,068 square feet of office space located at 2111 South Corinth Street, Suite 109, to be used as the South Oak Cliff Community Court for the period February 1, 2017 through January 31, 2033 - Not to exceed \$138,601 (\$138,600 one-time payment for leasehold improvements and a \$1 one-time payment for rent) - Financing: Convention and Event Services Current Funds

### **BACKGROUND**

This item authorizes a sixteen-year lease agreement with Dallas Area Rapid Transit (DART) for approximately 1,068 square feet of office space located at 2111 South Corinth Street, Suite 109. This item provides a one-time payment for leasehold improvements in an amount not to exceed \$138,600, plus a one-time payment for rent in an amount not to exceed \$1.00. This lease will provide office space for the South Oak Cliff Community Court that will serve the residents in the South Oak Cliff area.

The community court has been occupying this space since March 21, 2012. The community court focuses on rehabilitating the defendant and restoring the community. Persons arrested for 'quality of life', Class C misdemeanor crimes within a community court's geographical service area are brought swiftly before the community court judge. Defendants who plead guilty or no contest may be ordered to perform community service restitution in the neighborhood or the judge can also require the defendant to attend rehabilitative and educational programs. Typical offenses heard by the judge include assaults, manifestation of prostitution, and possession of drug paraphernalia, illegal dumping, and code violations. Community prosecutors serve as the prosecutors in the community court.

### **BACKGROUND (Continued)**

The lease will begin on February 1, 2017 through January 31, 2033.

### PRIOR ACTION/REVIEW (COUNCIL, BOARDS, COMMISSIONS)

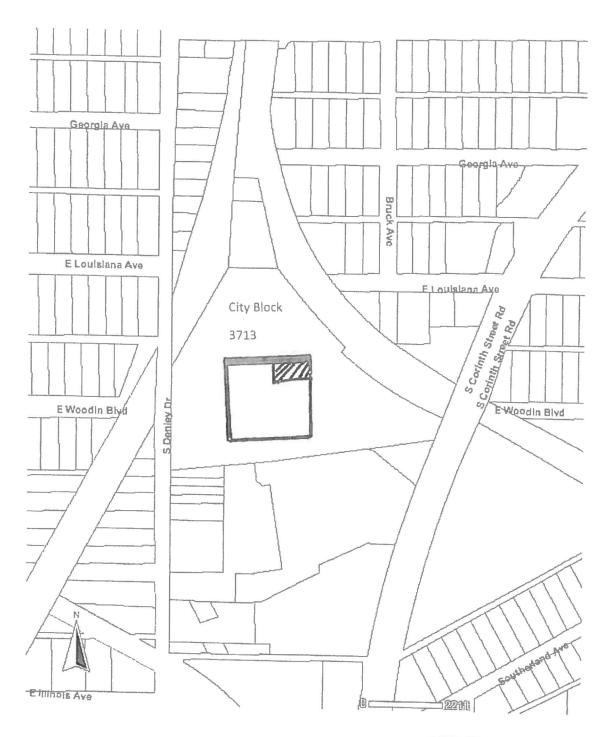
Information about this item was provided to the Economic Development Committee on January 17, 2017.

### **FISCAL INFORMATION**

\$138,601 - Convention and Event Services Current Funds

### MAP

Attached



2111 S. Corinth Street, Suite # 109



**Lease Premises** 

#### BE IT RESOLVED BY THE CITY COUNCIL OF THE CITY OF DALLAS:

**Section 1.** That the City Manager, upon approval as to form by the City Attorney, is hereby authorized to execute a lease agreement (the "Lease") between Dallas Area Rapid Transit, a regional authority created organized and existing pursuant to Chapter 452, Texas Transportation Code, as amended, the ("Act"), or its successor and assigns, as landlord, hereinafter referred to as "DART", and the City of Dallas, as tenant, hereinafter referred to as "City" for approximately 1,068 square feet of office space located at 2111 S. Corinth Street, Suite 109, Dallas, Dallas County, Texas ("Premises") to be used by the Dallas City Attorney's office for the South Oak Cliff Community Court.

#### **Section 2.** That the special terms and conditions of the lease are:

- a) The lease is for a term of sixteen (16) years beginning February 1, 2017 and ending January 31, 2033.
- b) The City shall pay a one-time rent payment of \$1.00 for the term of the lease.
- c) The City shall be responsible for the installation, maintenance and expense for telephone, communication and security services to the Premises.
- d) The City shall pay a one-time payment for leasehold improvements in an amount up to but not exceeding \$138,600.
- e) DART shall pay all charges for utilities and janitorial services for the Premises during the lease term.
- f) DART shall pay for all charges for sanitation services for the Premises and repair and maintenance of common areas, including without limitation parking areas.
- g) DART shall provide City a minimum of three (3) unmarked reserved parking spaces.
- h) DART shall at its sole cost and expense, provide adequate dumpster facilities for City's trash removal requirements.
- i) DART shall, beginning in 2020, paint and carpet entire suite to building standard every six (6) years at no cost to the City.
- j) DART upon request, shall provide City with a Certificate of Occupancy.

- k) DART shall maintain the roof, foundation, exterior walls, exterior lighting, termites and pest extermination, parking areas and all public and commons areas constituting a part of and serving the Premises during the lease term.
- DART shall maintain all equipment and systems, including, but not limited to, all electrical, mechanical and plumbing systems, including heating and air conditioning equipment, front and rear doors, light fixtures and bulb replacements to the extent they are part of a commercial fixture, plumbing and floor drains, exhaust fans, windows, interior walls, ceiling and floors in or constituting part of and/or serving the Premises.
- m) To the extent required by law, DART shall pay all real estate taxes on the Premises during the lease term.
- n) The City reserves the right to terminate the lease on the last day of any current fiscal year due to non-appropriation of funds.
- o) Such other terms and requirements of the lease and/or disclaimers as the City deems necessary, convenient or appropriate.
- **Section 3.** That the Chief Financial Officer is hereby authorized to draw warrants payable to Dallas Area Rapid Transit (DART) upon execution of the Lease Agreement, up to, including, but not exceeding the total amount of \$1.00 and charge the same to: Fund 0080, Department CCT, Unit 7870, Object Code 3599, Encumbrance No. CT-CCT78703599, Commodity Code 97145, Vendor No. 232802.
- **Section 4.** That the Chief Financial Officer is hereby authorized to draw warrants payable to DART for leasehold improvements, up to, including, but not exceeding the total amount of \$138,600 and charge the same to: Fund 0080, Dept. CCT, Unit 7870, Object Code 3599, Encumbrance No. CT-CCT78703599, Commodity Code 97145, Vendor No. 232802.
- **Section 5.** That the Chief Financial Officer is hereby authorized to draw warrants payable to the respective telephone, communications and security companies upon receipt of a bill for services or other applicable charges throughout the term of the lease.

## February 8, 2017

**Section 6.** That this resolution shall take effect immediately from and after its passage in accordance with the provisions of the Charter of the City of Dallas, and it is accordingly so resolved.

APPROVED AS TO FORM LARRY E. CASTO, City Attorney

BY: ( Mauer )

Assistant City Attorney

#### **AGENDA ITEM # 13**

**KEY FOCUS AREA:** Economic Vibrancy

AGENDA DATE: February 8, 2017

COUNCIL DISTRICT(S): Outside City Limits

**DEPARTMENT:** Water Utilities

CMO: Mark McDaniel, 670-3256

MAPSCO: 72 U V

#### **SUBJECT**

Authorize (1) a Project Specific Agreement with Dallas County for the design, right-of-way acquisition and construction of approximately 5,500 feet of 96-inch diameter water transmission pipeline located along Wintergreen Road between Main Street and Cockrell Hill Road; and (2) payment to Dallas County for the City's share of right-of-way acquisition and construction costs for Phase I of the project along Wintergreen Road from the intersection of Main Street and Wintergreen Road to approximately 1,300 feet east - Not to exceed \$2,120,000 - Financing: Water Utilities Capital Improvement Funds

## **BACKGROUND**

The City of Dallas is currently undertaking the design and property acquisition of approximately 32 miles of 96-inch and 120-inch diameter water transmission pipeline starting from the East Side Water Treatment Plant in Sunnyvale to the Summit Ground Storage Tanks in Cedar Hill. The pipeline will be located in Dallas and several neighboring cities, including Sunnyvale, Mesquite, Balch Springs, Hutchins, Lancaster, DeSoto, Duncanville, and Cedar Hill.

The water transmission pipeline is required to facilitate conveyance of treated water to the south and southwestern portions of Dallas and its customer cities. Installation of the pipeline is needed to meet near and long-term demands associated with population growth, as determined through master planning efforts. The overall pipeline is sized to meet 2050 water demands and will provide flexibility, redundancy, reliability, increased capacity, and improved operation to Dallas Water Utilities' existing system.

#### **BACKGROUND** (Continued)

Dallas County is preparing design documents for paving and drainage improvements on Wintergreen Road from Main Street to Cockrell Hill Road, along the alignment of the future water transmission pipeline. Phase I will include Wintergreen Road from the intersection of Main Street and Wintergreen Road to approximately 1,300 feet east. Phase II will begin at the terminus of Phase I on Wintergreen Road and will continue 0.8 miles (4,200 feet) east to Cockrell Hill Road. The project is located within the cities of Cedar Hill, DeSoto, and Duncanville.

This action will authorize the City of Dallas to enter into a Project Specific Agreement with Dallas County to jointly design and construct Phase I of the Wintergreen project, including a 96-inch diameter water transmission pipeline. The agreement also establishes the intent of Dallas County and the City of Dallas to jointly design Phase II of the Wintergreen project. A future amendment to the agreement would be required should both the City and Dallas County agree to jointly construct Phase II of the Wintergreen project. The agreement includes provisions for design, right-of-way acquisition, construction costs, and project management.

#### **ESTIMATED SCHEDULE OF PROJECT**

Begin Construction June 2018
Complete Construction December 2019

### PRIOR ACTION/REVIEW (COUNCIL, BOARDS, COMMISSIONS)

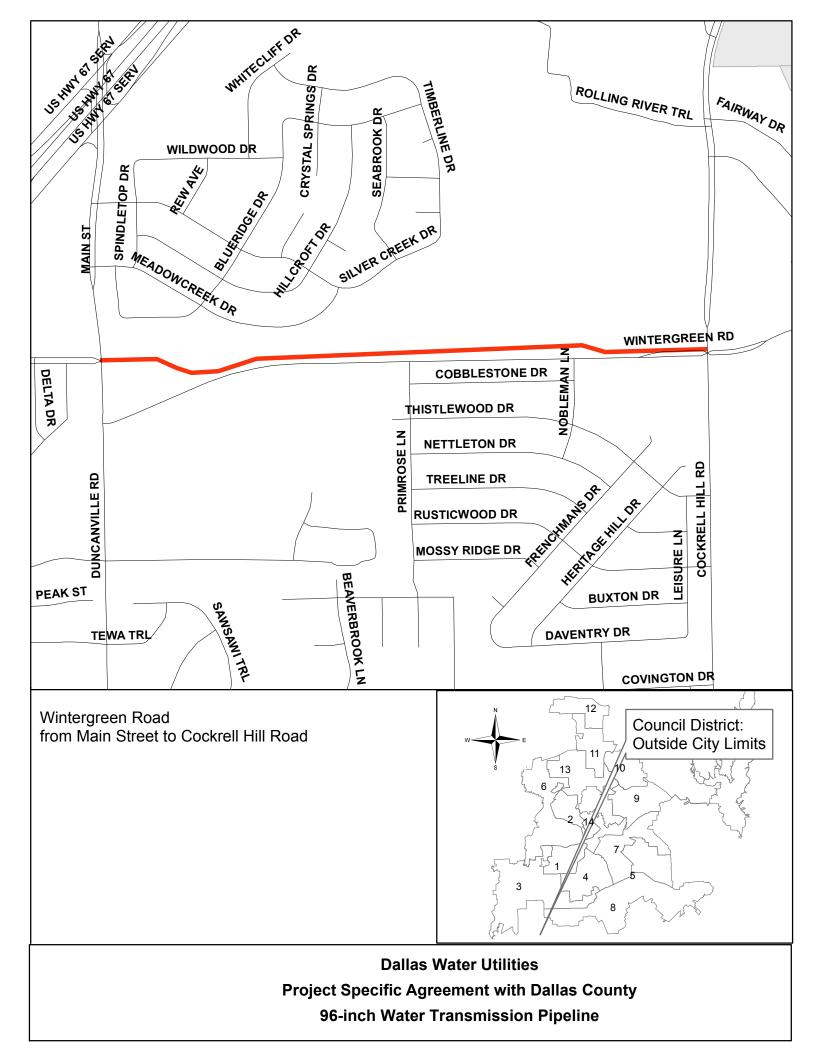
Information about this item was provided to the Transportation & Trinity River Project Committee on January 23, 2017.

#### **FISCAL INFORMATION**

\$2,120,000.00 - Water Utilities Capital Improvement Funds

#### **MAP**

Attached



**WHEREAS,** on April 13, 2011, Resolution No. 11-0927 authorized a Master Agreement Governing the Transportation Major Capital Improvement Program with Dallas County; and,

WHEREAS, Dallas County is preparing designs for paving and drainage improvements on Wintergreen Road from Main Street to Cockrell Hill Road within Cedar Hill, DeSoto, and Duncanville as part of its Major Capital Improvement Program; and,

**WHEREAS**, the City of Dallas has plans for a future 96-inch diameter water transmission pipeline along the alignment of Wintergreen Road from Main Street to Cockrell Hill Road to facilitate conveyance of treated water to the south and southwestern portions of Dallas and its customer cities; and,

**WHEREAS**, the City of Dallas desires to enter into a Project Specific Agreement with Dallas County for the design, right-of-way acquisition and construction of the 96-inch water transmission pipeline in association with Dallas County's paving and drainage project; and,

**WHEREAS**, it is necessary for the City of Dallas to authorize payment to Dallas County for the City's share of right-of-way acquisition and construction costs associated with the 96-inch water transmission pipeline for Phase I of the project along Wintergreen Road from the intersection of Main Street and Wintergreen Road to approximately 1,300 feet east, in an amount not to exceed \$2,120,000.00.

Now, Therefore,

#### BE IT RESOLVED BY THE CITY COUNCIL OF THE CITY OF DALLAS:

**Section 1.** That the City Manager is hereby authorized to enter into a Project Specific Agreement with Dallas County for the design, right-of-way acquisition and construction of a 96-inch water transmission pipeline in association with Dallas County's paving and drainage project on Wintergreen Road from Main Street to Cockrell Hill Road, after it has been approved as to form by the City Attorney.

**Section 2.** That the Chief Financial Officer is hereby authorized to disburse funds in accordance with the terms and conditions of the agreement, in an amount not to exceed \$2,120,000.00, from the Water Capital Improvement Fund as follows:

FUND DEPT UNIT OBJ PRO ENCUMBRANCE VENDOR 3115 DWU PW40 4550 717021 CT-DWU717021CP 014003

Dallas County - (17-021F) - \$1,970,000.00

February 8, 2017

FUND DEPT UNIT OBJ PRO ENCUMBRANCE VENDOR 3115 DWU PW40 4230 717021 CT-DWU717021ACQ 014003

Dallas County - (17-021F) - \$150,000.00

**Section 3.** That in accordance with the provisions of the Project Specific Agreement with Dallas County, the Chief Financial Officer is hereby authorized to deposit any unused Water Capital Improvement funds advanced to Dallas County pertaining to this project as follows:

FUND DEPT UNIT OBJ 0102 DWU CW40 8488

**Section 4.** That this resolution shall take effect immediately from and after its passage in accordance with the provisions of the Charter of the City of Dallas, and it is accordingly so resolved.

#### **AGENDA ITEM #14**

**KEY FOCUS AREA:** Economic Vibrancy

AGENDA DATE: February 8, 2017

COUNCIL DISTRICT(S): All

**DEPARTMENT:** Water Utilities

CMO: Mark McDaniel, 670-3256

MAPSCO: All

#### **SUBJECT**

Authorize a contract with Freese and Nichols, Inc. to provide engineering services for the City of Dallas Comprehensive Wastewater Collection System Assessment Update - Not to exceed \$2,167,680 - Financing: Water Utilities Capital Construction Funds

#### **BACKGROUND**

The City of Dallas Comprehensive Wastewater Collection System Master Plan was originally developed in 1980 and was last updated in 2007. The 2007 update developed a hydraulic model to evaluate system capabilities, identified potential growth and regulatory requirements, and developed a capital improvement plan to sustain wastewater assets and serve the needs of the citizens of Dallas. In order to address the changing characteristics of the City and resulting system requirements, as well as the challenges of aging wastewater infrastructure, the master plan is updated every ten years.

This action will provide engineering services to update the existing hydraulic model based on the latest population projections and flow monitoring data. This action will also evaluate potential State and Federal regulatory requirements that may influence management of the sanitary sewer system; including, the Sanitary Sewer Overflow Initiative (SSOI) and Capacity Management Operations and Maintenance (CMOM) operational regulations. Also included is the development of capital improvement triggers that assign project priorities on both capacity and renewal risk ratings. This project is expected to take approximately 24 months to complete, with portions of the work effort to be delivered earlier to meet City needs and objectives.

#### **ESTIMATED SCHEDULE OF PROJECT**

Begin Study March 2017 Complete Study April 2019

#### PRIOR ACTION/REVIEW (COUNCIL, BOARDS, COMMISSIONS)

Information about this item was provided to the Transportation & Trinity River Project Committee on January 23, 2017.

#### **FISCAL INFORMATION**

\$2,167,680.00 - Water Utilities Capital Construction Funds

#### **M/WBE INFORMATION**

See attached.

## **ETHNIC COMPOSITION**

#### Freese and Nichols, Inc.

Hispanic Female	11	Hispanic Male	25
Black Female	4	Black Male	7
White Female	95	White Male	174
Other Female	9	Other Male	9

#### **OWNER**

#### Freese and Nichols, Inc.

Robert F. Pence, P.E., BCEE, Chairman of the Board

#### **MAP**

Attached

#### **BUSINESS INCLUSION AND DEVELOPMENT PLAN SUMMARY**

PROJECT: Authorize a contract with Freese and Nichols, Inc. to provide engineering services for the City of Dallas Comprehensive Wastewater Collection System Assessment Update - Not to exceed \$2,167,680 - Financing: Water Utilities Capital Construction Funds

Freese and Nichols, Inc. is a local, non-minority firm, has signed the "Business Inclusion & Development" documentation, and proposes to use the following sub-consultants.

PROJECT CATEGORY: Architecture & Engineering

#### LOCAL/NON-LOCAL CONTRACT SUMMARY

	<u>Amount</u>	<u>Percent</u>
Total local contracts	\$1,963,095.00	90.56%
Total non-local contracts	\$204,585.00	9.44%
TOTAL CONTRACT	\$2,167,680.00	100.00%

#### **LOCAL/NON-LOCAL M/WBE PARTICIPATION**

#### **Local Contractors / Sub-Contractors**

<u>Local</u>	<u>Certification</u>	<u>Amount</u>	<u>Percent</u>
Arredondo, Zepeda & Brunz, LLC Engineering Solutions & Technology	HMDB34314Y0617 IMDB51556Y0317	\$54,100.00 \$297,800.00	2.76% 15.17%
Total Minority - Local		\$351,900.00	17.93%

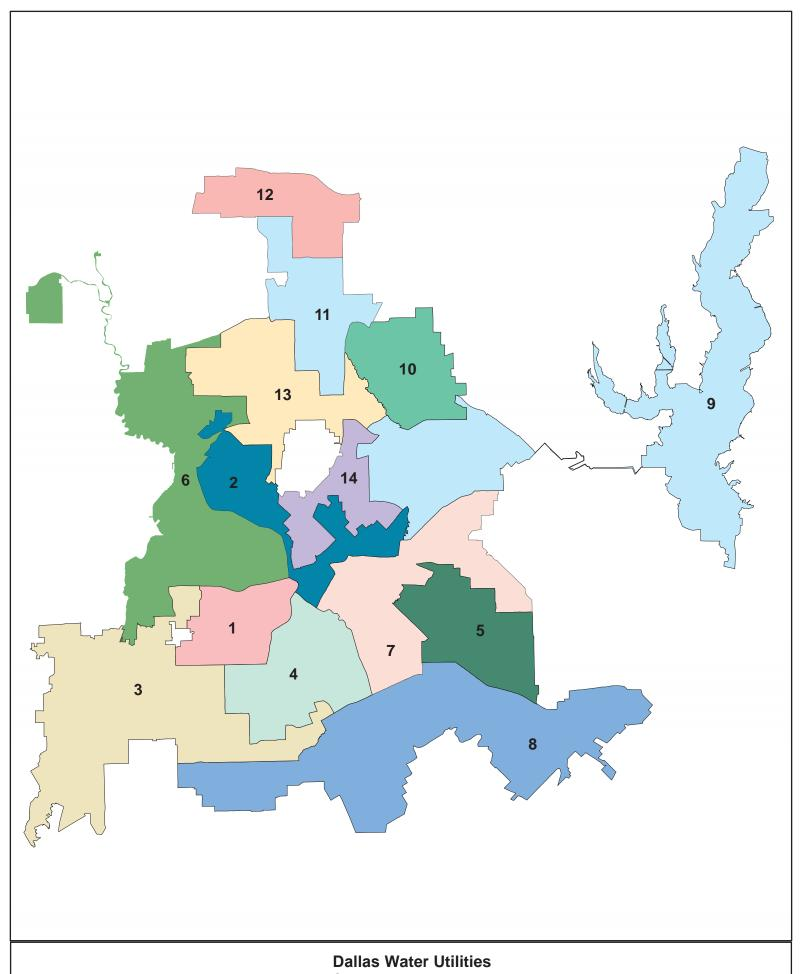
#### **Non-Local Contractors / Sub-Contractors**

Non-local	<u>Certification</u>	<u>Amount</u>	<u>Percent</u>
Multatech	HMDB20622Y0716	\$153,585.00	75.07%
John Sons Press	HMDB85688Y0117	\$51,000.00	24.93%
Total Minority - Non-local		\$204.585.00	100.00%

## BUSINESS INCLUSION AND DEVELOPMENT PLAN SUMMARY Page 2

#### **TOTAL M/WBE CONTRACT PARTICIPATION**

	<u>Local</u>	<b>Percent</b>	Local & Non-Local	<u>Percent</u>
African American	\$0.00	0.00%	\$0.00	0.00%
Hispanic American	\$54,100.00	2.76%	\$258,685.00	11.93%
Asian American	\$297,800.00	15.17%	\$297,800.00	13.74%
Native American	\$0.00	0.00%	\$0.00	0.00%
WBE	\$0.00	0.00%	\$0.00	0.00%
Total	\$351,900.00	17.93%	\$556,485.00	25.67%



Dallas Water Utilities Contract No. 15-058E Comprehensive Wastewater Collection System Assessment Update WHEREAS, Dallas Water Utilities has developed a long-range plan to improve the wastewater collection system within its service area; and,

**WHEREAS**, engineering services are necessary to provide a comprehensive wastewater collection system assessment update that includes a strategic plan and long-range goals needed to maintain and improve the highest quality wastewater service to the citizens of Dallas and its customer cities; and,

**WHEREAS,** Freese and Nichols, Inc., 2711 North Haskell Avenue, Suite 3300, Dallas Texas 75204, has submitted an acceptable proposal to provide these engineering services.

Now, Therefore,

#### BE IT RESOLVED BY THE CITY COUNCIL OF THE CITY OF DALLAS:

**Section 1.** That the proposal submitted by Freese and Nichols, Inc. in the amount of \$2,167,680.00 be approved and the consultant be authorized to perform the required engineering services.

**Section 2.** That the City Manager is hereby authorized to enter into a contract with Freese and Nichols, Inc. in the amount of \$2,167,680.00, to provide a Comprehensive Wastewater Collection System Assessment Update after approval as to form by the City Attorney.

**Section 3.** That the Chief Financial Officer is hereby authorized to disburse funds in an amount not to exceed \$2,167,680.00 from the Wastewater Construction Fund as follows:

<u>FUND DEPT UNIT OBJ PRO ENCUMBRANCE VENDOR</u> 0103 DWU CS01 3070 715058 CT-DWU715058EN 347200

Freese and Nichols, Inc. - (Contract No. 15-058E) - \$2,167,680.00

**Section 4.** That this resolution shall take effect immediately from and after its passage in accordance with the provisions of the Charter of the City of Dallas, and it is accordingly so resolved.

#### **AGENDA ITEM #15**

**KEY FOCUS AREA:** Economic Vibrancy

AGENDA DATE: February 8, 2017

**COUNCIL DISTRICT(S):** 6, Outside City Limits

**DEPARTMENT:** Water Utilities

CMO: Mark McDaniel, 670-3256

**MAPSCO:** 11A R 11B S 33 B

#### **SUBJECT**

Authorize a contract for the construction of improvements to water meter vaults at three locations (list attached) - Oscar Renda Contracting, Inc., lowest responsible bidder of four - Not to exceed \$4,000,000 - Financing: Water Utilities Capital Construction Funds

#### **BACKGROUND**

Dallas Water Utilities (DWU) owns and operates numerous pieces of operational equipment critical to the distribution and metering of water. A condition assessment of various DWU owned meter vaults throughout the city was performed to identify and prioritize improvements to extend their service life, reduce operational and maintenance costs and improve worker safety. These underground vaults range in size from 100 to 600 square feet with a depth ranging from 10-15 feet. They also contain valves, meters, and monitoring equipment necessary to deliver water to the citizens of Dallas and wholesale customers.

This action includes of improvements to the Jamison meter vault. A new meter vault will replace an existing meter vault that was originally installed in 1955 and needs to be replaced due to its age and deteriorated condition. This action also includes structural, mechanical and electrical improvements to the primary and bypass water meter vaults at the Hackberry Pump Station, which were constructed in 1975. These improvements are needed to better monitor, measure and control the water delivered to the City of Irving and reduce maintenance costs.

This action also includes the construction of a new water meter vault adjacent to Cypress Waters Pump Station which serves the far northwest part of Dallas. The new meter vault will allow Dallas Water Utilities to better monitor, measure and control water volume and quality delivered to the citizens of far northwest Dallas.

## **BACKGROUND** (Continued)

Oscar Renda Contracting, Inc. completed contractual activities in the past three years:

	<u>STS</u>	<u>DWU</u>	<u>PKR</u>
Projects Completed	0	4	0
Change Orders	0	5	0
Projects Requiring Liquidated Damages	0	0	0
Projects Completed by Bonding Company	0	0	0

#### **ESTIMATED SCHEDULE OF PROJECT**

Began Design January 2016
Completed Design July 2016
Begin Construction March 2017
Complete Construction November 2017

#### PRIOR ACTION/REVIEW (COUNCIL, BOARDS, COMMISSIONS)

Authorized a professional services contract with Parsons Environment & Infrastructure Group Inc. to provide engineering services for the rehabilitation of the Jamison Meter Vault and the Irving North Meter Vault, and the design of a new interconnection facility between the Dallas and Irving water systems on October 28, 2015, by Resolution No. 15-1980.

Information about this item was provided to the Transportation & Trinity River Project Committee on January 23, 2017.

#### FISCAL INFORMATION

\$4,000,000.00 - Water Utilities Capital Construction Funds

Design \$ 803,500.00 Construction (this action) \$4,000,000.00

Total Project Cost \$4,803,500.00

## **FISCAL INFORMATION** (Continued)

Council <u>District</u>	<u>Amount</u>	
6 Outside City Limits	\$3,150,000.00 \$ 850,000.00	
Total	\$4,000,000.00	

## **M/WBE INFORMATION**

See attached.

## **ETHNIC COMPOSITION**

## Oscar Renda Contracting, Inc.

Hispanic Female	3	Hispanic Male	460
Black Female	1	Black Male	27
White Female	11	White Male	170
Other Female	0	Other Male	2

## **BID INFORMATION**

The following bids with quotes were opened on October 14, 2016:

<sup>\*</sup>Denotes successful bidder

<u>Bidders</u>	<b>Bid Amount</b>
*Oscar Renda Contracting, Inc. 608 Henrietta Creek Road Roanoke, Texas 76262	\$4,000,000.00
Felix Construction Company	\$4,083,388.00
North Texas Contracting, Inc.	\$4,487,665.00
Ark Contracting Services, LLC	\$5,190,000.00

## <u>OWNER</u>

## Oscar Renda Contracting, Inc.

Frank Renda, President

## **MAPS**

Attached

## **Water Meter Vault Improvements**

Facility Name	<u>Council District</u>
Cypress Waters Meter Vault	6
Jamison Meter Vault	6
Hackberry Pump Station	Outside City Limits

#### **BUSINESS INCLUSION AND DEVELOPMENT PLAN SUMMARY**

PROJECT: Authorize a contract for the construction of improvements to water meter vaults at three locations (list attached) - Oscar Renda Contracting, Inc., lowest responsible bidder of four - Not to exceed \$4,000,000 - Financing: Water Utilities Capital Construction Funds

Oscar Renda Contracting, Inc. is a non-local, non-minority firm, has signed the "Business Inclusion & Development" documentation, and proposes to use the following sub-contractors.

PROJECT CATEGORY: Construction

\_\_\_\_\_\_

#### **LOCAL/NON-LOCAL CONTRACT SUMMARY**

	<u>Amount</u>	<u>Percent</u>
Total local contracts	\$0.00	0.00%
Total non-local contracts	\$4,000,000.00	100.00%
TOTAL CONTRACT	\$4,000,000.00	100.00%

#### **LOCAL/NON-LOCAL M/WBE PARTICIPATION**

#### **Local Contractors / Sub-Contractors**

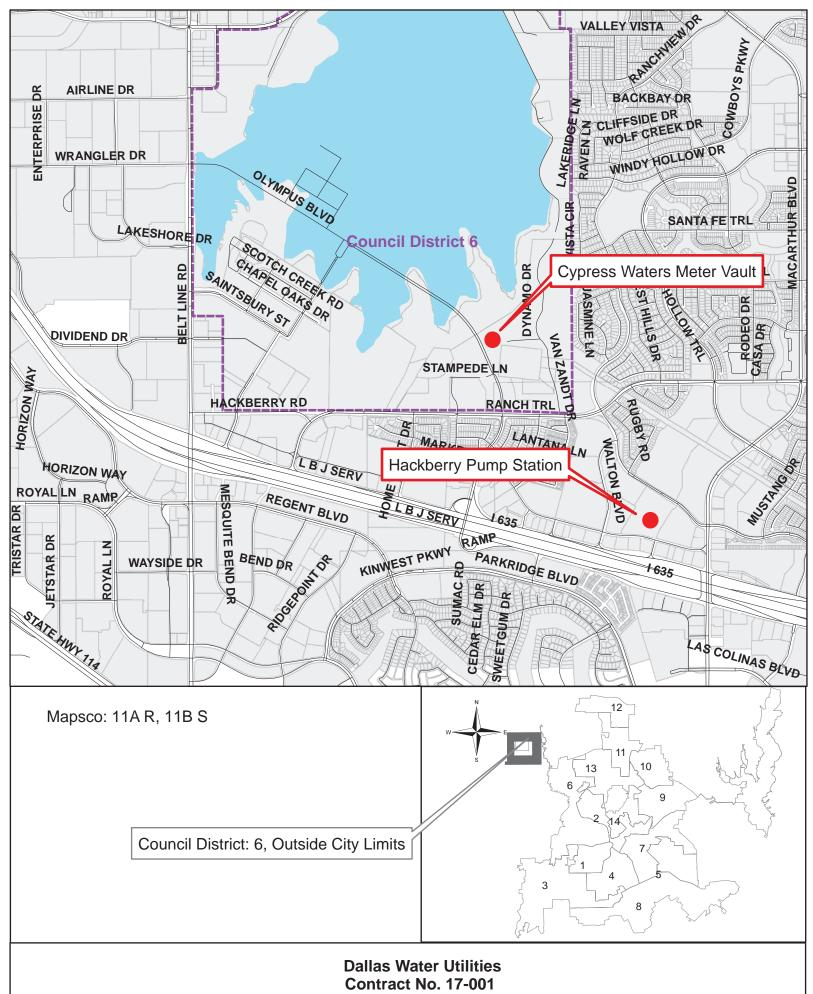
None

#### Non-Local Contractors / Sub-Contractors

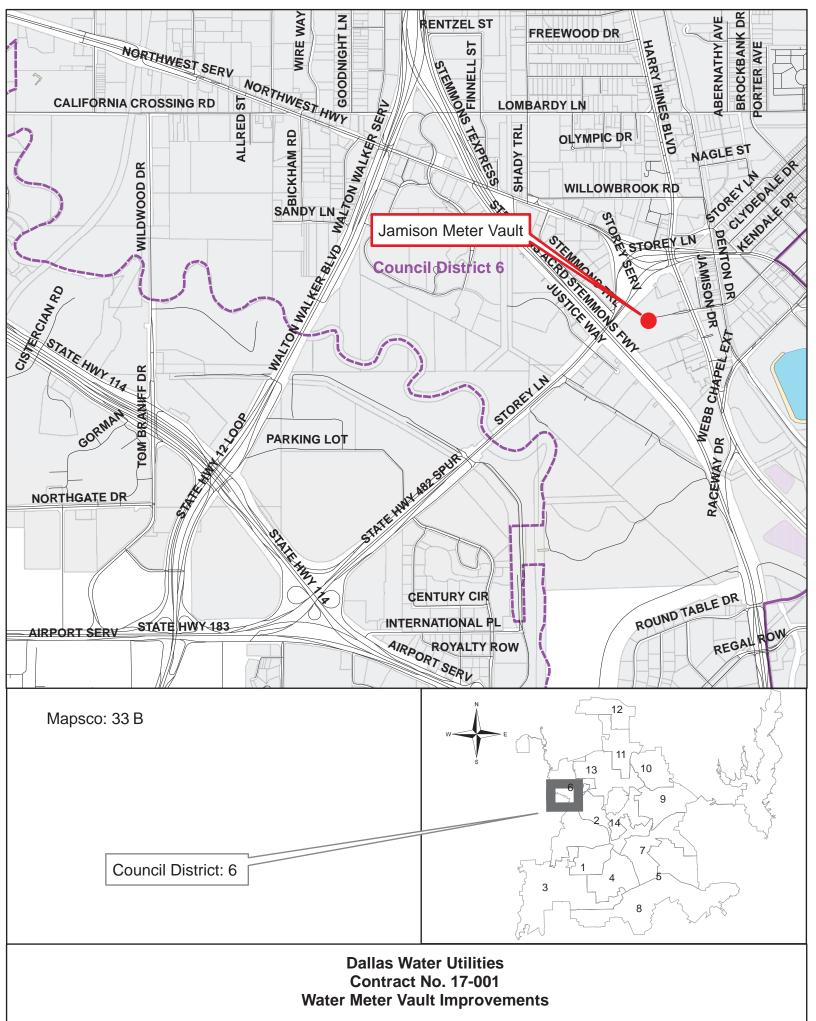
Non-local	Certification	<u>Amount</u>	<b>Percent</b>
Partnering for Success, Inc.	HFMB42467Y0618	\$2,000.00	0.05%
Luis Moreno Trucking	HMDB33385Y0117	\$5,000.00	0.13%
LKT & Associates, LLC	WFDB02060Y1017	\$620,000.00	15.50%
Ricochet Fuel	WFWB63913Y0117	\$100,000.00	2.50%
A.N.A. Consultants, LLC	WFDB96312Y0617	\$2,500.00	0.06%
Total Minority - Non-local		\$729,500.00	18.24%

#### TOTAL M/WBE CONTRACT PARTICIPATION

	<u>Local</u>	<u>Percent</u>	Local & Non-Local	Percent
African American	\$0.00	0.00%	\$0.00	0.00%
Hispanic American	\$0.00	0.00%	\$7,000.00	0.18%
Asian American	\$0.00	0.00%	\$0.00	0.00%
Native American	\$0.00	0.00%	\$0.00	0.00%
WBE	\$0.00	0.00%	\$722,500.00	18.06%
Total	\$0.00	0.00%	\$729,500.00	18.24%



**Water Meter Vault Improvements** 



February 8, 2017

**WHEREAS,** bids were received on October 14, 2016 for the construction of improvements to water meter vaults at three locations, Contract No. 17-001, listed as follows:

<u>BIDDERS</u>	BID AMOUNT
Oscar Renda Contracting, Inc.	\$4,000,000.00
Felix Construction Company	\$4,083,388.00
North Texas Contracting, Inc.	\$4,487,665.00
Ark Contracting Services, LLC	\$5,190,000.00

**WHEREAS,** the bid submitted by Oscar Renda Contracting, Inc., 608 Henrietta Creek Road, Roanoke, Texas 76262, in the amount of \$4,000,000.00, is the lowest and best of all bids received.

Now, Therefore,

#### BE IT RESOLVED BY THE CITY COUNCIL OF THE CITY OF DALLAS:

**Section 1.** That the bid submitted by Oscar Renda Contracting, Inc., in the amount of \$4,000,000.00, for doing the work covered by the plans, specifications, and contract documents, Contract No. 17-001, be accepted.

**Section 2.** That the City Manager is hereby authorized to execute a contract with Oscar Renda Contracting, Inc. in the amount of \$4,000,000.00, for the construction of improvements to water meter vaults at three locations, after approval as to form by the City Attorney.

**Section 3.** That the Chief Financial Officer is hereby authorized to disburse funds in an amount not to exceed \$4,000,000.00 from the Water Construction Fund as follows:

FUND DEPT UNIT OBJ PRO ENCUMBRANCE VENDOR 0102 DWU CW43 4550 717001 CT-DWU717001CP 244607

Oscar Renda Contracting, Inc. - (Contract No. 17-001) - \$4,000,000.00

**Section 4.** That this resolution shall take effect immediately from and after its passage in accordance with the provisions of the Charter of the City of Dallas, and it is accordingly so resolved.

#### **AGENDA ITEM #16**

**KEY FOCUS AREA:** Economic Vibrancy

AGENDA DATE: February 8, 2017

**COUNCIL DISTRICT(S):** 1, 2, 4, 5, 6, 7, 8, 9, 10, 13, 14, Outside City Limits

**DEPARTMENT:** Water Utilities

Mobility and Street Services

CMO: Mark McDaniel, 670-3256

Jill A. Jordan, P.E., 670-5299

MAPSCO: Various

#### **SUBJECT**

Authorize a contract for the installation of water and wastewater mains at 31 locations (list attached) - Ark Contracting Services, LLC, lowest responsible bidder of four - Not to exceed \$13,377,380 - Financing: Street and Alley Improvement Funds (\$673,745) and Water Utilities Capital Improvement Funds (\$12,703,635)

#### **BACKGROUND**

This action consists of the replacement and rehabilitation of approximately 42,288 feet of water and wastewater mains. This includes the installation of approximately 650 feet of 6-inch, 15,790 feet of 8-inch, 6,550 feet of 12-inch, and 370 feet of 72-inch water mains, and the installation of approximately 60 feet of 6-inch, 12,198 feet of 8-inch, 830 feet of 10-inch, 2,950 feet of 12-inch, 1,460 feet of 16-inch, and 1,430 feet of 21-inch wastewater mains.

The existing water and wastewater mains were built between 1907 and 1983. These mains are contributing to an increase in maintenance costs, as well as service interruptions. The installation of the proposed segments will improve the capacity of the water and wastewater systems and reduce maintenance costs.

Mobility and Street Services and Dallas Water Utilities have partnered together on this project to provide additional paving at several locations where street conditions warrant complete street replacement in lieu of paving replacement for just the water and wastewater improvements. This additional paving will provide a more suitable riding surface and better quality product at the completion of the project.

Ark Contracting Services, LLC has no completed contractual activities with City of Dallas in the past three years.

#### **ESTIMATED SCHEDULE OF PROJECT**

Began Design May 2005
Completed Design August 2016
Begin Construction March 2017
Complete Construction March 2019

#### PRIOR ACTION/REVIEW (COUNCIL, BOARDS, COMMISSIONS)

Authorized a professional services contract with Lopez Garcia Group to provide engineering services for the design to replace and rehabilitate wastewater mains and the associated water mains in various locations and a study of the receiving interceptor alignment to determine the constructability of the wastewater mains on April 13, 2005, by Resolution No. 05-1109.

Authorized a professional services contract with APM & Associates, Inc. to provide engineering design services for the renewal of water and wastewater mains at 70 locations on September 9, 2009, by Resolution No. 09-2228.

Authorized an engineering services contract with Lockwood, Andrews & Newman, Inc. to provide engineering design services for the replacement and rehabilitation of water and wastewater mains at 34 locations on December 10, 2014, by Resolution No. 14-2127.

Information about this item was provided to the Transportation & Trinity River Project Committee on January 23, 2017.

#### FISCAL INFORMATION

\$673,745.00 - Street and Alley Improvement Funds \$12,703,635.00 - Water Utilities Capital Improvement Funds

Design \$ 1,739,060.00 Construction (this action) \$ 13,377,380.00

Total Project Cost \$15,116,440.00

## **FISCAL INFORMATION** (Continued)

Council <u>District</u>	<u>Amount</u>
1	\$ 2,034,065.00
2	\$ 961,673.00
4	\$ 1,183,110.00
5	\$ 1,842,680.00
6	\$ 1,061,320.00
7	\$ 727,582.00
8	\$ 974,327.00
9	\$ 1,920,183.00
10	\$ 63,268.00
13	\$ 1,369,119.00
14	\$ 1,123,007.00
Outside City Limits	<u>\$ 117,046.00</u>
Total	\$13,377,380.00

## **M/WBE INFORMATION**

See attached.

## **ETHNIC COMPOSITION**

## Ark Contracting Services, LLC

Hispanic Female	0	Hispanic Male	131
Black Female	0	Black Male	0
White Female	5	White Male	21
Other Female	0	Other Male	0

## **BID INFORMATION**

The following bids with quotes were opened on November 18, 2016:

\*Denotes successful bidder

<u>Bidders</u>	<b>Bid Amount</b>
*Ark Contracting Services, LLC 420 South Dick Price Road Kennedale, Texas 76060	\$13,377,380.00
SYB Construction Co., Inc. John Burns Construction Company of Texas, Inc. Omega Contracting, Inc.	\$14,485,185.50 \$14,498,745.00 \$14,778,656.00

## <u>OWNER</u>

## **Ark Contracting Services, LLC**

Michael Calvert, Owner

## **MAPS**

Attached

#### Installation of Water and Wastewater Mains

#### District 1

\*Burlington Boulevard from Chalmers Street to Zeb Street
\*Granger Street from Brookhaven Drive to Goyens Drive
Rio Vista Court from Rio Vista Drive to end
Rio Vista Drive from Stemmons Avenue to Handley Drive
Zang Boulevard from Page Avenue north

#### **District 2**

Collier Street from Ring Street northeast

\*\*Corinth Street from Good Latimer Expressway to Bourbon Street
Hay Street and Ring Street from Collier Street north
McKee Street from Wall Street to Akard Street

#### District 4

Avenue L from 11th Street to Childs Street
\*Garrison Street from Exeter Avenue to Wilhurt Avenue
\*Modree Avenue from Bonnie View Road to Haas Drive

#### **District 5**

\*Milverton Drive from Greendale Drive to Holcomb Road

#### **District 6**

Pluto Street from Singleton Boulevard to Schofield Drive

#### District 7

Cypress Avenue from Scyene Road to Briggs Street
\*\*Michael Lane from Oates Drive to Klondike Drive

#### **District 8**

\*Clearwood Drive from Polk Street to Racine Drive

<sup>\*\*(</sup>Corinth Street from Good Latimer Expressway to Bourbon Street)
(See District 2)

## Installation of Water and Wastewater Mains Page 2

#### District 9

Alley between Highwood Drive and Materhorn Drive from Shiloh Road to Materhorn Drive

Blue Valley Lane from Lakefair Circle west

- \*Wakefield Circle from Wakefield Street to end
- \*Watterson Drive from Delford Circle to Barnes Bridge Road
- \*\*(Michael Lane from Oates Drive to Klondike Drive)
  (See District 7)

#### District 10

Liptonshire Drive at Liptonshire cul-de-sac

#### District 13

- \*Bowman Boulevard from Rickshaw Drive to Walnut Hill Lane
- \*Preston Park Drive from Stanford Avenue to Lovers Lane
- \*Rickshaw Drive from Bowman Boulevard to Glenrio Lane Townsend Drive from Cox Lane to Vinecrest Drive

Walnut Hill Lane from Bowman Boulevard west

## District 14

- \*Arrowhead Drive from Stonebridge Drive northwest
- \*Homer Street from alley north of Miller Avenue south
- \*Jackson Street from Houston Street to Austin Street

#### **Outside City Limits**

County Road 322 (future FM 3486)

<sup>\*</sup>Includes funding participation from Mobility and Street Services

<sup>\*\*</sup>Project limits in more than one Council District

#### **BUSINESS INCLUSION AND DEVELOPMENT PLAN SUMMARY**

PROJECT: Authorize a contract for the installation of water and wastewater mains at 31 locations (list attached) - Ark Contracting Services, LLC, lowest responsible bidder of four - Not to exceed \$13,377,380 - Financing: Street and Alley Improvement Funds (\$673,745) and Water Utilities Capital Improvement Funds (\$12,703,635)

Ark Contracting Services, LLC is a non-local, non-minority firm, has signed the "Business Inclusion & Development" documentation, and proposes to use the following sub-contractors.

PROJECT CATEGORY: Construction

\_\_\_\_\_\_

#### LOCAL/NON-LOCAL CONTRACT SUMMARY

	<u>Amount</u>	<u>Percent</u>
Total local contracts	\$2,990,000.00	22.35%
Total non-local contracts	\$10,387,380.00	77.65%
TOTAL CONTRACT	\$13,377,380.00	100.00%

#### **LOCAL/NON-LOCAL M/WBE PARTICIPATION**

#### **Local Contractors / Sub-Contractors**

Local	<u>Certification</u>	<u>Amount</u>	<u>Percent</u>
Reyes Group, Ltd	HMMB45079Y0818	\$550,000.00	18.39%
J & A Trucking, LLC	HMMB64410N0317	\$200,000.00	6.69%
LKT & Associates, LLC	WFDB02060Y1017	\$1,700,000.00	56.86%
Magnum Manhole & Underground Co.	WFDB06880Y0617	\$45,000.00	1.51%
Total Minority - Local		\$2,495,000.00	83.44%

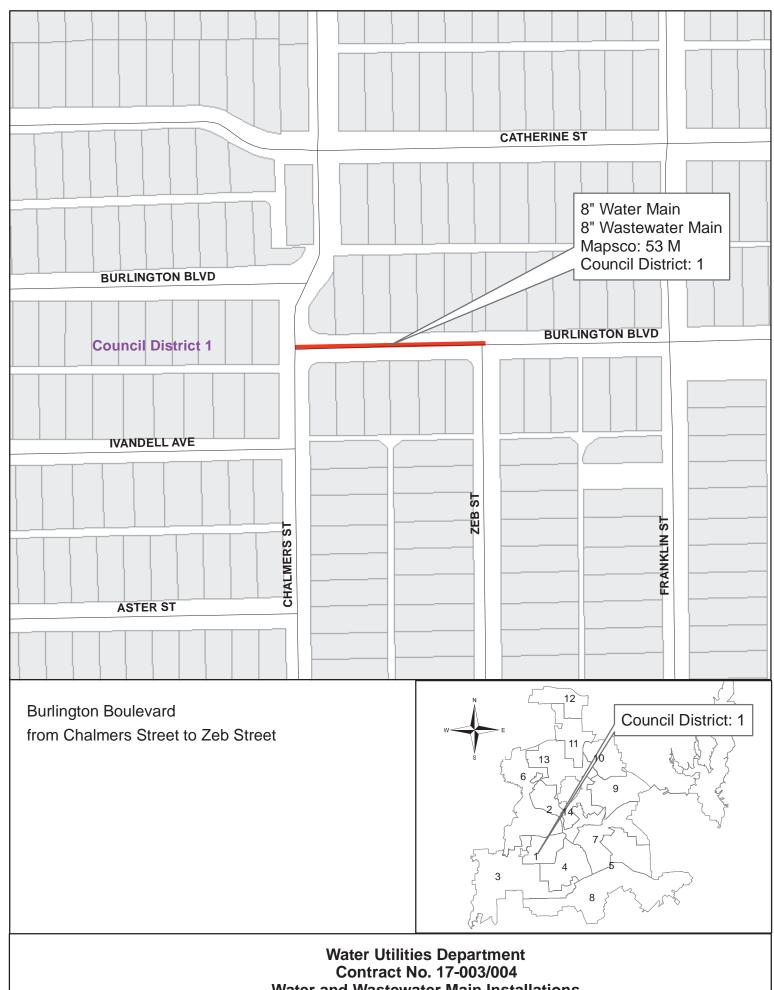
#### **Non-Local Contractors / Sub-Contractors**

Non-local	<u>Certification</u>	<u>Amount</u>	<u>Percent</u>
Partnering For Success, Inc.	HFMB42467Y0618	\$6,500.00	0.06%
Cowtown Redi-Mix, Inc.	WFWB06682Y0916	\$1,050,000.00	10.11%
Buyers Barricades, Inc.	WFDB52135Y0617	\$49,000.00	0.47%
A.N.A. Consultants, LLC	WFDB96312Y0617	\$44,000.00	0.42%
Brock Environmental Services, LLC	WFWB96114Y1118	\$8,200.00	0.08%
Total Minority - Non-local		\$1,157,700.00	11.15%

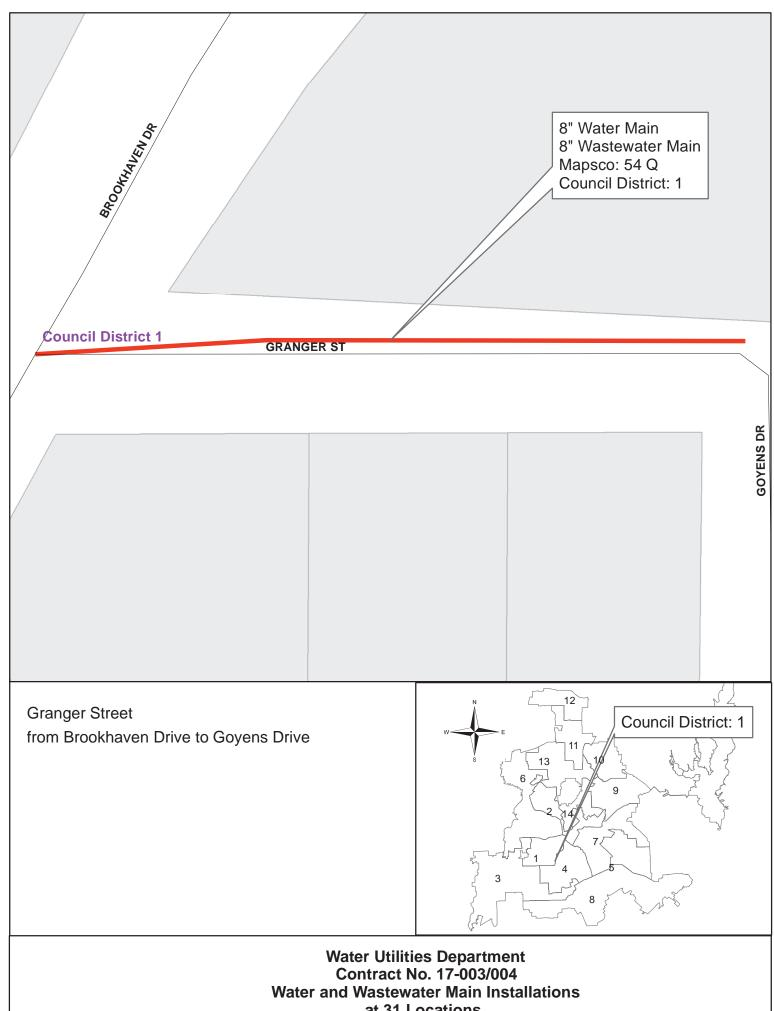
# BUSINESS INCLUSION AND DEVELOPMENT PLAN SUMMARY Page 2

## **TOTAL M/WBE CONTRACT PARTICIPATION**

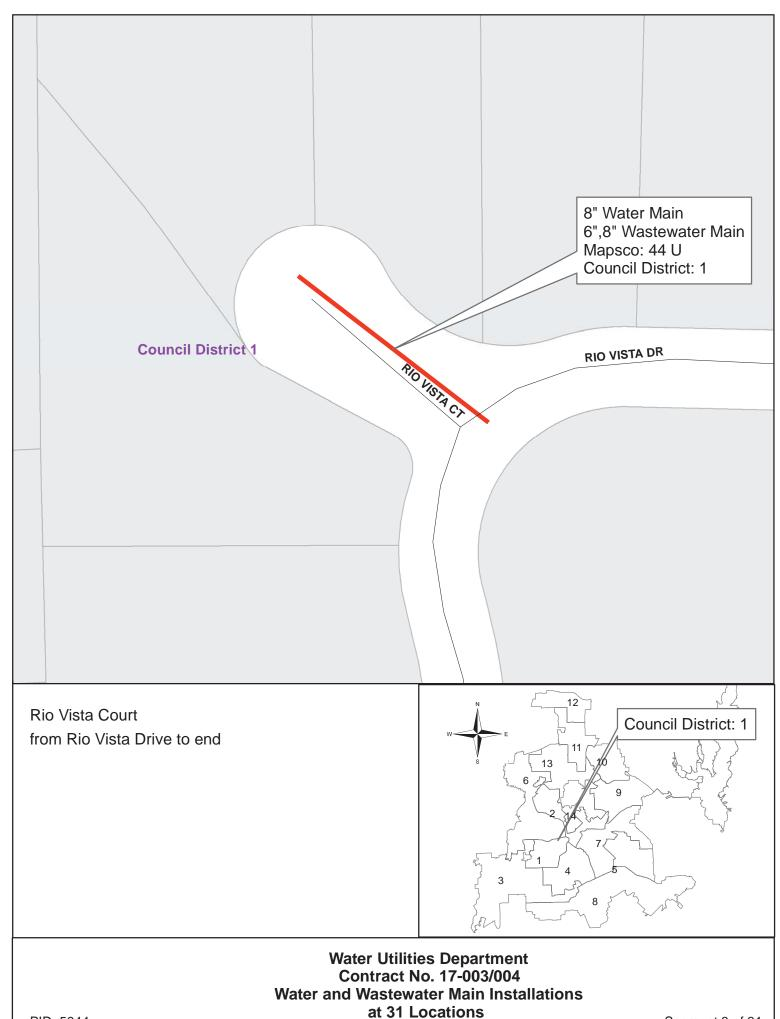
	<u>Local</u>	Percent	<b>Local &amp; Non-Local</b>	Percent
African American	\$0.00	0.00%	\$0.00	0.00%
Hispanic American	\$750,000.00	25.08%	\$756,500.00	5.66%
Asian American	\$0.00	0.00%	\$0.00	0.00%
Native American	\$0.00	0.00%	\$0.00	0.00%
WBE	\$1,745,000.00	58.36%	\$2,896,200.00	21.65%
Total	\$2,495,000.00	83.44%	\$3.652.700.00	27.31%

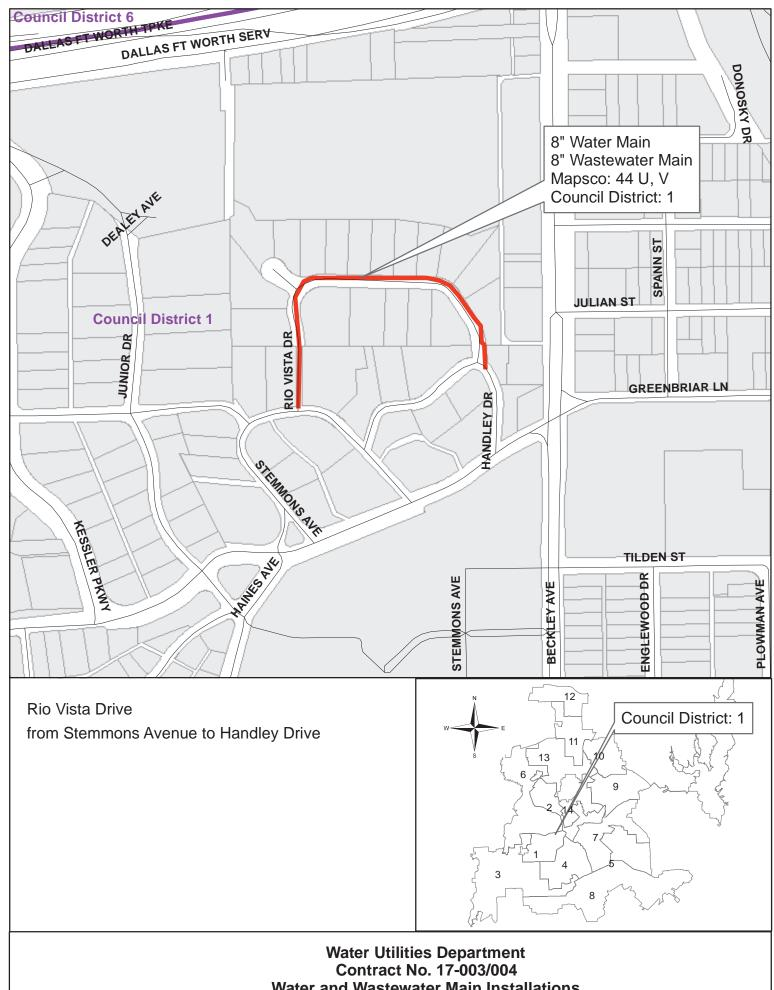


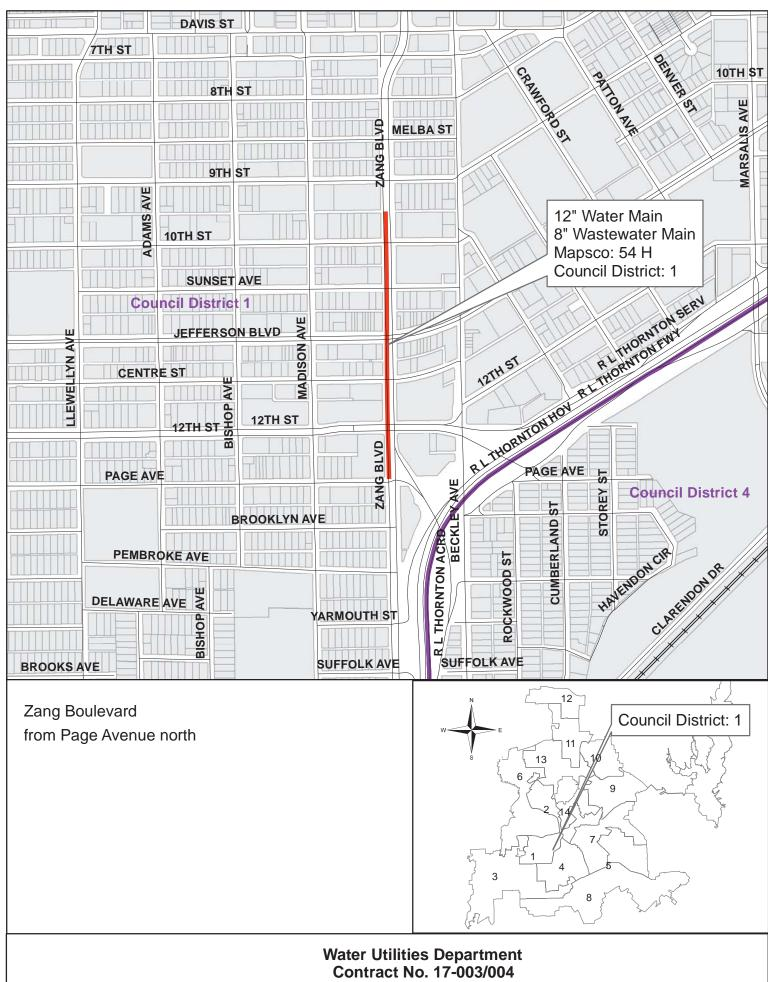
**Water and Wastewater Main Installations** at 31 Locations

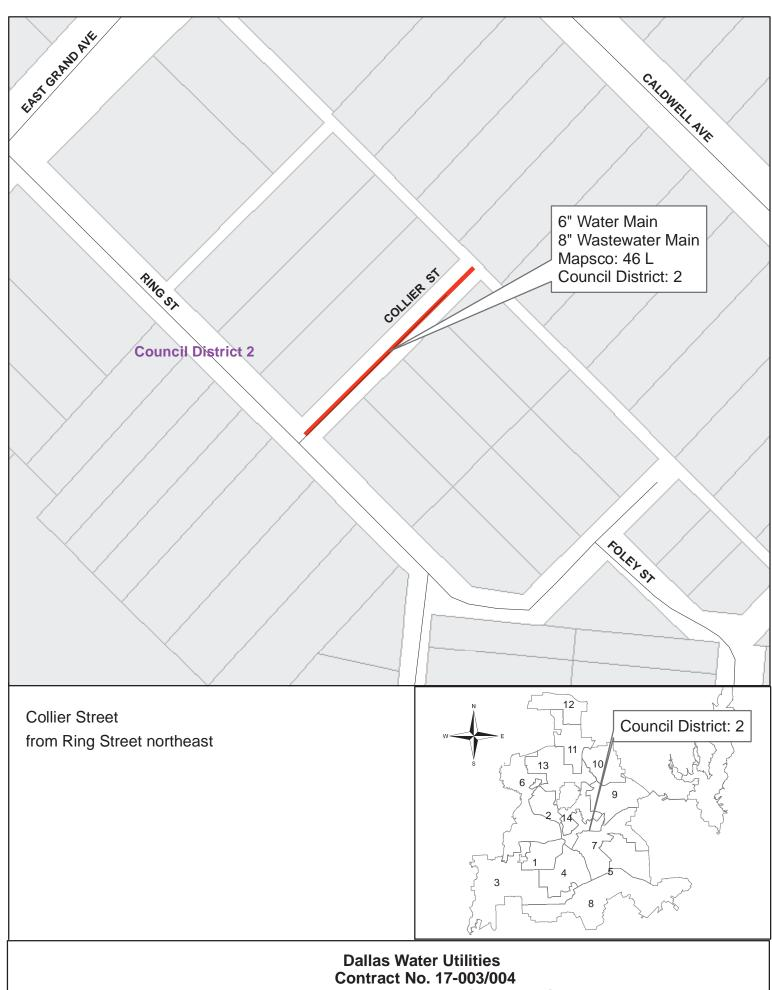


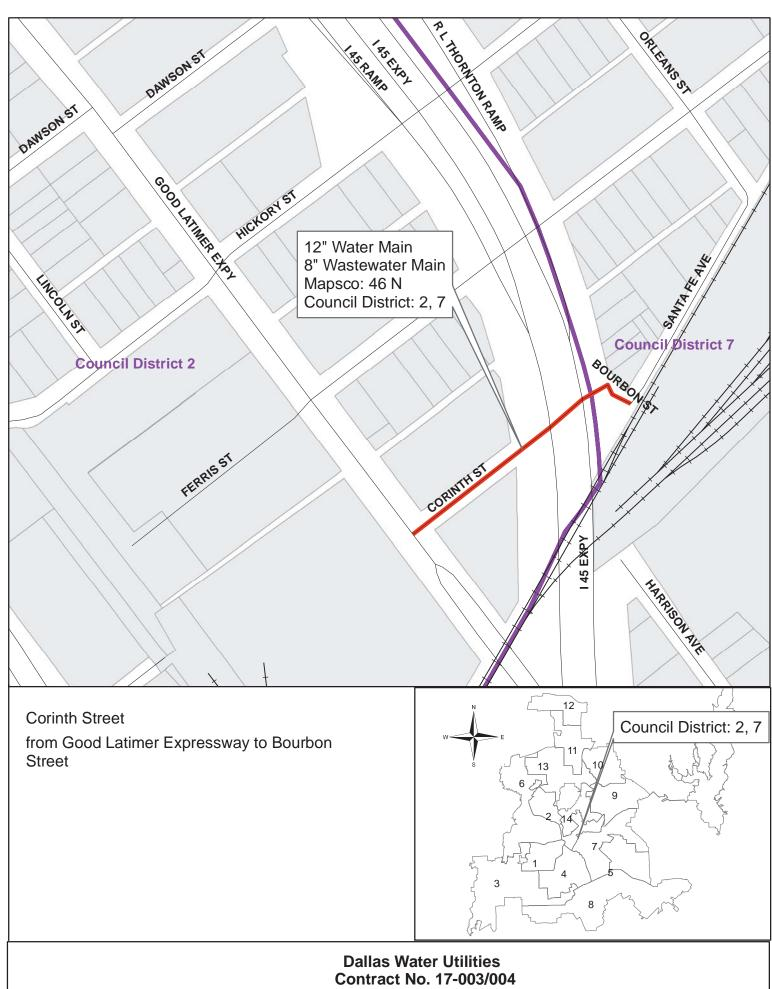
at 31 Locations

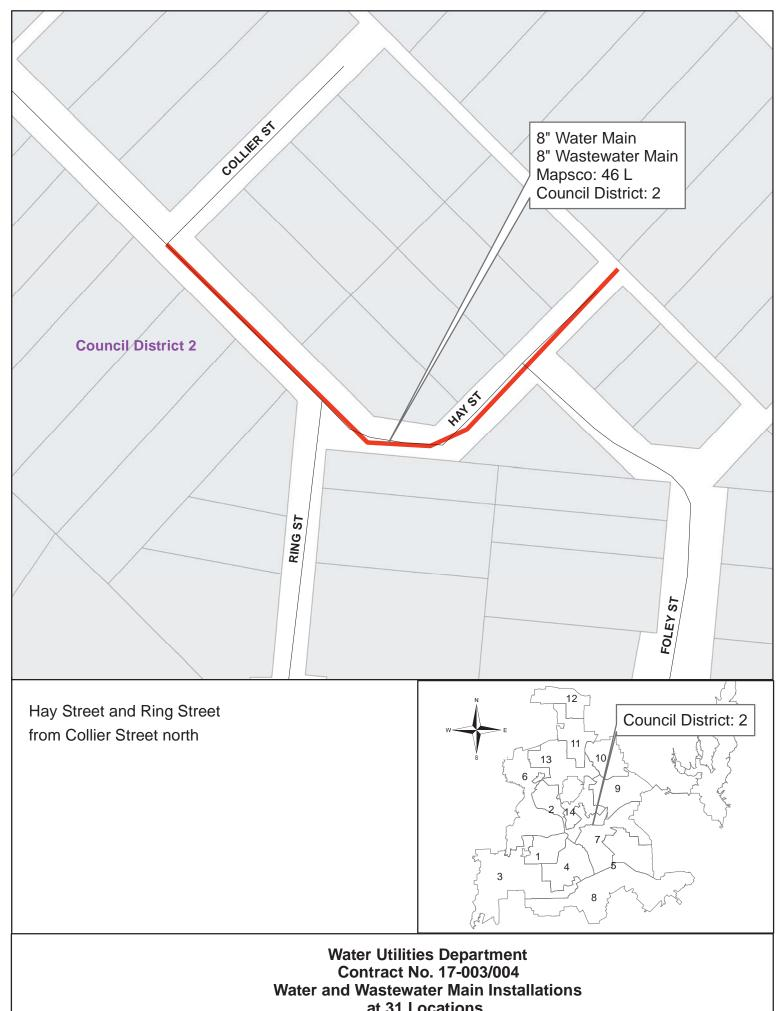






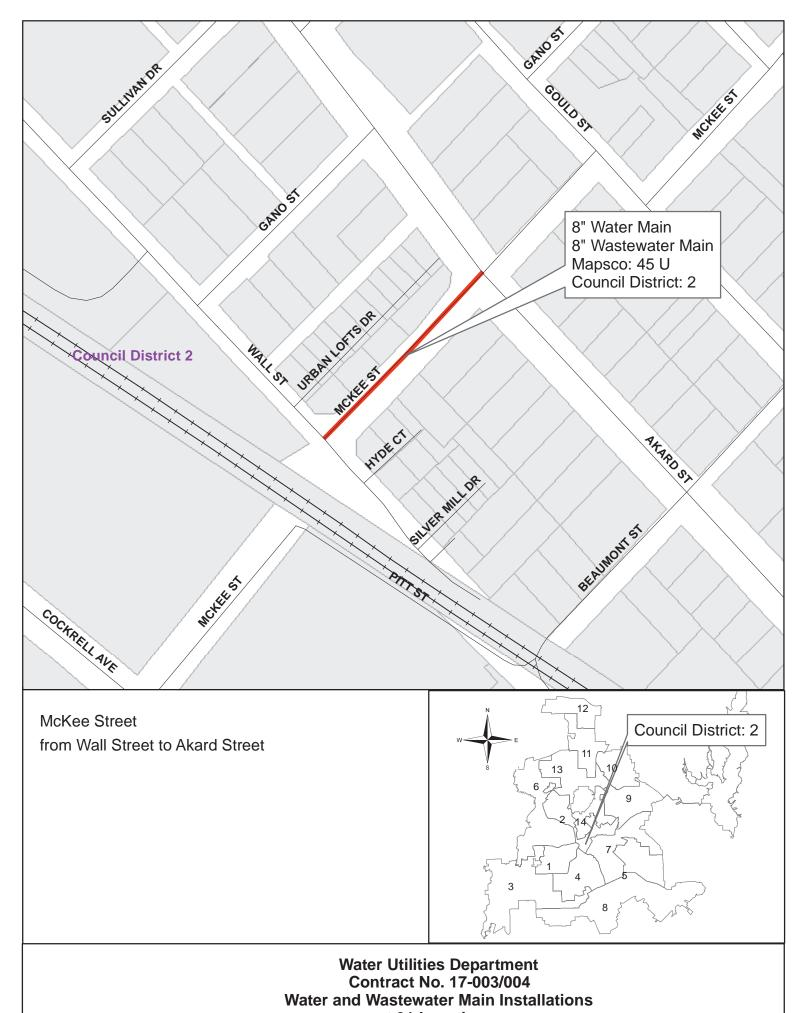




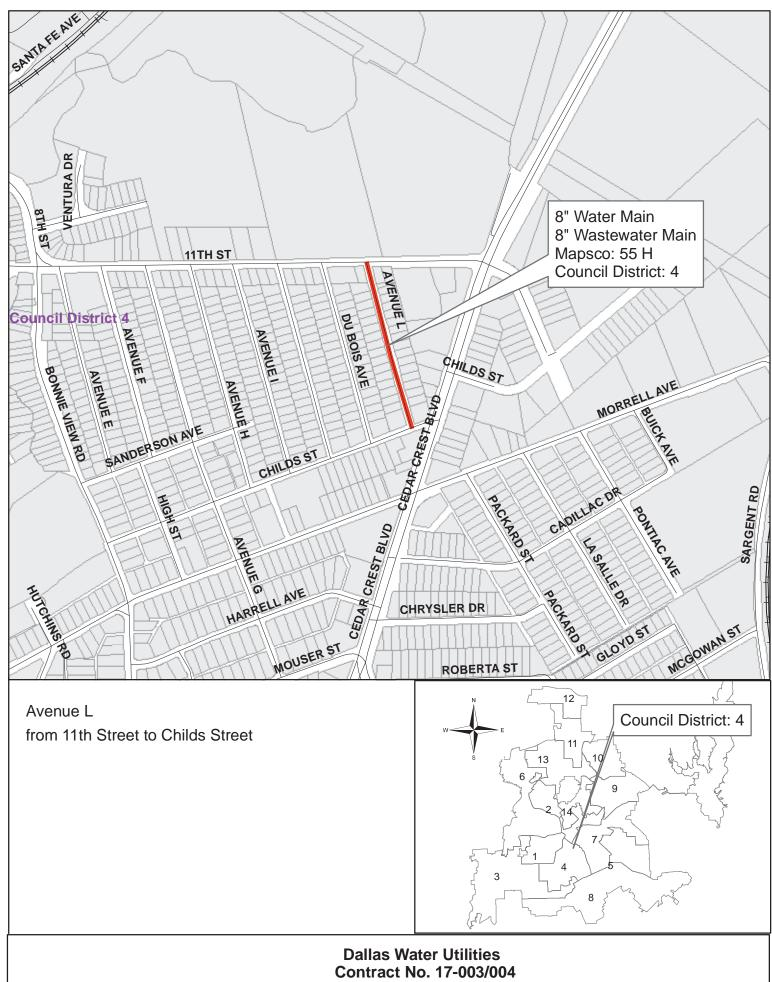


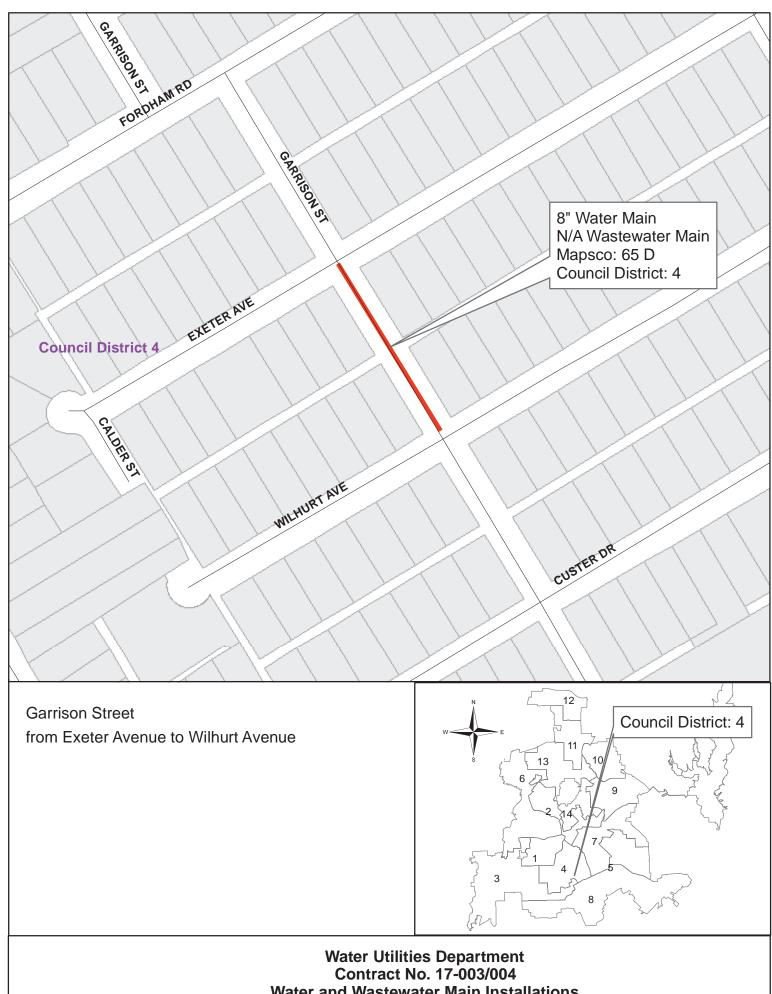
at 31 Locations PID: 4273

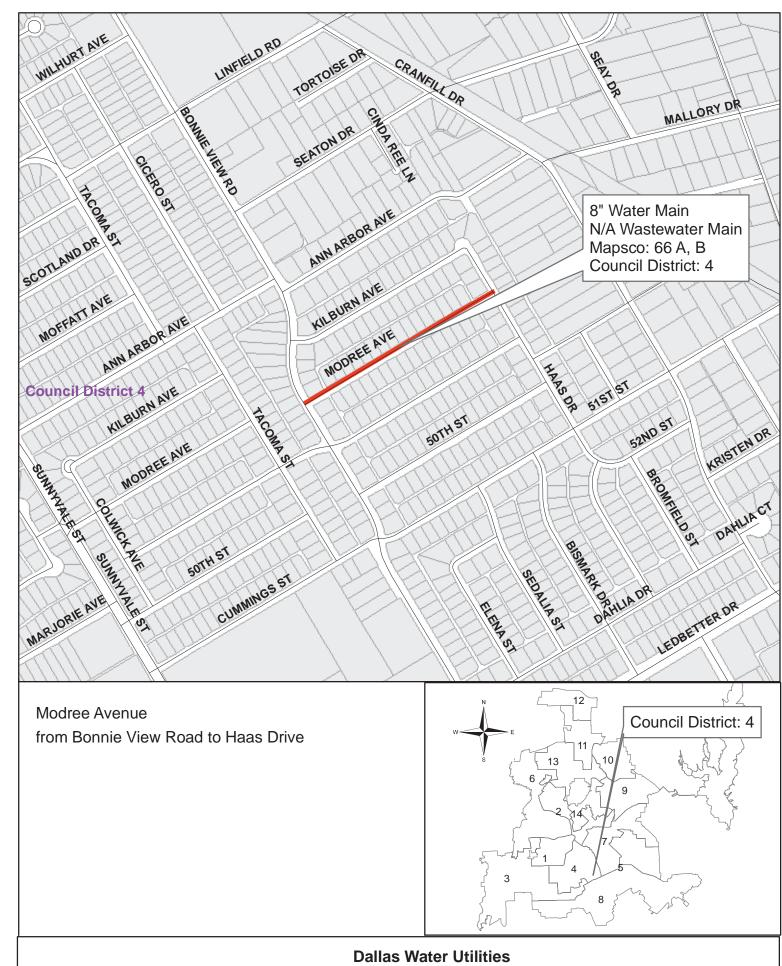
Segment 8 of 31



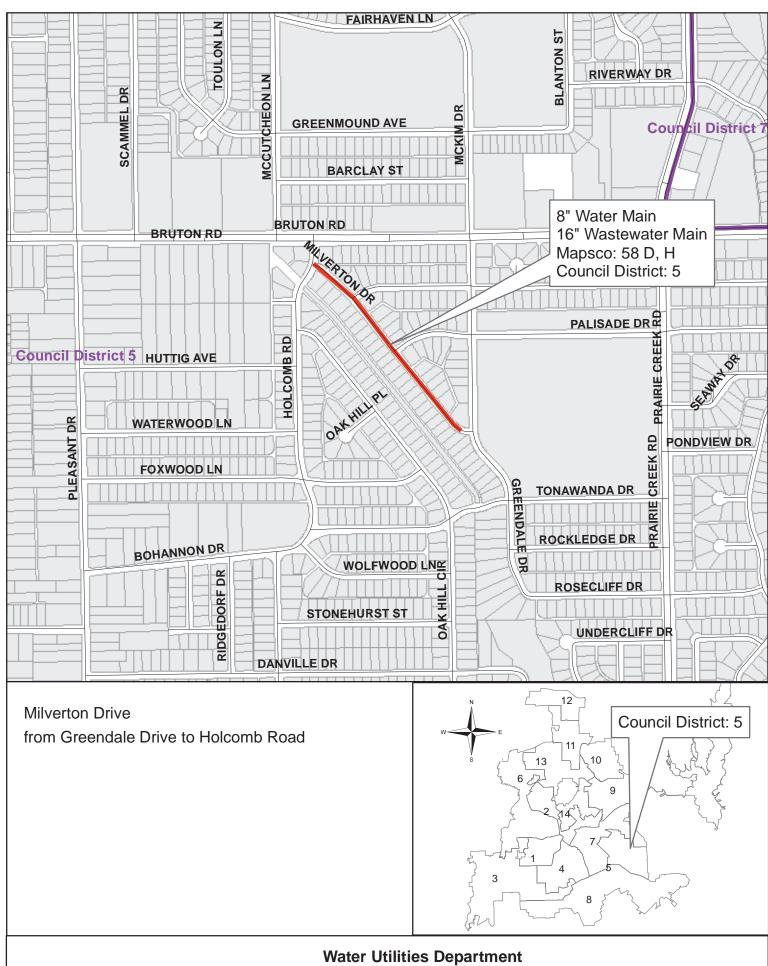
PID: 3167 at 31 Locations Segment 9 of 31



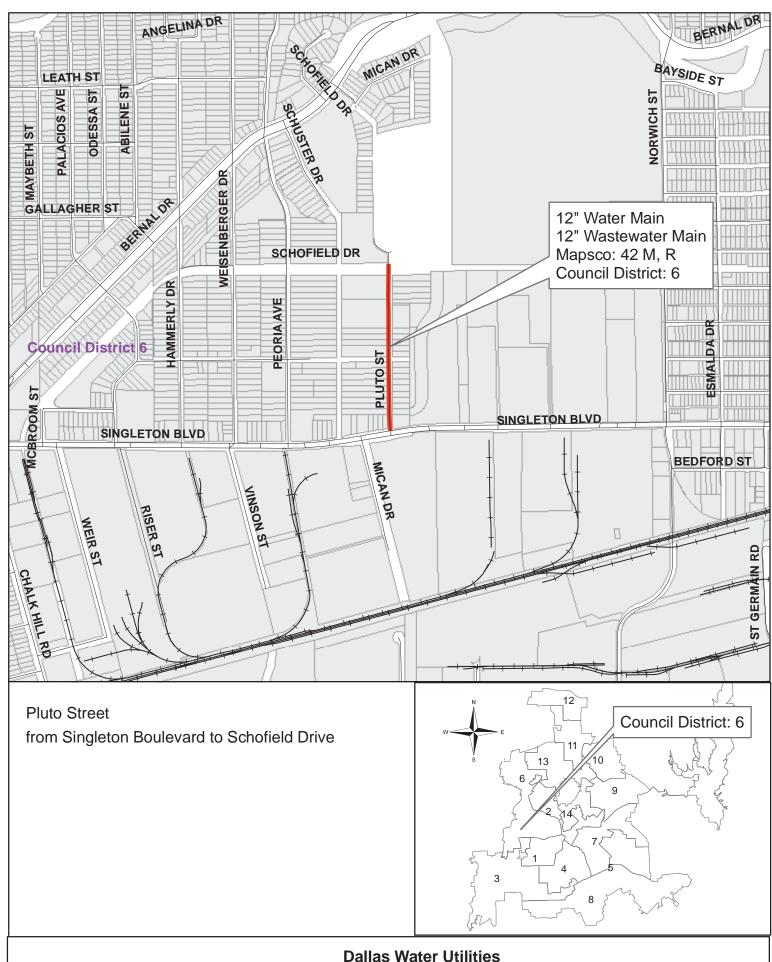




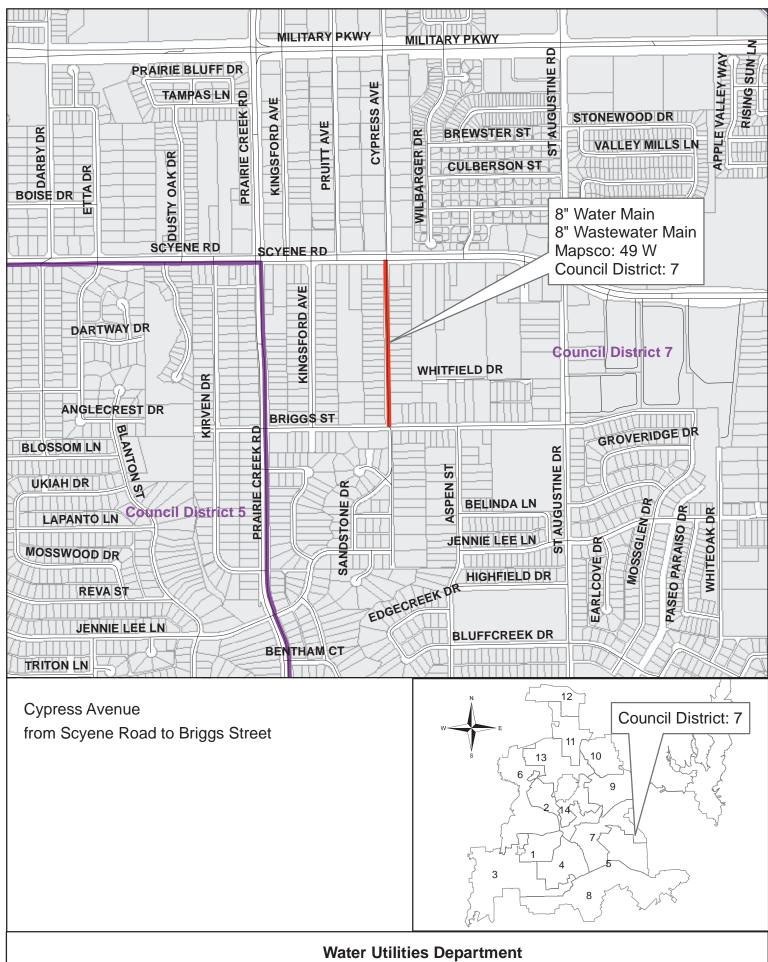
Dallas Water Utilities
Contract No. 17-003/004
Water and Wastewater Main Installations
at 31 Locations



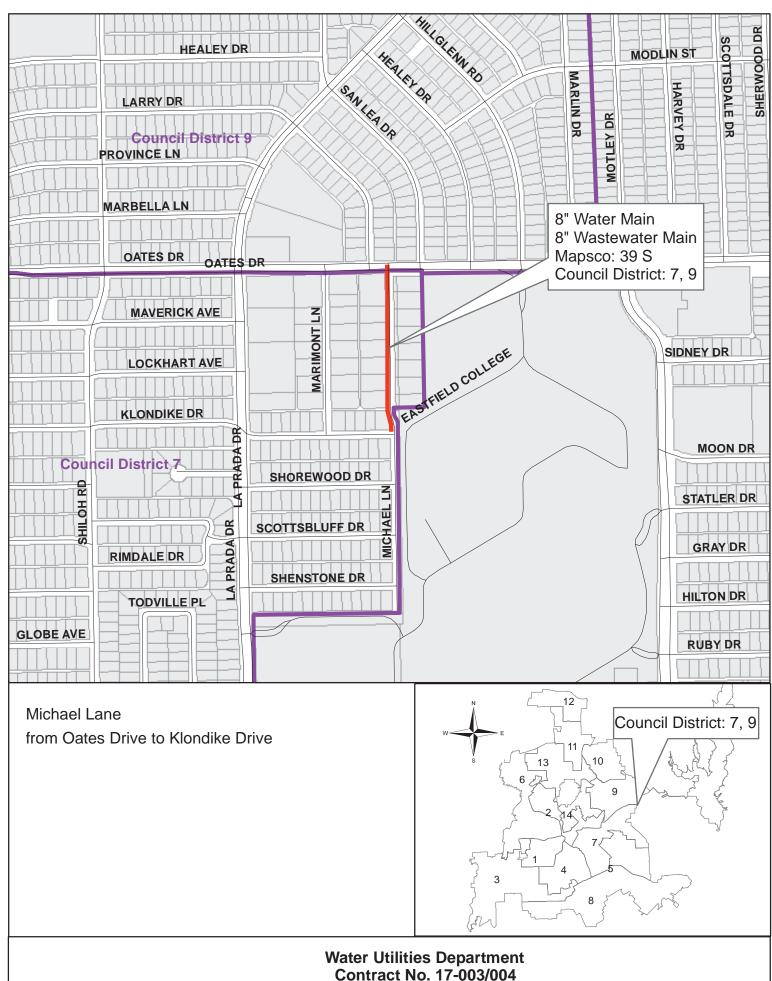
Water Utilities Department
Contract No. 17-003/004
Water and Wastewater Main Installations
at 31 Locations



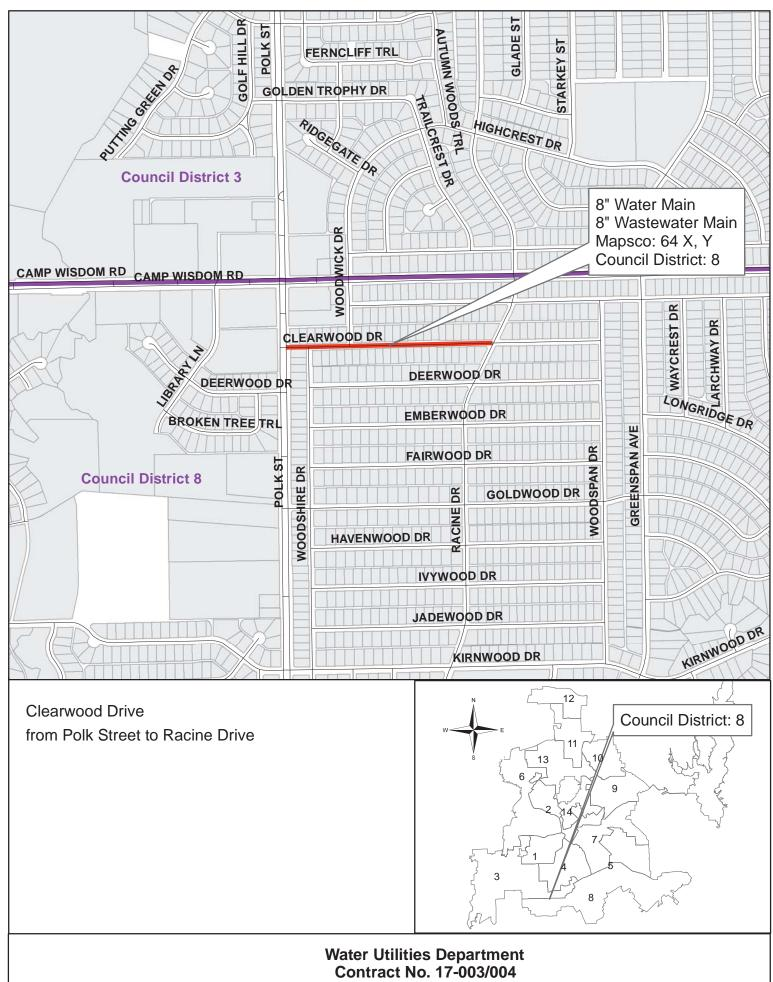
Dallas Water Utilities
Contract No. 17-003/004
Water and Wastewater Main Installations
at 31 Locations

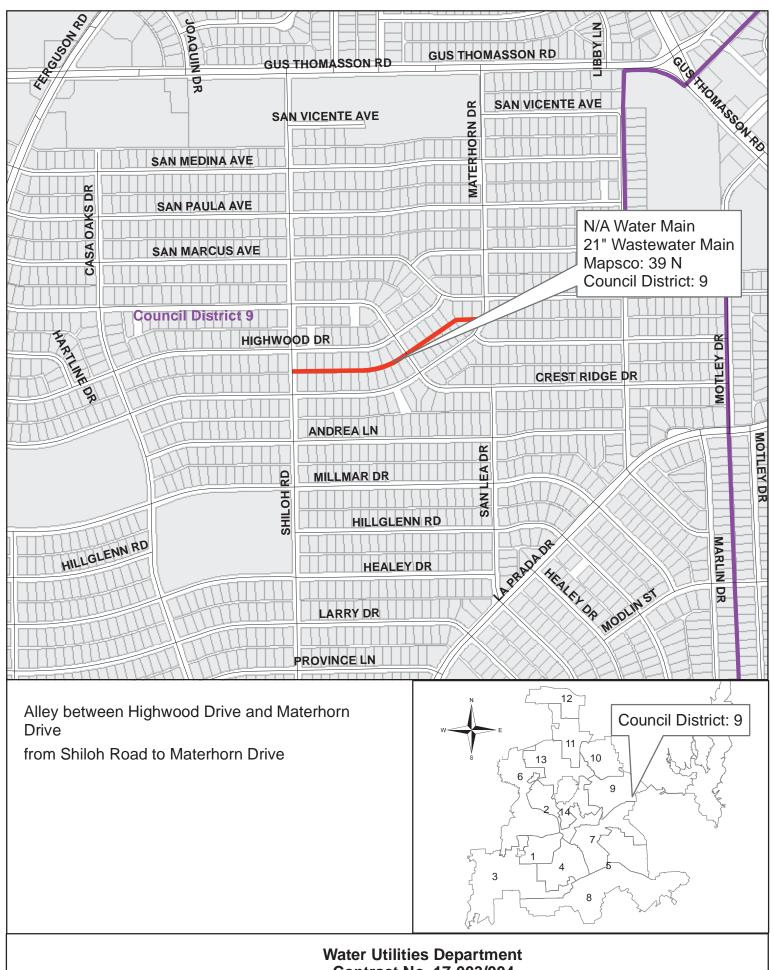


Water Utilities Department
Contract No. 17-003/004
Water and Wastewater Main Installations
at 31 Locations

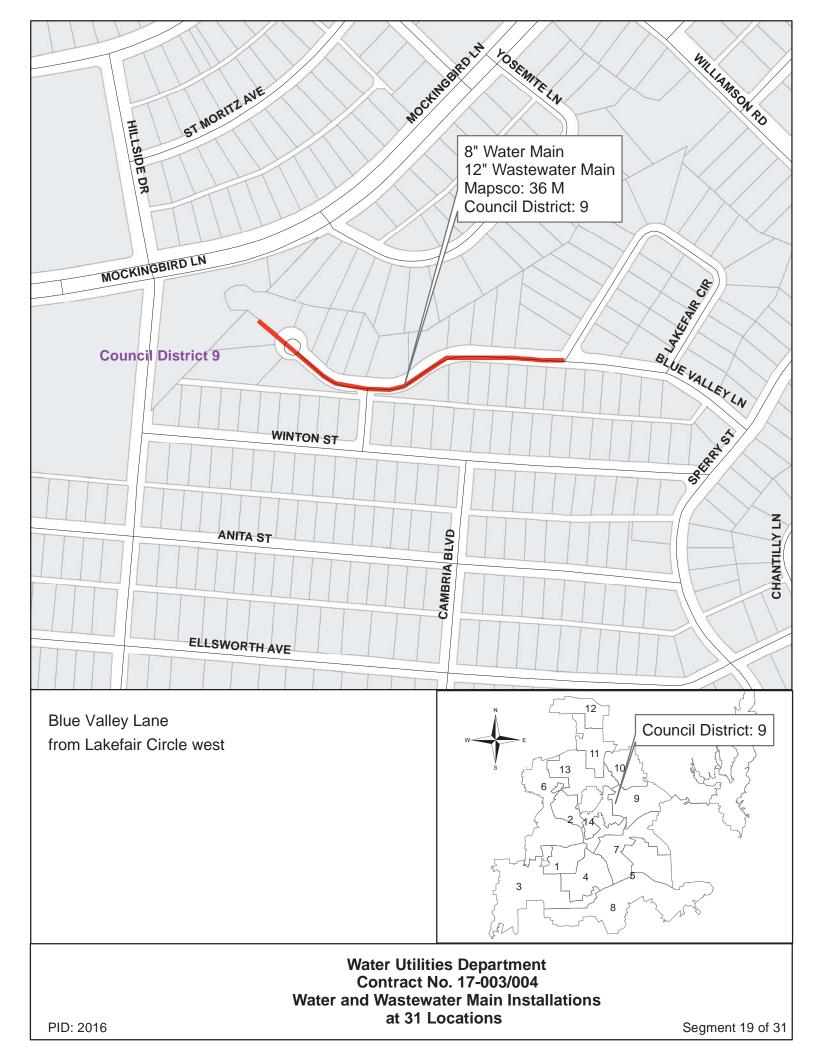


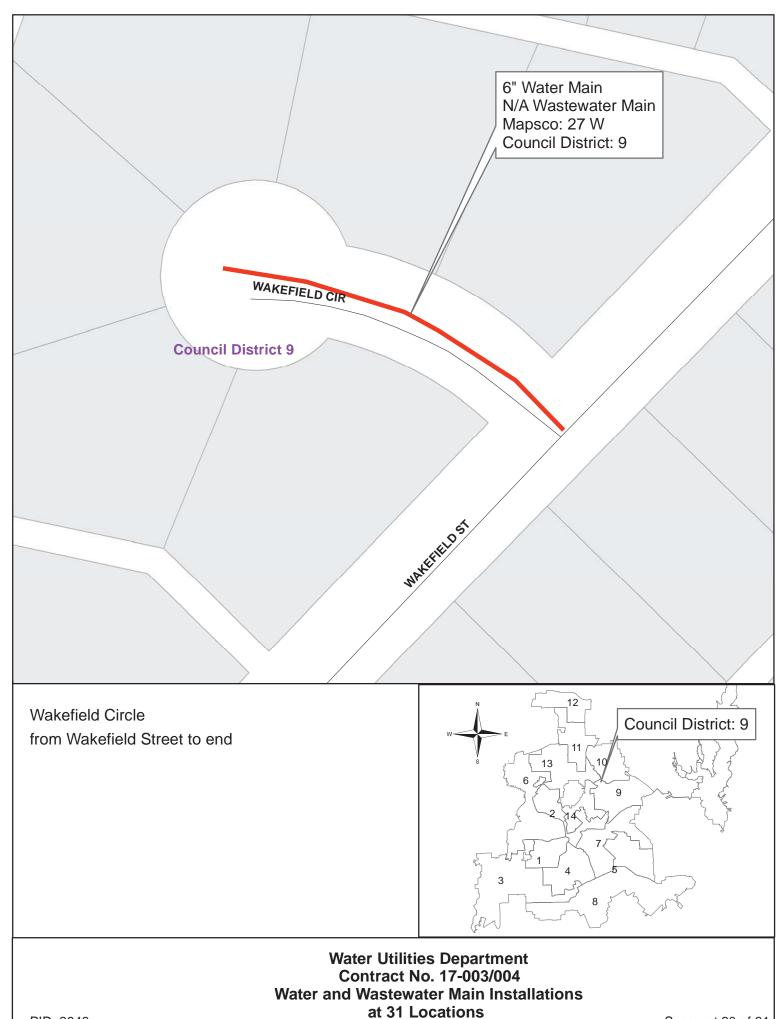
Water Utilities Department
Contract No. 17-003/004
Water and Wastewater Main Installations
at 31 Locations



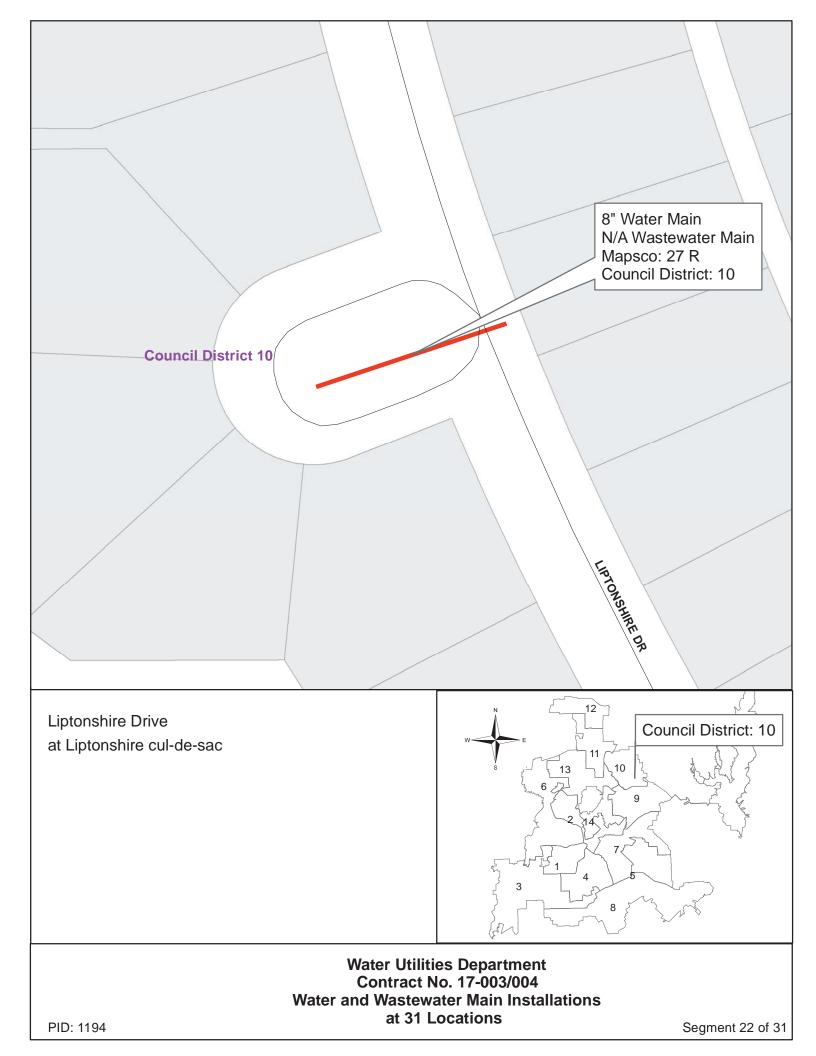


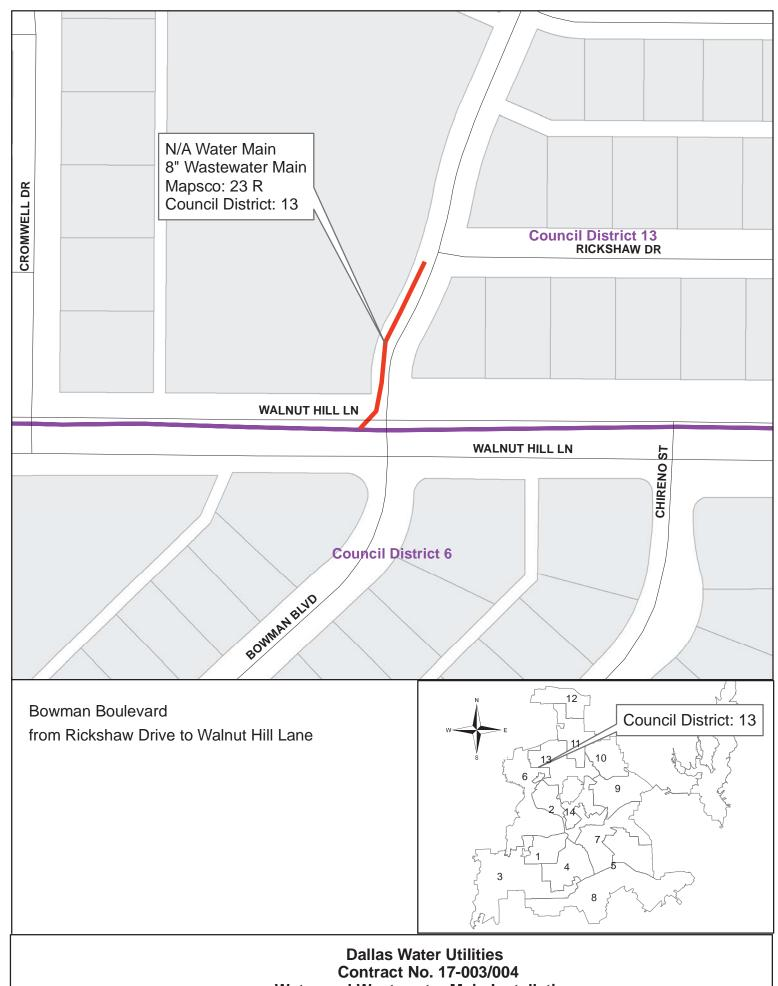
Water Utilities Department
Contract No. 17-003/004
Water and Wastewater Main Installations
at 31 Locations

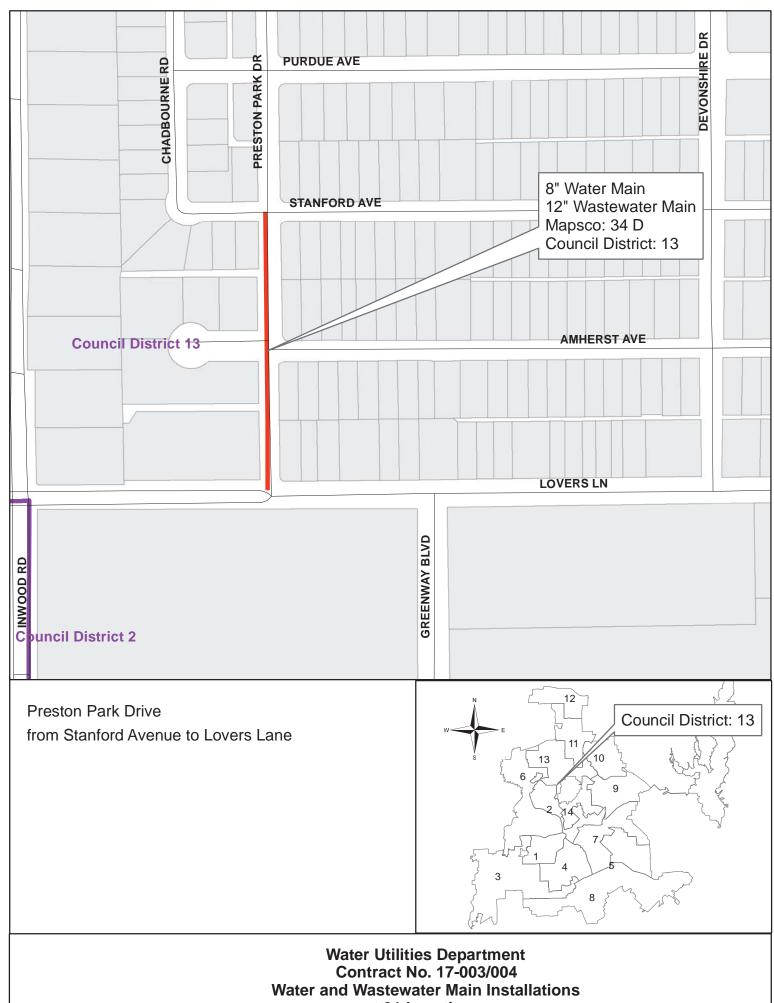




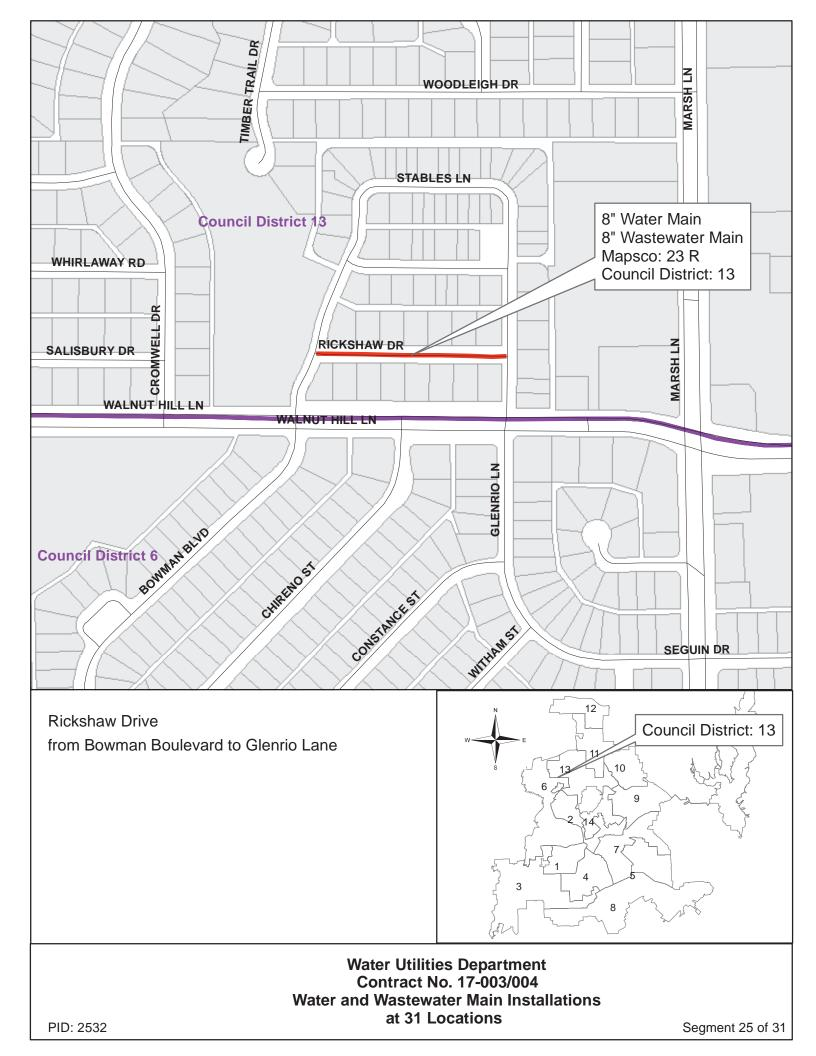


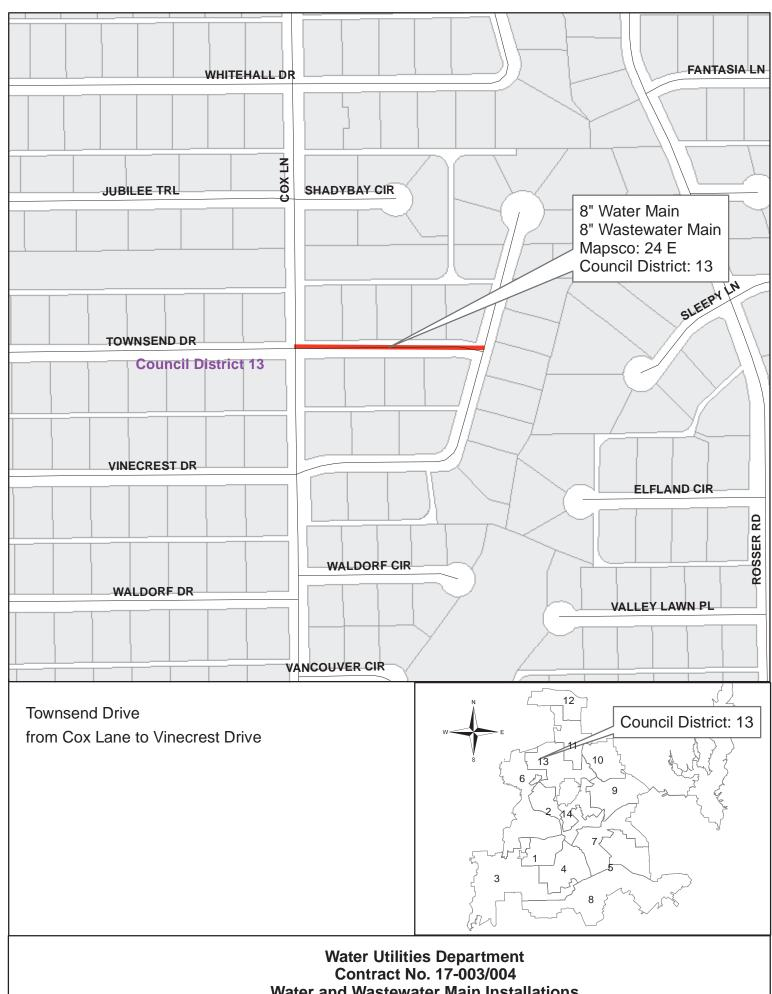


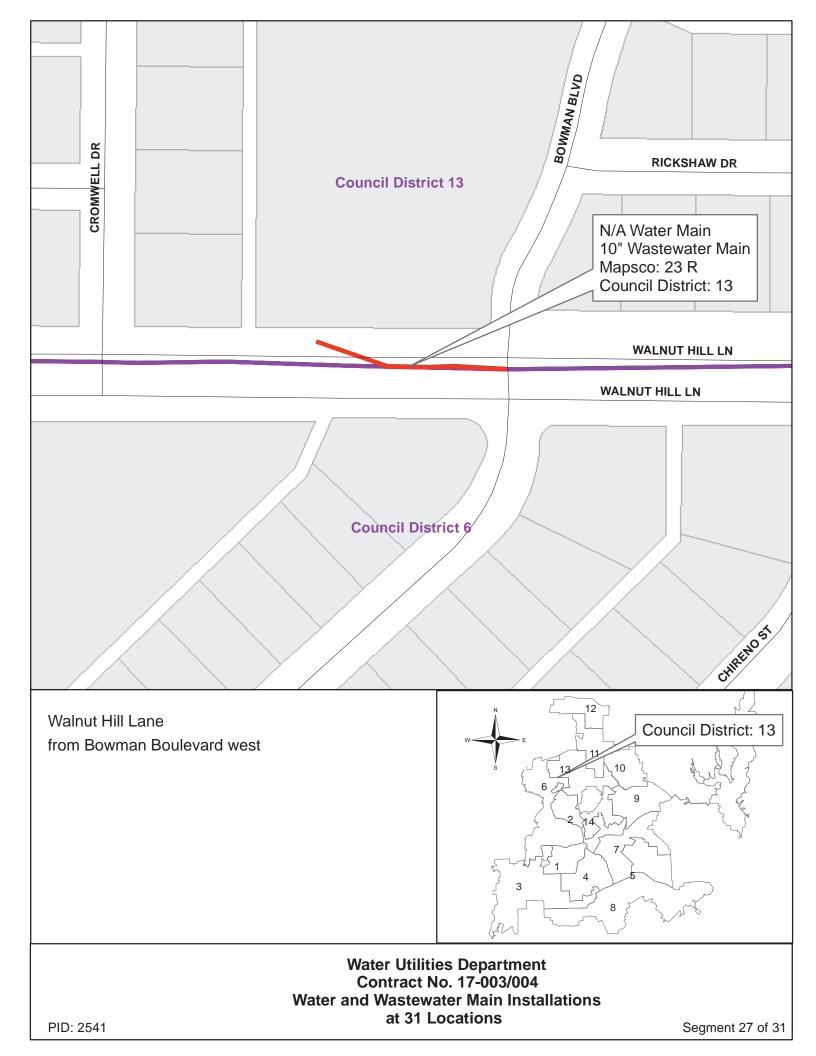


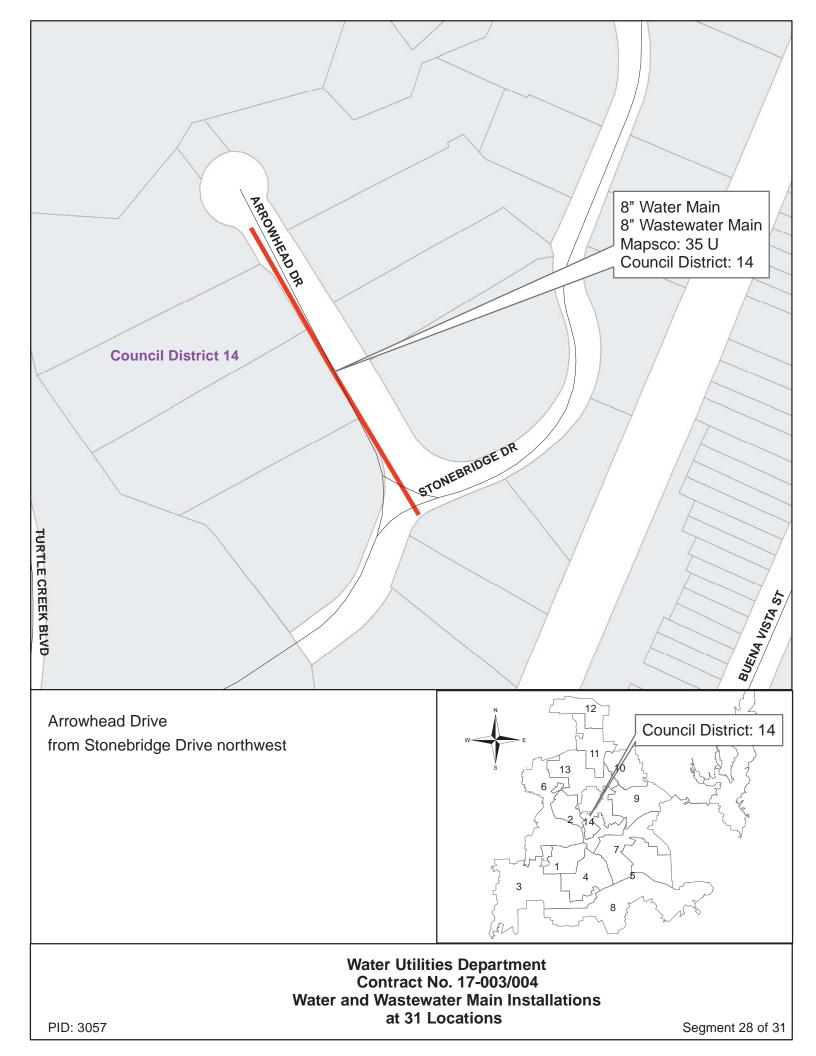


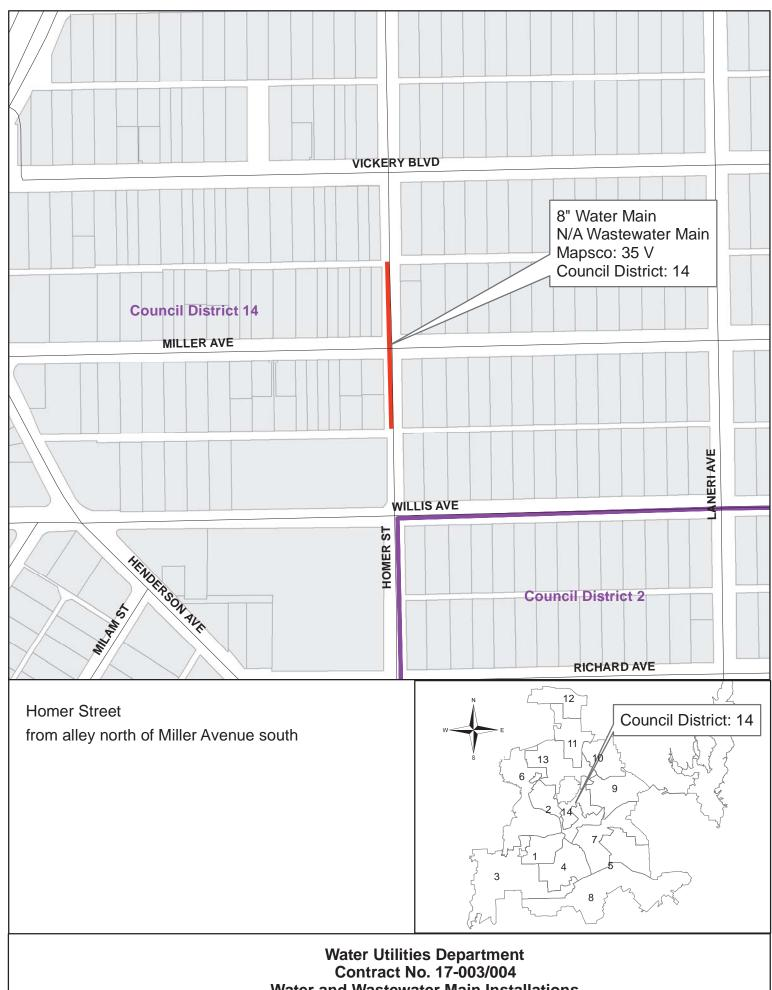
at 31 Locations

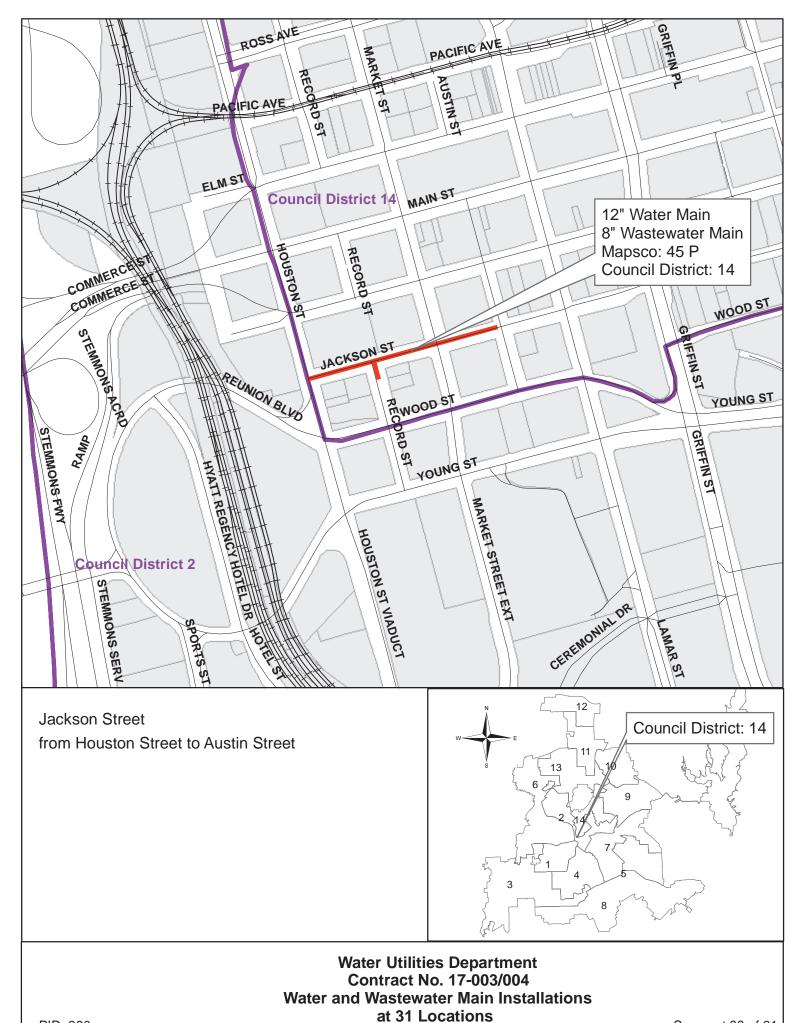




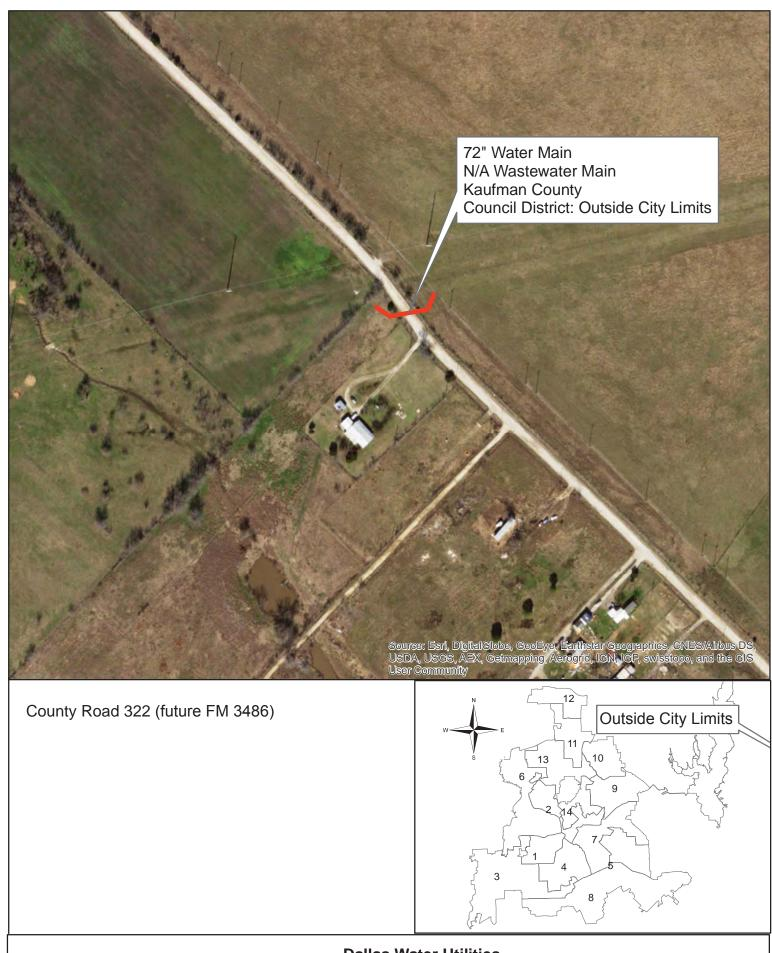








PID: 390



Dallas Water Utilities
Contract No. 17-003/004
Water and Wastewater Main Installations
at 31 Locations

PID: 6005 Segment 31 of 31

**WHEREAS**, bids were received on November 18, 2016 for the installation of water and wastewater mains at 31 locations, Contract No. 17-003/004, listed as follows:

<u>BIDDERS</u>	BID AMOUNT
Ark Contracting Services, LLC	\$13,377,380.00
SYB Construction Co., Inc.	\$14,485,185.50
John Burns Construction Company of Texas, In	nc. \$14,498,745.00
Omega Contracting, Inc.	\$14,778,656.00

**WHEREAS,** the bid submitted by Ark Contracting Services, LLC, 420 South Dick Price Road, Kennedale, Texas 76060, in the amount of \$13,377,380.00, is the lowest and best of all bids received.

Now, Therefore,

#### BE IT RESOLVED BY THE CITY COUNCIL OF THE CITY OF DALLAS:

**Section 1.** That the bid submitted by Ark Contracting Services, LLC, in the amount of \$13,377,380.00, for doing the work covered by the plans, specifications, and contract documents, Contract No. 17-003/004, be accepted.

**Section 2.** That the City Manager is hereby authorized to execute a contract with Ark Contracting Services, LLC, in the amount of \$13,377,380.00, for the installation of water and wastewater mains at 31 locations, after approval as to form by the City Attorney.

**Section 3.** That the Chief Financial Officer is hereby authorized to disburse funds in an amount not to exceed \$13,377,380.00 from the Street and Alley Improvement Fund, Water Capital Improvement Fund, and Wastewater Capital Improvement Fund as follows:

FUND DEPT UNIT OBJ ACT PRO ENCUMBRANCE VENDOR 0715 STS W118 4510 STIM STAL0001 CT-STSSTAL0001 VS0000017816

Ark Contracting Services, LLC - (Contract No. 17-003/004) - \$673,745.00

<u>FUND DEPT UNIT OBJ PRO ENCUMBRANCE VENDOR</u> 3115 DWU PW40 4550 717003 CT-DWU717003CP VS0000017816

Ark Contracting Services, LLC - (Contract No. 17-003) - \$8,486,929.00

FUND DEPT UNIT OBJ PRO ENCUMBRANCE VENDOR
3116 DWU PS40 4560 717004 CT-DWU717004CP VS0000017816

Ark Contracting Services, LLC - (Contract No. 17-004) - \$4,216,706.00

# February 8, 2017

**Section 4.** That this resolution shall take effect immediately from and after its passage in accordance with the provisions of the Charter of the City of Dallas, and it is accordingly so resolved.

#### **AGENDA ITEM #17**

**KEY FOCUS AREA:** Economic Vibrancy

AGENDA DATE: February 8, 2017

**COUNCIL DISTRICT(S):** 6, 11, Outside City Limits

**DEPARTMENT:** Water Utilities

CMO: Mark McDaniel, 670-3256

**MAPSCO:** 2 T 25 R 33 C G

### **SUBJECT**

Authorize Supplemental Agreement No. 3 to the professional services contract with CH2M Hill Engineers, Inc. to provide additional construction management services for construction contracts related to water quality improvements at the Elm Fork Water Treatment Plant and the Bachman Water Treatment Plant and improvements at the Walcrest Pump Station - Not to exceed \$2,397,035, from \$10,686,454 to \$13,083,489 - Financing: Water Utilities Capital Improvement Funds

### **BACKGROUND**

This action consists of providing construction management services for year four of the water quality improvement construction contracts at the Elm Fork Water Treatment Plant and Bachman Water Treatment Plant. Construction management services are also being provided for the Walcrest Pump Station and Reservoir Improvements project located at Hillcrest Road and Walnut Hill Lane. This supplemental agreement will provide construction management services necessary to manage and coordinate approximately \$170 million of new and ongoing construction at these three sites. This construction management contract was planned as a phased approach to match each fiscal year's construction projects with construction management needs. The intent of the annual authorization via supplemental agreements is to assure continuity in management and review of services.

Construction management services under this contract will plan and coordinate construction projects as the City's representative. This contract will both partner with and augment current City staff assigned to these projects. The construction management firm will be responsible for ensuring that all work is accomplished in accordance with the project plans and specifications, in a manner that meets the operational objectives, negotiating change orders, and aiding in resolution of any conflicts.

## **BACKGROUND** (Continued)

Construction management services are necessary to efficiently schedule and stage complex, simultaneous construction activities with multiple contractors. Additional construction management services include schedule and budget evaluations, value engineering, constructability reviews, accuracy checks on cost estimates, monitoring the quality of the construction work, and documenting the materials, labor, and equipment used.

## **ESTIMATED SCHEDULE OF PROJECT**

Began Services September 2013 Complete Services September 2019

### PRIOR ACTION/REVIEW (COUNCIL, BOARDS, COMMISSIONS)

Authorized a professional services contract with CH2M Hill Engineers, Inc. to provide construction management services for construction contracts related to water quality improvements at the Elm Fork Water Treatment Plant and the Bachman Water Treatment Plant, and relocation of a 48-inch wastewater main along Bachman Lake on August 28, 2013, by Resolution No. 13-1462.

Authorized Supplemental Agreement No. 1 to the engineering contract with CH2M Hill Engineers, Inc. for additional engineering services to provide construction management services for construction contracts related to (1) water quality improvements at the Elm Fork Water Treatment Plant and the Bachman Water Treatment Plant; and (2) relocation of a 48-inch wastewater main just north of the Bachman Lake Dam on October 22, 2014, by Resolution No. 14-1825.

Authorized Supplemental Agreement No. 2 to the professional services contract with CH2M Hill Engineers, Inc. to provide additional construction management services for construction contracts related to water quality improvements at the Elm Fork Water Treatment Plant and the Bachman Water Treatment Plant, and the Walcrest Pump Station Improvements on November 10, 2015, by Resolution No. 15-2097.

Information about this item was provided to the Transportation & Trinity River Project Committee on January 23, 2017.

## **FISCAL INFORMATION**

\$2,397,035.00 - Water Utilities Capital Improvement Funds

Design	\$ 3,611,650.00
Supplemental Agreement No. 1	\$ 3,963,775.00
Supplemental Agreement No. 2	\$ 3,111,029.00
Supplemental Agreement No. 3 (this action)	\$ 2,397,035.00

Total Project Cost \$13,083,489.00

Council <u>District</u>	<u>Amount</u>
6 11 Outside City Limits	\$ 643,540.00 \$ 616,185.00 \$1,137,310.00
Total	\$2,397,035.00

## **M/WBE INFORMATION**

See attached.

## **ETHNIC COMPOSITION**

## CH2M Hill Engineers, Inc.

Hispanic Female	4	Hispanic Male	5
Black Female	4	Black Male	4
White Female	36	White Male	74
Other Female	1	Other Male	8

## <u>OWNER</u>

## CH2M Hill Engineers, Inc.

Edward M. Motley, Vice President

### **MAPS**

Attached

### **BUSINESS INCLUSION AND DEVELOPMENT PLAN SUMMARY**

PROJECT: Authorize Supplemental Agreement No. 3 to the professional services contract with CH2M Hill Engineers, Inc. to provide additional construction management services for construction contracts related to water quality improvements at the Elm Fork Water Treatment Plant and the Bachman Water Treatment Plant and improvements at the Walcrest Pump Station - Not to exceed \$2,397,035, from \$10,686,454 to \$13,083,489 - Financing: Water Utilities Capital Improvement Funds

CH2M Hill Engineers, Inc. is a local, non-minority firm, has signed the "Business Inclusion & Development" documentation, and proposes to use the following sub-consultants.

PROJECT CATEGORY: Architecture & Engineering

### LOCAL/NON-LOCAL CONTRACT SUMMARY - THIS ACTION ONLY

	<u>Amount</u>	<u>Percent</u>
Local contracts	\$2,362,035.00	98.54%
Non-local contracts	\$35,000.00	1.46%
TOTAL THIS ACTION	\$2,397,035.00	100.00%

#### LOCAL/NON-LOCAL M/WBE PARTICIPATION THIS ACTION

#### **Local Contractors / Sub-Contractors**

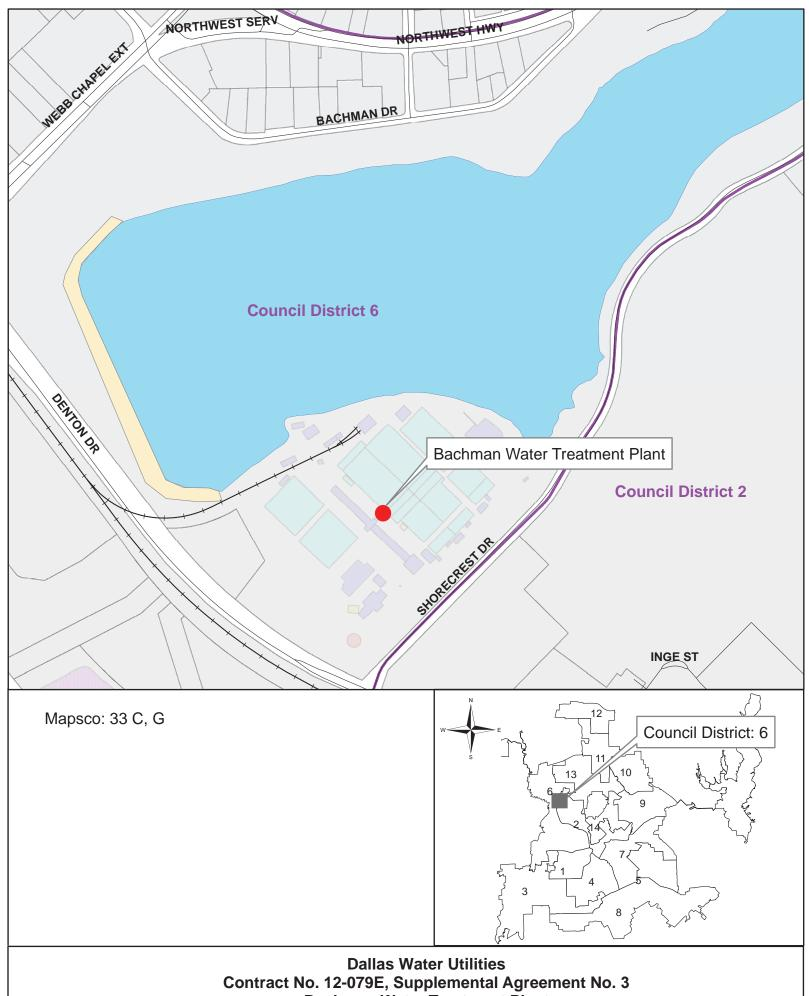
Local	<b>Certification</b>	<u>Amount</u>	<u>Percent</u>
Foster CM Group, Inc. KAI/Alliance, LLC dba KAI Texas	BMMB64036N0117 BMMB07213N0718	\$324,266.00 \$297,402.00	13.73% 12.59%
Total Minority - Local		\$621,668.00	26.32%

#### **Non-Local Contractors / Sub-Contractors**

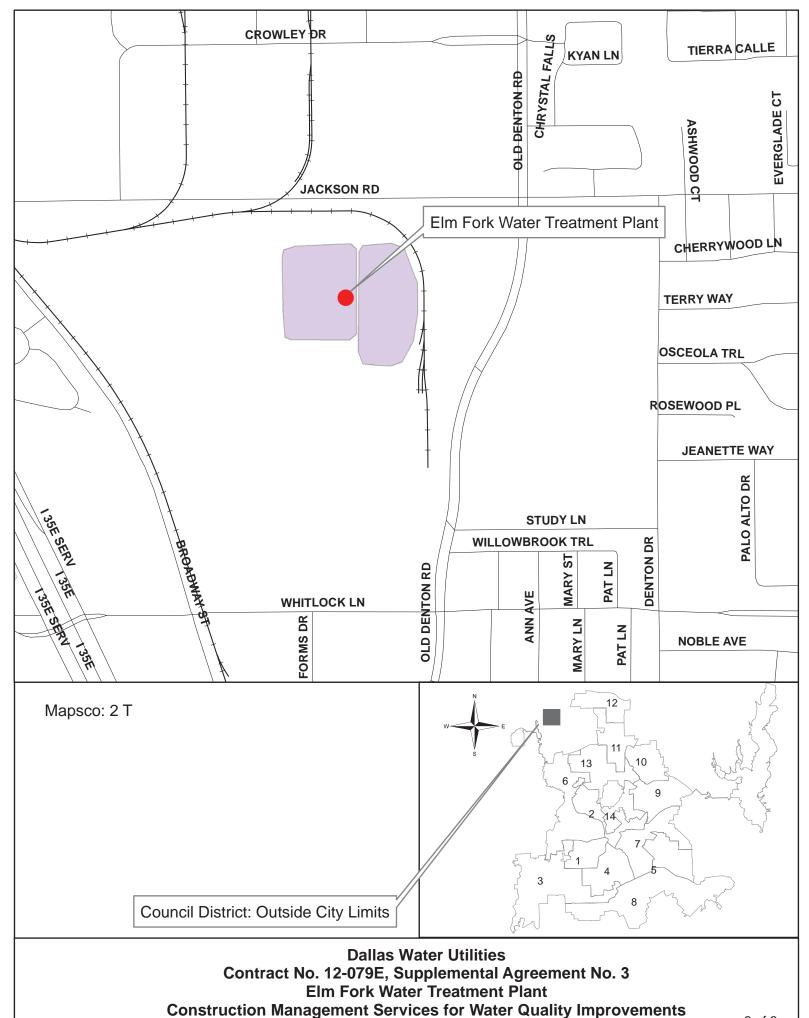
None

#### **TOTAL M/WBE PARTICIPATION**

	This Action		Participation	n to Date
	<u>Amount</u>	<u>Percent</u>	<u>Amount</u>	<b>Percent</b>
African American	\$621,668.00	25.93%	\$3,301,989.65	25.24%
Hispanic American	\$0.00	0.00%	\$0.00	0.00%
Asian American	\$0.00	0.00%	\$0.00	0.00%
Native American	\$0.00	0.00%	\$0.00	0.00%
WBE	\$0.00	0.00%	\$99,110.00	0.76%
Total	\$621,668,00	25 93%	\$3 401 099 65	26.00%



**Bachman Water Treatment Plant Construction Management Services for Water Quality Improvements** 



2 of 3



Dallas Water Utilities
Contract No. 12-079E, Supplemental Agreement No. 3
Walcrest Pump Station
Construction Management Services

**WHEREAS,** on August 28, 2013, the City Council awarded Contract No. 12-079E in the amount of \$3,611,650.00, by Resolution No. 13-1462, to CH2M Hill Engineers, Inc., to provide construction management services for construction contracts related to water quality improvements at the Elm Fork Water Treatment Plant and the Bachman Water Treatment Plant; and,

WHEREAS, on October 22, 2014, the City Council awarded Supplemental Agreement No. 1 in the amount of \$3,963,775.00, by Resolution No. 14-1825, to CH2M Hill Engineers, Inc., for additional engineering services to provide construction management services for construction contracts related to (1) water quality improvements at the Elm Fork Water Treatment Plant and the Bachman Water Treatment Plant; and (2) relocation of a 48-inch wastewater main just north of the Bachman Lake Dam; and,

WHEREAS, on November 10, 2015, the City Council awarded Supplemental Agreement No. 2 in the amount of \$3,111,029.00, by Resolution No. 15-2097, to CH2M Hill Engineers, Inc., to provide construction management services for construction contracts related to water quality improvements at the Elm Fork Water Treatment Plant and the Bachman Water Treatment Plant, and the Walcrest Pump Station Improvements; and,

WHEREAS, ongoing and new construction activities at the Elm Fork Water Treatment Plant, the Bachman Water Treatment Plant, and the Walcrest Pump Station and Reservoir total over \$170 million of new and ongoing construction at these sites; and,

**WHEREAS,** additional engineering services are required to closely supervise, coordinate, and manage the day-to-day activities of multiple contractors; and,

**WHEREAS,** CH2M Hill Engineers, Inc., 12750 Merit Drive, Suite 1100, Dallas, Texas 75251, has submitted an acceptable proposal to provide these engineering services; and,

**WHEREAS,** Dallas Water Utilities recommends that Contract No. 12-079E be increased by \$2,397,035.00, from \$10,686,454.00 to \$13,083,489.00.

Now, Therefore,

#### BE IT RESOLVED BY THE CITY COUNCIL OF THE CITY OF DALLAS:

**Section 1.** That the proposed Supplemental Agreement No. 3 be accepted and that Contract No. 12-079E with CH2M Hill Engineers, Inc., be revised accordingly.

**Section 2.** That the City Manager is hereby authorized to execute the contract after it has been approved as to form by the City Attorney.

February 8, 2017

**Section 3.** That the Chief Financial Officer is hereby authorized to disburse funds in an amount not to exceed \$2,397,035.00 from the Water Capital Improvement Fund as follows:

FUND DEPT UNIT OBJ PRO ENCUMBRANCE VENDOR 2115 DWU PW31 4116 712079 CT-DWU712079CP VS0000065954

CH2M Hill Engineers, Inc. - (Contract No. 12-079E) - \$2,397,035.00

**Section 4.** That this resolution shall take effect immediately from and after its passage in accordance with the provisions of the Charter of the City of Dallas, and it is accordingly so resolved.

#### **AGENDA ITEM #19**

**KEY FOCUS AREA:** Economic Vibrancy

AGENDA DATE: February 8, 2017

COUNCIL DISTRICT(S): 7, 8

**DEPARTMENT:** Housing/Community Services

CMO: Alan Sims, Chief of Neighborhood Plus, 670-1611

**MAPSCO:** 56V Z 57W 65R 66N

# **SUBJECT**

Authorize (1) approval of the development plan submitted to the Dallas Housing Acquisition and Development Corporation by C & C Corporation for the construction of houses; (2) the sale of 10 vacant lots (list attached) from Dallas Housing Acquisition and Development Corporation to C & C Corporation; and (3) execution of a release of lien for any non-tax liens on the 10 properties that may have been filed by the City - Financing: No cost consideration to the City

# **BACKGROUND**

On June 18, 2003, Governor Perry signed the Urban Land Bank Demonstration Program Act. The Act allows the governing body of a municipality to adopt an Urban Land Bank Demonstration Program in which the officer charged with selling real property ordered sold pursuant to foreclosure of a tax lien may sell certain eligible real property by private sale to a land bank for the purpose of housing developments. The City Council then established the Dallas Housing Acquisition and Development Corporation (DHADC) as its land bank for the purpose of acquiring, holding and transferring unimproved real property under Subtitle A, Title 12, Local Government Code, Chapter 379C on January 28, 2004.

C & C Corporation has submitted a proposal and development plan to DHADC for 10 lots shown on the attached list. The DHADC board of directors has approved the development plan and sale of the 10 lots, subject to City Council approval. This item will authorize City Council approval of the development plan submitted by C & C Corporation to DHADC, the sale of those lots from DHADC to C & C Corporation and the release of lien for any non-tax liens that may have been filed by the City. The vacant lots were purchased by DHADC from a Sheriff's sale pursuant to foreclosure of tax liens and any non-tax liens. DHADC's Deed without Warranty to C & C Corporation will contain a reverter that returns the property to DHADC if a construction permit is not applied for by C & C Corporation and construction financing is not closed within three years of conveyance.

# **BACKGROUND** (continued)

C & C Corporation will build houses on the lots. The approximate square footage and sales prices of the houses will be from 1,300 to 1,600 square feet and from \$160,000 to \$165,000. The lots will be deed restricted for sale to eligible families.

DHADC will receive \$50,000.00 for the sales price of the vacant lots to C & C Corporation, as calculated from the 2016-17 Land Bank Plan approved by City Council.

# PRIOR ACTION/REVIEW (COUNCIL, BOARDS, COMMISSIONS)

On January 28, 2004, by Resolution No. 04-0458, City Council established DHADC as its land bank for the purpose of acquiring, holding and transferring unimproved real property for the purpose of promoting the development of housing as allowed under Chapter 379C of the Texas Local Government Code.

On September 19, 2016, the Housing Committee was briefed regarding the Urban Land Bank Demonstration Program which outlined the process and status of the program.

On October 20, 2016, the DHADC board of directors approved the development plan and sale of 10 lots from DHADC to C & C Corporation.

Information about this item was provided to the Housing Committee on December 5, 2016.

On December 14, 2016, this item was deferred by Councilmember Tiffinni Young.

On January 11, 2017, this item was deferred by Councilmember Deputy Mayor Pro Tem Erik Wilson.

#### FISCAL INFORMATION

No cost consideration to the City

#### **DEVELOPER**

#### **C & C Corporation**

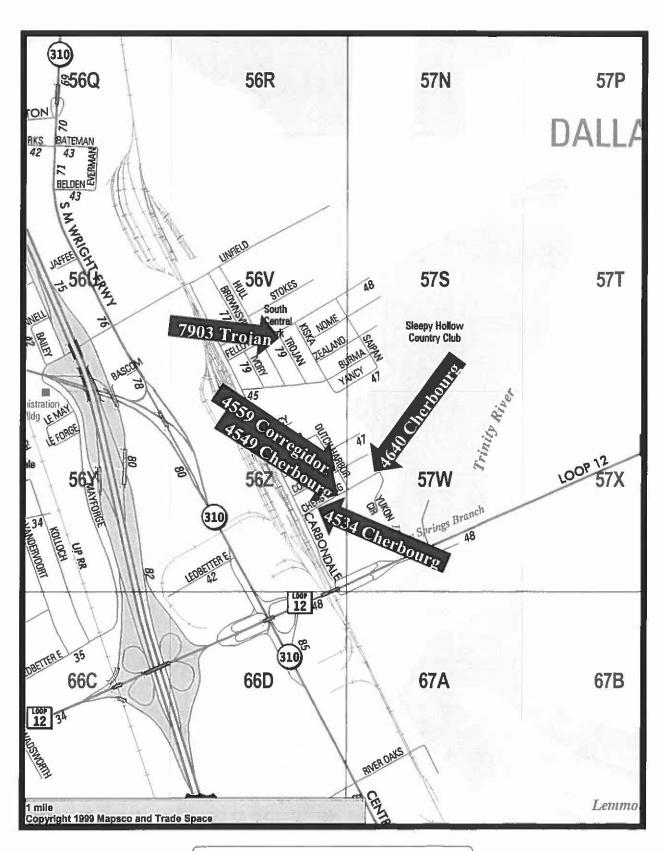
Stacie Stewart, Chief Operating Officer

#### **MAPS**

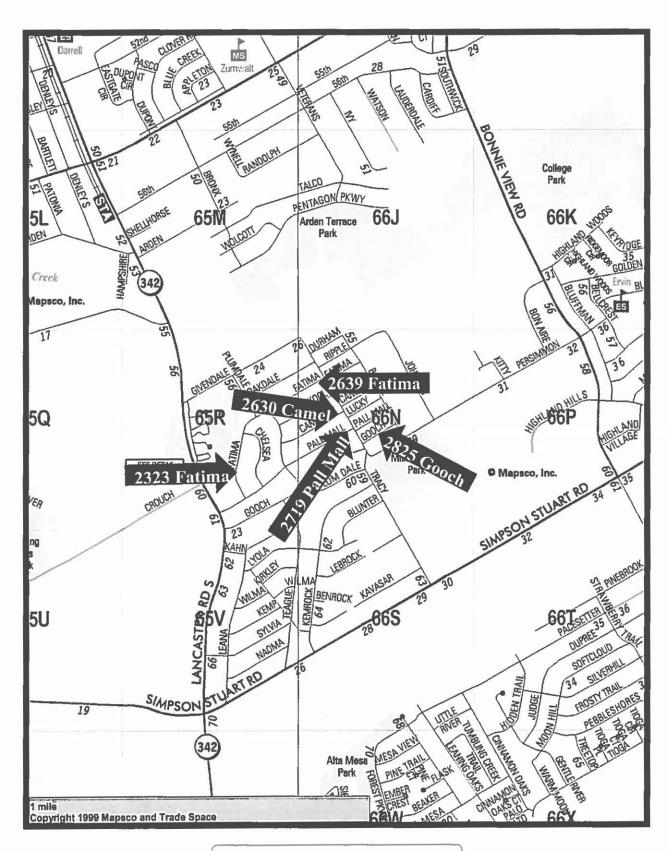
Attached

# Land Bank (DHADC) Sale of Lots to C & C Corporation

Property Address	<u>Mapsco</u>	Council <u>District</u>	Amount of Non-Tax Liens
1. 2630 Camel	66N	8	\$ 4,948.24
2. 4534 Cherbourg	56Z	7	\$ 3,983.66
3. 4549 Cherbourg	56Z	7	\$ 6,109.79
4. 4640 Cherbourg	57W	7	\$ 9,444.73
5. 4559 Corregidor	56Z	7	\$ 9,243.24
6. 2323 Fatima	65R	8	\$ 909.45
<ol> <li>2639 Fatima</li> </ol>	66N	8	\$ 9,411.56
8. 2825 Gooch	66N	8	\$16,262.89
9. 2719 Pall Mall	66N	8	\$ 7,839.11
10. 7903 Trojan	56V	7	\$ 6,727.99



**MAPSCO 56V,56Z,57W** 



**MAPSCO 65R & 66N** 

WHEREAS, on January 28, 2004, City Council established the Dallas Housing Acquisition and Development Corporation (DHADC) as its land bank for the purpose of acquiring, holding and transferring unimproved real property under Subtitle A, Title 12, Local Government Code, Chapter 379C, by Resolution No. 04-0458; and

**WHEREAS,** C & C Corporation submitted a proposal and development plan to DHADC for 10 lots shown on Exhibit "A" and the DHADC Board has approved the development plan and sale, subject to City Council approval; and

**WHEREAS,** City Council desires to approve the development plan shown on Exhibit "B" indicating the approximate square footage and sales price ranges of the proposed houses submitted by C & C Corporation and authorize the sale of 10 lots from DHADC to C & C Corporation to build houses;

# NOW, THEREFORE,

#### BE IT RESOLVED BY THE CITY COUNCIL OF THE CITY OF DALLAS:

**Section 1.** That the development plan shown on Exhibit "B" indicating the approximate square footage and sales price ranges of the proposed houses submitted by C & C Corporation and the sale of 10 lots shown on Exhibit "A" from DHADC to C & C Corporation is approved.

**Section 2.** That the City Manager, upon approval as to form by the City Attorney, is authorized to execute a Deed without Warranty and releases of lien for any non-tax liens that may have been filed by the City on the lots shown on Exhibit "A".

**Section 3.** That this resolution shall take effect immediately from and after its passage in accordance with the provisions of the Charter of the City of Dallas, and it is accordingly so resolved.

# EXHIBIT "A"

	TA	LAND BANK PROPERTY		
PARCEL NUMBER	STREET ADDRESS LEGAL DESCRIPTION	QUALIFIED PURCHASER	NUMBER OF HOMEOWNER UNITS	SALE AMOUNT
-	<b>2630 Camel</b> Lot 27, Carver Heights Addition Block 7/6889	C & C Corporation	1	\$5,000.00
2	<b>4534 Cherbourg</b> Lot 10, Central Avenue Addition No. 4  Block A/7649	C & C Corporation	1	\$5,000.00
3	<b>4549 Cherbourg</b> Lot 27, Central Avenue Addition No. 2 Block F/7647	C & C Corporation	1	\$5,000.00
4	<b>4640 Cherbourg</b> Lot 6, Seely Circle Addition Block A/7654	C & C Corporation	1	\$5,000.00
vs	<b>4559 Corregidor</b> Lot 30, Central Avenue No. 2 Addition Block D/7647	C & C Corporation	1	\$5,000.00
9	<b>2323 Fatima</b> Lot 12, Alameda Heights Addition No. 2 Block 1/6888	C & C Corporation	1	\$5,000.00
7	<b>2639 Fatima</b> Lot 24, Carver Heights Addition Block 10/6889	C & C Corporation	1	\$5,000.00
∞	<b>2825 Gooch</b> Lot 12, Chesterfield Heights Addition Block H/6881	C & C Corporation	1	\$5,000.00
6	<b>2719 Pall Mall</b> Lot 23, Carver Heights No. 1 Addition Block 7/6889	C & C Corporation	1	\$5,000.00
10	<b>7903 Trojan</b> Lot 31, Central Avenue No. 1 Addition Block <i>C/76</i> 46	C & C Corporation	1	\$5,000.00
TOTAL				\$50,000.00

# **EXHIBIT B**

# SECTION II: <u>DEVELOPMENT PLAN</u>

# A. DESCRIPTION OF THE LAND REQUESTED FOR DEVELOPMENT

1) Number of lots requested in this proposal. 10
2) Provide the property address and legal description of the land requested (attach extra sheets if necessary) he "Property").
See Exhibit A
. DESCRIPTION OF PROPOSED HOUSES ENTITY WILL CONSTRUCT
It least 25% of the Land Bank properties sold during any given fiscal year to be developed shall be deed estricted for sale to households with gross annual incomes not greater than 60% of AMFI. No more than 0% of the Land Bank properties sold during any given fiscal year to be developed shall be deed restricted or sale to households with gross annual incomes between 81% and 115% of AMFI. (At least 70% of the and Bank properties sold during any fiscal year to be developed shall be deed restricted for sale to ouseholds with gross annual incomes at 80% AMFI or less.)
Single Family Home (to be sold to low income households at 60% or less of AMFI):
Number of homes to be built  Square Footage range of each home  Number of Bedrooms/Baths in each home  Number of Garages 1 Number of Carports Detached Attached  Type of Exterior Veneer Which sides
Your Sales Price range without Subsidies to Qualified Low Income Buyer  Single Family Home (to be sold to low income households at 80% or less of AMFI):
Number of homes to be built 10  Square Footage range of each home 1,300-1600  Number of Bedrooms/Baths in each home 3 to 4 / 2  Number of Garages 1 Number of Carports Detached Attached  Type of Exterior Veneer Brick Which sides Brick  Your Sales Price range without Subsidies to Qualified Low Income Buyer 160-165k
Single Family Home (to be sold to low income households between 81% and 115% of AMFI):
Number of homes to be built  Square Footage range of each home  Number of Bedrooms/Baths in each home/  Number of Garages Number of Carports Detached Attached  Type of Exterior Veneer Which sides  Your Sales Price range without Subsidies to Qualified Low Income Buyer
Attach extra sheet(s) breaking out above information for each different model of home. PROVIDE FLOOR PLANS AND ELEVATIONS.

#### C. CONSTRUCTION TIMETABLE

State the number of days it will take you to complete construction and sale of improved Property from the date of obtaining the executed deed from DHADC. Attach a schedule, if you desire. The deed conveying property sold by DHADC will include a right of reverter so that if the Entity does not apply for a construction permit and close on any construction financing within a three year period following the date of conveyance of the property from the DHADC to the Entity, the property will revert to the DHADC for subsequent resale.

Start of Construction: 60

Completion of Construction: 60

Sale of first affordable housing unit to low income household: 30 days after completion of construction

Sale of last affordable unit to low income households: 30 days after completion of first house

# **EXHIBIT A**

		1000		
75	30	Ca	me	ı

4534 Cherbourg

4549 Cherbourg

4640 Cherbourg

4559 Corregidor

2323 Fatima

2639 Fatima

2825 Gooch

2719 Pall Mall

7903 Trojan

#### **AGENDA ITEM #20**

**KEY FOCUS AREA:** Economic Vibrancy

AGENDA DATE: February 8, 2017

COUNCIL DISTRICT(S): 2, 6, 8

**DEPARTMENT:** Housing/Community Services

CMO: Alan Sims, Chief of Neighborhood Plus, 670-1611

**MAPSCO:** 43F K 44N S 47J 66N

# **SUBJECT**

Authorize (1) approval of the development plan submitted to the Dallas Housing Acquisition and Development Corporation by Confia Homes, L.L.C. for the construction of houses; (2) the sale of 6 vacant lots (list attached) from Dallas Housing Acquisition and Development Corporation to Confia Homes, L.L.C.; and (3) execution of a release of lien for any non-tax liens on the 6 properties that may have been filed by the City - Financing: No cost consideration to the City

# **BACKGROUND**

On June 18, 2003, Governor Perry signed the Urban Land Bank Demonstration Program Act. The Act allows the governing body of a municipality to adopt an Urban Land Bank Demonstration Program in which the officer charged with selling real property ordered sold pursuant to foreclosure of a tax lien may sell certain eligible real property by private sale to a land bank for the purpose of housing developments. The City Council then established the Dallas Housing Acquisition and Development Corporation (DHADC) as its land bank for the purpose of acquiring, holding and transferring unimproved real property under Subtitle A, Title 12, Local Government Code, Chapter 379C on January 28, 2004.

Confia Homes, L.L.C. has submitted a proposal and development plan to DHADC for 6 lots shown on the attached list. The DHADC board of directors has approved the development plan and sale of the 6 lots, subject to City Council approval. This item will authorize City Council approval of the development plan submitted by Confia Homes, L.L.C. to DHADC, the sale of those lots from DHADC to Confia Homes, L.L.C. and the release of lien for any non-tax liens that may have been filed by the City. The vacant lots were purchased by DHADC from a Sheriff's sale pursuant to foreclosure of tax liens and any non-tax liens. DHADC's Deed without Warranty to Confia Homes, L.L.C. will contain a reverter that returns the property to DHADC if a construction permit is not applied for by Confia Homes, L.L.C. and construction financing is not closed within three years of conveyance.

# **BACKGROUND** (continued)

Confia Homes, L.L.C. will build houses on the lots. The approximate square footage and sales prices of the houses will be from 1,236 to 1,600 square feet and from \$109,900 to \$134,900. The lots will be deed restricted for sale to eligible families.

DHADC will receive \$30,000.00 for the sales price of the vacant lots to Confia Homes, L.L.C., as calculated from the 2016-17 Land Bank Plan approved by City Council.

# PRIOR ACTION/REVIEW (COUNCIL, BOARDS, COMMISSIONS)

On January 28, 2004, by Resolution No. 04-0458, City Council established DHADC as its land bank for the purpose of acquiring, holding and transferring unimproved real property for the purpose of promoting the development of housing as allowed under Chapter 379C of the Texas Local Government Code.

On September 19, 2016, the Housing Committee was briefed regarding the Urban Land Bank Demonstration Program which outlined the process and status of the program.

On October 20, 2016, the DHADC board of directors approved the development plan and sale of 10 lots from DHADC to Confia Homes, L.L.C.

Information about this item was provided to the Housing Committee on December 5, 2016.

On December 14, 2016, this item was deferred by Councilmember Tiffinni Young.

On January 11, 2017, this item was deferred by Councilmember Deputy Mayor Pro Tem Erik Wilson.

#### FISCAL INFORMATION

No cost consideration to the City

#### **DEVELOPER**

Confia Homes, L.L.C.

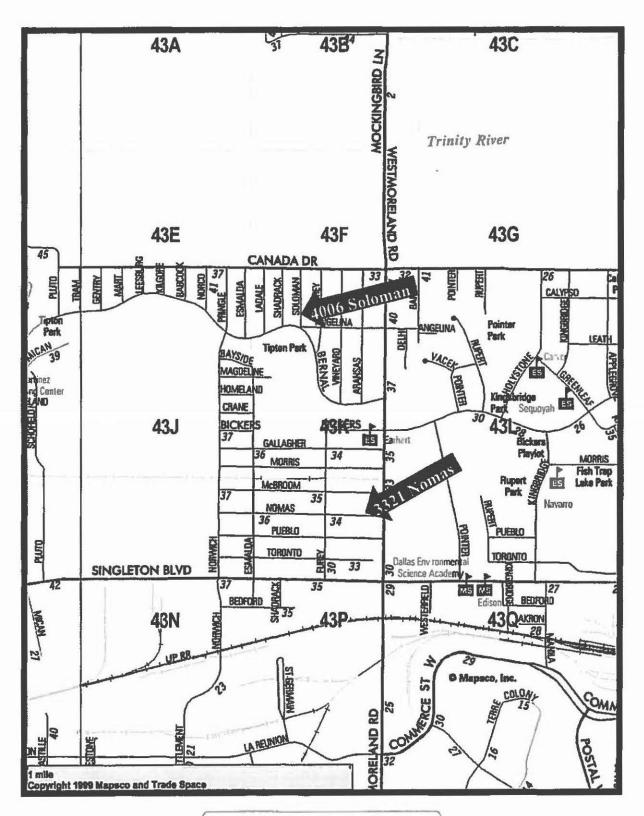
RobertsCarrillo Management, Inc., Manager Kenneth E. Roberts, Chief Operating Officer Ricardo Alonso-Carrillo, President

#### **MAPS**

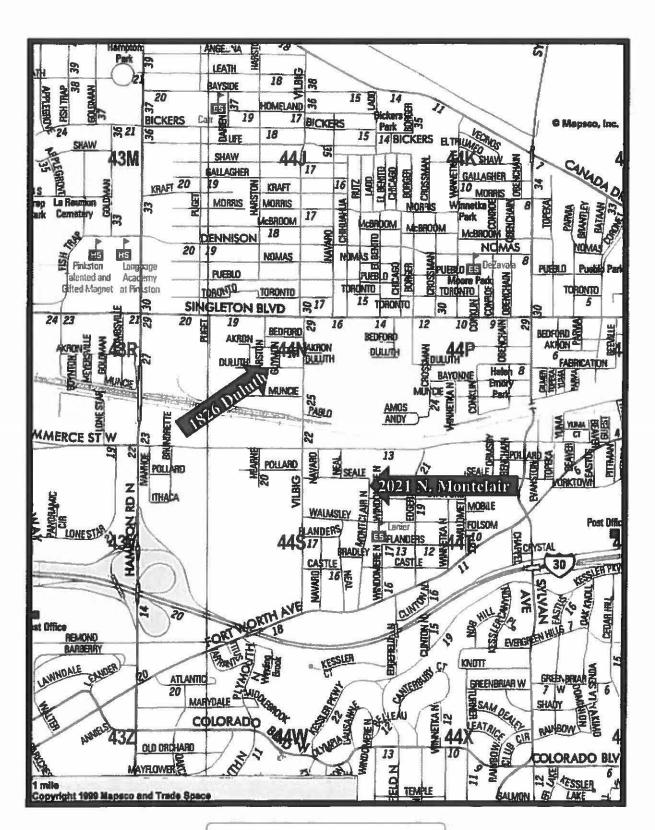
Attached

# Land Bank (DHADC) Sale of Lots to Confia Homes, L.L.C.

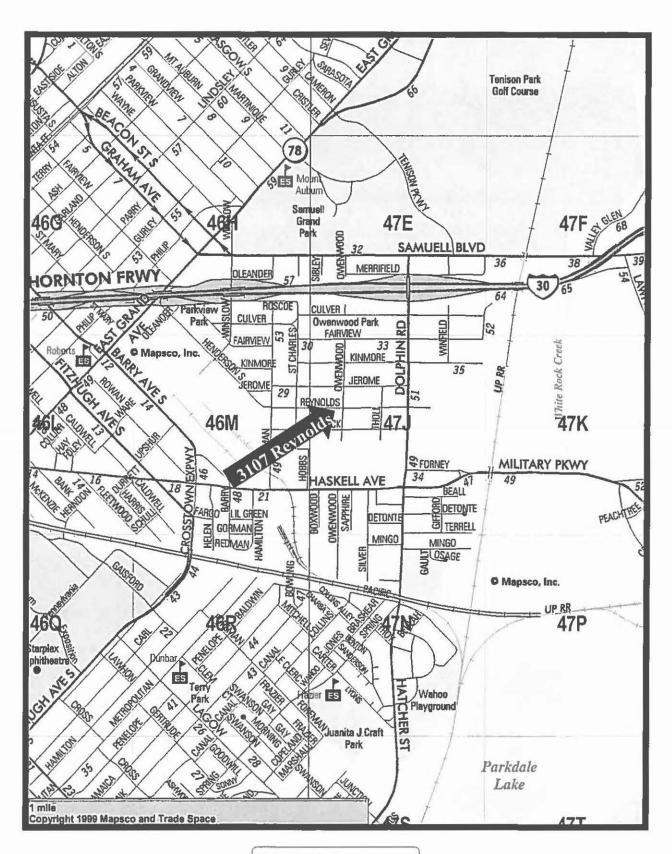
Property Address	<u>Mapsco</u>	Council <u>District</u>	Amount of Non-Tax Liens
1. 3107 Reynolds	47J	2	\$39,303.21
2. 2021 N. Montclair	44S	6	\$14,082.47
3. 1826 Duluth	44N	6	\$ 2,868.55
4. 3321 Nomas	43K	6	\$15,150.73
5. 2611 Kool	66N	8	\$ 7,948.74
6. 4006 Soloman	43F	6	\$17,372.42



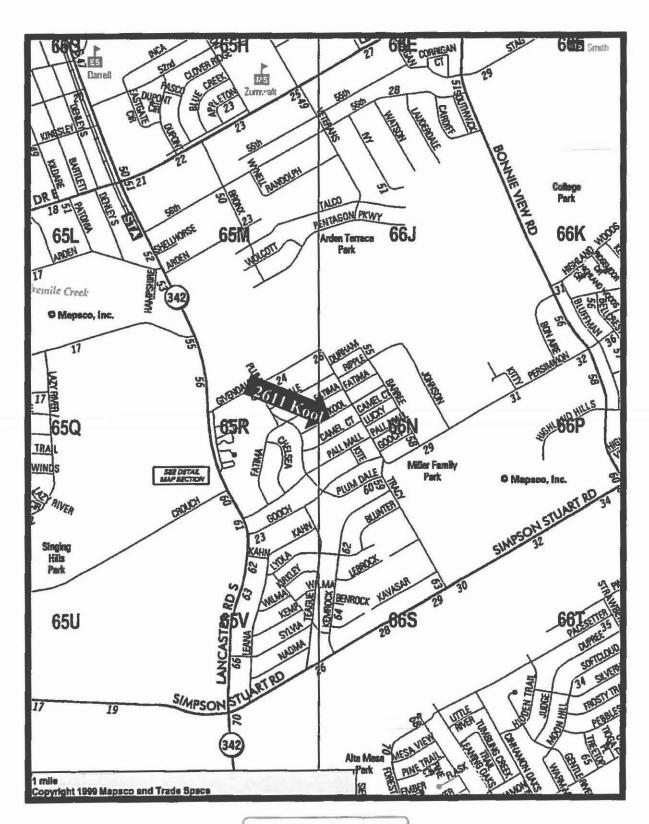
**MAPSCO 43F & 43K** 



**MAPSCO 44N & 44S** 



**MAPSCO 47J** 



**MAPSCO 66N** 

WHEREAS, on January 28, 2004, City Council established the Dallas Housing Acquisition and Development Corporation (DHADC) as its land bank for the purpose of acquiring, holding and transferring unimproved real property under Subtitle A, Title 12, Local Government Code, Chapter 379C, by Resolution No. 04-0458; and

WHEREAS, Confia Homes, L.L.C. submitted a proposal and development plan to DHADC for 6 lots shown on Exhibit "A" and the DHADC Board has approved the development plan and sale, subject to City Council approval; and

**WHEREAS,** City Council desires to approve the development plan shown on Exhibit "B" indicating the approximate square footage and sales price ranges of the proposed houses submitted by Confia Homes, L.L.C. and authorize the sale of 6 lots from DHADC to Confia Homes, L.L.C. to build houses;

# NOW, THEREFORE,

#### BE IT RESOLVED BY THE CITY COUNCIL OF THE CITY OF DALLAS:

**Section 1.** That the development plan shown on Exhibit "B" indicating the approximate square footage and sales price ranges of the proposed houses submitted by Confia Homes, L.L.C. and the sale of 6 lots shown on Exhibit "A" from DHADC to Confia Homes, L.L.C. is approved.

**Section 2.** That the City Manager, upon approval as to form by the City Attorney, is authorized to execute a Deed without Warranty and releases of lien for any non-tax liens that may have been filed by the City on the lots shown on Exhibit "A".

**Section 3.** That this resolution shall take effect immediately from and after its passage in accordance with the provisions of the Charter of the City of Dallas, and it is accordingly so resolved.

# EXHIBIT "A"

	T	LAND BANK PROPERTY		
PARCEL NUMBER	STREET ADDRESS LEGAL DESCRIPTION	QUALIFIED PURCHASER	NUMBER OF HOMEOWNER UNITS	SALE AMOUNT
-	<b>3107 Reynolds</b> Lot 22, Parkview Annex Addition Block D/2134	Confia Homes, L.L.C.	-	\$5,000.00
2	<b>2021 N. Montclair</b> Lot 8, Cedar Dale Addition Block 3961	Confia Homes, L.L.C.	1	\$5,000.00
	<b>1826 Duluth</b> Lot 6, Riggins College Park Addition Block H/7238	Confia Homes, L.L.C.	1	\$5,000.00
4	<b>3321 Nomas</b> Lot 33, Westmoreland Park Addition Block 2/7144	Confia Homes, L.L.C.	1	\$5,000.00
S	<b>2611 Kool</b> Lot 14, Carver Heights Addition Block 9/6889	Confia Homes, L.L.C.	1	\$5,000.00
9	<b>4006 Soloman</b> Lot 2, Westmoreland Park No. 3 Addition Block 187146	Confia Homes, L.L.C.	1	\$5,000.00
TOTAL				\$30,000.00

#### **EXHIBIT B**

# SECTION II: DEVELOPMENT PLAN

# A. DESCRIPTION OF THE LAND REQUESTED FOR DEVELOPMENT

(1) Number of lots requested in this proposal. 6	
(2) Provide the property address and legal description of the land requirements (the "Property").	ested (attach extra sheets if necessary)
See Attachment # 2.	
B. DESCRIPTION OF PROPOSED HOUSES ENTITY W	ILL CONSTRUCT
At least 25% of the Land Bank properties sold during any given fiscal restricted for sale to households with gross annual incomes not greater 30% of the Land Bank properties sold during any given fiscal year to be for sale to households with gross annual incomes between 81% and 113 Land Bank properties sold during any fiscal year to be developed shall households with gross annual incomes at 80% AMFI or less.)	than 60% of AMFI. No more than e developed shall be deed restricted 5% of AMFI. (At least 70% of the
Single Family Home (to be sold to low income households at 60	% or less of AMFI):
	ached Attached hich sides Low Income Buyer
Single Family Home (to be sold to low income households at 80	% or less of AMFI):
Number of homes to be built 1  Square Footage range of each home 1,236-1,600  Number of Bedrooms/Baths in each home 3 or 4 /2 or 1  Number of Garages 0 or 1 Number of Carports 0 or 1 Det  Type of Exterior Veneer Brick and Siding W  Your Sales Price range without Subsidies to Qualified	hich sides Brick - FR, Siding - R
Single Family Home (to be sold to low income households between	een 81% and 115% of AMFI):
Number of Garages or 1 Number of Carports or 1 Deta	hich sides Brick - FR, Siding - R

Attach extra sheet(s) breaking out above information for each different model of home.

PROVIDE FLOOR PLANS AND ELEVATIONS.

#### C. CONSTRUCTION TIMETABLE

State the number of days it will take you to complete construction and sale of improved Property from the date of obtaining the executed deed from DHADC. Attach a schedule, if you desire. The deed conveying property sold by DHADC will include a right of reverter so that if the Entity does not apply for a construction permit and close on any construction financing within a three year period following the date of conveyance of the property from the DHADC to the Entity, the property will revert to the DHADC for subsequent resale.

Start of Construction: 30 days after receiving the deed to the property
Completion of Construction: 120 days after start of construction
Sale of first affordable housing unit to low income household: 30 days after completion of construction
Sale of last affordable unit to low income households: 120 days after completion of first house



# Attachment # 2 - Land Requested for Development

Address	Legal Description
3107 Reynolds	BLK D/2134 LT 22, PARK VIEW ANNEX
2021 Montclair	BLK 3961 LT 8, CEDAR DALE
1826 Duluth	BLK H/7238 LT 6, COLLEGE PARK (RIGGINS)
3321 Nomas	BLK 2/7144 LT 33, WESTMORELAND PARK

2611 Kool	BLK 9/6889 LT 14, CARVER HEIGHTS
4006 Soloman	BLK 18/7146 LT 2, WESTMORELAND PARK NO 3

#### **AGENDA ITEM #21**

**KEY FOCUS AREA:** Economic Vibrancy

AGENDA DATE: February 8, 2017

COUNCIL DISTRICT(S): 3

**DEPARTMENT:** Office of Economic Development

CMO: Mark McDaniel, 670-3256

MAPSCO: 61B E F

# **SUBJECT**

Authorize a Chapter 380 e-commerce sales tax grant agreement with Chewy, Inc., a Delaware Corporation, to provide a 10-year e-commerce grant equal to 50 percent of the e-commerce sales taxes paid annually by Chewy.com customers to the City of Dallas for a ten year period beginning March 1, 2017 through February 28, 2027 from its leased facility at 7243 Grady Niblo Road in Dallas, in accordance with the City's Revised Public/Private Partnership Program - Revenue: First year revenue estimated at \$400,000; ten-year revenue is not capped but is estimated to be approximately \$7,015,939 (Estimated ten-year grant agreement payment of \$7,015,939) - Financing: Current Funds (subject to future appropriations)

# **BACKGROUND**

For the past several months, City staff has been in discussions with Chewy, Inc., a Delaware Corporation ("Chewy") regarding a 10-year lease of an approximately 660,000 square foot distribution and warehouse facility ("Facility") at 7243 Grady Niblo Road in the Mountain Creek area of Southern Dallas within Reinvestment Zone No. 83. The facility is owned by CH Realty VI/I Dallas Mt Creek I, LP ("CH Realty"), a Crow Holdings Capital limited partnership, who secured through assignment of Resolution No. 14-0550 a 10-year, 90-percent real property tax abatement with the City of Dallas on March 26, 2014. Chewy has leased the facility from CH Realty based upon the anticipation of favorable City Council consideration of the requested e-commerce sales tax grant incentive.

Chewy has committed that approximately \$8 million in real property improvements, including hard and soft costs, will be spent to develop the site to accommodate their operational needs. Approximately \$5 million in business personal property (including machinery, equipment, furniture and fixtures) will be on-site by December 31, 2017 with an additional \$9 million in business personal property on-site by 2020.

# **BACKGROUND** (Continued)

Furthermore, Chewy anticipates the employment of at least 600 full-time equivalent ("FTE") employees at the facility with an average annual wage of \$29,895. The employment of at least 600 FTE employees will be achieved with the following schedule: 330 FTE employees by December 31, 2017, 460 FTE employees by December 31, 2019.

Founded in 2011, Chewy is an on-line retailer based in Dania Beach, Florida. In addition to its headquarters in Florida, Chewy also maintains fulfillment centers in Nevada, Pennsylvania, and Indiana. The company offers around 30,000 items for dog and cats including food, treats, and supplies. The company also offers water care, filters and media, cleaning and maintenance, cages and accessories, litter and nesting, perches, grooming and health products for a wide range of animals. The company was formerly known as Chewy.com, LLC.

The proposed e-commerce 380 grant will be paid annually during the 10-year term subject to annual verification and audit of the company's e-commerce sales tax collections and subject to annual appropriation. Also, the e-commerce grant agreement shall provide that Chewy will secure a 10-year lease of the facility at 7243 Grady Niblo Road and invest \$5,000,000 in business personal property (non-inventory/furniture, fixtures and equipment) by December 31, 2017. Additionally, the e-commerce grant will require that Chewy meet the 600 FTE job creation schedule as described above or the incentives will be reduced as follows: For any given year that Chewy would maintain fewer than the required jobs but at least 50 percent of the required jobs, then the e-commerce grant will be reduced by half. However, should Chewy maintain less than 50 percent of the jobs required in a given year, the company will not be eligible for the described incentive in that year. A failure by Chewy to maintain a minimum of 50 percent of the jobs for two successive years will result in termination of the e-commerce 380 grant agreement.

Chewy anticipates annual taxable e-commerce (on-line) sales to begin at approximately \$80 million in Year 1 of the facility and is estimated to exceed \$177 million by Year 10. Total taxable sales over the 10-year period is estimated to exceed \$1.4 billion with approximately \$14 million (or one percent) estimated to be collected as revenue by the City of Dallas. As such, the 10-year e-commerce grant (calculated based on sales taxes paid by Chewy customers beginning by April, 2017), is estimated to result in a grant of approximately \$7 million to Chewy over the 10-year period with the City estimated to retain approximately \$7 million in sales taxes over the same 10-year period.

Annual e-commerce sales taxes will be collected by Chewy and remitted to the state each year. The e-commerce 380 grant will be subject to annual verification and audit of Chewy sales tax collections and annual appropriation by the City Council.

# **BACKGROUND** (Continued)

Chewy has currently negotiated a 120 month base (10-year) lease with CH Realty (expiring January 31, 2027). Chewy request City Council consideration of the proposed e-commerce sales tax grant.

Net fiscal impact from the project after incentives is estimated at \$1,833,093 over 10 years and \$21,834,541 over 20 years. This proposed project conforms to minimum eligibility criteria for the City's Public/Private Partnership Program Guidelines and Criteria as it has a private investment exceeding \$1 million and creates more than 25 jobs. Staff recommends the proposed incentive be approved.

# **ESTIMATED SCHEDULE OF PROJECT**

Began property/tenant improvements December 2016
Complete property/tenant improvements March 2017

# PRIOR ACTION/REVIEW (COUNCIL, BOARDS, COMMISSIONS)

Information about this item was provided to the Economic Development Committee on January 17, 2017.

# **FISCAL INFORMATION**

\$7,015,939 - Current Funds (Based on e-commerce sales taxes) (subject to future appropriations)

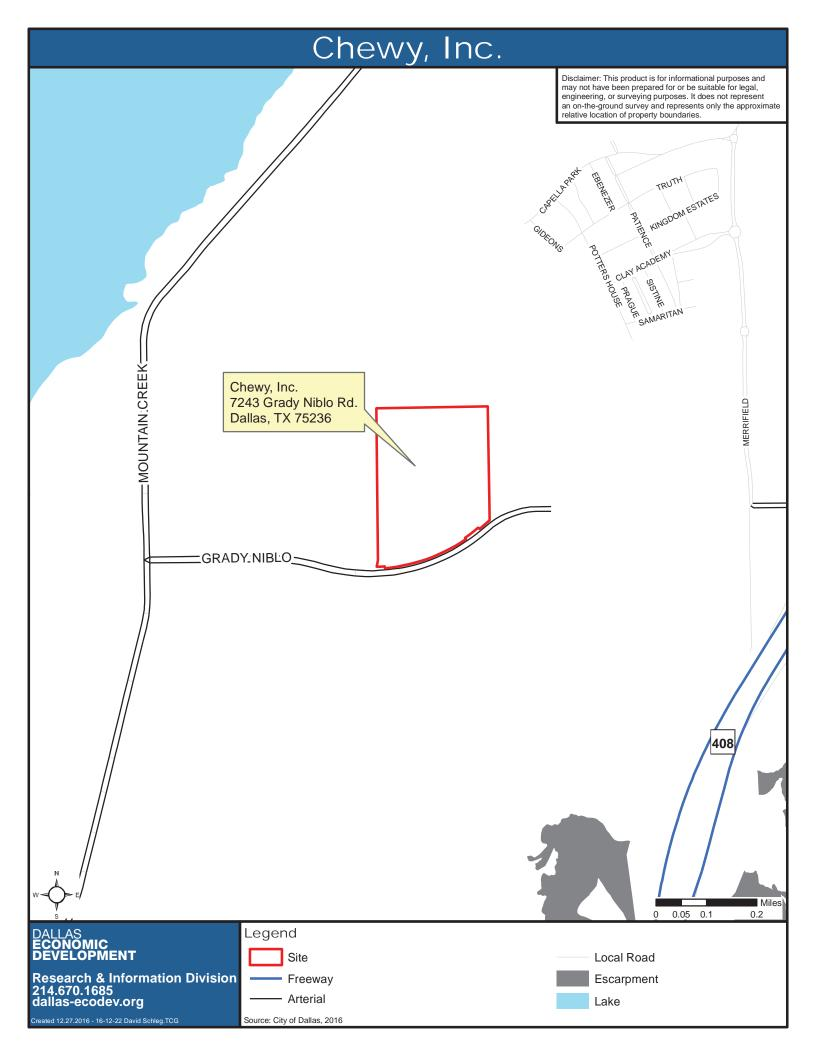
# **OWNER**

Chewy, Inc., a Delaware Corporation

Jim Grube, Chief Financial Officer

#### MAP

Attached.



**WHEREAS**, the City recognizes its role in economic development and the importance of expanding its employment and tax base; and

WHEREAS, many municipalities within the Dallas-Fort Worth region have economic development programs to compete with the City of Dallas for e-commerce retail facilities; and

**WHEREAS**, site selection decisions made by developers and businesses are often significantly influenced by a municipality's ability to provide competitive economic development incentives; and

**WHEREAS**, the City desires to support and secure new retail within the City of Dallas, providing employment opportunities and local sales tax revenue that e-commerce retail will bring for Dallas residents; and

WHEREAS, the proposed development will not occur within the City of Dallas without an offer of economic development incentives from the City of Dallas; and

**WHEREAS,** on March 26, 2014, the City Council authorized the creation of Reinvestment Zone No. 83; and

WHEREAS, the City Council pursuant to Resolution No. 14-0550 as approved on March 26, 2014 and as amended on June 11, 2014, by Resolution No. 14-0941 authorized a real property tax abatement agreement with Courtland Group, LLC's Phase II Improvements, as assigned to CH Realty VI/I Dallas Mt Creek I, LP, for added value to real property located at 7243 Grady Niblo Road within Reinvestment Zone No. 83; and

WHEREAS, on December 14, 2016, the City Council authorized the continuation of its Public/Private Partnership Program - Guidelines and Criteria, which established certain guidelines and criteria for the use of City incentive programs for private development projects; and (2) established programs for making loans and grants of public money to promote local economic development and to stimulate business and commercial activity in the City of Dallas pursuant to the Economic Development Programs provisions under Chapter 380 of the Texas Local Government Code, (the "Act"); and

WHEREAS, the City desires to enter into an e-commerce sales tax grant agreement with Chewy, Inc., a Delaware Corporation, ("Chewy") regarding a lease of a new distribution and warehouse facility located on approximately 38.6495 acres within Reinvestment Zone No. 83, attached hereto as Exhibit A (Metes and Bounds) and depicted on the attached site map as Exhibit B (Map - the "Property").

# NOW, THEREFORE,

#### BE IT RESOLVED BY THE CITY COUNCIL OF THE CITY OF DALLAS:

**Section 1.** That the City Manager, upon approval as to form by the City Attorney, is hereby authorized to execute a Chapter 380 e-commerce sales tax grant agreement with Chewy, Inc., a Delaware Corporation, to provide a 10-year e-commerce grant equal to 50 percent of the e-commerce sales taxes paid annually by Chewy.com customers to the City of Dallas for a ten year period beginning March 1, 2017 through February 28, 2027 from its leased facility at 7243 Grady Niblo Road in Dallas, in accordance with the City's Revised Public/Private Partnership Program.

**Section 2.** That the e-commerce sales tax grant agreement shall provide an annual rebate of an amount not to exceed 50% of sales taxes paid to the City of Dallas from e-commerce sales originating at the proposed facility located within Reinvestment Zone No. 83, attached hereto as **Exhibit A (Metes and Bounds)** and depicted on the attached site map as **Exhibit B (Map - the "Property")** for a period not to exceed 10 years (120 months). The effective date will be the first day of the month following the month of an issued Certification of Occupancy for the facility.

**Section 3.** That the City will create a specific program grant collection fund for this specific Chapter 380 e-commerce sales tax incentive with Chewy which will serve as the sole funding source for this grant.

**Section 4.** That the e-commerce sales tax grant agreement shall provide that Chewy will secure a 10 year lease of a distribution/warehouse facility ("Facility") at the Property on or before March 1, 2017, invest \$5,000,000 in business personal property (non-inventory/furniture, fixtures & equipment) by December 31, 2017, and provide for the employment of at least 600 full-time equivalent ("FTE") employees at the Facility. The employment of at least 600 FTE employees will be achieved with the following schedule: 330 FTE employees by December 31, 2017, 460 FTE employees by December 31, 2018, and 600 FTE employees by December 31, 2019.

**Section 5.** That grant payments, upon meeting on-going program compliance, will be paid annually on or before December 31 during the tax calendar term of the final program agreement. Yearly grant payments will be based upon sales taxes received to the City of Dallas within the 12 month yearly cycle between July and June.

Due to the current anticipated March 1, 2017 occupancy date by Chewy, and subject to all City terms and conditions being met, grant payments are anticipated as of this resolution date to be made upon the following program payment sales tax calendar:

### Section 5. (Continued)

Payment Year 1: March 1, 2017 – June 30, 2017 (4 Months)

Grant Payment - December 31, 2017

Payment Year 2-9: July 1 – June 30 (12 Months)

Grant Payment – December 31 of Payment Year 2-9

(Years 2018-2026)

Payment Year 10: July 1, 2026 – February 28, 2027 (8 Months)

Grant Payment - December 31, 2027

The anticipated program payment sales tax calendar noted is subject to change contingent upon the final project occupancy date of the facility by Chewy. The Director of Economic Development, or his appointed designee, is hereby authorized to finalize and approve the grant payment program schedule with Chewy upon finalization of the occupancy date.

**Section 6.** That the grant is subject to annual verification, audit or other necessary procedures deemed appropriate by the City to verify the company's e-commerce sales tax collections. The Economic Development Director, in consultation with the City's Chief Financial Officer and Budget Director, is authorized to make appropriate arrangements with Chewy to meet the audit requirement in order to fulfill the purposes described herein.

**Section 7.** That subject to audit verification and annual appropriations, e-commerce sales taxes paid annually by Chewy customers to the City of Dallas, Texas, originating at the proposed facility, shall be deposited into Fund 0680, Department ECO, Unit 6696, RSRC 6100 in accordance with the terms of the Chapter 380 e-commerce sales tax grant agreement.

**Section 8.** That should tenant(s) of the property in any given year maintain less than the required jobs but at least 50 percent of the required jobs, then the grant amount will be reduced by half. However, should tenant(s) maintain less than 50 percent of the jobs required in a given year, the company will not be eligible for the described grant that year. A failure to maintain a minimum of 50 percent of the jobs for two successive years will result in termination of the grant agreement.

**Section 9.** That the E-Commerce Sales Tax Grant with Chewy is personal to Chewy and it cannot be sold or assigned to non-affiliated companies without City Council approval.

**Section 10.** That the Chief Financial Officer is hereby authorized to encumber and disburse funds subject to future appropriations from: Fund 0680, Department ECO, Unit 6701, Object 3016, Activity PPPF, Encumbrance No. ECO6701D302, Vendor No. VS93584.

## February 8, 2017

**Section 11.** That this resolution shall take effect immediately from and after its passage in accordance with the provisions of the Charter of the City of Dallas, and it is accordingly so resolved.

### Exhibit A – Metes and Bounds

DESCRIPTION, of a 40.770 acre tract of land situated in the Field Secrest Survey, Abstract No. 1379 and the Aaron B. Wilson Survey, Abstract No. 1550, Dallas County, Texas and in City Block 8720, Official Numbers of the City of Dallas, Texas; said tract being part of that certain tract of land described in Special Warranty Deed to CH REALTY VI/I DALLAS MT. CREEK I, L.P. recorded in Instrument No. 201400171934 of the Official Public Records of Dallas County, Texas; said 40.770 acre tract being more particularly described as follows:

COMMENCING, at a 1/2-inch iron rod with "PACHECO KOCH" cap found for corner at the northeast terminus of Grady Niblo Road (a 107-foot wide right-of-way, Volume 2003094, Page 1427, Deed Records of Dallas County, Texas); said point being the southwest corner of said CH Realty tract, the northwest corner of that certain tract of land described in Warranty Deed to the City of Dallas recorded in Instrument No. 201400165702 of said Official Public Records (said tract of land being described in Exhibit "A" of said Warranty Deed as Street Right-of-Way Dedication), the southeast corner of Lot 1, Block 8720, Mountain Creek Business Park Phase 1, Industrial Park, an addition to the City of Dallas, Texas according to the plat recorded in Volume 2003012, Page 246 of said Deed Records and the beginning of a non-tangent curve to the right;

THENCE, along the south, the southwest and the south lines of said CH Realty tract and the north, the northeast and north lines of said City of Dallas tract, the following two (2) calls:

In an easterly direction, along said curve to the right, having a central angle of 17 degrees, 23 minute, 22 seconds, a radius of 1,883.50 feet, a chord bearing and distance of South 81 degrees, 58 minutes, 02 seconds East, 569.46 feet, an arc distance of 571.65 feet to a 1/2-inch iron rod with "PACHECO KOCH" cap found at the end of said curve; said point being the beginning of a reverse curve to the left;

In an easterly direction, along said curve to the left, having a central angle of 21 degrees, 42 minutes, 21 seconds, a radius of 1,776.50 feet, a chord bearing and distance of South 84 degrees, 07 minutes, 31 seconds East, 668.99 feet, an arc distance of 673.00 feet to a 1/2-inch iron rod with "PACHECO KOCH" cap found for corner at the POINT OF BEGINNING:

THENCE, departing the said south line of the CH Realty tract and the said north line of the City of Dallas tract, and into and across the said CH Realty tract, the following four (4) calls:

North 04 degrees, 58 minutes, 41 seconds West, a distance of 20.00 feet to a 1/2-inch iron rod with "PACHECO KOCH" cap found for corner; said point being the beginning of a non-tangent curve to the right;

In a westerly direction, along said curve to the right, having a central angle of 02 degrees, 47 minutes, 06 seconds, a radius of 1,756.50 feet, a chord bearing and distance of South 86 degrees, 24 minutes, 52 seconds West, 85.37 feet, an arc distance of 85.38 feet to a 1/2-inch iron rod with "PACHECO KOCH" cap found for corner at the end of said curve;

### Exhibit A – Metes and Bounds

North 13 degrees, 21 minutes, 07 seconds East, a distance of 70.76 feet to a 1/2-inch iron rod with "PACHECO KOCH" cap found for corner;

North 00 degrees, 38 minutes, 48 seconds West, a distance of 1,593.05 feet to a 1/2-inch iron rod with "PACHECO KOCH" cap found for corner in the north line of said CH Realty tract and the south line of that certain tract of land described in Special Warranty Deed to The Potter's House of Dallas, Inc. recorded in Volume 99063, Page 5361 of said Deed Records;

THENCE, North 89 degrees, 10 minutes, 29 seconds East, along the said north line of the CH Realty tract and the said south line of the Potter's House tract, a distance of 1,165.24 feet to a 1/2-inch iron rod with "PACHECO KOCH" cap found for corner; said point being the northeast corner of said CH Realty tract, the southeast corner of said Potter's House tract, the southwest corner of that certain tract of land described in General Warranty Deed to Clay Academy, Inc. recorded in Volume 2004159, Page 7653 of said Official Public Records and the northwest corner of that certain tract of land described in General Warranty Deed to The Potter's House of Dallas, Inc. recorded in Instrument No. 201100012615 of said Official Public Records;

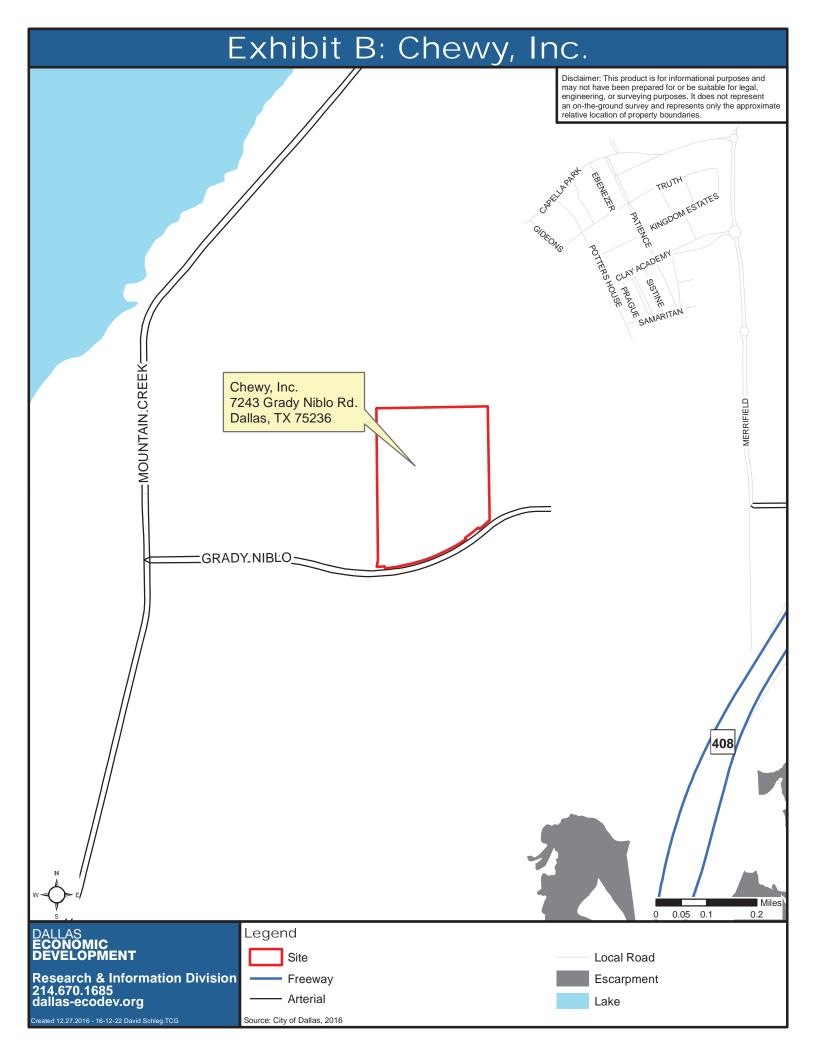
THENCE, South 00 degrees, 57 minutes, 56 seconds East, along the east line of said CH Realty tract and the west line of the last mentioned Potter's House tract, a distance of 1,191.15 feet to a 1/2-inch iron rod with "PACHECO KOCH" cap found for corner, said point being the southeast corner of said CH Realty tract and the northernmost corner of said City of Dallas tract;

THENCE, departing the said west line of the last mentioned Potter's House tract and along the southeast and south lines of said CH Realty tract and the northwest and north lines of said City of Dallas tract, the following two (2) calls:

South 49 degrees, 22 minutes, 03 seconds West, a distance of 123.73 feet to a 1/2-inch iron rod with "PACHECO KOCH" cap found at the beginning of a tangent curve to the right;

In a southwesterly direction, along said curve to the right, having a central angle of 35 degrees, 39 minutes, 16 seconds, a radius of 1,776.50 feet, a chord bearing and distance of South 67 degrees, 11 minutes, 41 seconds West, 1,087.74 feet, an arc distance of 1,105.49 feet to the POINT OF BEGINNING;

CONTAINING, 1,775,924 square feet or 40.770 acres of land, more or less.



### **AGENDA ITEM #22**

**KEY FOCUS AREA:** Economic Vibrancy

AGENDA DATE: February 8, 2017

COUNCIL DISTRICT(S): 14

**DEPARTMENT:** Sustainable Development and Construction

CMO: Mark McDaniel, 670-3256

MAPSCO: 36 Y

### **SUBJECT**

Authorize an historic preservation tax exemption for the Lakewood Theater building located at 1825 Abrams Road for a ten-year period on the added value of the land and structure - Revenue Foregone: First year tax revenue foregone estimated at \$7,825 (Estimated revenue foregone over ten years is \$78,250)

### **BACKGROUND**

Article XI of the Dallas Development Code established the Historic Preservation Tax Incentive Program, which allows property owners to receive tax exemptions for restorations of historic properties. The Historic Tax Incentive Program was reviewed and approved by the Dallas City Council on November 26, 2007. Revisions to the program were approved by City Council on December 9, 2015, by Ordinance No. 29953. Dallas Development Code Section 11.201(e) requires City Council to review any exemption over \$50,000. The City Council may approve or deny any portion of the exemption over \$50,000.

The Lakewood Theater, built in 1938, and addressed at 1825 Abrams Road northeast of downtown Dallas, was designated a City of Dallas landmark in September 2016.

The architect, Norman Alston, has applied for a historic tax exemption on behalf of the owner of the theater in support of approximately \$1 million in investment to rehabilitate the building. The building qualifies under the "Citywide" exemption which allows for exemption of the city portion of the property taxes on the added value for up to a ten year period. To qualify for this exemption, the cost of rehabilitation must exceed 50 percent of the pre-rehabilitation value of the structure.

The 2015 Dallas Central Appraisal District appraised value for the 1825 Abrams Road account is \$290,000, with an improvement value of \$36,170 and land value of \$253,830. The applicant is therefore required to invest approximately \$18,085 into the property to qualify for the exemption. The total estimated project cost is approximately \$1,000,000.

### **BACKGROUND** (Continued)

The owner will continue to pay taxes on the pre-rehabilitation value. The 2015 City of Dallas taxes are estimated to be \$2,269. Currently the building stands vacant, and the applicant has proposed to redevelop the historic building into restaurant and retail space.

The new value after completion is estimated to be \$1,290,000. Without accounting for any increase in value due to appreciation, it is estimated that the annual City tax assessment at the end of the exemption period will be \$10,094.

Prior to the initiation of the tax abatement, verification of expenditures is required. The Historic Development Program requires that an applicant submit receipts, copies of checks, bank draws, or other information that documents the required expenditures.

The applicant must also provide evidence to show that there are no delinquent property taxes, city fees, fines or penalties on the property. The owner has signed an affidavit stating that they are current on their taxes and do not owe any city fees, fines, or penalties.

The Lakewood Theater is not in a TIF district, and the owner has not applied for TIF funds for this building.

### PRIOR ACTION/REVIEW (COUNCIL, BOARDS, COMMISSIONS)

On September 14, 2016, City Council established Historic Overlay District No. 148 (the Lakewood Theater) by Ordinance No. 30192.

On December 5, 2016, the Landmark Commission approved the certificate of eligibility for the Lakewood Theater.

Information about this item was provided to the Economic Development Committee on January 17, 2017.

### FISCAL INFORMATION

Revenue Foregone: First year tax revenue foregone estimated at \$7,825 (Estimated revenue foregone over ten years is \$78,250)

### **OWNERS**

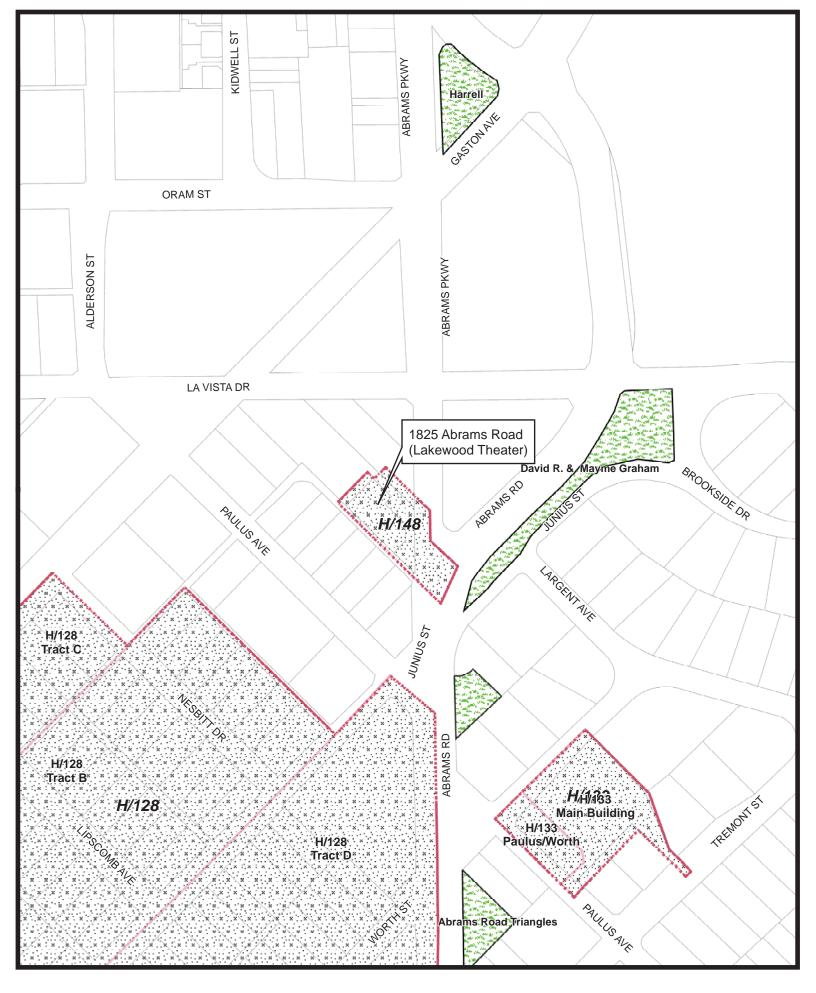
Willingham W W III

Willingham W W III TR

Gartner 720 Ltd

## <u>MAP</u>

Attached



Printed Date: 1/3/2017

**WHEREAS,** Article XI of the Dallas Development Code establishes historic preservation tax exemptions and economic development incentives for historic properties to encourage the revitalization and restoration of the city's historic structures; and

**WHEREAS,** Dallas Development Code Section 51A-11.201(e) requires that the City Council review and approve, by resolution any portion of the application for a historic preservation tax exemption over \$50,000; and

**WHEREAS,** the property located at 1825 Abrams Road, account number 00000183373000000, is a contributing structure that retains its essential architectural integrity of design and whose architectural style is typical of or integral to Historic Overlay District No. 148 (the Lakewood Theater Historic District); and

**WHEREAS**, the property is eligible for a city tax exemption based upon rehabilitation of a historic property for a ten-year period on the added value of the structure and land value, which will total an estimated \$78,250; and

**WHEREAS,** on December 5, 2016, the Landmark Commission determined that the property is eligible for a city tax exemption; and

WHEREAS, the rehabilitation project must be completed within three years after the Landmark Commission made its determination of eligibility; and

**WHEREAS**, the property owner has complied with all of the requirements for the city tax exemption, including submitting proof that property taxes and any city fees, fines, or penalties are not delinquent on the property; and

**WHEREAS**, the City Council finds that it is in the public interest to preserve this historic building;

NOW, THEREFORE,

### BE IT RESOLVED BY THE CITY COUNCIL OF THE CITY OF DALLAS:

**SECTION 1.** That the application for a historic preservation tax exemption over \$50,000 is approved on the added value of the structure and land value of the historic property for a ten-year period for the city portion of the taxes.

**SECTION 2.** That the rehabilitation project must be completed by December 4, 2019.

**SECTION 3.** That to receive the tax exemption, the owner must submit a final application to the Director of the Department of Sustainable Development and Construction that complies with Dallas Development Code Section 51A-11.201 proving that the rehabilitation requirements have been met and must thereafter make annual application to the appraisal district for the duration of the tax exemption.

**SECTION 4.** That if any portion of the historic structure is totally or partially demolished or significantly altered by the willful act or negligence of the owner or his representative in violation of the historic district preservation criteria, this tax exemption will terminate and the owner shall immediately repay to the City of Dallas all city property taxes foregone.

**SECTION 5.** That this resolution shall take effect immediately from and after its passage in accordance with the provisions of the Charter of the City of Dallas, and it is accordingly so resolved.

APPROVED AS TO FORM:	
LARRY E. CASTO, City Attorney	
ByAssistant City Attorney	

### **AGENDA ITEM #23**

**KEY FOCUS AREA:** Economic Vibrancy

AGENDA DATE: February 8, 2017

COUNCIL DISTRICT(S): 8

**DEPARTMENT:** Sustainable Development and Construction

CMO: Mark McDaniel, 670-3256

MAPSCO: 69A F; K

### **SUBJECT**

A public hearing to receive comments regarding an application for and an ordinance granting a CS Commercial Service District and a resolution accepting deed restrictions volunteered by the applicant on property zoned an R-7.5(A) Single Family District on the south line of Ravenview Road, east of Garden Springs Drive

Recommendation of Staff and CPC: Approval, subject to deed restrictions volunteered by the applicant

Z167-108(WE)

HONORABLE MAYOR & CITY COUNCIL WEDNESDAY, FEBRUARY 8, 2017

ACM: Mark McDaniel

FILE NUMBER: Z167-108(WE) DATE FILED: October 10, 2016

**LOCATION:** South line of Ravenview Road, east of Garden Springs Drive

COUNCIL DISTRICT: 8 MAPSCO: 69A-F, K

SIZE OF REQUEST: Approx. 8.1525 acres CENSUS TRACT: 171.01

**APPLICANT / OWNER:** Donny P. Brown, Inc.

**REPRESENTATIVE:** Audra Buckley

**REQUEST:** An application for a CS Commercial Service District with

deed restrictions volunteered by the applicant on property

zoned an R-7.5(A) Single Family District.

**SUMMARY:** The purpose of this request is to allow for the development

of warehouse uses on site. The applicant volunteered deed restrictions to prohibit various intrusive uses as well as provide a 20 foot setback on Ravenview Road and a 10 foot setback along the eastern property line. The Commercial Service District does not require a minimum setback along non-residential uses, but requires a 20 foot setback when a

CS District is adjacent to residential districts.

**CPC RECOMMENDATION:** Approval, subject to deed restrictions volunteered by

the applicant.

**STAFF RECOMMENDATION:** Approval, subject to deed restrictions volunteered by

the applicant.

### **BACKGROUND INFORMATION:**

- The request site is currently undeveloped.
- The applicant proposes to construct two warehouses on the site. The applicant owns a concrete company on the adjacent property to the west of the site.
- The applicant volunteered deed restrictions that will prohibit certain uses on site as well as provided a 20 foot front yard setback along Ravenview Road and a minimum 10 foot side yard setback along the eastern property line. The property on the eastern property line is zoned for non-residential uses but the additional setback will provide a sufficient landscape buffer between the proposed warehouse uses and future development on the adjacent properties.
- The land uses that abut the request site's western property line consist of a variety
  of commercial type uses. North of the request site, across Ravenview Road is
  undeveloped and the City of Bach Springs. West of the site is developed with single
  family dwellings that are non-conforming. The zoning districts east of the request
  site are an NS(A) Neighborhood Service District and an LO-1 Limited Office District.

**Zoning History:** There has not been any zoning changes requested in the past five years.

### **Thoroughfares/Streets:**

Thoroughfare/Street	Туре	Existing ROW	Proposed ROW
Ravenview Road	Local	60 ft.	60 ft.

<u>Traffic:</u> The Engineering Division of the Sustainable Development and Construction Department has reviewed the request and determined that the proposed development will not have a negative impact on the surrounding street system.

**COMPREHENSIVE PLAN:** The <u>fowardDallas! Comprehensive Plan</u> was adopted by the City Council in June 2006. The <u>fowardDallas! Comprehensive Plan</u> outlines several goals and policies which can serve as a framework for assisting in evaluating the applicant's request.

### **ECONOMIC**

### **GOAL 2.1 PROMOTE BALANCED GROWTH**

Policy 2.1.1 Ensure that zoning is flexible enough to respond to changing economic conditions

### Land Use:

	Zoning	Land Use
Site	R-7.5(A)	Undeveloped
North	R-10(A)	Undeveloped
South	CS-D-1	Mini-warehouse
East	LO-1, NS(A)	Undeveloped, Single Family
West	CS-D-1	Commercial / undeveloped

### **STAFF ANALYSIS:**

<u>Land Use Compatibility</u>: The approximately 8.1525 acre site is undeveloped and is adjacent to a variety of commercial type use to the west and single family dwellings to the east. The single family dwellings are non-conforming uses because the underlying zoning district is an NS(A) Neighborhood Service District. North of the request site, across Ravenview Road, is undeveloped and northwest is the City of Bach Springs.

The applicant's request for a CS Commercial Service District will allow for the construction of two warehouse uses and outside storage on site. The applicant owns an adjacent concrete company that is located within a CS Commercial Service District. The requested CS District will allow for additional inside storage and distribution of items on site. The outside storage material will be screened pursuant to the requirements in the Code. The applicant has also volunteered deed restrictions that will prohibit certain main uses from being developed on site as well as a 20 foot front yard setback on Ravenview Road and a minimum 10 foot side yard setback along the eastern property line.

Currently, the code does not require a minimum setback along non-residential district uses, but would require a 20 foot setback when a CS District is adjacent to residential districts. The only residential district is north of the request site, which is across Ravenview Road. Ravenview Road has approximately 60 feet of right-of-way. The applicant is sensitive to the any future residential development to the north and has volunteered a 20 foot setback along Ravenview Road to mitigate any impact the proposed warehouse may have on any residential developments.

The applicant's request to develop the site with warehouse use is consist with the type of commercial development in the surrounding area. The existing R-7.5(A) Single Family District is between a CS Commercial Service District and an NS(A) Neighborhood Service and LO-1 Limited Office District. The proposed extension of the CS District is consist with the adjacent zoning pattern and the volunteered deed restrictions should mitigate any negative impact the proposed use may have on the adjacent properties.

## Z167-108(WE)

The applicant has volunteered deed restriction to prohibit the following uses.

Bus or rail transit vehicle maintenance or storage facility	<ul> <li>Convenience store with drive- through</li> </ul>
<ul> <li>Commercial bus station and terminal</li> </ul>	Drive-in theater
Commercial cleaning or laundry plant	<ul> <li>General merchandise or food store greater than 3,500 square feet</li> </ul>
Medical or scientific laboratory	<ul> <li>General merchandise or food store 100,000 square feet or more</li> </ul>
<ul> <li>Technical school</li> </ul>	<ul> <li>Liquefied natural gas fueling station</li> </ul>
<ul> <li>Gas drilling and production</li> </ul>	Liquor store
<ul> <li>College, university, or seminary</li> </ul>	Pawn shop
Community service center	<ul> <li>Restaurant without drive-in or drive- through service</li> </ul>
Convent or monastery	<ul> <li>Restaurant with drive-in or drive- through service</li> </ul>
<ul> <li>Open-enrollment charter school or private school</li> </ul>	Swap shop or buy shop
<ul> <li>Lodging or boarding house</li> </ul>	Theater
<ul> <li>Carnival or circus</li> </ul>	Truck stop
<ul> <li>Financial institution with drive-in window</li> </ul>	Auto auction
<ul> <li>Medical clinic or ambulatory surgical center</li> </ul>	Freight terminal
<ul> <li>College dormitory, fraternity, or sorority</li> </ul>	<ul> <li>Petroleum product storage and wholesale</li> </ul>
Alcoholic beverage establishments	<ul> <li>Sand, gravel, or earth sales and storage</li> </ul>
Business school	Trade center
Commercial amusement (inside)	Vehicle storage lot
Commercial amusement (outside)	

## **Development Standards:**

DISTRICT		BACKS	Density	Height	Lot	Special	PRIMARY Uses
	Front	Side/Rear	,	Ū	Coverage	Standards	
R-7.5(A) – existing Single Family	25'	5'	1 Dwelling Unit/ 7,500 sq. ft.	30'	45%		Single family
CS - proposed Commercial Service	15' 0' on minor	20' adjacent to residential OTHER: No Min.	0.75 FAR overall 0.5 office/ lodging/ retail combined	45' 3 stories	80%	Proximity Slope Visual Intrusion	Commercial & business service, supporting retail & personal service & office

Z167-108(WE)

**Landscaping:** Landscaping of any development will be in accordance with Article X, as amended. The applicant will screen any outside storage materials per the requirements in the code.

<u>Parking:</u> The off-street parking requirement for a warehouse use is one space per 1,000 square feet of floor area up to 20,000 square feet, and one space per 4,000 square feet of floor area over 20,000 square feet.

## **CPC Action** (January 5, 2017)

**Motion:** It was moved to recommend **approval** of a CS Commercial Service District, subject to revised deed restrictions volunteered by the applicant on property zoned an R-7.5(A) Single Family District on the south line of Ravenview Road, east of Garden Springs Drive.

Maker: Haney Second: Houston

Result: Carried: 13 to 0

For: 13 - Anglin, Rieves, Houston, Davis, Shidid,

Anantasomboon, Haney, Jung, Schultz,

Peadon, Murphy, Ridley, Tarpley

Against: 0

Absent: 1 - Housewright Vacancy: 1 - District 7

Notices: Area: 400 Mailed: 24 Replies: For: 0 Against: 0

**Speakers**: For: Audra Buckley, 416 S. Ervay St., Dallas, TX, 75201

Against: None

## LIST OF OFFICERS

• Ronny Brown President, Treasurer and Director

• Danny K. Spoerl Vice President

## CPC PROPOSED DEED RESTRICTIONS

### DEED RESTRICTIONS

THE STATE OF TEXAS	)	
	)	KNOW ALL PERSONS BY THESE PRESENTS
COUNTY OF <u>DALLAS</u>	)	

Ι.

The undersigned, Donny P Brown, Inc., ("the Owner"), is the owner of the following described property ("the Property"), being in particular a tract of land out of the G.A. Cornaggy Survey, Abstract No. 369, and the William J. Snow Survey, Abstract No. 1348, City Block 8796, City of Dallas ("City"), Dallas County, Texas, and being that same tract of land conveyed conveyed to Owner by Kenneth Wayne Bracey by deed dated April 22, 2003, recorded in Volume 2003098, Page 8481, in the Deed Records of Dallas County, Texas and being more particularly described as follows:

### Exhibit A

II.

The Owner does hereby impress all of the Property with the following deed restrictions ("restrictions"), to wit:

- 1. The following main uses are prohibited:
  - (A) Commercial and business service uses.
    - -- Bus or rail transit vehicle maintenance or storage facility.
    - -- Commercial bus station and terminal.
    - -- Technical school.
  - (B) Industrial uses.
    - -- Gas drilling and production.
  - (C) Institutional and community service uses.
    - -- College, university, or seminary.
    - -- Community service center.
    - Convent or monastery.

Open-enrollment charter school or private school.

### (D) Miscellaneous uses.

-- Carnival or circus (temporary).

### (E) Office uses.

Financial institution with drive-in window.

### (F) Residential uses.

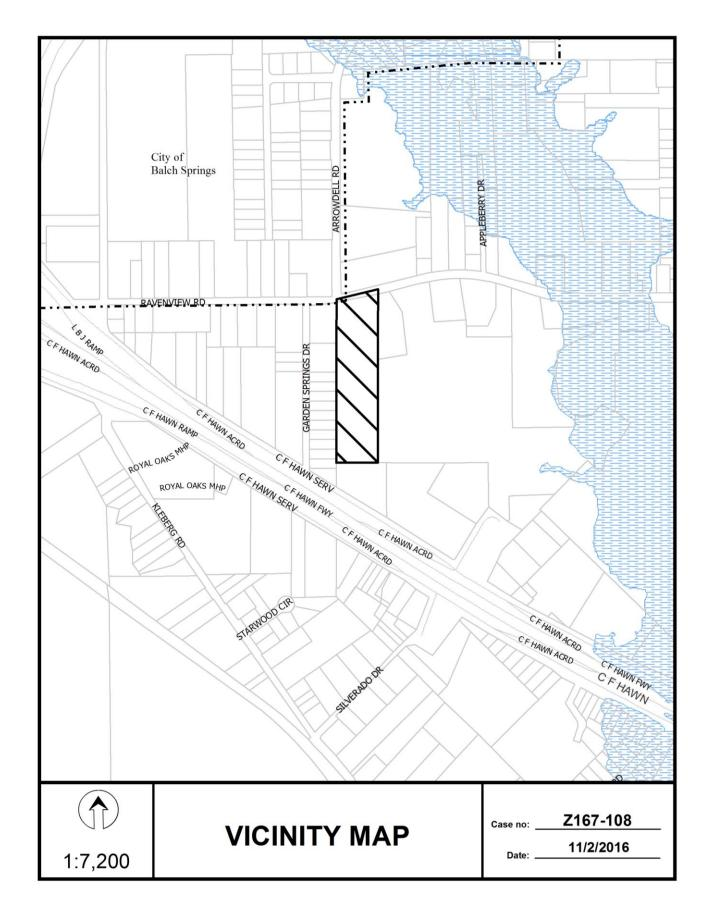
-- College dormitory, fraternity, or sorority house.

### (G) Retail and personal service uses.

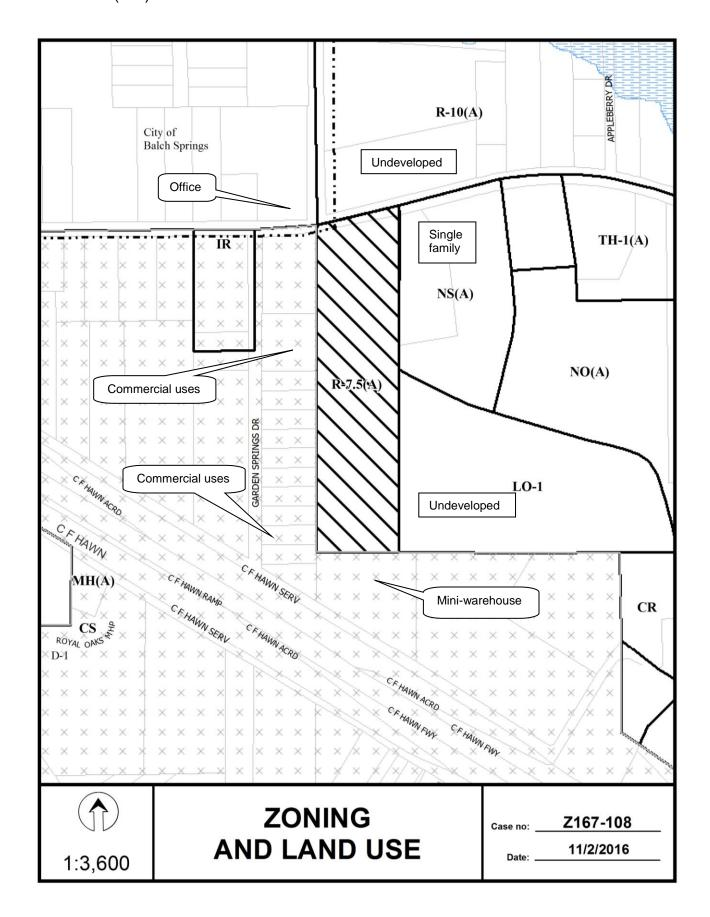
- -- Alcoholic beverage establishments.
- -- Business school.
- -- Commercial amusement (inside).
- -- Commercial amusement (outside).
- -- Convenience store with drive-through.
- -- Drive-in theater.
- -- General merchandise or food store greater than 3,500 square feet.
- -- General merchandise or food store 100,000 square feet or more.
- Liquefied natural gas fueling station.
- -- Liquor store.
- -- Restaurant without drive-in or drive-through service.
- -- Restaurant with drive-in or drive-through service.
- -- Swap or buy shop.
- -- Theater.
- -- Truck stop.

### (H) Wholesale, distribution, and storage uses.

- -- Auto auction.
- -- Freight terminal.
- -- Petroleum product storage and wholesale.
- -- Sand, gravel, or earth sales and storage.
- -- Trade center.
- -- Vehicle storage lot.
- 2. The minimum setback along Ravenview Road is 20 feet.
- 3. A minimum 10 foot landscape buffer must be provided along the eastern boundary of the property.







### **CPC RESPONSES**



## Notification List of Property Owners

### Z167-108

24 Property Owners Notified 0 Property Owners in Favor 0 Property Owners Opposed

Reply	Label #	Address		Owner
	1	11644	RAVENVIEW RD	BROWN DONNY P INC
	2	1905	GARDEN SPRINGS DR	MUNIZ J RAMON
	3	1835	GARDEN SPRINGS DR	MUNIZ RAMON
	4	1829	GARDEN SPRINGS DR	A & M HAULERS LLC
	5	11661	C F HAWN FWY	MAYFIELD LARRY
	6	1926	GARDEN SPRINGS DR	BROWN RONNY G
	7	1922	GARDEN SPRINGS DR	BROWN DONNY P INC
	8	1918	GARDEN SPRINGS DR	RODRIGUEZ JOSE LUIS & DORA
	9	1914	GARDEN SPRINGS DR	MCDOUGAL LEON CURTIS
	10	1912	GARDEN SPRINGS DR	MCDOUGAL LARRY CURTIS &
	11	1900	GARDEN SPRINGS DR	MCDOUGAL LEON C & BETTY
	12	1830	GARDEN SPRINGS DR	BROWN RONNY G
	13	11660	RAVENVIEW RD	SADEGHIAN AMY &
	14	11720	RAVENVIEW RD	BLESSED HOPE BAPT CHURCH
	15	11701	C F HAWN FWY	SILVERADO SELF STORAGE
	16	1740	ARROWDELL RD	CARRASCO JESUS ALBERTO
	17	1700	ARROWDELL RD	MARTINEZ GERMAN
	18	11701	RAVENVIEW RD	PHILLIPS TRUST
	19	1812	GARDEN SPRINGS DR	BROWN RONNY G
	20	11660	RAVENVIEW RD	RICH MARY YVONNE RYER
	21	11801	C F HAWN FWY	AMERICO HAWN LP
	22	11543	RAVENVIEW RD	LEWIS LELAND BOYCE
	23	11547	RAVENVIEW RD	LEWIS RALPH
	24	11551	RAVENVIEW RD	MULLINS PAT &

### **AGENDA ITEM #24**

**KEY FOCUS AREA:** Economic Vibrancy

AGENDA DATE: February 8, 2017

COUNCIL DISTRICT(S): 13

**DEPARTMENT:** Sustainable Development and Construction

CMO: Mark McDaniel, 670-3256

MAPSCO: 26 T

### **SUBJECT**

A public hearing to receive comments regarding an application for and an ordinance granting a Planned Development District for MU-3 Mixed Use District uses and a Utility or government installation other than listed limited to a courthouse and offices on property zoned an MU-3 Mixed Use District and Specific Use Permit No. 1507 for a radio, television or microwave tower on the southeast corner of Greenville Avenue and Blackwell Street

Recommendation of Staff and CPC: Approval, subject to a development plan and conditions

Z167-112(WE)

HONORABLE MAYOR & CITY COUNCIL WEDNESDAY, FEBRUARY 8, 2017

**ACM: Mark McDaniel** 

FILE NUMBER: Z167-112(WE) DATE FILED: October 13, 2016

**LOCATION:** Greenville Avenue and Blackwell Street, southeast corner

COUNCIL DISTRICT: 13 MAPSCO: 26T

SIZE OF REQUEST: Approx. 0.683 acres CENSUS TRACT: 78.19

**APPLICANT / OWNER:** City of Dallas

**REPRESENTATIVE:** Janell Cottam

**REQUEST:** An application for a Planned Development District for MU-3

Mixed Use District uses and a Utility or government installation other than listed limited to a courthouse and offices on property zoned an MU-3 Mixed Use District and Specific Use Permit No. 1507 for a radio, television or

microwave tower.

**SUMMARY:** The purpose of the request is to renovate a former fire

station into a multi-purpose facility. The primary use of the renovated facility will be used as a community courthouse with associated offices. Additionally, an 800 square foot

space will be used by a local neighborhood association.

CPC RECOMMENDATION: Approval, subject to a development plan and

conditions.

STAFF RECOMMENDATION: Approval, subject to a development plan and

conditions.

### **BACKGROUND INFORMATION:**

- The request site is developed with a one story, 6453 square foot former fire station. The applicant will renovate the structure for community courthouse and offices that are associated with the court. In addition, the proposed structure may have an 800 square foot space that will be leased to a local neighborhood association.
- The local association will provide community service activities and will work with the court on providing service activities to the offenders.
- The fire station was built in the early 1950s. Between 2013 and 2014, the fire station was vacated as a result of the construction of new fire station.
- The surrounding land uses consist of a bank and an electrical substation to the north, a utility easement and a book store to the east, and a mini-warehouse use to the south [PDD No. 488]. Properties to the west, across Greenville Avenue consist of parking structure and general merchandise or food store.

**Zoning History:** There has not been any zoning case in the area over the past five years.

### **Thoroughfares/Streets:**

Thoroughfare/Street	Туре	Existing ROW	Proposed ROW
Greenville Avenue	Principal Arterial	120 ft.	120 ft.
Twin Hills Avenue	Local	ft.	ft.
Blackwell Street	Local	60 ft.	60 ft.

### Land Use:

	Zoning	Land Use
Site	MU-3, SUP No. 1507	Fire Station (vacant)
North	MU-3	Bank
South	PDD No. 488	Mini-warehouse
East	MU-2	Utility easement, Book store
West	MU-3 with deed	Parking structure, Office
	restriction	

**COMPREHENSIVE PLAN:** The <u>fowardDallas! Comprehensive Plan</u> was adopted by the City Council in June 2006. The <u>fowardDallas! Comprehensive Plan</u> outlines several goals and policies which can serve as a framework for assisting in evaluating the applicant's request.

### **URBAN DESIGN**

### **GOAL 5.1 PROMOTE A SENSE OF PLACE, SAFETY AND WALKABILITY**

Policy 5.1.3 Encourage complementary building height, scale, design and character.

### **STAFF ANALYSIS:**

Land Use Compatibility: The 0.683 acre site is developed with a one-story, 6453 square foot vacant fire station. The applicant's request for a Planned Development District will allow for a utility or government installation other than listed limited to a community courthouse to operate within the facility. A Utility or government installation other than listed is permitted by a Specific Use Permit in an MU-3 Mixed Use District but a Planned Development District is requested because the neighborhood association may collaborate with the City to conduct various types of community service activities with the offenders in the area. The Planned Development District will permit both uses, a utility or government installation other than listed limited to a community courthouse and a community service center, by right.

Staff proposes limiting the floor area of the proposed space for the neighborhood association to 800 square feet; with the remaining floor area being used by the City. Specific Use Permit No. 1507 will remain on the site. In March 2003, the City Council approved SUP No. 1507 for a radio, television, or microwave tower for a permanent time period.

The surrounding land uses consist of a bank and an electrical substation to the north, a utility easement and a book store to the east, and a mini-warehouse use to the south [PDD No. 488]. Properties to the west, across Greenville Avenue consist of parking structure and general merchandise or food store.

Staff has reviewed and supports the applicant's request for a Planned Development District for an MU-3 Mixed Use District uses and a utility or government installation other than listed limited to a community courthouse and offices, subject to a development plan and conditions.

### **Development Standards:**

DISTRICT	SETBACKS		Density	Height	Lot	Special	PRIMARY Uses
	Front	Side/Rear	Density	rieignt	Coverage	Standards	I KIMAKI Oses
MU-3 Mixed use-3	15'	20' adjacent to residential OTHER: No Min.	3.2 FAR base 4.0 FAR maximum + bonus for residential	270' 20 stories	80%	Proximity Slope U-form setback Tower spacing Visual Intrusion	Office, retail & personal service, lodging, residential, trade center
Proposed PDD Mixed use-3	15'	20' adjacent to residential OTHER: No Min.	3.2 FAR base 4.0 FAR maximum + bonus for residential	270' 20 stories	80%	Proximity Slope U-form setback Tower spacing Visual Intrusion	Office, retail & personal service, lodging, residential, trade center, community court

<u>Landscaping</u>: The renovation of the existing structure will not increase the impervious coverage and as a result will not trigger any landscaping requirements. Even though providing additional landscaping on the site is not required, staff has asked the applicant to provide additional landscaping along Blackwell Street. Planting additional landscaping along Blackwell Street will soften the street's edge. In addition, the applicant is considering planting additional trees on Greenville Avenue, but will have to be selective on the plant materials. There are overhead power lines that may become a conflict with certain species of large canopy trees. No additional landscaping is planned at this time.

<u>Traffic:</u> The Engineering Division of the Sustainable Development and Construction Department has reviewed the request and determined that the proposed development will not have a negative impact on the surrounding street system.

<u>Parking:</u> The parking ratio for a government installation other than listed is determined by the most equivalent to the proposed use in terms of function. Staff has determined that the 20 off-street parking spaces on site are appropriate for the proposed use. Staff has established a parking ratio of one space per 333 square feet of floor area. This ratio is the same as an office use and the use should not generate any more trips than a typical office use or bank.

### **CPC Action** (January 5, 2017)

**Motion:** It was moved to recommend **approval** of a Planned Development District for MU-3 Mixed Use District uses and a Utility or government installation other than listed limited to a courthouse and offices, subject to a development plan and conditions on property zoned an MU-3 Mixed Use District and Specific Use Permit No. 1507 for a radio, television or microwave tower on the southeast corner of Greenville Avenue and Blackwell Street.

Maker: Murphy Second: Schultz

Result: Carried: 12 to 0

For: 12 - Anglin, Rieves, Houston, Davis, Shidid,

Anantasomboon, Haney, Schultz, Peadon,

Murphy, Ridley, Tarpley

Against: 0

Absent: 1 - Housewright Vacancy: 1 - District 7 Conflict: 1 - Jung

Notices:Area:500Mailed:26Replies:For:0Against:0

Speakers: None

# CPC PROPOSED PDD CONDITIONS

SEC. 51P101. LEGISLATIVE HISTORY.
PD District was established by Ordinance No, passed by the Dallas City Council on
SEC. 51P102. PROPERTY LOCATION AND SIZE.
PD District is established on property at southwest corner of Greenville Avenue and Blackwell Street. The size of PD District is 0.683 acre.
SEC. 51P103. DEFINITIONS AND INTERPRETATIONS  (a) Unless otherwise stated, the definitions and interpretations in Chapter 51A apply to this article.
(b) Unless otherwise stated, all references to articles, divisions, or sections in this article are to articles, divisions, or sections in Chapter 51A.
(c) This district is considered to be a non-residential zoning district.
SEC. 51P104. EXHIBIT.
The following exhibit is incorporated into this article: ExhibitA: development plan.
SEC. 51P105. DEVELOPMENT PLAN
Development and use of the Property must comply with the development plan (ExhibitA). If there is a conflict between the text of this article and the development plan, the text of this article controls.
SEC. 51P106. MAIN USES PERMITTED.
(a) Except as provided in this section, the only main uses permitted are those main uses permitted in the MU-3 Mixed Use District, subject to the same conditions applicable in the MU-3 Mixed Use District, as set out in Chapter 51A. For example, a use permitted in the MU-3 Mixed Use District only by specific use permit (SUP) is permitted in this district only by SUP; a use subject to development impact review (DIR) in the MU-3 Mixed Use District is subject to DIR in this district; etc.

Z167-112(WE)

- (b) The following additional main uses are permitted by right:
- -- Utility or government installation other than listed. [Limited to a community courthouse.]
  - -- Community service center

# SEC. 51P-\_\_\_.107. ACCESSORY USES.

As a general rule, an accessory use is permitted in any district in which the main use is permitted. Some specific accessory uses, however, due to their unique nature, are subject to additional regulations in Section 51A-4.217. For more information regarding accessory uses, consult Section 51A-4.217.

# SEC. 51P- .108. YARD, LOT, AND SPACE REGULATIONS.

(Note: The yard, lot, and space regulations in this section must be read together with the yard, lot, and space regulations in Division 51A-4.400. If there is a conflict between this section and Division 51A-4.400, this section controls.)

- (a) Except as provided in this section, the yard, lot, and space regulations for the MU-3 Mixed Use District apply.
- (b) <u>Floor area</u>. Maximum floor area for a community service center is 800 square feet.

# SEC. 51P- \_\_\_.109.OFF STREET PARKING AND LOADING

- (a) Except as provided in this section, consult the use regulations in Division 51A-4.200 for the specific off-street parking and loading requirements for each use.
- (b) <u>Utility or government installation other than listed limited to a community</u> court. One space per 333 square feet of floor area is requited.
- (c) <u>Community service center</u>. One space per 300 square feet of floor area is required.

# SEC. 51P-\_\_\_.110. ENVIRONMENTAL PERFORMANCE STANDARDS

See Article VI.

#### SEC. 51P- .111. LANDSCAPING

- (a) Except as provided in this section, landscaping must be provided in accordance with Article X.
- (b) For a utility or government installation other than listed and a community service center, landscaping must be provided as shown on the development plan. If

Z167-112(WE)

there is a conflict between the text of this article and the development plan, the text of this article controls.

(c) Plant materials must be maintained in a healthy, growing condition.

# SEC. 51P- \_\_\_. 112. SIGNS.

Signs must comply with the provisions for non-business zoning districts in Article VII.

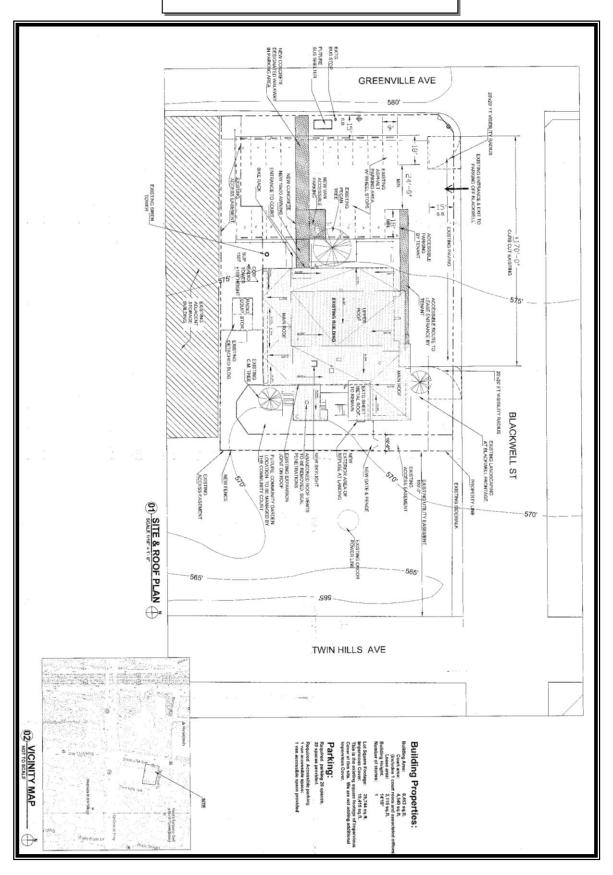
### SEC. 51P- .113. ADDITIONAL PROVISIONS.

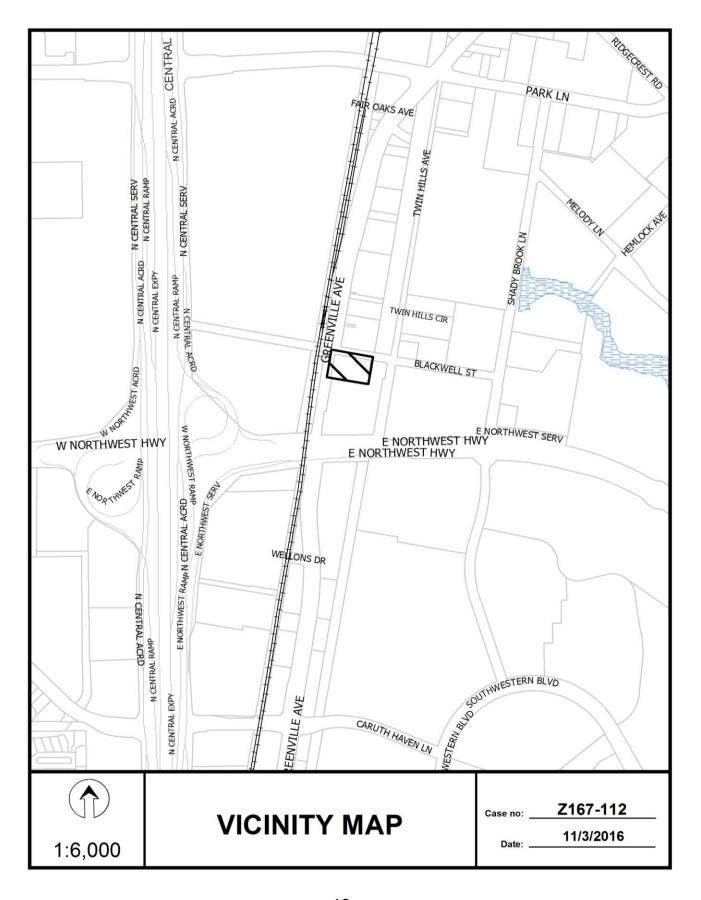
- (a) The Property must be properly maintained in a state of good repair and neat appearance.
- (b) Development and use of the Property must comply with all federal and state laws and regulations, and with all ordinances, rules, and regulations of the city.

## SEC. 51P- .114. COMPLIANCE WITH CONDITIONS.

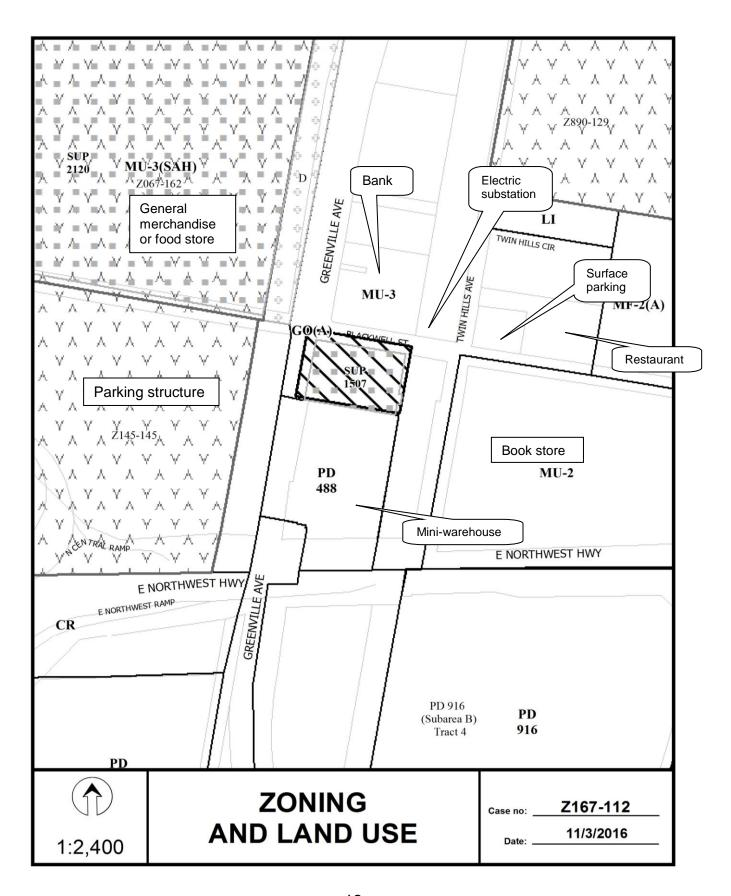
- (a) All paved areas, permanent drives, streets, and drainage structures, if any, must be constructed in accordance with standard city specifications, and completed to the satisfaction of the city
- (b) The building official shall not issue a building permit to authorize work, or a certificate of occupancy to authorize the operation of a use, until there has been full compliance with this article, the Dallas Development Code, the construction codes, and all other ordinances, rules, and regulations of the city.

# PROPOSED DEVELOPMENT PLAN

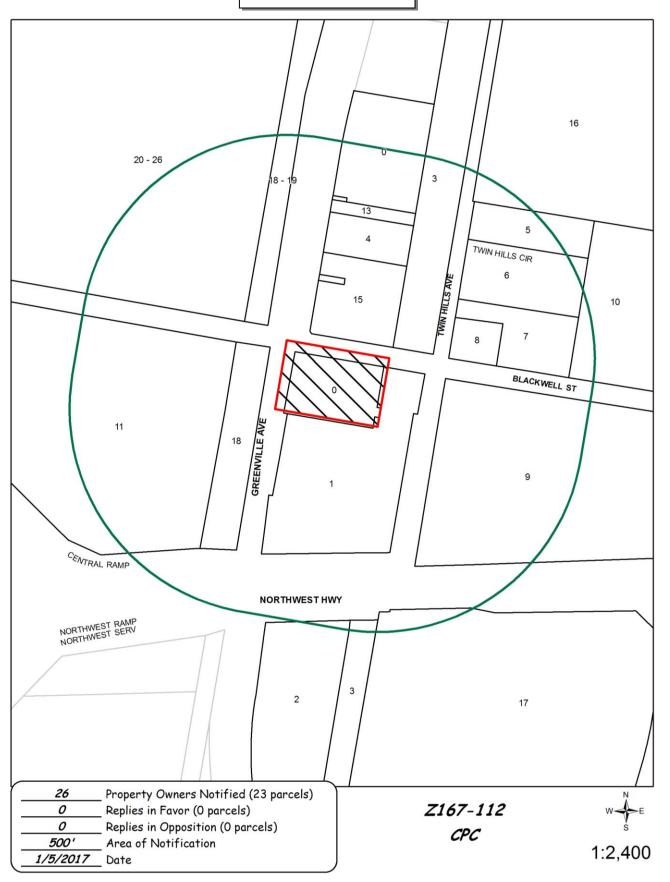








# **CPC RESPONSES**



# **Notification List of Property Owners**

# Z167-112

26 Property Owners Notified 0 Property Owners in Favor 0 Property Owners Opposed

Reply	Label #	Address	s	Owner
	1	5701	E NORTHWEST HWY	EXTRA SPACE PROPERTIES 124 LLC
	2	6500	GREENVILLE AVE	BVP 6500 GREENVILLE LLC
	3	5700	E NORTHWEST HWY	TEXAS UTILITIES ELEC CO
	4	6770	GREENVILLE AVE	MIEGEL INVESTMENTS LLC
	5	6770	TWIN HILLS AVE	POLYSPEDE ELECTRONICS
	6	6758	TWIN HILLS AVE	SOUTHWESTERN BELL
	7	5811	BLACKWELL ST	ADQ HOLDINGS LLC
	8	6744	TWIN HILLS AVE	BOOKMARK LLC
	9	5801	E NORTHWEST HWY	HALF PRICE BOOKS RECORDS
	10	6727	SHADY BROOK LN	CONCORD 5827 BLACKWELL LLC
	11	8750	N CENTRAL EXPY	8750 NCE DALLAS LLC
	12	6790	GREENVILLE AVE	6778-6790 GREENVILLE AVE
	13	6778	GREENVILLE AVE	6778-6790 GREENVILLE AVE
	14	6750	GREENVILLE AVE	ELLER MEDIA COMPANY
	15	6750	GREENVILLE AVE	ARMSTRONG GUADALUPE LP
	16	8282	PARK LN	GREENVILLE CENTRE LC
	17	5787	CARUTH HAVEN LN	FM VILLAGE FIXED RATE LLC
	18	555	2ND AVE	DART
	19	555	2ND AVE	DART
	20	8110	PARK LN	NORTHWOOD PL A LP
	21	8166	PARK LN	NORTHWOOD PL HOLDINGS LLC
	22	8130	PARK LN	NORTHWOOD PL E LP
	23	8100	PARK LN	NORTHWOOD PL G LP
	24	8130	PARK LN	NR PARK LANE APARTMENTS LLP
	25	8130	PARK LN	NORTHWOOD PL HOLDINGS LLC
	26	8110	PARK LN	DNCX PARK LANE LP

#### **AGENDA ITEM #25**

**KEY FOCUS AREA:** Economic Vibrancy

AGENDA DATE: February 8, 2017

COUNCIL DISTRICT(S): 2

**DEPARTMENT:** Sustainable Development and Construction

CMO: Mark McDaniel, 670-3256

MAPSCO: 46 A

# **SUBJECT**

A public hearing to receive comments regarding an application for and an ordinance granting an MU-1 Mixed Use tract on property zoned an MF-2(A) Multifamily tract within Subdistrict 9 of Planned Development District No. 298, the Bryan Place Special Purpose District, on an internal lot northwest of the northwest line of Bryan Street and southwest of Burlew Street

Recommendation of Staff and CPC: Approval

Z167-118(SM)

# HONORABLE MAYOR & CITY COUNCIL WEDNESDAY, FEBRUARY 8, 2017

**ACM: Mark McDaniel** 

FILE NUMBER: Z167-118 (SM) DATE FILED: October 24, 2016

**LOCATION:** An internal lot northwest of the northwest line of Bryan Street

and southwest of Burlew Street

COUNCIL DISTRICT: 2 MAPSCO: 46A

SIZE OF REQUEST: 2,800 square feet CENSUS TRACT: 15.03

APPLICANT / OWNER: 4315 Bryan St Properties, LLC

**REPRESENTATIVE:** Audra Buckley, Permitted Development

**REQUEST:** An application for an MU-1 Mixed Use tract on property

zoned an MF-2(A) Multifamily tract within Subdistrict 9 of Planned Development District No. 298, the Bryan Place

Special Purpose District.

**SUMMARY:** The applicant proposes to continue to operate the existing

restaurant [Bryan Street Tavern]. No construction is

proposed with this request.

CPC RECOMMENDATION: Approval

STAFF RECOMMENDATION: Approval

#### **BACKGROUND INFORMATION:**

- The Bryan Area Special Purpose District (PDD 298) was adopted by Council on August 24, 1988.
- Subarea 9 has several tracts that are subject to the regulations governing R-7.5(A), TH-2(A), MF-2(A), MU-1, MU-1- D, and CR districts of Chapter 51A. Subarea 9 only utilizes unique planned development regulations for highly reflective glass and fences as outlined in PD No. 298.
- The original restaurant was constructed in 1981 in the neighboring MU-1 Mixed Use Tract, according to permit records and aerial photography.
- Aerial photography shows that an addition to the original restaurant was constructed in 2001 in the MF-2(A) Multifamily District that is the area of request.

# **Zoning History:**

In the last five years, two zoning changes have been requested in the area.

- 1. **Z156-226**: On September 14, 2016 Council approved an application for an amendment to Tract 3 to allow single family or multifamily uses within Planned Development District No. 324.
- 2. **Z156-352**: On October 11, 2016 an application was submitted for an amendment to PDD No. 398 to allow outdoor art exhibits, small sport courts, and patio area for Bryan Street Tavern. The applicant has requested the application be held to provide additional information.

# **Thoroughfares/Streets:**

Thoroughfare/Street	Type	Existing ROW	
Bryan Street	Local	80'	

### Traffic:

The Engineering Division of the Sustainable Development and Construction Department has reviewed the request and determined that the proposed development will not have a negative impact on the surrounding street system. The analysis is based upon the traffic worksheet the applicant provided during the application submittal.

# **Comprehensive Plan:**

The <u>forwardDallas! Comprehensive Plan</u> was adopted by the City Council in June 2006. The <u>forwardDallas! Comprehensive Plan</u> outlines several goals and policies which can serve as a framework for assisting in evaluating the applicant's request.

### **ECONOMIC ELEMENT**

#### GOAL 2.5 PROMOTE BALANCED GROWTH

Policy 2.1.1 Ensure that zoning is flexible enough to respond to changing economic conditions.

#### **URBAN DESIGN ELEMENT**

## GOAL 5.1 PROMOTE A SENSE OF PLACE, SAFETY AND WALKABILITY

Policy 5.1.3 Encourage complementary building height, scale, design and character.

# Land Use:

	Zoning	Land Use	
Site	MF-2(A) Tract Subarea 9 PD No. 298	Restaurant	
Northwest	MF-2(A) Tract Subarea 9 PD No. 298	Single Family	
Northeast	MF-2(A) Tract Subarea 9 PD No. 298	Undeveloped	
East	PD No. 398	Vacant outdoor market	
Southeast	MU-1 Tract Subarea 9 PD No. 298	Restaurant	
Southwest	MF-2(A) Tract Subarea 9 PD No. 298	Restaurant, retail, and offices	

# **Land Use Compatibility:**

The area of request is currently developed as an addition to the original restaurant to the southeast. The restaurant has also applied to repurpose the vacant outdoor market to the east with a separate zoning case (Z156-352).

Office, retail, and restaurant uses are located to the south and a surface parking lot is located to the southwest. Two single family parcels are located to the northwest and undeveloped parcels are located to the north and northeast.

The request is compatible with the surrounding land uses because it has functioned in this manner for 15 years and is consistent with adjacent the zoning district to the southeast.

# **Development Standards:**

DISTRICT	SETBACKS		Density	Uoiaht	Lot	Special	PRIMARY	
DISTRICT	Front	Side/Rear	Density	Height	Coverage	Standards	Uses	
Existing								
MF-2(A) Multifamily	15'	15'	Min lot 1,000 sq. ft. 800 sq ft – E 1,000 sq. ft – 1 BR 1,200 sq ft – 2 BR +150 sq ft each add BR	36'	60%	Proximity Slope	Multifamily, duplex, single family	
Proposed								
MU-1 Mixed use-1	15'	20' adjacent to residential OTHER: No Min.	0.8 FAR base 1.0 FAR maximum + bonus for residential	90' 7 stories 120' 9 stories with retail	80%	Proximity Slope U-form setback Tower spacing Visual Intrusion	Office, retail & personal service, lodging, residential	

<u>Landscaping</u>: Landscaping is required in accordance with Article X of the Dallas Development Code. However, the applicant's request will not trigger any Article X requirements as no new construction is proposed on the site.

<u>Parking:</u> Pursuant to the Dallas Development Code, off-street parking and loading must be provided in accordance with Division 51A-4.200. A restaurant use requires one off-street parking space per 100 square feet of floor area.

# CPC Action – January 5, 2017:

# Z167-118(SM)

Note: The Commission considered this item individually.

**Motion:** It was moved to recommend **approval** of an MU-1 Mixed Use tract on property zoned an MF-2(A) Multifamily tract within Subdistrict 9 of Planned Development District No. 298, the Bryan Place Special Purpose District on an internal lot northwest of the northwest line of Bryan Street and southwest of Burlew Street.

Maker: Rieves Second: Shidid

Result: Carried: 12 to 0

For: 12 - Anglin, Rieves, Houston, Davis\*, Shidid,

Anantasomboon, Haney, Schultz, Peadon,

Murphy\*, Ridley, Tarpley\*

Against: 0

Absent: 1 - Housewright Vacancy: 1 - District 7 Conflict: 1 - Jung

\*out of the room, shown voting in favor

Notices:Area:500Mailed:49Replies:For:0Against:0

**Speakers**: For: Audra Buckley, 416 S. Ervay St., Dallas, TX, 75201

Against: None

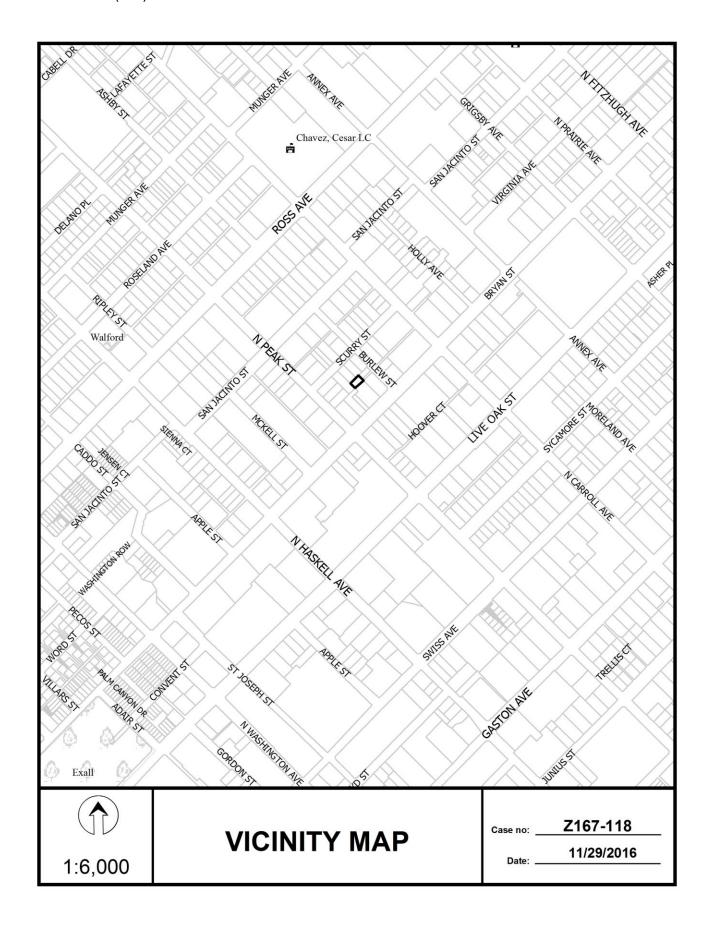
# List of Partners/Principals/Officers

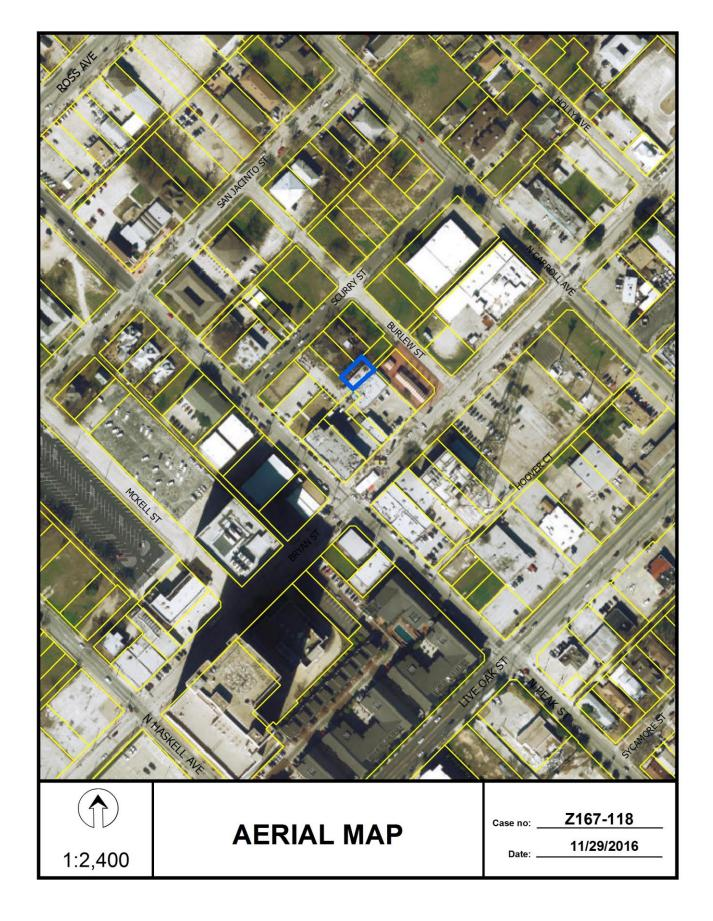
# **Applicant:**

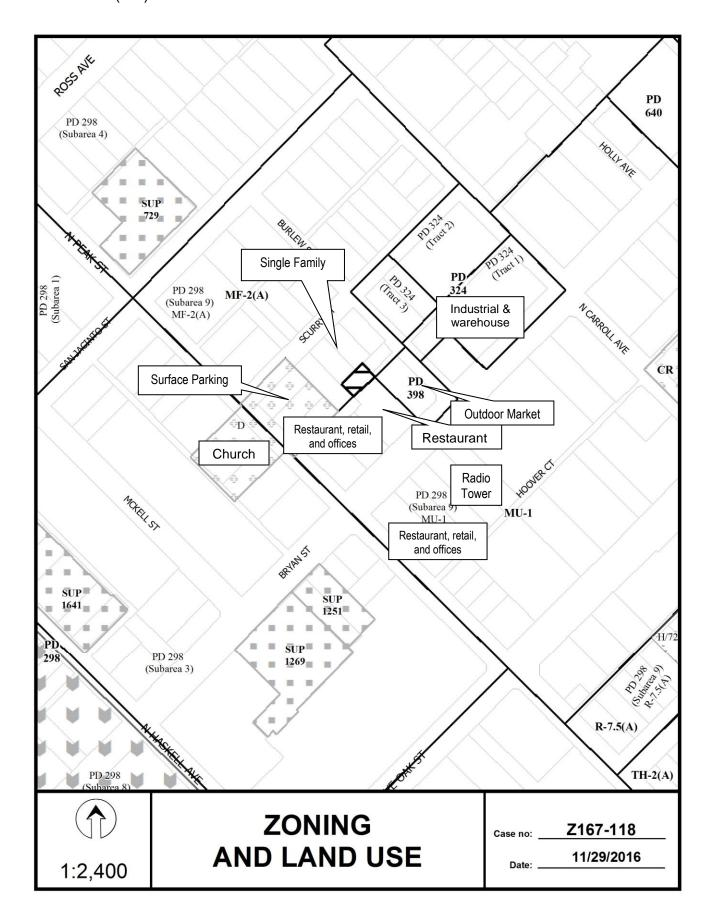
BST (Bryan Street Tavern) Hospitality, Inc: Joseph Hinkson, Principal, Director and Secretary Waylon Yohe, Director

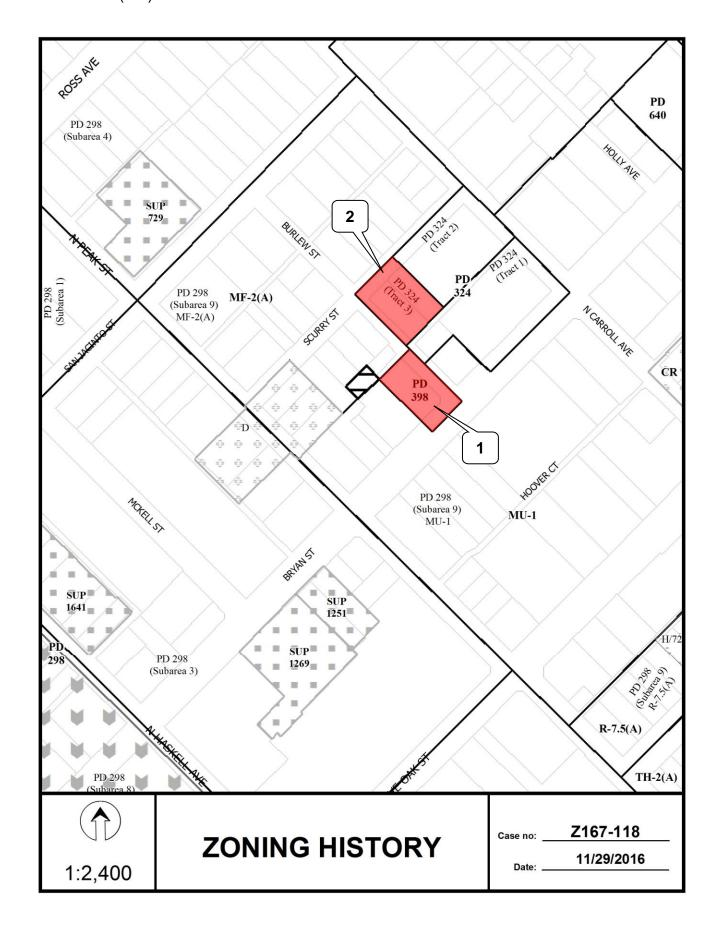
# Owner:

Joseph Hinkson, Managing Member Richard A Winfield, Member Joseph P Tillotson, Member George J Cramer, Member









# **CPC** Responses



01/04/2017

# Reply List of Property Owners Z167-118

49 Property Owners Notified 0 Property Own

0 Property Owners in Favor 0 Property Owners Opposed

Reply	Label #	Address		Owner
	1	4315	BRYAN ST	4315 BRYAN ST PROPERTIES LLC
	2	1505	N CARROLL AVE	THREE MAD OX LLC
	3	1501	N CARROLL AVE	1501 N CARROLL LLC
	4	1509	N CARROLL AVE	TWO MAD OX LLC
	5	1515	N CARROLL AVE	HB CAPITAL DALLAS LP
	6	4406	SAN JACINTO ST	PHAN LORN C
	7	4400	SAN JACINTO ST	RIGGIO DAVID
	8	4321	SCURRY ST	URBAN SOUTHWEST EASTSIDE LP
	9	4313	SCURRY ST	PACHECO MARIA
	10	4311	SCURRY ST	GOMEZ AUGUSTINE
	11	1508	N PEAK ST	PEAK 1508 LLC
	12	1502	N PEAK ST	OLD EAST PEAK LLC
	13	4319	BRYAN ST	BAYMAR HOTELS & PPTIES INC
	14	4324	SCURRY ST	ONE MAD OX LLC
	15	4320	SCURRY ST	ONE MAD OX LLC
	16	1413	BURLEW ST	SUN LAND RESERVE OF AMERICA INC
	17	1416	N PEAK ST	RECONCILIATION OUTREACH
	18	4301	BRYAN ST	RECONCILIATION OUTREACH
	19	1412	N PEAK ST	RECONCILIATION OUTREACH
	20	1420	N PEAK ST	RECONCILIATION OUTREACH
				MINISTRIES
	21	4307	BRYAN ST	RECONCILIATION OUTREACH
	22	4311	BRYAN ST	RECONCILIATION OUTREACH
	23	1401	N CARROLL AVE	J & J COMPANY
	24	4401	BRYAN ST	KIPNESS PROPERTY CO LTD
	25	1408	BURLEW ST	KIPNESS MAX
	26	4404	SCURRY ST	MAKENS LENDER JAMES M

# Z167-118(SM)

# 01/04/2017

Reply	Label #	Address		Owner
	27	1521	N PEAK ST	RECONCILIATION OUTREACH
	28	1509	N PEAK ST	WORDEN JACQUELYN M
	29	4217	BRYAN ST	PICCOLA ERNEST CHARLES
	30	4211	BRYAN ST	SOUTHWESTERN BELL
	31	4214	BRYAN ST	CAMPISE LUCY R MENTESANA
	32	4210	BRYAN ST	PEN PLAZA PROPERTIES LLC
	33	1325	N PEAK ST	PEAK STREET DC PROPERTY LLC
	34	1314	N PEAK ST	LILLARD FRANK H &
	35	4318	BRYAN ST	BORDERCOMM PARTNERS LP
	36	4321	LIVE OAK ST	MILLER TRIPLETS
	37	4409	LIVE OAK ST	BILLINGSLY L B INV CO
	38	4316	BRYAN ST	4316 BRYAN ST LP
	39	4308	BRYAN ST	ABERNETHY MEDIA
	40	4416	BRYAN ST	HUYNH LONG & KIMYEN T
	41	4302	BRYAN ST	CASS DON E TR
	42	4311	LIVE OAK ST	LILLARD FRANK H &
	43	1503	N PEAK ST	RECONCILIATION OUTREACH
	44	1421	N PEAK ST	RECONCILIATION OUTREACH
	45	1411	N PEAK ST	RECONCILIATION OUTREACH
	46	4200	BRYAN ST	AT & T CORP
	47	4207	LIVE OAK ST	EGW LIVE OAK INVESTMENT LP
	48	1321	N CARROLL AVE	1250 WDT LTD
	49	4408	BRYAN ST	DFW MLA OPPORTUNITY

#### **AGENDA ITEM #26**

**KEY FOCUS AREA:** Economic Vibrancy

AGENDA DATE: February 8, 2017

COUNCIL DISTRICT(S): 8

**DEPARTMENT:** Sustainable Development and Construction

CMO: Mark McDaniel, 670-3256

MAPSCO: 58 S

## **SUBJECT**

A public hearing to receive comments regarding an application for and an ordinance granting a Specific Use Permit for the sale of alcoholic beverages in conjunction with a general merchandise or food store greater than 3,500 square feet on property zoned a CR-D-1 Community Retail District with a D-1 Liquor Control Overlay on the northeast corner of Great Trinity Forest Way (Loop 12) and Jim Miller Road

<u>Recommendation of Staff</u>: <u>Approval</u> for a two-year period with eligibility for automatic renewals for additional five-year periods, subject to site plan and conditions

Recommendation of CPC: Approval for a two-year period, subject to site plan and conditions

Z167-104(WE)

HONORABLE MAYOR & CITY COUNCIL WEDNESDAY, FEBRUARY 8, 2017

**ACM: Mark McDaniel** 

**FILE NUMBER:** Z167-104(WE) **DATE FILED:** October 5, 2016

**LOCATION:** Great Trinity Forest Way (Loop 12) and Jim Miller Road,

northeast corner

COUNCIL DISTRICT: 8 MAPSCO: 58-S

SIZE OF REQUEST: Approx. 2.959 acres CENSUS TRACT: 93.04

**APPLICANT:** Victron Stores, L.P.

**OWNER:** Sanabel Investment, L.P.

**REPRESENTATIVE:** Walt McMennamy

**REQUEST:** An application for a Specific Use Permit for the sale of

alcoholic beverages in conjunction with a general merchandise or food store greater than 3,500 square feet on property zoned a CR-D-1 Community Retail District with a D-

1 Liquor Control Overlay.

**SUMMARY:** The purpose of this request is to allow for the sale of alcohol

for off-premise consumption in conjunction with a general merchandise or food store currently under construction [Exxon Station]. The previous Specific Use Permit No. 2063

expired on December 15, 2015.

**CPC RECOMMENDATION:** Approval for a two-year period, subject to site plan

and conditions.

**STAFF RECOMMENDATION:** <u>Approval</u> for a two-year period with eligibility for automatic renewals for additional five-year periods, subject to site plan and conditions.

#### **BACKGROUND INFORMATION:**

- The request site is currently under construction for a general merchandise or food store greater than 3,500 square feet and a 1,500 square foot restaurant with drive-in or drive through service with a motor vehicle fueling station.
- In December 2013, the City Council approved Specific Use Permit No. 2063 for a
  two year period with eligibility for automatic renewals for additional five-year periods
  on property zoned a CR-D-1 Community Retail District with a D-1 Liquor Control
  Overlay on the subject site.
- The applicant did not submit an application for automatic renewals prior to the deadline. On December 15, 2015, Specific Use Permit No. 2063 expired.
- The general merchandise use is permitted by right. The sale of alcoholic beverages on property requires a specific use permit in the D-1 Liquor Control Overlay.
- The applicant is in compliance with the distance requirement from a protected use that is within 300 feet of a use that will sell alcohol for off-premise consumption. A measurement survey was submitted by the applicant that shows the proposed use is beyond the 300 feet requirement for a church and school. A church use is measured from front door to front door along right-of-way lines and a school is measured from property line to property line in a straight line.

**Zoning History:** There has been one zoning change requested in the past 5 years.

1. Z123-337 On December 11, 2013, the City Council approved a Specific Use Permit for the sale of alcoholic beverages in conjunction with a general merchandise or food store greater than 3,500 square feet on property zoned a CR-D-1 Community Retail District with a D-1 Liquor Control Overlay on the northeast corner of Great Trinity Forest Way and Jim Miller Road.

# **Thoroughfares/Streets:**

Thoroughfare/Street	Туре	Existing ROW	Proposed ROW	
Jim Miller Road	Minor Arterial	100 ft.	100 ft.	
Great Trinity Forest Way	Minor Arterial	100 ft.	100 ft.	

Z167-104(WE)

<u>Traffic:</u> The Engineering Division of the Sustainable Development and Construction Department has reviewed the request and determined that the proposed development will not have a negative impact on the surrounding street system.

**COMPREHENSIVE PLAN:** The <u>fowardDallas! Comprehensive Plan</u> was adopted by the City Council in June 2006. The <u>fowardDallas! Comprehensive Plan</u> outlines several goals and policies which can serve as a framework for assisting in evaluating the applicant's request.

# **Urban Design Element**

GOAL 5.3 Establishing Walk-to Convenience

Policy 5.3.1 Encourage a balance of land uses within walking distance of each other.

## Land Use:

	Zoning	Land Use	
Site	CR-D-1	General merchandise or food	
		store (under construction)	
North	R-7.5(A) SUP No.	Church, School,	
	1008, CR-D-1	Undeveloped	
South	CR-D-1	Undeveloped	
East	MF-2(A)	Undeveloped, Multifamily	
West	CR-D-1	Auto Related use,	
		restaurants	

#### STAFF ANALYSIS:

Land Use Compatibility: The approximately 2.959 acre site is zoned a CR-D-1 Community Retail District with a D-1 Liquor Control Overlay and is currently under construction for a general merchandise or food store, drive through restaurant use and a motor vehicle fueling station. The applicant's request for a Specific Use Permit will allow for the sale of alcoholic beverages in conjunction with a general merchandise store or food store greater than 3,500 square feet.

The surrounding land uses consist primarily of single family residential uses and a public school to the north; undeveloped parcels and multifamily development to the east; undeveloped parcels, residential, and a general merchandise store to the south; and a church, personal service and auto related uses to the west. A church use is located north of the subject site, and is located beyond the 300 foot distance of the general merchandise or food store. The distance is measured from the front door of the store to the front door of the church, along the right-of-way lines.

The "D-1" Overlay District is a Liquor Control Overlay District which requires an individual to obtain a Specific Use Permit in order to sell or serve alcoholic beverages, or setups for alcoholic beverages, for consumption on or off the premises.

The general provisions for a Specific Use Permit in Section 51A-4.219 of the Dallas Development Code specifically state: (1) The SUP provides a means for developing certain uses in a manner in which the specific use will be consistent with the character of the neighborhood; (2) Each SUP application must be evaluated as to its probable effect on the adjacent property and the community welfare and may be approved or denied as the findings indicate appropriate; (3) The city council shall not grant an SUP for a use except upon a finding that the use will: (A) complement or be compatible with the surrounding uses and community facilities; (B) contribute to, enhance, or promote the welfare of the area of request and adjacent properties; (C) not be detrimental to the public health, safety, or general welfare; and (D) conform in all other respects to all applicable zoning regulations and standards. The regulations in this chapter have been established in accordance with a comprehensive plan for the purpose of promoting the health, safety, morals, and general welfare of the city.

The general merchandise use is also regulated by Chapter 12B of the Dallas City Code, Convenience Stores. This chapter applies to all convenience stores, which is defined as any business that is primarily engaged in the retail sale of convenience goods, or both convenience goods and gasoline, and has less than 10,000 square feet of retail floor space; the term does not include any business that has no retail floor space accessible to the public. The purpose of Chapter 12B is to protect the health, safety, and welfare of the citizens of the city of Dallas by reducing the occurrence of crime, preventing the escalation of crime, and increasing the successful prosecution of crime that occurs in convenience stores in the city. This chapter establishes a registration program for convenience stores and provides requirements relating to:

- surveillance camera systems,
- video recording and storage systems,
- alarm systems,
- drop safes.
- · security signs,
- height markers,

- store visibility,
- safety training programs, and
- trespass affidavits.

A separate certificate of registration to comply with Chapter 12B is required for each physically separate convenience store. A certificate of registration for a convenience store expires one year after the date of issuance and must be renewed annually. The applicant will have to go through the required training for compliance with Chapter 12B when receiving a certificate of occupancy for the store.

The request is compatible with the mix of uses in the area. A general merchandise or food store greater than 3,500 square feet is a permitted use in the CR District. It is the

Z167-104(WE)

sale of alcohol in the D-1 Overlay that triggers the SUP. The short initial time period for the SUP will provide an opportunity for staff to evaluate the impact of the use on the surrounding area to ensure the ongoing compatibility of the use.

# **Development Standards:**

DISTRICT	SETBACKS		Density	Height	Lot	Special	PRIMARY Uses
<u> </u>	Front	Side/Rear	Delisity	Height	Coverage	Standards	TRIMART OSES
CR-D-1 Community retail	15'	20' adjacent to residential OTHER: No Min.	0.75 FAR overall 0.5 office	54' 4 stories	60%	Proximity Slope Visual Intrusion	Retail & personal service, office

<u>Landscaping</u>: Landscaping of any development will be in accordance with Article X, as amended.

<u>Parking:</u> The off-street parking requirement for a general merchandise or food store greater than 3,500 square feet is one space for each 200 square feet of floor area and two spaces for the fuel station and one space per 100 square feet of floor area for a restaurant use. Based on the total floor area of the 6,000 square foot general merchandise or food store and the 1,500 square foot restaurant use, the proposed development will be required to provide 47 spaces. The applicant is proposing 52 spaces per the attached site plan.

<u>Dallas Police Department:</u> The proposed development has not received a certificate of certificate (CO) to operate the general merchandise or food store and restaurant with drive-in or drive through service because the store is not complete. Therefore, staff did not request a police report for the request site.

# CPC Action (January 5, 2107)

**Motion:** It was moved to recommend **approval** of a Specific Use Permit for the sale of alcoholic beverages in conjunction with a general merchandise or food store greater than 3,500 square feet for a two-year period, subject to site plan and conditions on property zoned a CR-D-1 Community Retail District with a D-1 Liquor Control Overlay on the northeast corner of Great Trinity Forest Way (Loop 12) and Jim Miller Road.

Maker: Haney Second: Houston

Result: Carried: 13 to 0

For: 13 - Anglin, Rieves, Houston, Davis, Shidid,

Anantasomboon, Haney, Jung, Schultz,

Peadon, Murphy, Ridley, Tarpley

Against: 0

Absent: 1 - Housewright Vacancy: 1 - District 7

**Notices:** Area: 300 Mailed: 15 **Replies:** For: 0 Against: 0

**Speakers**: For: Walt McMennamy, 105 YMC Blvd., Waxahachie, TX, 75165

Against: None

# LIST OF OFFICERS

Sanabel Investments, LP

Guhaina Almakdad President

• Guhaina Almakdad Secretary

# **LIST OF OFFICERS**

Victron Stores, LP

Guhaina Almakdad Sharaf President

• Walid Alaameddine Vice President

# CPC PROPOSED SUP CONDITIONS

- 1. <u>USE:</u> The only use authorized by this specific use permit is the sale of alcoholic beverages in conjunction with a general merchandise or food store greater than 3,500 square feet.
- 2. <u>SITE PLAN:</u> Use and development of the Property must comply with the attached site plan.

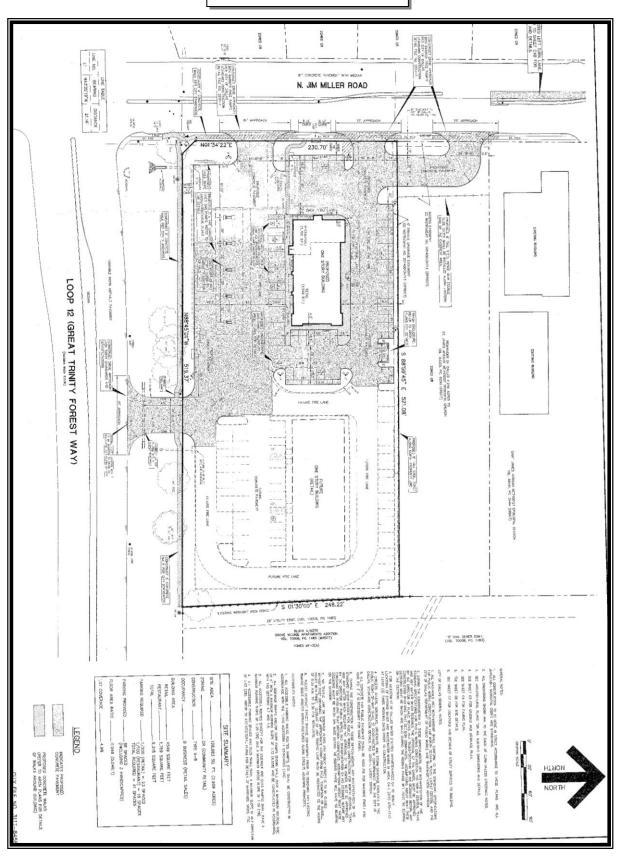
### CPC Recommendation

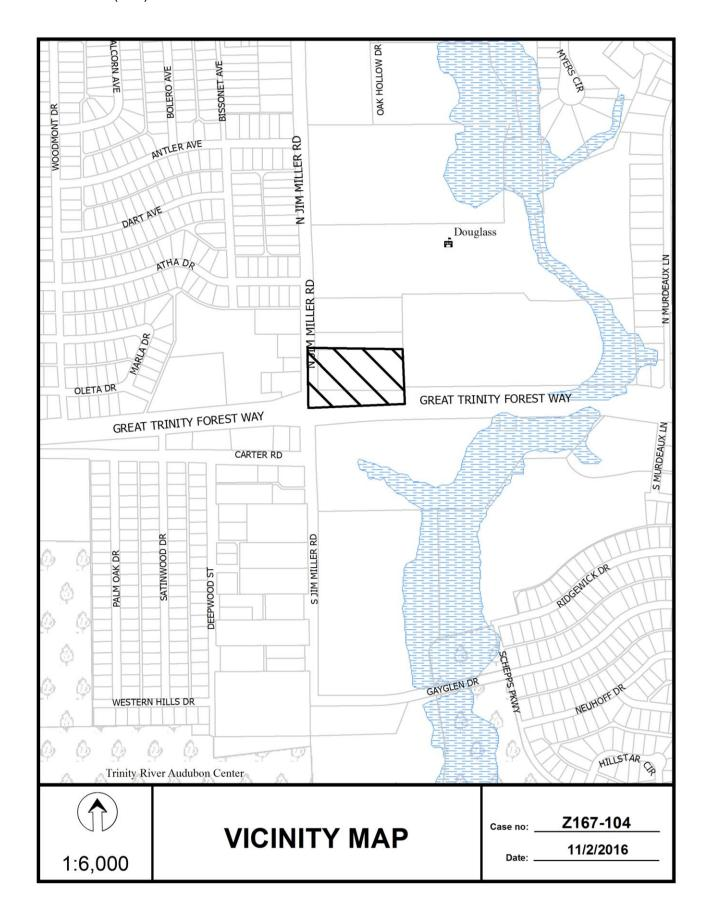
3. <u>TIME LIMIT</u>: This specific use permit expires on\_\_\_\_\_, (two-year period from the passage of this ordinance.

#### Staff's Recommendation

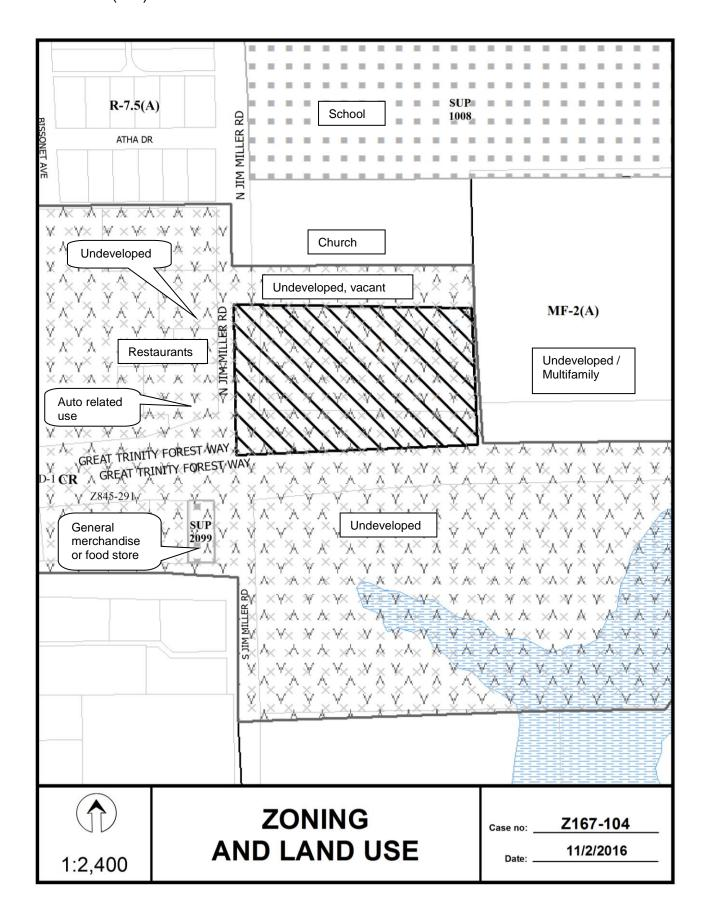
- 3. <u>TIME LIMIT</u>: This specific use permit expires on\_\_\_\_\_\_, (two-year period from the passage of this ordinance), but is eligible for automatic renewals for additional five-year periods, pursuant to Section 51A-4.219 of Chapter 51A of the Dallas City Code, as amended. For automatic renewal to occur, the Property owner must file a complete application for automatic renewal with the director before the expiration of the current period. Failure to timely file a complete application will render this specific use permit ineligible for automatic renewal. (Note: The Code currently provides that applications for automatic renewal must be filed after the 180th but before the 120th day before the expiration of the current specific use permit period. The Property owner is responsible for checking the Code for possible revisions to this provision. The deadline for applications for automatic renewal is strictly enforced).
- 4. <u>DRIVE-THROUGH-WINDOW:</u> Use of the drive-through window for retail sales of alcoholic beverages is prohibited.
- 5. FLOOR AREA: Maximum floor area for alcohol sales is 4,549 square feet.
- 6. <u>MAINTENANCE:</u> The Property must be properly maintained in a state of good repair and neat appearance.
- 7. <u>GENERAL REQUIREMENTS:</u> Use of the Property must comply with all federal and state laws and regulations, and with all ordinances, rules, and regulations of the City of Dallas.

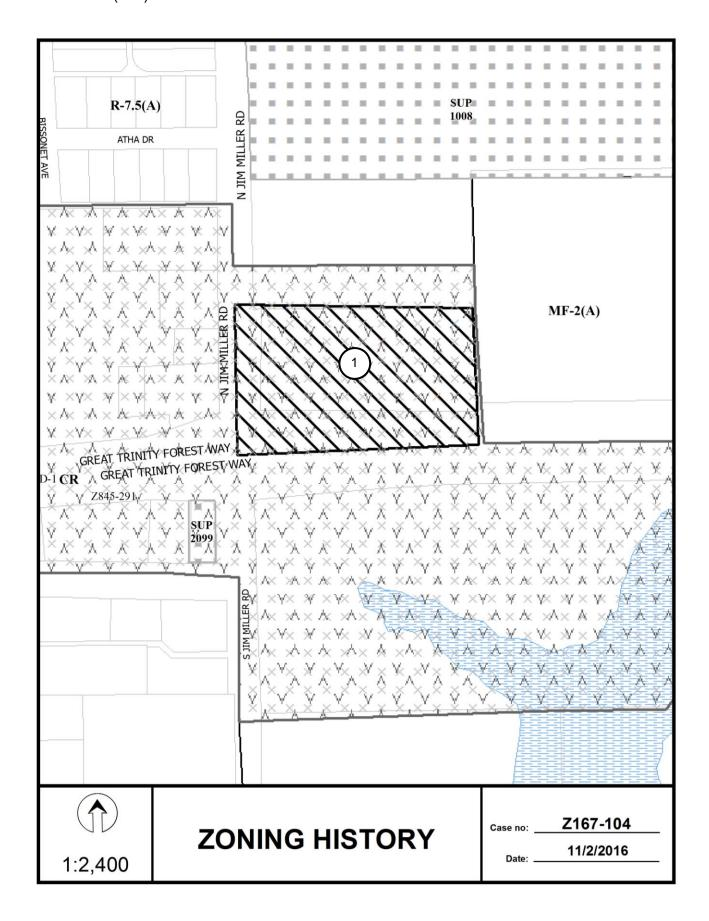
# **PROPOSED SITE PLAN**



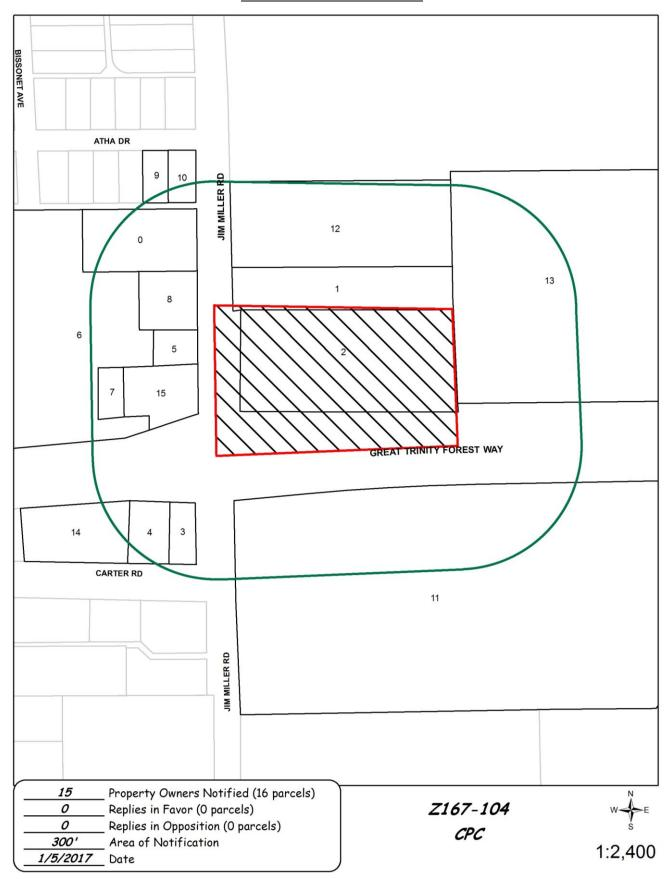








### **CPC RESPONSES**



# **Notification List of Property Owners**

## Z167-104

15 Property Owners Notified		otified	0 Property Owners in Favor	0 Property Owners Opposed	
Reply	Label #	Addre	ss	Owner	
	1	124	N JIM MILLER RD	ST JAMES AFRICAN	
	2	116	N JIM MILLER RD	SANABEL INVESTMENT LP	
	3	7036	GREAT TRINITY FOREST WAY	JUNEJA PROPERTY HOLDINGS	
				INC	
	4	7028	GREAT TRINITY FOREST WAY	PHILLIPS LEO &	
	5	115	N JIM MILLER RD	RONA SABUR CORPORATION	
	6 6901		GREAT TRINITY FOREST WAY	CATHEDRAL OF FAITH	
7 7015		7015	GREAT TRINITY FOREST WAY	CATHEDRAL OF FAITH	
8 129		129	S JIM MILLER RD	M BAIG INVESTMENTS LLC	
9 7026		7026	ATHA DR	REDDTROW PROPERTY	
				MANAGEMENT LLC	
	10	7032	ATHA DR	WHITE BARBARA J EST OF	
	11	7100	GREAT TRINITY FOREST WAY	VSB INVESTMENTS LLC	
12 200		200	N JIM MILLER RD	ST JAMES AFRICAN	
				METHODST	
	13	7203	GREAT TRINITY FOREST WAY	LOOP 12 TRAILS LTD	
	14	7020	GREAT TRINITY FOREST WAY	JUNEJA HOSPITALITY	
				HOLDINGS LLC	
	15	7071	GREAT TRINITY FOREST WAY	ALEJANDRE ARCANGEL	

#### **AGENDA ITEM #27**

**KEY FOCUS AREA:** Economic Vibrancy

AGENDA DATE: February 8, 2017

COUNCIL DISTRICT(S): 1

**DEPARTMENT:** Sustainable Development and Construction

CMO: Mark McDaniel, 670-3256

MAPSCO: 53 B

#### **SUBJECT**

A public hearing to receive comments regarding an application for a new subdistrict for Light Commercial/Office and restaurant with drive-in or drive-through service uses within the Light Commercial/Office Subdistrict of Planned Development District No. 631, the West Davis Special Purpose District and an R-7.5(A) Single Family District on property on the southwest corner of West Davis Street and North Westmoreland Road Recommendation of Staff and CPC: Denial

#### Z156-223(SM)

Note: This item was considered by the City Council at a public hearing on January 11, 2017, and was deferred until February 8, 2017, with the public hearing open

#### HONORABLE MAYOR & CITY COUNCIL

**WEDNESDAY, FEBRUARY 8, 2017** 

**ACM: Mark McDaniel** 

FILE NUMBER: Z156-223(SM) **DATE FILED:** March 1, 2016

**LOCATION:** Southwest corner of West Davis Street and North Westmoreland Road

**COUNCIL DISTRICT: 1** MAPSCO: 53-B

SIZE OF REQUEST: Approx. 0.85 Acres **CENSUS TRACT: 67.00** 

APPLICANT/OWNER: POP Holdings, LP – Guillermo Perales, Sole owner

REPRESENTATIVE: Marty Brown

**REQUEST:** An application for а new subdistrict for Light

> Commercial/Office and restaurant with drive-in or drivethrough service uses within the Light Commercial/Office Subdistrict of Planned Development District No. 631, the West Davis Special Purpose District and an R-7.5(A) Single

Family District.

SUMMARY: The applicant proposes to renovate and construct additions

> to the existing structure to (1) enlarge the existing restaurant with drive-in or drive-through service (Popeye's) onto the adjacent undeveloped property to the south and (2) modify

landscaping requirements.

**CPC RECOMMENDATION:** Denial

STAFF RECOMMENDATION: Denial

#### **BACKGROUND INFORMATION:**

- The existing nonconforming drive through restaurant was built in 1981 when the property was located within the GR General Retail District, according to permit records, and contains a nonconforming drive through restaurant with approximately 1,592 square feet, according to Dallas Central Appraisal District records.
- The West Davis Land Use Study was adopted March 27, 2002 and established three
  goals which eventually created Planned Development District No. 631 that was
  established by Ordinance No. 25209 on March 26, 2003. The West Davis Land Use
  Study's identified goals were to: 1) protect residential areas from undesirable land
  uses; 2) increase the commercial viability along West Davis Street; and, 3) improve
  the image of West Davis Street.
- The southern residentially zoned portion of the request site has not contained a residential use since at least 1952, according to aerial photography and permit records.

**Zoning History:** There have been no recent zoning changes requested in the area within the last five years.

Thoroughfare/Street:	<b>Function</b>	<b>Proposed Dimension</b>
West Davis Street	Minor Arterial	Minimum-6 lanes-Divided; 100' ROW
North Westmoreland Road	Principal Arterial	Minimum-6 lanes-Divided; 100' ROW

#### Traffic:

The Engineering Division of the Sustainable Development and Construction Department has reviewed the request and determined that the proposed development will not have a negative impact on the surrounding street system. The analysis is based upon the traffic worksheet the applicant provided during the application submittal.

#### **STAFF ANALYSIS:**

#### **Comprehensive Plan:**

The <u>forwardDallas! Comprehensive Plan</u> was adopted by the City Council in June 2006. The <u>forwardDallas! Comprehensive Plan</u> outlines several goals and policies which can serve as a framework for assisting in evaluating the applicant's request.

#### LAND USE ELEMENT

GOAL 1.1 ALIGN LAND USE STRATEGIES WITH ECONOMIC EVELOPMENT PRIORITIES

Policy 1.1.5 Strengthen existing neighborhoods and promote neighborhoods' unique characteristics.

IMPLEMENTATION MEASURE 1.1.5.1 Recognize adopted area/neighborhood plans in guiding development and zoning decisions.

#### GOAL 1.2 PROMOTE DESIRED DEVELOPMENT

Policy 1.2.1 Use Vision Building Blocks as a general guide for desired development patterns.

The Vision Illustration depicts the request site as within a *Residential Neighborhood* and along a *Multi-Modal Corridor*. The request is inconsistent with the Residential Neighborhood Building Block. The request would be more consistent with a Multi-Modal Corridor Building Block if it provided an enhanced landscape buffer to the south. Therefore, staff recommends denial.

#### **West Davis Land Use Study**

The West Davis Land Use Study was adopted on March 27, 2002 and was the guiding document for the creation of PD No 631. It identified uses that were incompatible with residential neighborhoods and found the residential adjacency review (RAR) "insufficient review to ensure that residential uses are protected and buffered from these [incompatible] uses" (p. iv). The study also found that the majority of the existing nonresidential building stock was constructed prior to landscaping requirements and has not improved the image of the street; ultimately PD No. 631 relies upon Article X landscaping requirements but makes the applicability much more stringent by requiring compliance with Article X for any increases in floor area or nonpermeable coverage.

On the third and fourth pages of the appendix, the study identifies the uses that should be allowed in the request's land use category, called *Light Retail/Commercial Office*, and are included below (emphasis added).

First, uses that rely on large amounts of parking to be successful will not be allowed here. This is due either to site constraints or that the amount of traffic would be too great for the amount of residential next to the site. Second, any uses that generate large amounts of noise or other types of pollution will need to locate elsewhere. Again, proximity to residential means that these uses do not

belong here. Finally, uses such as drive through restaurants, car washes, gas stations, or banks will not be allowed here. While they do not require large amounts of parking, the amount of traffic generated by these uses is too great for the adjacent residential. Examples of uses encouraged here are bridal shops, cellular phone shops, tax preparation services, small grocery store, and small offices (for architects, lawyers, etc.). These are uses that operate mainly during the day and do not encourage large amounts of vehicular traffic.

Staff recommends denial of the request because the West Davis Land Use Study specifically recommends that drive through restaurants should be prohibited.

#### **Surrounding Land Uses and Zoning:**

Direction	Zoning	Land Use	
Site	PD No. 631 (LCO Tract 2),	Nonconforming drive through	
Site	R-7.5(A)	restaurant, undeveloped	
North	PD No. 631 (MCO Tract 1),	Auto repair and Shopping center	
East	PD No. 631 (LMU Tract 2),	2), Retail and gas station	
Lasi	DR No. Z823-180		
South	R-7.5(A)	Single family	
West	PD No. 631 (LCO Tract 2),	Vacant to-go only restaurant,	
West	R-7.5(A)	Single family	

#### **Land Use Compatibility:**

The 0.85 acre site is comprised of four 50-foot wide lots (lots one through four, numbered from the north to the south) and is located on the corner of two arterial roadways and contains a nonconforming drive through restaurant. Lots one and two are currently located within PD No. 631 (LCO Tract 2) and lots three and four are located within the R-7.5(A) District. The applicant requests to expand the nonconforming drive through restaurant site that currently occupies lots one through three further into the undeveloped residentially zoned portion of the property in the south, lot four. Opposite the alley to the west of the request site, there is a vacant to-go only restaurant that occupies lots 11 through 13 of the same block and is also splitzoned with R-7.5(A) and PD No. 631 (LCO Tract 2). To the south of the vacant to-go only restaurant and west of the request site, on lot 14 is a single family structure. Directly to the south of the request site is lot 5, which also contains a single family structure. Because the proposed expansion pushes the drive through restaurant closer to these two existing single family structures, special care and consideration is needed.

Z156-223(SM)

Lot 5 is directly south of the request site and is very close to the proposed expansion. The lack of physical separation, both with the lack of landscape buffer and nearness to the drive through lane, makes the compatibility of the proposed use to the single family use very difficult to support.

In summary, the request site contains a nonconforming restaurant with drive through window and an undeveloped residential lot adjacent to single family to the south. The applicant has situated the ordering station and pick up window to the west and east, respectively, in an effort to decrease noise generated from those elements towards the single family residences to the south.

Staff recommends denial of the new subdistrict because a drive through restaurant is incompatible when immediately adjacent to single family residential areas.

#### **Landscaping:**

PDD No. 631 requires landscaping per Article X of the Dallas Development Code. Due to the site's adjacency to residential uses and in conjunction with the applicant's requested use, additional landscape materials should be provided along the site's southern property line. An enhanced landscape buffer, in contrast to the applicant's proposed absence of landscape buffer, would ensure additional screening/buffering of the site from this residential area and make the application more suitable but still not desirable for the location. Further, the narrow planting beds proposed on the southern property line are unsuitable to create a healthy growing environment for five large canopy trees as proposed.

Therefore, the proposed plans shrink the residential landscape buffer on the south to a point where the large canopy trees that are shown will not be in a healthy planting bed. Due to the lack of landscape buffer and the inadequate tree planting beds, staff recommends denial.

#### **Prior CPC Action – December 1, 2015:**

**Motion:** It was moved to recommend **denial** of a new subdistrict for Light Commercial/Office and restaurant with drive-in or drive-through service uses within the Light Commercial/Office Subdistrict of Planned Development District No. 631, the West Davis Special Purpose District and an R-7.5(A) Single Family District on property on the southwest corner of West Davis Street and North Westmoreland Road.

Maker: Anglin Second: Houston

Result: Carried: 14 to 0

For: 14 - Anglin, Rieves\*, Houston, Davis, Shidid, Anantasomboon, Haney, Jung, Housewright, Schultz, Peadon, Murphy, Ridley, Tarpley

Against: 0 Absent: 0

Vacancy: 1 - District 7

\*out of the room, shown voting in favor

Notices: Area: 500 Mailed: 77 Replies: For: 3 Against: 3

Speakers: For: Marty Brown, 1811 Marydale Dr., Dallas, TX, 75208

Against: None

#### APPLICANT'S PROPOSED AMENDING CONDITIONS

Note: Due to the size of the PD, only the portions of the conditions pertinent to this request are included in this report.

#### ARTICLE 631.

#### PD 631.

#### **West Davis Special Purpose District**

#### SEC. 51P-631.101. LEGISLATIVE HISTORY.

PD 631 was established by Ordinance No. 25209, passed by the Dallas City Council on March 26, 2003. (Ord. 25209)

#### SEC. 51P-631.102. PROPERTY LOCATION AND SIZE.

PD 631 is established on property generally located along West Davis Street, bounded by Walton Walker (Loop 12) on the west and Hampton Road on the east. The size of PD 631 is approximately 523 acres. (Ord. Nos. 25209; 27949)

#### SEC. 51P-631.103. CREATION OF SUBDISTRICTS.

- (a) This district contains one residential subdistrict: Residential R-7.5(A).
- (b) This district is divided into the following nonresidential subdistricts:
  - (1) Light Commercial/Office.
  - (2) Light Commercial/Office Area 1.
  - (3) <u>Light Commercial/Office Area 2.</u>
- (4) Medium Commercial/Office.
  - (5[4]) Medium Commercial/Office Plus.
- $(\underline{6[5]})$  Light Mixed Use. The Light Mixed Use Subdistrict includes the area labelled Light Mixed Use Area-1 on the West Davis Special Purpose District and subdistrict boundary map.
  - (7[6]) Medium Mixed Use.
- (c) A map showing the boundaries of this district and its subdistricts is provided in this article and labelled as Exhibit 631A. A detailed description of the boundaries of this district and its subdistricts is provided in Exhibit 631D. (Ord. Nos. 25209; 27890; 28915)

#### **SEC. 51P-631.104. DEFINITIONS.**

Unless otherwise stated, the definitions contained in Chapter 51A apply to this article. In this district:

- (1) DISTRICT means the entire planned development district (the West Dallas Special Purpose District) created by this article.
- (1.1) MACHINE SHOP means a facility where material is processed and manufactured by machining, cutting, grinding, welding, or similar processes and is assembled or disassembled wholly within an enclosed building. This use does not include the repair of automobiles, commercial vehicles, engines, or other automobile parts.
- establishment, other than a regularly licensed hospital, where manipulated massage or manipulated exercises are practiced upon the human body by anyone not a duly licensed physician or chiropractor whether with or without the use of mechanical, therapeutic, or bathing devices, and includes Turkish bathhouses. This term does not include, however, duly licensed beauty parlors or barbershops or a place wherein registered physical therapists treat only patients recommended by a licensed physician and operated only under such physician's direction. "MASSAGE" means any process consisting of kneading, rubbing, or otherwise manipulating the skin of the body of a human being, either with the hand or by means of electrical instruments or apparatus, or other special apparatus, but does not include massage by duly licensed physicians and chiropractors, and registered physical therapists who treat only patients recommended by a licensed physician and who operate only under such physician's direction, nor massage of the face practiced by beauty parlors or barbershops duly licensed under the penal code of the state.
- (3) SUBDISTRICT means one of the subdistricts referred to in Section 51P-631.103 of this article.
- (4) TATTOO STUDIO means an establishment in which tattooing is performed. TATTOOING means the practice of producing an indelible mark or figure on the human body by scarring or inserting a pigment under the skin using needles, scalpels, or other related equipment. (Ord. Nos. 25209; 27890)

#### SEC. 51P-631.105. INTERPRETATIONS.

- (a) Unless otherwise stated, all references to articles, divisions, or sections in this article are references to articles, divisions, or sections in Chapter 51A.
- (b) No development plan is required, and the provisions of Section 51A-4.702 regarding submission of or amendments to a development plan, site analysis plan, conceptual plan, development schedule, and landscape plan do not apply.
  - (c) Section 51A-2.101, "Interpretations," applies to this article.
  - (d) The following rules apply in interpreting the use regulations in this article:

#### Z156-223(SM)

- (1) The absence of a symbol appearing after a listed use means that the use is permitted by right.
- (2) The symbol [L] appearing after a listed use means that the use is permitted by right as a limited use only. (For more information regarding limited uses, see Section 51A-4.218, "Limited Uses.")
- (3) The symbol [SUP] appearing after a listed use means that the use is permitted by specific use permit only. ["SUP" means "specific use permit." For more information regarding specific use permits, see Section 51A-4.219, "Specific Use Permit (SUP)."]
- (4) The symbol [DIR] appearing after a listed use means that a site plan must be submitted and approved in accordance with the requirements of Section 51A-4.803, "Site Plan Review." ("DIR" means "development impact review." For more information regarding development impact review generally, see Division 51A-4.800, "Development Impact Review.")
- (5) The symbol [RAR] appearing after a listed use means that, if the use has a residential adjacency as defined in Section 51A-4.803, "Site Plan Review," a site plan must be submitted and approved in accordance with the requirements of that section. ("RAR" means "residential adjacency review." For more information regarding residential adjacency review generally, see Division 51A-4.800, "Development Impact Review.")
- (e) If there is a conflict, the text of this article controls over the charts or any other graphic display. (Ord. Nos. 25209; 27890; 28554)

#### SEC. 51P-631.105.1. EXHIBITS.

The following exhibits are incorporated into this article:

- (1) Exhibit 631A: West Davis Special Purpose District and subdistrict boundary map.
  - (2) Exhibit 631B: land use chart.
  - (3) Exhibit 631C: development standards summary chart.
  - (4) Exhibit 631D: property description.
  - (5) Exhibit 631E: Light Commercial/Office Area 1 topography exhibit.
- (6) Exhibit 631F: Light Commercial/Office Area 2 development plan.
- (7) Exhibit 631G: Light Commercial/Office Area 2 landscape plan. (Ord. Nos. 27890; 28554; 28915)

#### SEC. 51P- .105.2. DEVELOPMENT PLAN.

(a) In the Light Commercial/Office Area 2, development and use of the Property must comply with the Light Commercial/Office Area 2 development plan (Exhibit 631F). If

there is a conflict between the text of this article and the Light Commercial/Office Area 2 development plan, the text of this article controls.

(b) In the rest of the district, no development plan is required, and the provisions of Section 51A-4.702 regarding submission of or amendments to a development plan, site analysis plan, conceptual plan, development schedule, and landscape plan do not apply.

# SEC. 51P-631.106. USE REGULATIONS AND DEVELOPMENT STANDARDS IN THE RESIDENTIAL R-7.5(A) SUBDISTRICT.

- (a) <u>Main uses permitted</u>. The uses permitted in this subdistrict are those uses permitted in the R-7.5(A) Single Family District, subject to the same conditions applicable in the R-7.5(A) Single Family District, as set out in the Dallas Development Code, as amended. For example, a use permitted in the R-7.5(A) Single Family District only by specific use permit (SUP) is permitted in this planned development district only by SUP; a use subject to development impact review (DIR) in the R-7.5(A) Single Family District is subject to DIR in this planned development district; etc.
- (b) <u>Accessory uses</u>. As a general rule, an accessory use is permitted in any area in which the main use is permitted. Some specific types of accessory uses, however, due to their unique nature, are subject to additional regulations contained in Section 51A-4.217, "Accessory Uses." For more information regarding accessory uses, consult Section 51A-4.217.
- (c) <u>Yard, lot, and space regulations</u>. The yard, lot, and space regulations contained in Section 51A-4.112(f), "R-7.5(A) District," apply to this subdistrict.
- (d) <u>Off-street parking and loading</u>. Consult the use regulations (Division 51A-4.200) for the specific off-street parking and loading requirements for each use. Consult the off-street parking and loading regulations (Divisions 51A-4.300 et seq.) for information regarding off-street parking and loading generally.
  - (e) Environmental performance standards. See Article VI.
- (f) <u>Landscape regulations</u>. See Article X, except as modified by Section 51P-631.112, "Landscaping." (Ord. 25209)

# SEC. 51P-631.107. USE REGULATIONS AND DEVELOPMENT STANDARDS IN THE LIGHT COMMERCIAL/ OFFICE AND LIGHT COMMERCIAL/ OFFICE AREA 2 SUBDISTRICTS.

- (a) <u>Main uses permitted</u>.
  - (1) <u>Agricultural uses</u>.
    - -- None permitted.
  - (2) Commercial and business service uses.
    - -- Catering service. [SUP]

#### (3) <u>Industrial uses</u>.

-- Temporary concrete or asphalt batching. [By special authorization of the

#### building official.]

- (4) Institutional and community service uses.
  - -- Adult day care facility.
  - -- Cemetery or mausoleum. [SUP]
  - -- Child-care facility.
  - -- Church.
  - -- College, university, or seminary. [SUP]
  - -- Community service center. [SUP]
  - -- Library, art gallery, or museum.
  - -- Public or private school. [SUP]
- (5) <u>Lodging uses</u>.
  - -- None permitted.
- (6) Miscellaneous uses.
  - -- Temporary construction or sales office.
- (7) Office uses.
  - -- Financial institution without drive-in window.
  - -- Medical clinic or ambulatory surgical center.
  - -- Office.
- (8) <u>Recreation uses.</u>
  - -- Public park, playground, or golf course.
- (9) <u>Residential uses</u>.
  - -- None permitted.
- (10) Retail and personal service uses.
  - -- Dry cleaning or laundry store.
  - -- Furniture store. [SUP]
  - -- General merchandise or food store 3,500 square feet or less.
  - -- Personal service uses. [Massage establishment and tattoo studio not

#### allowed.]

- -- Restaurant with drive-in or drive-through service. [In LCO Area 2 only.]
- -- Restaurant without drive-in or drive-through service.

- (11) <u>Transportation uses</u>.
  - -- Transit passenger shelter.
- (12) <u>Utility and public service uses.</u>
  - -- Electrical substation. [SUP]
- -- Local utilities. [See Section 51A-4.212(4). Treat as if in the NS(A) Neighborhood Service District.]
  - -- Police or fire station. [SUP]
  - -- Post office. [SUP]
  - -- Radio, television, or microwave tower. [SUP]
- -- Tower/antenna for cellular communication. [See Section 51A-4.212(10.1). Treat as if in the NS(A) Neighborhood Service District.]
  - -- Utility or government installation other than listed. [SUP]
  - (13) Wholesale, distribution, and storage uses.
    - -- Recycling drop-off container. [See Section 51A-4.213(11.2).]
  - (b) Accessory uses.
- (1) As a general rule, an accessory use is permitted in any area in which the main use is permitted. Some specific types of accessory uses, however, due to their unique nature, are subject to additional regulations contained in Section 51A-4.217, "Accessory Uses." For more information regarding accessory uses, consult Section 51A-4.217.
  - (2) The following accessory uses are not permitted in this subdistrict:
    - -- Accessory community center (private).
    - -- Accessory helistop.
    - -- Accessory medical/infectious waste incinerator.
    - -- Accessory pathological waste incinerator.
    - -- General waste incinerator.
    - -- Private stable.
    - -- Pedestrian skybridges.
- (c) <u>Yard, lot, and space regulations</u>. (Note: The yard, lot, and space regulations in this subsection must be read together with the yard, lot, and space regulations contained in Division 51A-4.400, "Yard, Lot, and Space Regulations." In the event of a conflict between this subsection and Division 51A-4.400, this subsection controls.)
- (1) <u>Front yard</u>. Minimum front yard is 15 feet. <u>In LCO Area 2, light poles with a maximum height of 20 feet are allowed in the required front yard as shown on the Light Commercial/Office Area 2 development plan.</u>
  - (2) <u>Side yard</u>. Minimum side yard is:
- (A) 20 feet where adjacent to or directly across an alley from an R, R(A), D, D(A), TH, TH(A), CH, MF, or MF(A) district, or a planned development district considered to be a residential zoning district; and

- (B) no minimum in all other cases.
- (C) In LCO Area 2, light poles with a maximum height of 20 feet are allowed in the required side yard as shown on the Light Commercial/Office Area 2 development plan.
  - (3) Rear yard. Minimum rear yard is:
- (A) 20 feet where adjacent to or directly across an alley from an R, R(A), D, D(A), TH, TH(A), CH, MF, or MF(A) district, or a planned development district considered to be a residential zoning district; and
  - (B) no minimum in all other cases.
  - (4) <u>Density</u>. Not applicable. (Residential uses are not permitted.)
  - (5) Floor area ratio. Maximum floor area ratio is 0.5.
  - (6) Height.
- (A) <u>Residential proximity slope</u>. If any portion of a structure is over 26 feet in height, that portion may not be located above a residential proximity slope. <u>Exception</u>: Except for chimneys, structures listed in Section 51A-4.408(a)(2) may project through the slope to a height not to exceed the maximum structure height, or 12 feet above the slope, whichever is less. Chimneys may project through the slope to a height 12 feet above the slope and 12 feet above the maximum structure height.
- (B) <u>Maximum height</u>. Unless further restricted under Subparagraph (A), maximum structure height is 30 feet.
- (7) <u>Lot coverage</u>. Maximum lot coverage is 40 percent. Aboveground parking structures are included in lot coverage calculations; surface parking lots and underground parking structures are not.
  - (8) <u>Lot size</u>. No minimum lot size.
- (9) <u>Stories</u>. Maximum number of stories above grade is two. Parking garages are exempt from this requirement, but must comply with the height regulations of Paragraph (6), "Height."
- (d) <u>Off-street parking and loading</u>. Consult the use regulations (Division 51A-4.200) for the specific off-street parking and loading requirements for each use. Consult the off-street parking and loading regulations (Divisions 51A-4.300 et seq.) for information regarding off-street parking and loading generally.
  - (e) <u>Environmental performance standards</u>. See Article VI.
- (f) <u>Landscape regulations</u>. <u>Except as provided in this paragraph, s[S]ee Article X, except as modified by Section 51P-631.112, "Landscaping." <u>In LCO Area 2, landscaping must be provided as shown on the Light Commercial/Office Area 2 landscape plan (Exhibit 631G).</u></u>

#### SEC. 51P-631.112. LANDSCAPING.

- (a) <u>In general</u>. Except as modified in this section, the regulations in Article X, "Landscape and Tree Preservation Regulations," apply to this district. In the event of a conflict between this section and Article X, this section controls.
- (b) <u>Application</u>. Subsection (c) of Section 51A-10.121, "Application of Division," of Division 51A-10.120, "Landscaping," is modified to read as follows: This division becomes applicable to a lot or tract when an application is made for a building permit for construction work that within a 24-month period:
  - (1) increases the number of stories in a building on the lot;
  - (2) increases the combined floor areas of all buildings on the lot; or
  - (3) increases the nonpermeable coverage on the lot.

#### (c) <u>Light Mixed Use Area-1</u>.

#### (1) <u>Machine shop</u>.

- (A) Prior to the issuance of a certificate of occupancy, landscaping must be provided as shown on the Light Mixed Use Area-1 development plan.
- (B) Automatic sprinkler systems are not required for landscaping located within a public right-of-way. Landscaping within a public right-of-way must be located within 100 feet of a verifiable water source.

#### (2) Private license granted.

- (A) The city council hereby grants a revocable, non-exclusive license to the owners or tenants (with the written consent of the owner) of all property in Light Mixed Use Area-1 for the exclusive purpose of authorizing compliance with the landscaping requirements of this subsection. An owner or tenant is not required to pay an initial or annual fee for this license, although a fee may be charged for issuance of a landscape permit. This private license will not terminate at the end of any specific period, however, the city council reserves the right to terminate this license at will, by resolution passed by the city council, any time such termination becomes necessary. The determination by the city council of the need for termination is final and binding. The city shall become entitled to possession of the licensed area without giving any notice and without the necessity of legal proceedings to obtain possession when, in its judgment, the purpose or use of the license is inconsistent with the public use of the right-of-way or when the purpose or use of the license is likely to become a nuisance or a threat to public safety. Upon termination of the license by the city council, each owner or tenant shall remove all improvements and installations in the public rights-of-way to the satisfaction of to the director of public works and transportation.
- (B) An owner or tenant is not required to comply with any landscaping requirement to the extent that compliance is made impossible due to the city council's revocation of the private license granted by this paragraph.
- (C) Upon the installation of landscaping and related amenities, such as irrigation systems, in the public rights-of-way, the owner or tenant shall procure, pay for, and keep in full

#### Z156-223(SM)

force and effect commercial general liability insurance coverage with an insurance company authorized to do business in the State of Texas and otherwise acceptable to the city, covering, but not limited to, the liability assumed under the private license granted under this paragraph, with combined single limits of liability for bodily injury and property damage of not less that \$1,000,000 for each occurrence, and \$2,000,000 annual aggregate. Coverage under this liability policy must be on an occurrence basis and the city shall be named as additional insured. Proof of such insurance must be sent to: Office of Risk Management, City of Dallas, 1500 Marilla, Dallas, Texas 75201, and the policy must provide for 30 days prior written notice to the Office of Risk Management of cancellation, expiration, non-renewal, or material change in coverage. All subrogation rights for loss or damage against the city are hereby waived to the extent that they are covered by this liability insurance policy.

(D) Each owner or tenant is responsible for maintaining the landscaping in a healthy, growing condition, for keeping related amenities in good repair and condition, and for keeping the premises safe and from deteriorating in value or condition, at no expense to the city. The city is absolutely exempt from any requirements to make repairs or to maintain the landscaping, related amenities, or the premises. The granting of a license for landscaping and related amenities under this paragraph does not release the owner or tenant from liability for the installation or maintenance of trees, landscaping, and related amenities in the public right-of-way.

#### (3) <u>Landscape permit</u>.

- (A) It is the responsibility of the property owner to apply for and obtain a landscape permit before locating trees, landscaping, or related amenities in the right-of-way. An application for a landscape permit must be made to the building official. The application must be in writing on a form approved by the building official and accompanied by plans or drawings showing the area of the right-of-way affected and the planting or other amenities proposed.
- (B) Upon receipt of the application and any required fees, the building official shall circulate it to all affected city departments and utilities for review and comment. If, after receiving comments from affected city departments and utilities, the building official determines that the construction, planting, or other amenities proposed will not be inconsistent with and will not unreasonably impair the public use of the right-of-way, the building official shall issue a landscape permit to the property owner; otherwise, the building official shall deny the permit.
- (C) A property owner is not required to comply with any landscaping requirement of this subsection if compliance is made impossible due to the building official's denial of a landscape permit.
- (D) A landscape permit issued by the building official is subject to immediate revocation upon written notice if at any time the building official determines that the use of the right-of-way authorized by the permit is inconsistent with or unreasonably impairs the public use of the right-of-way. The property owner is not required to comply with any landscaping requirement of this subsection if compliance is made impossible due to the building official's revocation of a landscape permit.
- (E) The issuance of a landscape permit under this paragraph does not excuse the property owner, his agents, or employees from liability for the installation or maintenance of trees or other amenities in the public right-of-way. (Ord. Nos. 25209; 27890)

#### SEC. 51P-631.113. SIGNS.

Signs must comply with the provisions for business zoning districts contained in Article VII, "Sign Regulations." (Ord. 25209)

#### SEC. 51P-631.114. ADDITIONAL PROVISIONS.

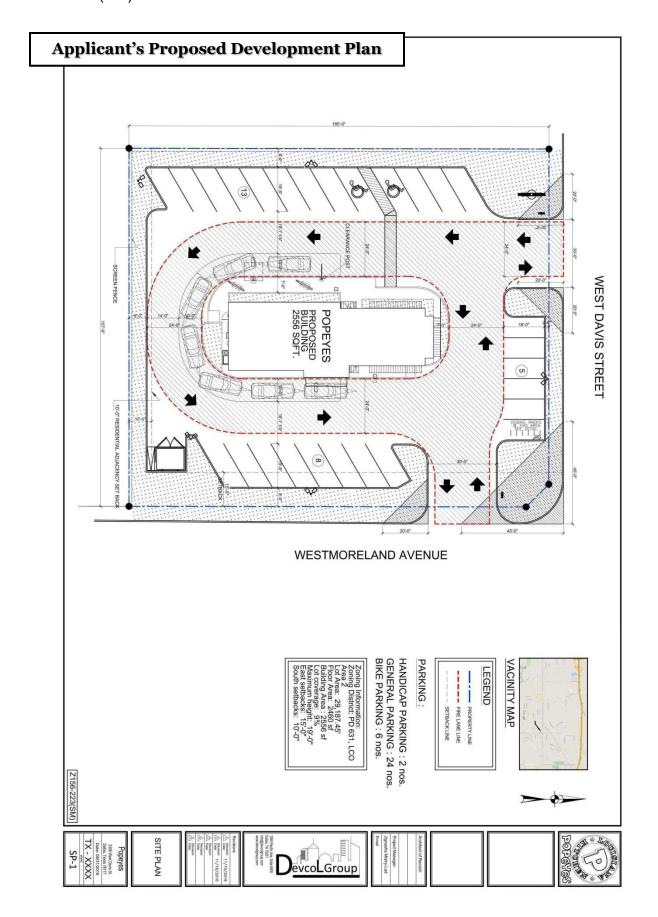
- (a) Property within this district must be properly maintained in a state of good repair and neat appearance.
- (b) Development and use of property within this district must comply with all applicable federal and state laws and regulations, and with all applicable ordinances, rules, and regulations of the city. (Ord. Nos. 25209; 26102)

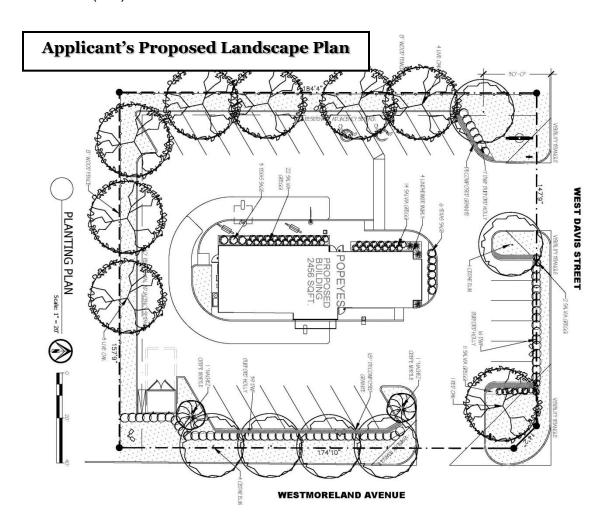
#### SEC. 51P-631.115. COMPLIANCE WITH CONDITIONS.

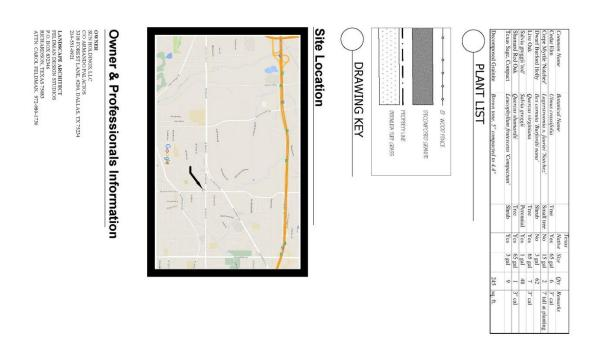
- (a) All paved areas, permanent drives, streets, and drainage structures, if any, must be constructed in accordance with standard city specifications, and completed to the satisfaction of the director of public works and transportation.
- (b) The building official shall not issue a building permit or a certificate of occupancy for a use in this district until there has been full compliance with this article, the Dallas Development Code, the construction codes, and all other ordinances, rules, and regulations of the city. (Ord. Nos. 25209; 26102)

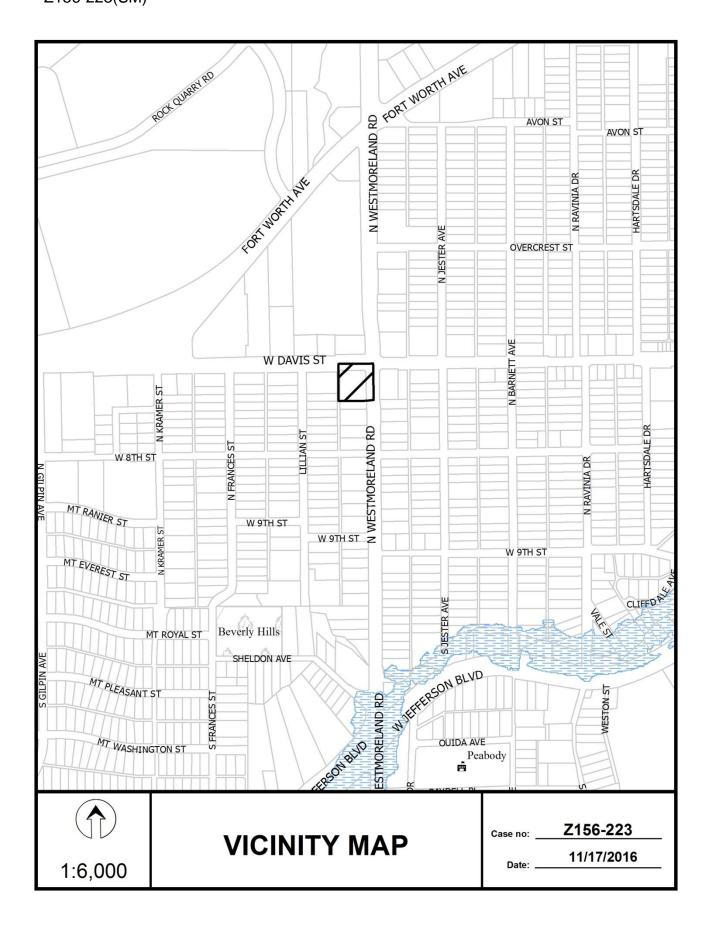
#### SEC. 51P-631.116. LAND USE AND DEVELOPMENT STANDARDS CHARTS.

A land use chart is provided in this article and labeled as Exhibit 631B, and a development standards chart is provided in this article and labeled as Exhibit 631C. In the event of a conflict between these charts and the text of this article, the text controls. (Ord. Nos. 25209; 28915)

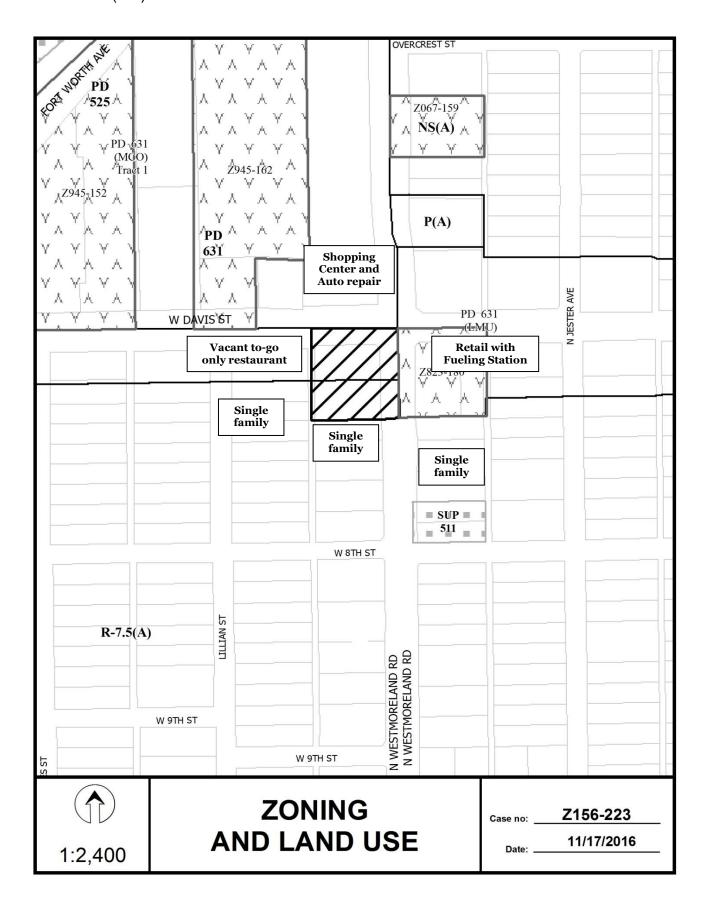












# **CPC Responses**



11/30/2016

# Reply List of Property Owners Z156-223

77 Property Owners Notified 3 Property Owners in Favor 3 Property Owners Opposed

Reply	Label #	Address		Owner	
	1	3308	W DAVIS ST	POP HOLDINGS LP	
	2	3317	W DAVIS ST	KANAN NADER	
	3	3333	W DAVIS ST	WESTMORELAND PLAZA JV	
	4	503	N WESTMORELAND RD	GONZALEZ FELIPE N	
	5	415	N WESTMORELAND RD	ROBERTS LUKE J	
	6	409	S WESTMORELAND RD	MARTINEZ SILVERIO	
	7	403	N WESTMORELAND RD	PALLARES VICTOR M &	
	8	3320	W DAVIS ST	SEAFOOD SHACK INC	
	9	506	LILLIAN ST	HUERTA MARTA &	
	10	504	LILLIAN ST	ESPINOSA VERONICA	
	11	418	LILLIAN ST	VILLAGOMEZ R M	
	12	414	LILLIAN ST	HERRERA CRISTINA	
	13	410	LILLIAN ST	BADILLO SERGIO & OLGA	
	14	406	LILLIAN ST	CHAIDES ELIAS	
	15	315	N WESTMORELAND RD	MARTINEZ MARIANO & CRYSTAL	
Χ	16	311	N WESTMORELAND RD	HUERTA AMADOR & ROSA	
	17	334	LILLIAN ST	GUTIERREZ AMY N	
	18	330	LILLIAN ST	JAYME FLORINA B	
	19	326	LILLIAN ST	VILLATORO JOSE R &	
	20 322 LILLIAN ST ALC		ALCALA ELEAZAR SR & LISA		
	21 519 LILLIAN ST AKPUNKU EN		AKPUNKU EMEKA ET AL		
	22	517	LILLIAN ST	MARQUEZ SEFERINA SOSA &	
	23	507	LILLIAN ST	ARGUMEDO OSCAR &	
	24	503	LILLIAN ST	CRAIG VERA LOPEZ	
	25	419	LILLIAN ST	VERACRUZ SIMONE	
	26	415	LILLIAN ST	LOPEZ TERESA V	

#### 11/30/2016

Reply	Label #	Address		Owner		
	27	411	LILLIAN ST	RAFAMAN INVESTMENTS LLC		
	28	407	LILLIAN ST	GARCIA JESSIE		
	29	403	LILLIAN ST	MARTINEZ IVAN		
O	30	3434	W DAVIS ST	MILLER NORMAN A II &		
	31	510	N FRANCES ST	RESENDIZ HILARIO O &		
	32	506	N FRANCES ST	MARTINEZ DANIEL &		
	33	502	N FRANCES ST	COUCH TAWANA YVONNE		
	34	418	N FRANCES ST	ARELLANO FIDELMAR		
	35	414	N FRANCES ST	GARZA LUIS A		
	36	410	N FRANCES ST	ARVIZU EUSTACIA		
X	37	406	N FRANCES ST	GARCIA DAVID P & MARIA		
	38	327	LILLIAN ST	LOPEZ MARTIN &		
	39	323	LILLIAN ST	CERPA JESUS FRANCISCO &		
	40	3400	FORT WORTH AVE	BRYANT BRADY W		
	41	3410	FORT WORTH AVE	FORT DAVIS CAVAZOS I LLC		
	42	618	N JESTER AVE	TEMPLO DE PODER Y GOZO		
	43	702	N WESTMORELAND RD	SOS CUSTOM HOMES INC		
	44	626	N WESTMORELAND RD	ASH LIZ PROPERTIES INC		
	45	614	N WESTMORELAND RD	GARZA RICARDO		
	46	3217	W DAVIS ST	M CACERES ENTERPRISES INC		
	47	619	N JESTER AVE	CAMACHO MIGUEL		
	48	623	N JESTER AVE	VASQUEZ ALICIA		
	49	625	625 N JESTER AVE ALVAREZ MARY L			
	50	703	N JESTER AVE	WEBB LARRY M		
	51	707	N JESTER AVE	BONILLA ERICK & SONIA		
	52	3230	W DAVIS ST	SEJ ASSET MGMT & INV CO		
	53	502	N WESTMORELAND RD	GONZALEZ LUCIANO & MARIA D		
	54	418	N WESTMORELAND RD	AZPEITIA PEDRO M		
	55	414	N WESTMORELAND RD	RIVERA ARMANDO & JUANTIA		
	56	403	N JESTER AVE	YPINA ERICA		
Ο	57	415	N JESTER AVE	KREMPIN LINDA R		

## Z156-223(SM)

#### 11/30/2016

Reply	Label #	Address		Owner
	58	419	N JESTER AVE	PEREZ JOSE & ALICIA
	59	503	N JESTER AVE	CERPA CARLOS & VIRGINIA
	60	507	N JESTER AVE	AGUILERA CRISPIN &
	61	511	N JESTER AVE	SANASEROS JESSE
	62	3206	W DAVIS ST	DAVIS NP LLC
	63	3116	W DAVIS ST	MARTINEZ RAUL & LETICIA
	64	502	N JESTER AVE	ESPINOZA DOMINGO ROMAN &
	65	418	N JESTER AVE	RANGEL RIGOBERTO
	66	414	N JESTER AVE	YPINA ISMAEL & EPIFANIA
	67	410	N JESTER AVE	ZARATE ERCILIA C
X	68	406	N JESTER AVE	CORTEZ CRESENCIO RIVAS &
O	69	318	N WESTMORELAND RD	LEONARD J P
	70	314	N WESTMORELAND RD	RODRIGUEZ GILBERTO &
	71	310	N WESTMORELAND RD	RODRIGUEZ GILBERTO &
	72	315	N JESTER AVE	OROZCO CECILIA
	73	319	N JESTER AVE	MARQUEZ ENRIQUE & MARTHA
	74	3407	W DAVIS ST	MARTINEZ FERNANDO &
	75	406	N WESTMORELAND RD	RUIZ JESSE M &
	76	402	N WESTMORELAND RD	MARQUEZ DANIEL H
	77	3220	W DAVIS ST	STANDAR LP

#### **AGENDA ITEM #28**

**KEY FOCUS AREA:** Economic Vibrancy

AGENDA DATE: February 8, 2017

COUNCIL DISTRICT(S): 7

**DEPARTMENT:** Sustainable Development and Construction

CMO: Mark McDaniel, 670-3256

MAPSCO: 49 T

#### **SUBJECT**

A public hearing to receive comments regarding an application for and an ordinance granting a Specific Use Permit for a mini-warehouse use on property zoned a CR-D Community Retail District with a D Liquor Control Overlay on the southeast corner of Military Parkway and North St. Augustine Road

Recommendation of Staff and CPC: Approval for a ten-year period with eligibility for automatic renewals for additional ten-year periods, subject to a site plan, elevations, and conditions

#### Z156-270(JM)

Note: This item was considered by the City Council at a public hearing on January 25, 2017, and was deferred until February 8, 2017, with the public hearing open

#### **HONORABLE MAYOR & CITY COUNCIL**

**WEDNESDAY, FEBRUARY 8, 2017** 

ACM: Mark McDaniel

**FILE NUMBER:** Z156-270(JM) **DATE FILED:** May 27, 2016

**LOCATION:** Southeast corner of Military Parkway and North St. Augustine Road

COUNCIL DISTRICT: 7 MAPSCO: 49-T

SIZE OF REQUEST: Approx. 2.95 acres CENSUS TRACT: 0121.00

**REPRESENTATIVE:** Michael R. Coker

**APPLICANT / OWNER:** DFW Advisors Ltd. Co.; Military Parkway Joint Venture

**REQUEST:** An application for a Specific Use Permit for a mini-

warehouse use on property zoned a CR-D Community Retail

District with a D Liquor Control Overlay.

**SUMMARY:** The purpose of this request is to allow for the construction of

approximately 61,593 square feet of storage space consisting of five, one-story structures. The proposed miniwarehouse use will include a 1,000 square foot accessory

office (six total buildings).

CPC RECOMMENDATION: <u>Approval</u> for a ten-year period with eligibility

for automatic renewals for additional ten-year periods, subject to a site plan, elevations, and

conditions.

**STAFF RECOMMENDATION:** <u>Approval</u> for a ten-year period with eligibility

for automatic renewals for additional ten-year periods, subject to a site plan, elevations, and

conditions.

#### **BACKGROUND INFORMATION:**

- The ±2.95 acre request site is undeveloped.
- The applicant proposes to operate a mini-warehouse use which would add over 62,000 square feet of building area to the currently undeveloped site.
- The applicant has provided design standards, elevations, and a 10' landscape buffer to provide extra consideration for the aesthetics of the area and to protect neighborhoods and a basketball court to the south.

**Zoning History:** There have not been any recent zoning cases in the area in the past five years.

#### **Thoroughfares/Streets:**

Thoroughfare/Street	Туре	Existing ROW	
Military Parkway	Principal Arterial	100 ft.	
St. Augustine Road	Collector	60 ft.	

<u>Traffic:</u> The Engineering Division of the Department of Sustainable Development and Construction has reviewed the request and determined that it will not have a detrimental impact on the surrounding street system.

<u>Comprehensive Plan</u>: The <u>forwardDallas! Comprehensive Plan</u> was adopted by the City Council in June 2006. The <u>forwardDallas! Comprehensive Plan</u> outlines several goals and policies which can serve as a framework for assisting in evaluating the applicant's request.

The comprehensive plan does not make a specific land use recommendation related to the request, however the *forwardDallas! Vision Illustration* is comprised of a series of Building Blocks that depict general land use patterns. Building Blocks are generalized patterns without well-defined boundaries that indicate where certain types and densities of development might logically occur. The Plan identifies the request site being located in a Residential Building Block.

Single-family dwellings are the dominate land use in these areas. Some shops, restaurants or institutional land uses such as schools and religious centers that serve neighborhood residents may be located at the edges or at key intersections. The request site is located at a key intersection on the outskirts of single family and multifamily uses.

#### **Land Use Compatibility:**

	Zoning	Land Use	
Site	CR w/D-Overlay	Undeveloped	
North	LI w/D-1 Overlay	Distribution Center	
East	MF-2(A), SUP No. 538 Apartments, Day Nursery		
South PDD No. 413 Water tower 8		Water tower & Basketball	
	Courts		
Southwest	TH-2(A)	Duplexes & Single Family	
West	CR w/D-Overlay	Apartments	
Northwest	CS w/Deed Restrictions	Undeveloped	

The land uses adjacent to the request site are developed with multifamily and local utility (water tower) uses. Specific Use Permit No. 538 is developed with a day nursery. While PD No. 413 provides for an elevated water tower, they also have two basketball courts for the public which are immediately south of the subject site. The request site has frontages on Military Parkway and St. Augustine Road. The property north of the request site, across Military Parkway is mostly developed with industrial uses including a distribution center and semi-truck-driving training.

The proposed mini-warehouse use will have requirements for building materials to exclude materials that may not be consistent with the surrounding residential developments. A minimum of 80 percent brick concrete masonry unit split face, or stone or hardie cementatious siding, excluding fenestration will be required. The maximum structure height is 24 feet. The applicant will comply with the development regulations in the CR District. Hours of operation for the office will be between 8:00 a.m. and 6:00 p.m., Monday through Friday; and between 9:00 a.m. and 5:00 p.m. on Saturday. The storage units will be accessible by key pad at all times. Finally, outside storage of vehicles, parking for vehicles for rent, boats, and/or equipment is prohibited.

The general provisions for a Specific Use Permit in Section 51A-4.219 of the Dallas Development Code specifically state: (1) The SUP provides a means for developing certain uses in a manner in which the specific use will be consistent with the character of the neighborhood; (2) Each SUP application must be evaluated as to its probable effect on the adjacent property and the community welfare and may be approved or denied as the findings indicate appropriate; (3) The city council shall not grant an SUP for a use except upon a finding that the use will: (A) complement or be compatible with the surrounding uses and community facilities; (B) contribute to, enhance, or promote the welfare of the area of request and adjacent properties; (C) not be detrimental to the public health, safety, or general welfare; and (D) conform in all other respects to all applicable zoning regulations and standards. The regulations in this chapter have been established in accordance with a comprehensive plan for the purpose of promoting the health, safety, morals, and general welfare of the city.

The proposed mini-warehouse use is compatible with the surrounding uses which consist of multifamily, local utility, and light industrial uses. The Development Code has regulations such as residential proximity slope, buffer yards and an increased setback to mitigate

potential compatibility concerns with the adjoining residential uses to the east and west. This use will not be a detriment to the public health, safety or general welfare of the community.

#### **Development Standards:**

DISTRICT	SET Front	BACKS Side/Rear	Density	Height	Lot Coverage	Special Standards	PRIMARY Uses
CR Community retail	15'	20' adjacent to residential OTHER: No Min.	0.75 FAR overall 0.5 office	54' 4 stories	60%	Proximity Slope Visual Intrusion	Retail & personal service, office

**Landscaping:** Landscaping of any development will be in accordance with Article X, as amended. Additionally, the applicant has agreed to provide a ten-foot buffer strip along the entire property line. This should help ease the view of the units from neighboring residential developments, the water tower/basketball courts, and rights-of-way.

The development code also requires the following plant materials in a landscape buffer strip:

If a fence with a buffer strip is required along any part of the perimeter of a lot, the buffer strip must contain either one large canopy tree or two large non-canopy trees at a minimum average density of one large canopy tree or two large non-canopy trees for each 50 linear feet of the buffer strip, with new trees spaced no less than 25 feet apart.

When a fence is not provided, the applicant will have to comply with the design standards and must contain one of the following groups of plant materials at a minimum average density of one group for each 50 linear feet of the buffer strip:

- (i) One large canopy tree and one large non-canopy tree.
- (ii) One large canopy tree and three small trees.
- (iii) One large canopy tree and three large evergreen shrubs.
- (iv) One large canopy tree, two small trees, and one large evergreen shrub.
- (v) One large canopy tree, one small tree, and two large evergreen shrubs.
- (vi) Two large non-canopy trees.

<u>Parking</u>: The off-street parking requirement for a mini-warehouse use is a minimum of six spaces. Spaces may not be used for outside storage, vehicle storage, or parking for vehicles for rent.

## LIST OF OFFICERS

Applicant: DFW Advisors Ltd. Co.—James Falvo

Owner: Military Parkway Joint Venture—Bruce Harbour

### **CPC Action:**

#### **December 1, 2016**

**Motion:** It was moved to recommend **approval** of a Specific Use Permit for a mini-warehouse use for a ten-year period with eligibility for automatic renewals for additional ten-year periods, subject to a site plan, elevations, and conditions on property zoned a CR-D Community Retail District with a D Liquor Control Overlay on the southeast corner of Military Parkway and North St. Augustine Road.

Maker: Houston Second: Anglin

Result: Carried: 14 to 0

For: 14 - Anglin, Rieves, Houston, Davis, Shidid, Anantasomboon, Haney, Jung, Housewright,

Anantasomboon, Haney, Jung, Housew Schultz, Peadon, Murphy, Ridley, Tarpley

Against: 0 Absent: 0

Vacancy: 1 - District 7

**Notices:** Area: 300 Mailed: 59 **Replies:** For: 1 Against: 0

**Speakers**: For (Did not speak): Michael Coker, 3111 Canton St., Dallas, TX, 75226

Against: None

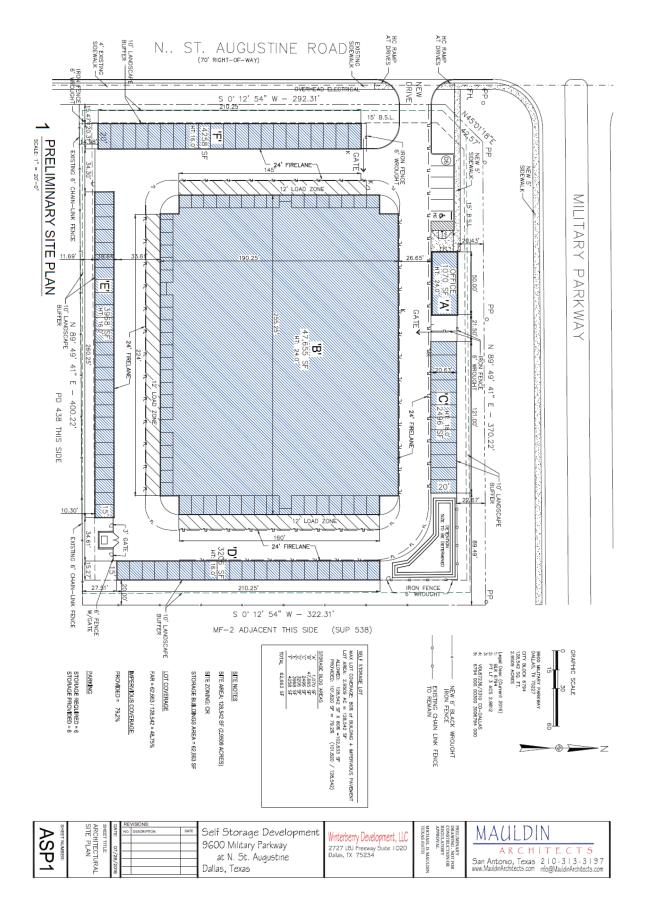
#### **CPC RECOMMENDED SUP CONDITIONS**

- 1. <u>USE:</u> The only use authorized by this specific use permit is a mini-warehouse.
- 2. <u>SITE PLAN AND ELEVATIONS PLAN:</u> Use and development of the Property must comply with the attached site plan and elevations plan.
- 3. <u>TIME LIMIT</u>: This specific use permit expires on\_\_\_\_\_\_, (ten-year period from the passage of this ordinance, but is eligible for automatic renewal for additional <u>ten-year</u> periods pursuant to Section 51A-4.219 of Chapter 51A of the Dallas City Code, as amended. For automatic renewal to occur, the Property owner must file a complete application for automatic renewal with the director before the expiration of the current period. Failure to timely file a complete application will render this specific use permit ineligible for automatic renewal. (Note: The Code currently provides that applications for automatic renewal must be filed after the 180th but before the 120th day before the expiration of the current specific use permit period. The Property owner is responsible for checking the Code for possible revisions to this provision. The deadline for applications for automatic renewal is strictly enforced.)
- 3. <u>LANDSCAPING</u>: In addition to compliance with Article X, a ten-foot buffer strip is required along the entire property line.

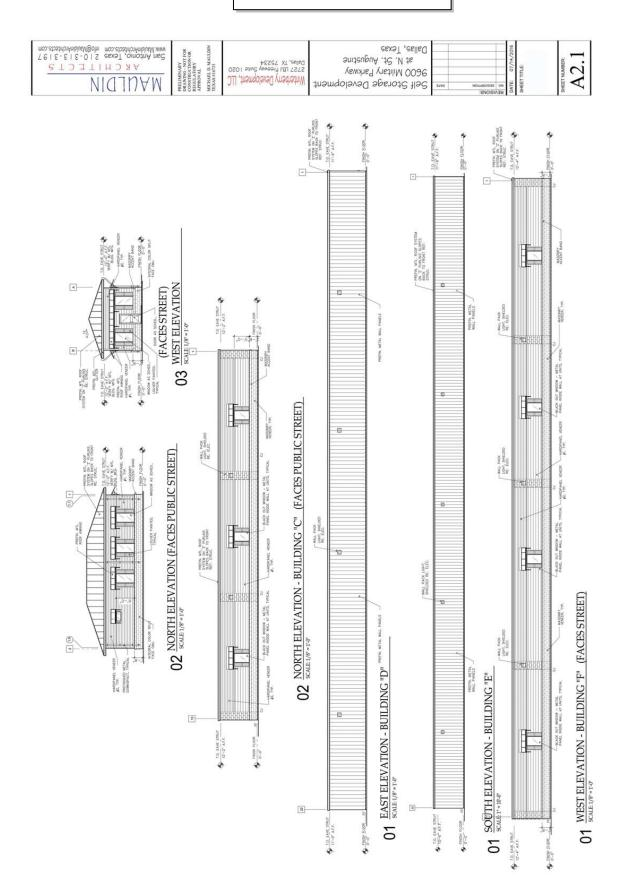
#### 4. FLOOR AREA:

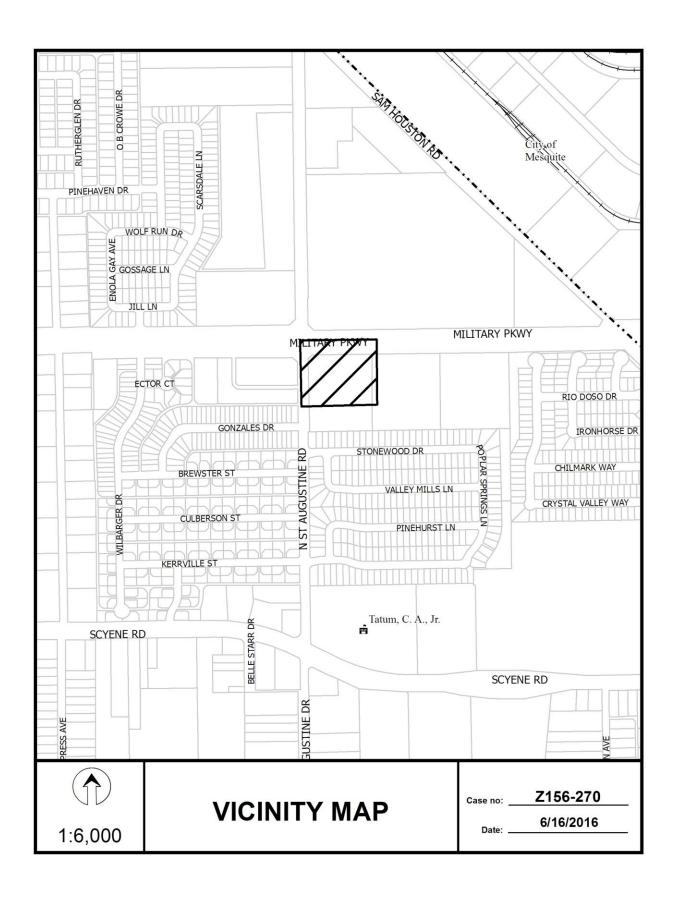
- a. Total maximum floor area for the storage buildings is 61,593 square feet.
- b. Maximum floor area for the office is 1,070 square feet in the location shown on the attached site plan.
- 5. <u>HOURS OF OPERATION:</u> The mini-warehouse office may only operate between 8:00 a.m. and 6:00 p.m., Monday through Friday; and between 9:00 a.m. and 5:00 p.m. on Saturday.
- 6. <u>OUTSIDE STORAGE:</u> Outside storage of vehicles, parking for vehicles for rent, boats, and /or equipment is prohibited.
- 7. <u>HEIGHT:</u> The use authorized by this specific use permit may not exceed 24 feet in height.
- 8. <u>MATERIALS:</u> The exterior facades must be a minimum 80 percent concrete masonry unit split face, or stone or hardie cementatious siding, excluding fenestration.
- 9. <u>MAINTENANCE:</u> The Property must be properly maintained in a state of good repair and neat appearance.
- 10. <u>GENERAL REQUIREMENTS:</u> Use of the Property must comply with all federal and state laws and regulations, and with all ordinances, rules, and regulations of the City of Dallas.

#### **PROPOSED SITE PLAN**

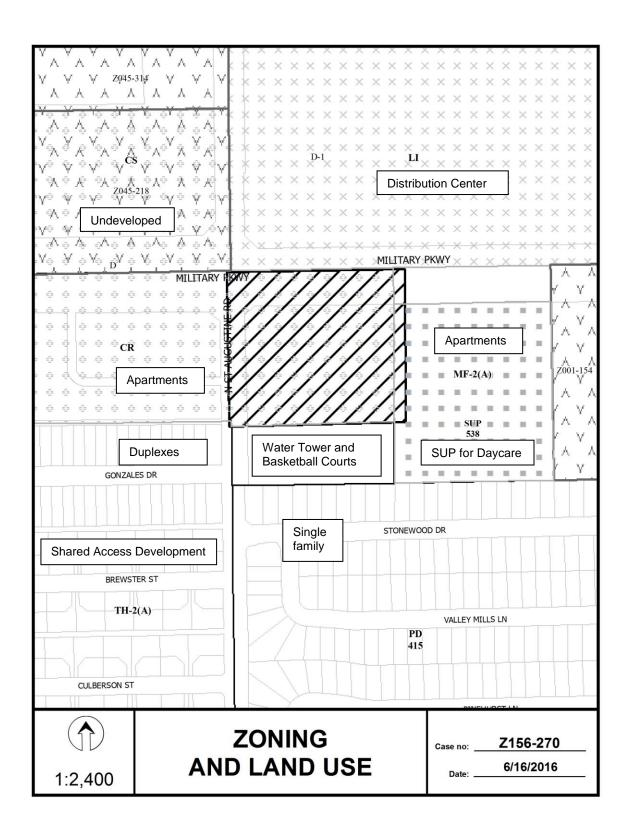


## **PROPOSED ELEVATIONS**

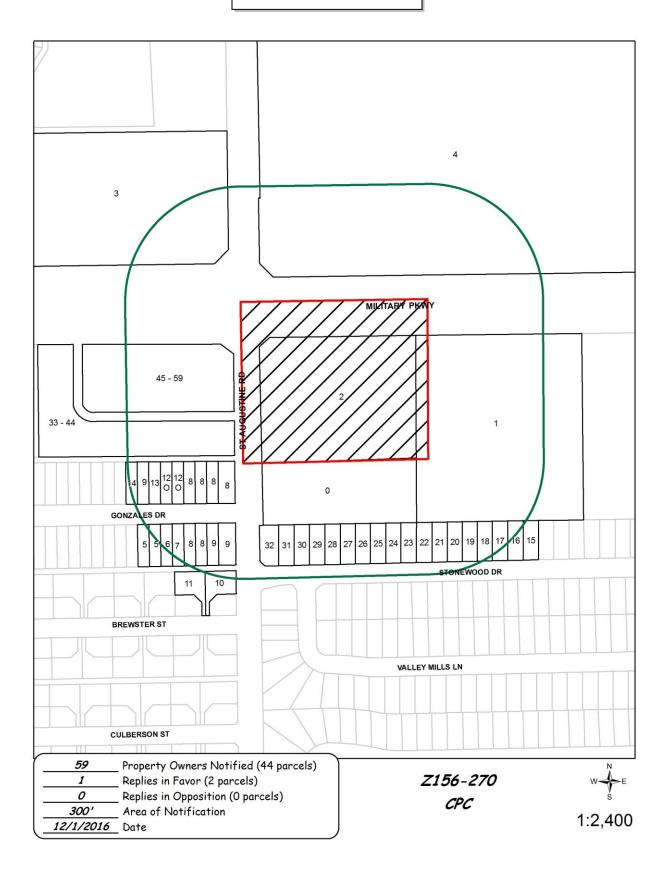








## **CPC RESPONSES**



11/30/2016

# Reply List of Property Owners

Z156-270

59 Property Owners Notified

1 Property Owners in Favor 0 Property Owners Opposed

Reply	Label #	Address		Owner
	1	9710	MILITARY PKWY	9710 HOLDINGS LLC
	2	9600	MILITARY PKWY	MILITARY PARKWAY JV
	3	3700	ST AUGUSTINE RD	BLACK LABEL PARTNERS LP
	4	9757	MILITARY PKWY	STEVENS TRANSPORT INC
	5	9548	GONZALES DR	BKPR FUND I LLC
	6	9556	GONZALES DR	BELL TYRONE
	7	9560	GONZALES DR	PENA MARIA DOLORES
	8	9564	GONZALES DR	GORROSTIETA MARCO
	9	9572	GONZALES DR	TABMM 5112 HOLDINGS LLC
	10	9555	BREWSTER ST	ANDRADE ESTABAN
	11	9543	BREWSTER ST	JACKSON GARY C
O	12	9559	GONZALES DR	CL CAPITAL PPTY MGMT LLC
	13	9551	GONZALES DR	HERRMANN ROGER
	14	9543	GONZALES DR	MEBRAHTU SIMON N & MULE TSEGGAI ARAIA
	15	9711	STONEWOOD DR	HUEZO FRANCISCO ARTURO &
	16	9707	STONEWOOD DR	GARZA HUMBERTO &
	17	9703	STONEWOOD DR	EATON SONEK
	18	9659	STONEWOOD DR	BROWN BRENDA D
	19	9655	STONEWOOD DR	ZWJ LLC
	20	9651	STONEWOOD DR	VIDALES BALTAZAR
	21	9647	STONEWOOD DR	DAVIS KARL E
	22	9643	STONEWOOD DR	JACKSON BRENDA
	23	9639	STONEWOOD DR	ALONSO LORENA
	24	9635	STONEWOOD DR	CARDOSO JOVITO &
	25	9631	STONEWOOD DR	ESQUIVEL FRANCO
	26	9627	STONEWOOD DR	SALAZAR FRANCISCO &

#### 11/30/2016

Reply	Label #	Address		Owner
	27	9623	STONEWOOD DR	CARPENTER JOHN L &
	28	9619	STONEWOOD DR	RODRIGUEZ GERARDO &
	29	9615	STONEWOOD DR	ROMERO JAMIE
	30	9611	STONEWOOD DR	SHEPPARD COLIN I &
	31	9607	STONEWOOD DR	HERNANDEZ DAVID A
	32	9603	STONEWOOD DR	MARTINEZ YESENIA &
	33	9524	MILITARY PKWY	HARDIN CORRINE CATHERINE
	34	9524	MILITARY PKWY	NAVILLUS LLC
	35	9524	MILITARY PKWY	CHA REZ YALL LLC
	36	9524	MILITARY PKWY	FRAZIER JO HELLEN
	37	9524	MILITARY PKWY	HARDIN CORRINE CATHERINE
	38	9524	MILITARY PKWY	STONEHILL CONSULTANT GROUP
	39	9524	MILITARY PKWY	MOSAEDI VICTORIA &
	40	9524	MILITARY PKWY	HOWARD ADRIAN & KRYSTAL
	41	9524	MILITARY PKWY	TADAYON BAHAREH A
	42	9524	MILITARY PKWY	HARDIN CORRINE CATHERINE
	43	9524	MILITARY PKWY	HARDIN GEORGE W &
	44	9524	MILITARY PKWY	BRYANT SHIRLEY VERNON
	45	9524	MILITARY PKWY	MOSAEDI VICTORIA &
	46	9524	MILITARY PKWY	HARDIN CORINE C
	47	9524	MILITARY PKWY	HOWARD ADRIAN & KRYSTAL
	48	9524	MILITARY PKWY	NAVILLUS LLC
	49	9524	MILITARY PKWY	HARDIN CORRINE CATHERINE
	50	9524	MILITARY PKWY	STONEHILL CONSULTANT
	51	9524	MILITARY PKWY	BROWN SIMON & ASSOCIATES LLC
	52	9524	MILITARY PKWY	WILLIAMS EARNEST D
	53	9524	MILITARY PKWY	BROWN SIMON AND ASSOCIATES LLC
	54	9524	MILITARY PKWY	HARDIN GEORGE WILLIAM
	55	9524	MILITARY PKWY	DAVIS JENE A &
	56	9524	MILITARY PKWY	HARDIN CORRINE CATHERINE
	57	9524	MILITARY PKWY	STONEHILL CONSULTANT GROUP LLC

## Z156-270(JM)

#### 11/30/2016

Reply	Label #	Address		Owner
	58	9524	MILITARY PKWY	GREEN ROBERT E & DORISULA
	59	9524	MILITARY PKWY	JACKSON NELLIE E

#### **AGENDA ITEM #29**

**KEY FOCUS AREA:** Economic Vibrancy

AGENDA DATE: February 8, 2017

COUNCIL DISTRICT(S): 8

**DEPARTMENT:** Sustainable Development and Construction

CMO: Mark McDaniel, 670-3256

**MAPSCO:** 69A M; 70 J

#### **SUBJECT**

A public hearing to receive comments regarding an application for (1) a CR Community Retail District with deed restrictions volunteered by the applicant, and (2) a Specific Use Permit for the sale of alcoholic beverages in conjunction with a general merchandise store 3,500 square feet or less on property zoned an NS(A)-D-1 Neighborhood Service District with a D-1 Liquor Control Overlay, with an ordinance granting a CR Community Retail District and a resolution accepting deed restrictions volunteered by the applicant on the west corner of South Beltline Road and Garden Grove Drive

<u>Recommendation of Staff</u>: <u>Approval</u> of a CR Community Retail District with deed restrictions volunteered by the applicant; and <u>approval</u> of a Specific Use Permit for a two-year period with eligibility for automatic renewals for additional five-year periods, subject to a revised site plan and conditions

<u>Recommendation of CPC</u>: <u>Approval</u> of a CR Community Retail District with deed restrictions volunteered by the applicant; and <u>denial</u> of a Specific Use Permit <u>Z156-289(JM)</u>

Note: This item was considered by the City Council at a public hearing on January 11, 2017, and was deferred until February 8, 2017, with the public hearing open

#### HONORABLE MAYOR & CITY COUNCIL

**WEDNESDAY, FEBRUARY 8, 2017** 

**ACM: Mark McDaniel** 

FILE NUMBER: Z156-289(JM) DATE FILED: June 20, 2016

**LOCATION:** On the west corner of South Beltline Road and Garden Grove Drive

COUNCIL DISTRICT: 8 MAPSCO: 69A-M, 70-J

SIZE OF REQUEST: ±2.3 acres CENSUS TRACT: 0171.01

**REPRESENTATIVE:** Michael R. Coker Company

APPLICANT/OWNER: 1500 S. Beltline, LLC

**REQUEST:** An application for 1) a CR Community Retail District with deed

restrictions volunteered by the applicant; and 2) a Specific Use Permit for the sale of alcoholic beverages in conjunction with a general merchandise store 3,500 square feet or less on property zoned an NS(A)-D-1 Neighborhood Service District

with a D-1 Liquor Control Overlay.

**SUMMARY:** The purpose of this request is to allow the applicant to sell

alcohol for off-premise consumption in a convenience store. The CR District allows a fueling station by right, and a variety of different sized retail uses. Furthermore, the applicant proposes to volunteer deed restrictions that prohibit certain uses. An

amended site plan has been provided.

**CPC RECOMMENDATION:** Approval of a CR Community Retail District with

deed restrictions volunteered by the applicant; and

denial of a Specific Use Permit.

**STAFF RECOMMENDATION:** Approval of a CR Community Retail District with

deed restrictions volunteered by the applicant; and **approval** of a Specific Use Permit for a two-year period with eligibility for automatic renewals for additional five-year periods, subject to a revised site

plan and conditions.

#### **BACKGROUND INFORMATION:**

- This development was carefully negotiated to ensure limited disruption to the residential uses along the northwest and southwest boundaries of the site. Staff feels that the proposed development will not be disruptive to the single-family neighborhoods in proximity.
- The site is currently undeveloped. There are several residential developments all along the northwest and southwest boundaries of the site. Land uses along South Beltline and Garden Grove Drive range from commercial at the intersection, and shift rapidly to less intensive residential and agricultural uses.
- The request is made to rezone the parcel from an NS(A) District to a CR District to allow for certain uses to complement the proposed development and surrounding residential uses. A use such as a dry cleaning or laundry store is allowed by right in the current district, but restricted to being less than 3,500 square feet. The applicant would like the right to develop a larger facility. To ease concerns over other uses allowed by the proposed CR District, the applicant has volunteered deed restrictions (attached to this report). The deed restrictions make 30 uses no longer allowed. Some of those uses are currently allowed in an NS(A) District.
- The deed restrictions provide the following conditions:
  - No parking or vehicular traffic along the northeast of the property.
  - No parking along the west of the property.
  - An additional landscape buffer will be provided as follows:
    - 5' along the northeast
    - 3' along the west.

#### **Zoning History:**

1. **Z123-223:** On June 11, 2013, staff approved an application for the auto renewal of SUP No. 1886 for the sale of alcoholic beverages in conjunction with a general merchandise store less than 3,500 square feet on property within Planned Development District No. 777 for NS(A) Neighborhood Service District uses with a D-1 liquor Control Overlay.

#### Traffic:

The Engineering Division of the Sustainable Development and Construction Department has reviewed the request and determined that it will not significantly impact the surrounding roadway system.

#### **Thoroughfares/Streets:**

Thoroughfares/Street	Туре	Existing ROW
S. Beltline Road	Principal Arterial	80 ft.
Garden Grove Road	Residential Collector	60 ft.

#### **STAFF ANALYSIS:**

#### **Comprehensive Plan:**

The <u>forwardDallas! Comprehensive Plan</u> was adopted by the City Council in June 2006. The <u>forwardDallas! Comprehensive Plan</u> outlines several goals and policies which can serve as a framework for assisting in evaluating the applicant's request. The Plan identifies the request site is within a Commercial Center or Corridor.

These areas primarily function as service and job destinations and are similar to Business Centers or Corridors, but are smaller and incorporate less density. These corridors, commonly at the intersection of major streets, are easily accessed via automobiles. Buckner Boulevard is an example of a Commercial Corridor. Buildings in these areas tend to be on separate parcels and stand one to five stories with offices, restaurants and a range of retail and commercial uses. In addition to jobs and services, Commercial Centers or Corridors also may include multifamily housing in low- to midrise apartment buildings or condominiums. Landscaping and urban design will enhance the visitor's experience and is used to separate sidewalks from major roads and define pedestrian routes in large parking lots. For large shopping centers, this may involve adding public plazas or other "town center" features. Public transit enhancements as well as quality access and visibility are important components of successful autoriented development.

The proposed CR Community Retail District is described as being for the development of community-serving retail, personal service, and office uses at a scale and intensity compatible with residential communities. This district ultimately supports the intended Building Block and is a less intensive industrial-type of zoning.

Finally, the proposed zoning request meets the following goals and objectives of the comprehensive plan:

#### LAND USE

#### GOAL 1.2 PROMOTE DESIRED DEVELOPMENT

Policy 1.2.1 Use Vision Building Blocks as a general guide for desired development patterns.

#### **ECONOMIC ELEMENT**

#### GOAL 2.1 PROMOTE BALANCED GROWTH

Planning for balanced growth in a dynamic economic environment calls for flexible zoning regulations to enable the City to respond to changing markets and to better facilitate development that aligns with economic priorities.

## West Kleberg Community Plan (2007):

The West Kleberg Community Plan identified a vision statement: To reflect "Old Kleberg's" historical heritage, to promote a strong rural atmosphere, to allow for future growth with sensitivity to future amenities and infrastructure of a modern urban environment. Long-time residents seem to have mixed feelings about growth, noting on one side the negative impacts of crowds, noise, traffic, and pollution, while acknowledging the benefits of improved public services, better schools, and new neighborhood-serving retail and commercial business locating to the area.

The subject site is located within Sub-area 1, which is comprised of approximately 2,047 acres of which 46% was vacant or undeveloped, and 33% was comprised of Single Family (SF) uses at publication in 2007.

Commercial service and retail uses are dominant along Highway 175, with a concentration of these uses between Edd and Belt Line Roads. The West Kleberg community desires to encourage economic development along its main corridors, namely Highway 175 and Belt Line Road. A retail gap analysis completed with the plan identified that residents of this area were likely to spend in nearby Balch Springs or the city of Mesquite. Retail facilities are not sufficiently available. This analysis may not accurately reflect the preferences of households within the study area; however, it can serve as a source for future projections for these types of services needed within this sector of Dallas.

The Future Vision Map shows a 1000-foot buffer zone as idea for business development along the Highway 175-freeway corridor. Land assemblage may be required to develop in these areas to construct uses such a hospital, bank, mix use project and so on. Business nodes to possibly stimulate economic activity are earmarked at the intersections of Seagoville and Belt Line Roads, Highway 175 and Belt Line Road and Kleberg and Belt Line Road. The subject site is within that buffer zone. Furthermore, a Visioning Activity conducted at a community meeting identified the top 20 Community "Needs & Desires" as indicated on the following page.

The proposed development could satisfy a few of those desires, namely numbers 8, 16, 18, 19, and/or 20.

TABLE 12: VISIONING ACTIVITY - COMMUNITY "NEEDS & DESIRES"

1. Bank	11. Ice Rink
2. Big Box (Lowe's and Sam's)	12. Mid-rise Mixed Use
3. Bookstore	13. Museum
Central Market	14. New Auto Dealership
5. Cinema	15. Office
6. Doctor Offices	16. Outlet and/or Mini-Malls
7. Drug Store	17. Research & Development Uses
8. Gas Station	18. Restaurants
9. Hospital	19. Small Shops
10. Hotel/Conference Center	20. Ice Cream Parlor (i.e., Braum's)

The requested change in zoning and the SUP for the sale of alcohol support the following goals within the community plan:

Land Use & Zoning—Goal 1: Protect the rural character of the community by encouraging commercial development along the commercial corridors.

Economic Development—Goal 1: Economic development that encourages business retention and attracts new "neighborhood serving" business uses to the community.

## **Surrounding Land Uses:**

	Zoning	Land Use	
Site	NS(A), D-1 Overlay	Undeveloped	
North	R-10(A)	Undeveloped	
East/SE	PD No. 777, SUP No. 1886, NS(A), D-1 Overlay	Retail Center, Personal Service Uses, Restaurants, and Undeveloped	
South	CR w/ DR	Office and Carwash	
West/SW	R-7.5(A)	Single family homes	

## **Land Use Compatibility:**

The subject site is currently zoned an NS(A) Neighborhood Service District. The purpose of this district is to accommodate convenience retail shopping, services, and professional offices principally servicing and compatible in scale and intensity of use with adjacent residential uses. Limited institutional and community service, office, and

retail and personal services uses are allowed. The current request is to change the zoning to a CR Community Retail District to allow for general merchandise or food store use larger than the 3,500 square feet or less allowed in the NS(A) District.

Surrounding single family, residential developments to the northwest and southwest must be properly screened from the potential retail development. The Dallas Development Code provides greater consideration when residential adjacency exists. To develop the subject site, a ten foot landscape buffer would have to separate the uses. All off-street loading spaces must be screened from the residential development, as well as the public streets. The dumpster must also be screened. All screening is a minimum of six feet high and solid in nature. The SUP site plan provided identifies screening in compliance with the Dallas Development Code.

There are other retail uses across South Beltline Road and Garden Grove Drive. The overall development of this intersection as a business center or corridor is consistent with the area plan and comprehensive plan. The voluntary deed restrictions will provide for desired development while remaining sensitive to surrounding residential adjacency. The addition of new businesses along this corridor will further promote the long-term vision for land use and development within this area.

The proposed zoning district primarily allows an expanded list of Commercial and business service, Retail and personal service, and Wholesale, distribution, and storage uses.

The proposed development will enhance the area by providing sidewalks for connectivity to nearby neighborhoods. Additionally, the applicant has worked with staff to provide a 15' landscape buffer along the northeast of the property; an additional 5' from what code requires. The applicant has adjusted their building footprint to restrict traffic flow near residential adjacency. No access has been provided along those areas. The revised dumpster location will be accommodated in the furthest area from residences, while allowing for adequate maneuverability for collection trucks. This is subject to the revised plan pending submittal as of November 3<sup>rd</sup>.

The general provisions for a Specific Use Permit in Section 51A-4.219 of the Dallas Development Code specifically state: (1) The SUP provides a means for developing certain uses in a manner in which the specific use will be consistent with the character of the neighborhood; (2) Each SUP application must be evaluated as to its probable effect on the adjacent property and the community welfare and may be approved or denied as the findings indicate appropriate; (3) The city council shall not grant an SUP for a use except upon a finding that the use will: (A) complement or be compatible with the surrounding uses and community facilities; (B) contribute to, enhance, or promote the welfare of the area of request and adjacent properties; (C) not be detrimental to the public health, safety, or general welfare; and (D) conform in all other respects to all applicable zoning regulations and standards. The regulations in this chapter have been established in accordance with a comprehensive plan for the purpose of promoting the health, safety, morals, and general welfare of the city.

Although the SUP request is for alcohol sales, the store and fueling station will provide immediate access to items not found in immediate walking distance. The nearest general merchandise or food store is across Beltline Road. The heavily residential areas to the north and west do not have walkable access to stores. The public improvements of added sidewalks will help connect the residents to convenience items.

Staff supports this request for an initial short time period with the eligibility for automatic renewals. CPC recommended denial of the SUP. The applicant does not wish to move forward with the SUP request but as it was part of the original request, Council will need to act on both portions of the request.

## **Development Standards:**

District	Setbacks		Height	Lot Coverage	Special Standards	FAR	Stories	Primary Uses
	Front	Side/Rear						
Existing: NS(A)	15'	0' 0'	30' to 35'	40%	RPS	0.5	2	Institutional, few Office, Recreation, and Retail and personal service uses.
Proposed: CR with Deed Restrictions	15'	0,	54'	60%	RPS	0.5 to 0.75	4	Retail and personal service, Commercial and business service, Institutional, Lodging, Office, Recreation, and added Wholesale, distribution, and storage uses.  Proposed voluntary deed restrictions will restrict several uses.

#### Parking:

Parking will be provided according to the Dallas Development Code. The assumption of all uses requiring one space for every 200 square feet of retail floor area has been used, providing 108 parking spaces.

The SUP site area is 3,500 square feet or less. At the maximum of 3,500 square feet divided by the ratio of one space for every 200 square feet of floor area, 18 spaces are required for this use. Handicap parking must be provided as per Sec. 51A. 4.305.

## **Landscaping and Screening:**

Landscaping and screening will be provided per Article X, as amended. In addition, the developer has agreed to provide an extra five foot landscape buffer along the northeast residential adjacent line.

Land Use Comparison:	Proposed	Existing
Use	CR	NS(A)
Building repair and maintenance shop.	RAR	
Catering Service.	Х	
Custom business services.	Х	
Electronics service center.	Х	
Medical or scientific laboratory.	Х	
Tool or equipment rental.	Х	
College, university, or seminary.	×	SUP
Hespital.	SUP	
Hotel and motel.	SUP	
Lodging or boarding house.	SUP	
Overnight general purpose shelter.	Check Use	
Alternative financial establishment.	SUP	
Financial institution with drive-in window.	DIR	
Private recreation center, club, or area.	Х	SUP
College dormitory, fraternity, or sorority house.	×	SUP
Alcoholic beverage establishments.	Check Use	
Ambulance service.	RAR	
Animal shelter or clinic without outside runs.	RAR	
Auto-service-center.	RAR	
Business school.		
Car wash.	DIR	
Commercial amusement (inside).	Check Use (SUP)	
Commercial amusement (outside).	SUP	
Commercial parking lot or garage.	RAR	
Convenience store with drive-through.	SUP	
Furniture store.	Х	
General merchandise or food store greater than 3,500 square feet.	Х	
General merchandise or food store 100,000 square feet or more.	SUP	

Home improvement center, lumber, brick or building materials sales yard.	DIR	
Household equipment and appliance repair.	Х	
Liquor store.	X	
Mortuary, funeral home, or commercial wedding chapel.	X	
Motor vehicle fueling station.	Х	SUP
Nursery, garden shop, or plant sales.	Х	
Pawn shop.	¥	
Restaurant with drive-in or drive-through service.	DIR	
Swap or buy shop.	SUP	
Temporary retail use.	Х	
Theater.	Х	
Commercial radio and television transmitting station.	¥	
Electrical substation.	Х	SUP
Police or fire station.	Х	SUP
Post office.	Х	SUP
Mini-warehouse.	SUP	
Recycling buy-back center.	Check Use	
Recycling collection center.	Check Use	
Accessory helistop.	SUP	
Accessory medical/infectious waste incinerator.	Check Use	
X indicates permitted by right.  SUP indicates permitted with a Specific Use Permit.  RAR indicates permitted, but subject to Residential Adjacency Review.  DIR indicates permitted, but subject to Development Impact Review.  Check Use indicates permitted, but that the use must conform to specific regulations in different districts, as outlined in the Development Code.  By CBO Authorization indicates that the use may be allowed with permission from the Chief Building Official.  Strikethrough text indicates items which are being voluntary deed restricted. Those uses will not be allowed. Furthermore, they have proposed additional deed restrictions, but for uses which are typically allowed by right in the NS(A) District. Those are supplemental and can be seen in the full listed deed restrictions attached.  Alternating color pattern indicates a new category of uses.		

## **LIST OF OFFICERS**

1500 S. Beltline, LLC

Noorallah Jooma, Manager



## CPC Action November 10, 2016:

**Motion:** It was moved to recommend **approval** of a CR Community Retail District with deed restrictions volunteered by the applicant; and **denial** of a Specific Use Permit for the sale of alcoholic beverages in conjunction with a general merchandise store 3,500 square feet or less on property zoned an NS(A)-D-1 Neighborhood Service District with a D-1 Liquor Control Overlay, on the west corner of South Beltline Road and Garden Grove Drive.

Maker: Haney Second: Ridley

Result: Carried: 14 to 0

For: 14 - Anglin, Rieves, Houston, Davis, Shidid

Anantasomboon, Haney, Jung, Housewright,

Schultz, Peadon, Murphy, Ridley, Tarpley

Against: 0 Absent: 0

Vacancy: 1 - District 7

Notices: Area: 300 Mailed: 54
Replies: For: 0 Against: 9

**Speakers**: For: Michael Coker, 3111 Canton St., Dallas, TX, 75226

Against: None

#### **VOLUNTEERED DEED RESTRICTIONS**

The following uses are prohibited:

#### (1) Industrial uses.

- -- Gas drilling and production.
- -- Temporary concrete or asphalt batching plant.

#### (2) Institutional and community service uses.

- -- Adult day care facility.
- -- Cemetery or mausoleum.
- -- College, university, or seminary.
- -- Hospital.

#### (3) Lodging uses.

- -- Hotel and motel.
- -- Lodging or boarding house.
- -- Overnight general purpose shelter.

#### (4) <u>Miscellaneous uses</u>.

-- Carnival or circus (temporary).

#### (5) Residential uses.

-- College dormitory, fraternity, or sorority house.

#### (6) Retail and personal service uses.

- -- Alcoholic beverage establishments.
- -- Ambulance service.
- -- Animal shelter or clinic without outside runs.
- -- Auto service center.
- -- Car wash.
- -- Commercial amusement (inside).
- -- Commercial amusement (outside).
- -- Commercial parking lot or garage.
- -- General merchandise or food store 100,000 square feet or more.
- -- Liquor store
- -- Mortuary, funeral home, or commercial wedding chapel.
- -- Pawn shop.
- -- Swap or buy shop.

#### (7) <u>Utility and public service uses</u>.

- -- Commercial radio and television transmitting station.
- -- Tower/antenna for cellular communication.

#### (8) Wholesale, distribution, and storage uses.

- -- Recycling buy-back center.
- -- Recycling collection center.
- -- Recycling drop-off container.
- -- Recycling drop-off for special occasion collection.

## Z156-289(JM)

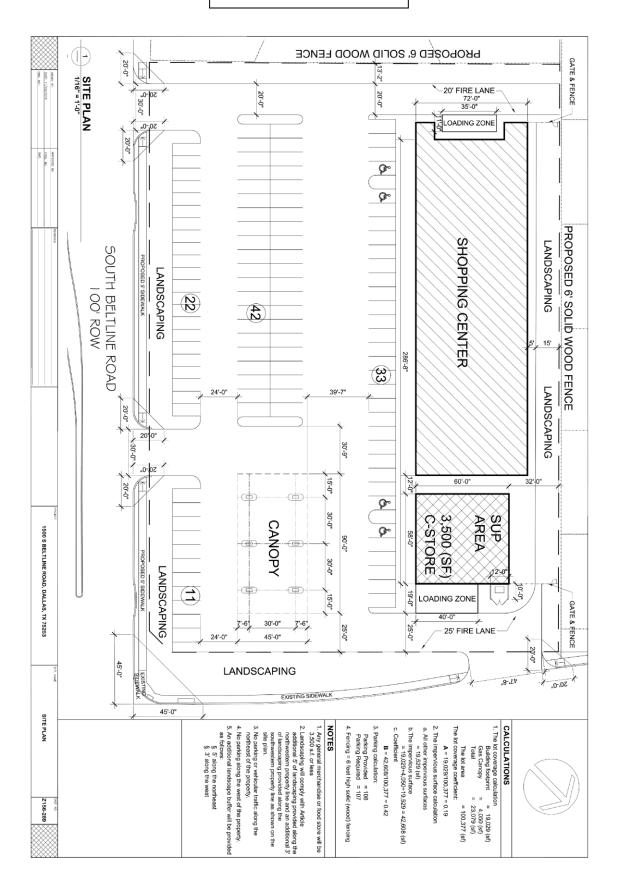
## Additional Conditions:

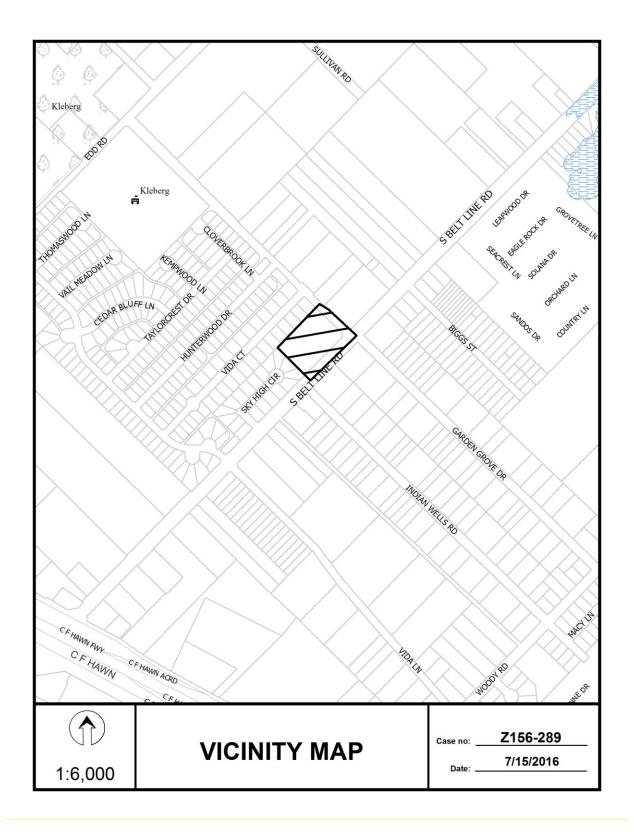
- (1) No parking or vehicular traffic along the northeast of the property.
- (2) No parking along the west of the property.
- (3) An additional landscape buffer will be provided as follows:
  - a. 5' along the northeast
  - b. 3' along the west

#### PROPOSED SUP CONDITIONS

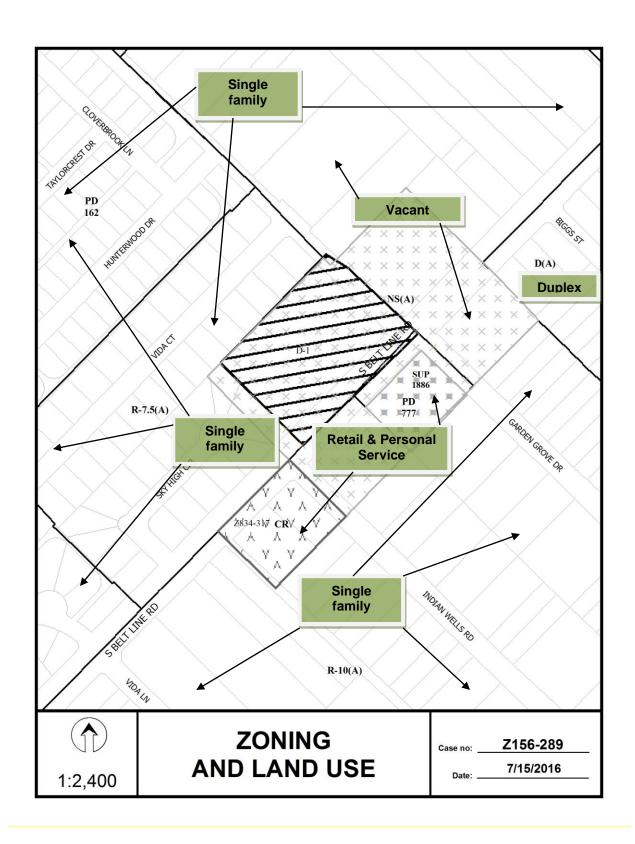
- 1. USE: The only use authorized by this specific use permit is the sale of alcoholic beverages in conjunction with a general merchandise or food store use 3,500 square feet or less.
- 2. SITE PLAN: Use and development of the Property must comply with the attached site plan.
- 3. TIME LIMIT: This specific use permit expires on\_\_\_\_\_\_, (two-year period from the passage of this ordinance), but is eligible for automatic renewal for additional five-year periods pursuant to Section 51A-4.219 of Chapter 51A of the Dallas City Code, as amended. For automatic renewal to occur, the Property owner must file a complete application for automatic renewal with the director before the expiration of the current period. Failure to timely file a complete application will render this specific use permit ineligible for automatic renewal. (Note: The Code currently provides that applications for automatic renewal must be filed after the 180th but before the 120th day before the expiration of the current specific use permit period. The Property owner is responsible for checking the Code for possible revisions to this provision. The deadline for applications for automatic renewal is strictly enforced).
- 4. MAINTENANCE: The Property must be properly maintained in a state of good repair and neat appearance.
- 5. GENERAL REQUIREMENTS: Use of the Property must comply with all federal and state laws and regulations, and with all ordinances, rules, and regulations of the City of Dallas.

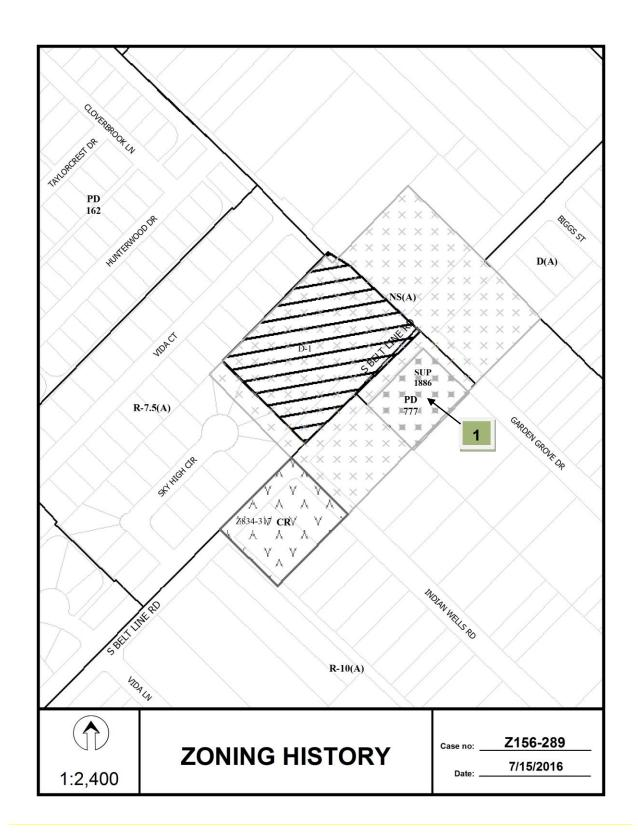
## **PROPOSED SITE PLAN**



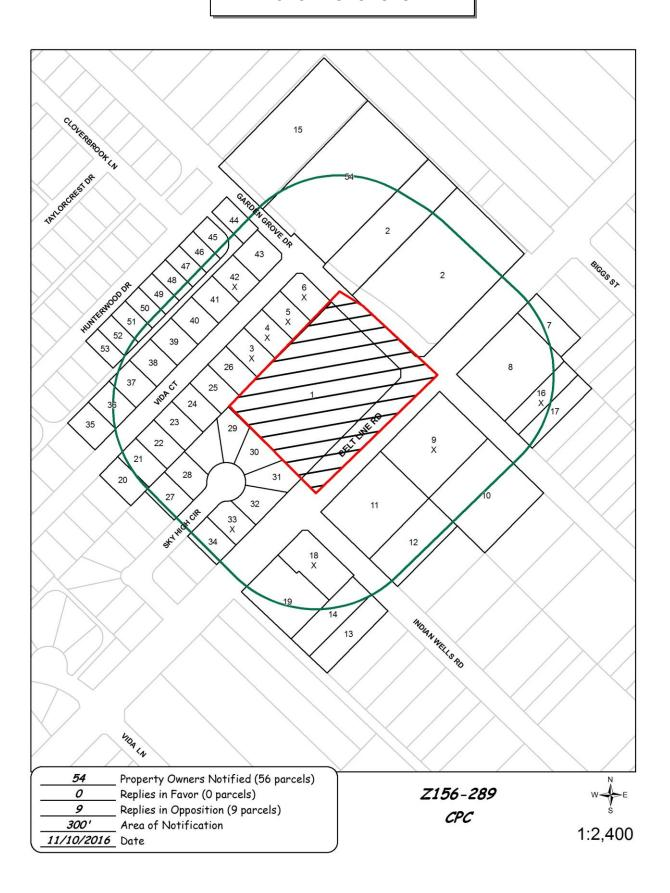








## **CPC RESPONSES**



# 11/09/2016 Reply List of Property Owners

## Z156-289

54 Property Owners Notified 0 Property Owners in Favor 9 Property Owners Opposed

Reply	Label #	Address		Owner
	1	1500	S BELTLINE RD	HALL PATRICIA
	2	1429	S BELTLINE RD	MCDANIEL JOE DOYLE
X	3	1512	VIDA CT	HUNTSBERRY JACQUELINE
X	4	1508	VIDA CT	DIAZ LUIS C & NANCY
Χ	5	1504	VIDA CT	GASPARMARTINEZ JHONATAN MISCHEL
X	6	1500	VIDA CT	GUILLEN ISAIAS
	7	1442	S BELTLINE RD	HUMPHRIES KENNETH
	8	1448	S BELTLINE RD	MORALES ELSA
Χ	9	1512	BELT LINE RD	WALNUT HILLTOP CORP
	10	13624	GARDEN GROVE DR	LUNA RUBEN
	11	13601	INDIAN WELLS RD	CHAVEZ RAQUEL &
	12	13621	INDIAN WELLS RD	BANDA MARIA ROSA BELTRAN
	13	13624	INDIAN WELLS RD	YAWS ALYENE
	14	13620	INDIAN WELLS RD	MUNIZ ALBERTO
	15	13405	GARDEN GROVE DR	AMADOR JOSE
Χ	16	13621	GARDEN GROVE DR	DELEON JOEL &
	17	13625	GARDEN GROVE DR	ROGERS KRYSTAL M &
Χ	18	1602	S BELTLINE RD	FRANKS J D
	19	1610	S BELTLINE RD	MUNCRIEF MATT
	20	1540	VIDA CT	LOPEZ JESUS & LAURA E MARTINEZ
	21	1536	VIDA CT	RODRIGUEZ JESSIE R
	22	1532	VIDA CT	KIRK CLINTON
	23	1528	VIDA CT	KIKS PPTY DEV LLC
	24	1524	VIDA CT	RICHARDSON VERNON
	25	1520	VIDA CT	ROBINSON NAOMI & KENNETH
	26	1516	VIDA CT	KULICK RONIT

#### 11/09/2016

Reply	Label #	Address		Owner
	27	1615	SKY HIGH CIR	AMERICAN RESIDENTIAL LEASING CO
	28	1611	SKY HIGH CIR	CENDEJAS VICENTE
	29	1603	SKY HIGH CIR	GASPAR MARTIN & SANDRA SALAZAR
	30	1602	SKY HIGH CIR	MACHADO ROSI
	31	1606	SKY HIGH CIR	NAVARRO GLENDA X
	32	1610	SKY HIGH CIR	SBY 2014 I BORROWER LLC
X	33	1614	SKY HIGH CIR	EQUITY TRUST CO
	34	1618	SKY HIGH CIR	KNOSP ROBERT R
	35	1539	VIDA CT	ROLLAND CLEOPHUS
	36	1535	VIDA CT	TRINIDAD RUBEN
	37	1531	VIDA CT	SHAW EDDIE
	38	1527	VIDA CT	RICHMOND KHIANTA
	39	1523	VIDA CT	HOWARD BELVA Z
	40	1519	VIDA CT	WAGGONER DON & ELVIA
	41	1515	VIDA CT	EUCEDA INVESTMENTS CORP
X	42	1511	VIDA CT	KENTVILLE LLC
	43	1507	VIDA CT	KIRKS PROPERTY DEVELOPMENT LLC
	44	1504	HUNTERWOOD DR	GM CAPITAL LLC
	45	1508	HUNTERWOOD DR	WARD OPELENE
	46	1512	HUNTERWOOD DR	CHILDS BRIAN
	47	1516	HUNTERWOOD DR	NASCIMENTO JOAQUIM CARLOS
	48	1520	HUNTERWOOD DR	COBBIN CURTIS L &
	49	1524	HUNTERWOOD DR	JACKSON YVONNE
	50	1528	HUNTERWOOD DR	BENNETT BONNIE K &
	51	1532	HUNTERWOOD DR	RODRIGUEZ OSCAR
	52	1536	HUNTERWOOD DR	MARTINEZ RICARDO Z &
	53	1540	HUNTERWOOD DR	BROOKS JERRY D
	54	13435	GARDEN GROVE DE	RORTIZ JOSE & BELEN

#### **AGENDA ITEM #30**

**KEY FOCUS AREA:** Economic Vibrancy

AGENDA DATE: February 8, 2017

COUNCIL DISTRICT(S): 8

**DEPARTMENT:** Sustainable Development and Construction

CMO: Mark McDaniel, 670-3256

MAPSCO: 58 W

#### **SUBJECT**

A public hearing to receive comments regarding an application for and an ordinance granting the renewal of Specific Use Permit No. 2099 for the sale of alcoholic beverages in conjunction with a general merchandise or food store 3,500 square feet or less on property zoned a CR-D-1 Community Retail District with a D-1 Liquor Control Overlay and deed restrictions on the southwest corner of Great Trinity Forest Way and North Jim Miller Road

<u>Recommendation of Staff</u>: <u>Approval</u> for a two-year period with eligibility for automatic renewals for additional five-year periods, subject to conditions

Recommendation of CPC: Approval for a three-year period, subject to conditions Z156-310(OTH)

Note: This item was considered by the City Council at a public hearing on January 11, 2017, and was deferred until February 8, 2017, with the public hearing open

#### HONORABLE MAYOR & CITY COUNCIL

**WEDNESDAY, FEBRUARY 8, 2017** 

**ACM: Mark McDaniel** 

FILE NUMBER: Z156-310(OTH) DATE FILED: July 20, 2016

**LOCATION:** Southwest corner of Great Trinity Forest Way and North Jim Miller

Road.

COUNCIL DISTRICT: 8 MAPSCO: 58-W

SIZE OF REQUEST: ± 0.22 acre CENSUS TRACT: 116.01

**REPRESENTATIVE:** Parvez Malik, Business Zoom

**APPLICANT:** Mohammad Sidiqi

**OWNER:** Juneja Property Holdings, Inc.

Wazir Juneja, President/Secretary

**REQUEST:** An application to renew Specific Use Permit No. 2099 for the

sale of alcoholic beverages in conjunction with a general merchandise or food store 3,500 square feet or less on property zoned a CR-D-1 Community Retail District with a D-1

Liquor Control Overlay and deed restrictions.

**SUMMARY:** The applicant proposes to continue the sale of alcoholic

beverages for off-premise consumption in conjunction with the

existing convenience store [BZ Food Mart].

CPC RECOMMENDATION: Approval for a three-year period, subject to

conditions.

STAFF RECOMMENDATION: Approval for a two-year period with eligibility for

automatic renewals for additional five-year periods,

subject to conditions.

#### **BACKGROUND INFORMATION:**

- The ±0.22-acre request site is developed with a ±2,167-square-foot general convenience store with fuel pumps. No new construction is proposed by this application.
- The general merchandise or food store (convenience store) is permitted by right, but the sale of alcoholic beverages for off-premise consumption in conjunction with the convenience store requires a Specific Use Permit due to the D-1 Liquor Control Overlay.
- Deed restrictions volunteered on July 16, 1986 limit the uses to those allowed in the Chapter 51 General Retail District and limit multifamily uses to no more than 26 units per acre.
- As depicted on the alcohol measurement survey submitted with the application, the request site complies with the 300 foot door-to-door distance requirement from the church to the south.
- SUP No. 2099 was originally approved on December 10, 2014 for a two-year period.

#### **Surrounding Zoning History:**

**1. Z134-166:** December 1:

December 11, 2013, the City Council approved Specific Use Permit No. 2099 for the sale of alcoholic beverages in conjunction with a general merchandise or food store greater than 3,500 square feet on property zoned a CR-D-1 Community Retail District with a D-1 Liquor Control Overlay for a two-year period with eligibility for automatic renewal for additional five-year periods, subject to a site plan and conditions. Tentative CPC hearing is December 15, 2016.

2. Z167-104:

An application for a Specific Use Permit for the sale of alcoholic beverages in conjunction with a general merchandise or food store greater than 3,500 square feet on property zoned a CR-D-1 Community Retail District with a D-1 Liquor Control Overlay.

3. Z123-337:

On December 11, 2013, the City Council approved a Specific Use Permit for the sale of alcoholic beverages in conjunction with a general merchandise or food store greater than 3,500 square feet on property zoned a CR-D-1 Community Retail District with a D-1 Liquor Control Overlay.

# **Thoroughfares/Streets:**

Thoroughfare/Street	Туре	Existing ROW
Great Trinity Forest Way	Principal Arterial	160 feet
North Jim Miller Road	Principal Arterial	100 feet

## Traffic:

The Engineering Division of the Sustainable Development and Construction Department has reviewed the requested amendment and determined that it will not significantly impact the surrounding roadway system.

# **Surrounding Land Uses:**

	Zoning	Land Use
Site	CR with SUP No. 2099	General merchandise or food store with sale of alcohol and motor vehicle fueling stations
North	CR-D-1, deed restrictions	Auto service center, church, restaurant
East	CR-D-1, deed restrictions	Undeveloped
South	R-7.5(A), MF-1(A)	Church, undeveloped, single family, multifamily
West	CR-D-1, deed restrictions	Carwash, hotel, undeveloped

#### **STAFF ANALYSIS:**

## **Comprehensive Plan:**

The <u>forwardDallas! Comprehensive Plan</u> was adopted by the City Council in June 2006. The <u>forwardDallas! Comprehensive Plan</u> outlines several goals and policies which can serve as a framework for assisting in evaluating the applicant's request.

**Goal 1.1** Align land use strategies with economic development priorities.

**Policy 1.1.15** Strengthen existing neighborhoods and promote neighborhoods' unique characteristics. Acknowledge the importance of neighborhoods to the city's long-term health and vitality.

**Implementation measure 1.1.5.3** Encourage neighborhood-serving office, retail, or other non-residential uses to be located in residential community areas, primarily on significant roadways or at key intersections.

#### **Land Use Compatibility:**

The proposed site is developed with a general merchandise or food store 3,500 square feet or less and a motor vehicle fueling station. The applicant is requesting that the existing SUP be renewed to continue the sale of alcoholic beverages for off-premise consumption.

The property is adjacent to a car wash to the west. The surrounding uses are auto service center, restaurant, church, undeveloped, and restaurant under construction; to the east undeveloped; to the south undeveloped, single family, church and multifamily; to the west hotel and undeveloped.

An existing church is behind the proposed site. The site meets the minimum required distance to be able to sell alcoholic beverages. The church measurements are from door-to-door and staff estimates that there is a distance of over 450 feet.

The general provisions for a Specific Use Permit in Section 51A-4.219 of the Dallas Development Code specifically state: (1) The SUP provides a means for developing certain uses in a manner in which the specific use will be consistent with the character of the neighborhood; (2) Each SUP application must be evaluated as to its probable effect on the adjacent property and the community welfare and may be approved or denied as the findings indicate appropriate; (3) The city council shall not grant an SUP for a use except upon a finding that the use will: (A) complement or be compatible with the surrounding uses and community facilities; (B) contribute to, enhance, or promote the welfare of the area of request and adjacent properties; (C) not be detrimental to the public health, safety, or general welfare; and (D) conform in all other respects to all applicable zoning regulations and standards. The regulations in this chapter have been established in accordance with a comprehensive plan for the purpose of promoting the health, safety, morals, and general welfare of the city.

The general merchandise use is also regulated by Chapter 12B of the Dallas City Code, Convenience Stores. This chapter applies to all convenience stores, which is defined as any business that is primarily engaged in the retail sale of convenience goods, or both convenience goods and gasoline, and has less than 10,000 square feet of retail floor space; the term does not include any business that has no retail floor space accessible to the public. The purpose of Chapter 12B is to protect the health, safety, and welfare of the citizens of the city of Dallas by reducing the occurrence of crime, preventing the

#### Z156-310(OTH)

escalation of crime, and increasing the successful prosecution of crime that occurs in convenience stores in the city. This chapter establishes a registration program for convenience stores and provides requirements relating to:

- surveillance camera systems,
- video recording and storage systems,
- alarm systems,
- drop safes,
- · security signs,
- height markers,

The applicant's request conforms to the zoning regulations and standards of the Dallas Development Code. The applicant is in compliance with the convenience store regulations. The proposed sale of alcoholic beverages in conjunction with the existing convenience store does not seem to negatively impact the adjacent properties as shown in the police calls for the past four years. The use is compatible with the surrounding non-residential uses and provides an alternative shopping venue for the neighborhood. The short initial time period will allow re-evaluation of the request to ensure ongoing compliance with the conditions and other City regulations.

#### **Development Standards:**

District	Setbacks		Density/ FAR	Height	Lot Coverage	Special Standards	Primary Uses
	Front	Side/Rear					
CR-D-1 Community retail	15'	20' adjacent to residential Other: No min.	0.75 FAR overall 0.5 office	54' 4 stories	60%	RPS Visual Intrusion	Retail and personal service, office

#### Parking:

Pursuant to the Dallas Development Code, the off-street parking requirement for a general merchandise or food store use is one space per 200 square feet of floor area; the off-street parking requirement for a motor vehicle fueling station is two spaces. Therefore, the ±2,167-square-foot convenience store with fuel pumps requires 13 parking spaces. The applicant is providing 16 spaces as shown on the existing site plan.

#### Landscaping:

No new development is proposed. Therefore, no additional landscaping is required. Any new development on the property will require landscaping per Article X of the Dallas Development Code.

# Police Report:

The Dallas Police Department's provided an incident report for the period from July 1, 2011 to August, 2015 revealed the following results:

Offenses	2011	2012	2013	2014	2015	2016
Forge & Counterfeit	2	0	4	2	0	0
Assault	1	0	0	0	0	1
Robbery individual	0	2	0	4	2	2
Other thefts	0	1	0	1	0	0
Vandalism & Criminal Mischief	1	0	0	0	2	0
Criminal trespass	0	0	0	1	1	6
UUMV	0	0	2	0	2	0
Total 37	4	3	6	8	7	9

# CPC ACTION:

November 17, 2016

**Motion:** It was moved to recommend **approval** of the renewal of Specific Use Permit No. 2099 for the sale of alcoholic beverages in conjunction with a general merchandise or food store 3,500 square feet or less for a three-year period, subject to conditions on property zoned a CR-D-1 Community Retail District with a D-1 Liquor Control Overlay on the southwest corner of Great Trinity Forest Way and North Jim Miller Road.

Maker: Houston Second: Jung

Result: Carried: 13 to 0

For: 13 - Anglin, Rieves, Houston, Davis, Shidid,

Anantasomboon, Haney, Jung, Schultz, Peadon,

Murphy, Ridley, Tarpley

Against: 0

Absent: 1 - Housewright Vacancy: 1 - District 7

**Notices:** Area: 200 Mailed: 13 **Replies:** For: 0 Against: 0

**Speakers**: For: Parvez Malik, P.O. Box 54803, Hurst, TX, 76054

Against: None

# Proposed SUP Conditions Z134-166(OTH)

- 1. <u>USE</u>: The only use authorized by this specific use permit is the sale of alcoholic beverages in conjunction with a general merchandise or food store use 3,500 square feet or less.
- 2. <u>SITE PLAN</u>: Use and development of the Property must comply with the attached site plan.

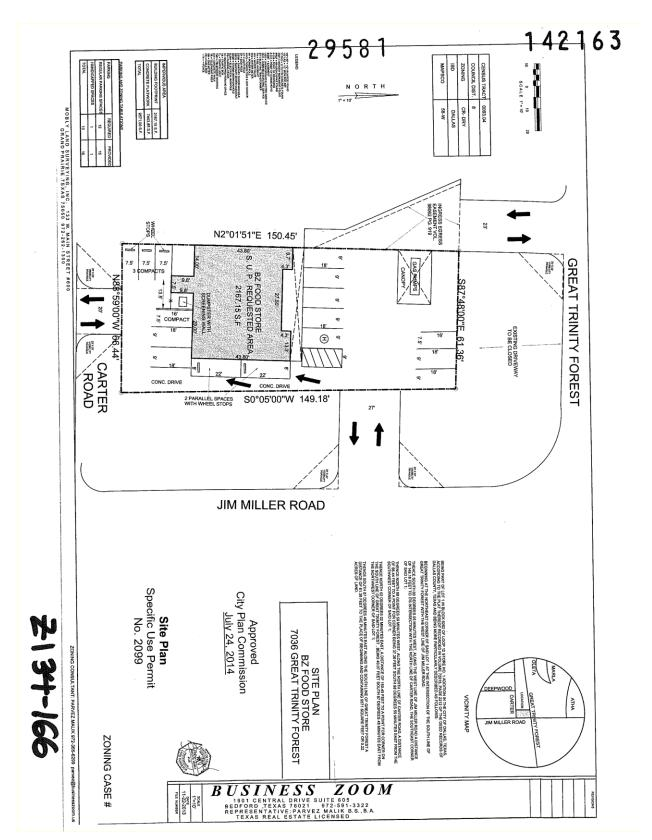
CPC recommendation:

3. <u>TIME LIMIT</u>: This specific use permit expires on (three years) <del>December 10</del>, 2016.

#### Staff recommendation:

- 4. <u>TIME LIMIT</u>: This specific use permit expires on (two years) December 10, 2016, <u>but</u> is eligible for automatic renewal for additional five-year periods, pursuant to Section 51A-4.219 of Chapter 51A of the Dallas City Code, as amended. For automatic renewal to occur, the Property owner must file a complete application for automatic renewal with the director before the expiration of the current period. Failure to timely file a complete application will render this specific use permit ineligible for automatic renewal. (Note: The Code currently provides that applications for automatic renewal must be filed after the 180th but before the 120th day before the expiration of the current specific use permit period. The Property owner is responsible for checking the Code for possible revisions to this provision. The deadline for applications for automatic renewal is strictly enforced.)
- 5. <u>MAINTENANCE</u>: The Property must be properly maintained in a state of good repair and neat appearance.
- 6. <u>GENERAL REQUIREMENTS</u>: Use of the Property must comply with all federal and state laws and regulations, and with all ordinances, rules, and regulations of the City of Dallas.

#### **EXISTING PLAN**



#### Existing deed restrictions

THENCE 01 degrees, 05 minutes, 08 seconds, East, with said North Jim Miller Road a distance of 245.89 feet to an Iron Rod for corner;

THENCE North 89 degrees, 24 minutes, 20 seconds, West, a distance of 20.0 feet to a point for corner;

THENCE North 01 degree, 12 minutes, 00 seconds, East, a distance of 105.00 feet to the PLACE OF BEGINNING and containing 187,146.301 square feet or 4.296 acres of land.

That the undersigned, Paul L. Adams and Jack Kellam, do hereby impress all of the following described property with the following deed restrictions, to-wit:

- (1) The only permitted uses on the property are those uses allowed in a General Retail District as defined in the Dallas Development Code, as amended (the "Code").
- (2) Multiple-family uses are limited to no more than 26 units per acre in density, as defined in the Code.

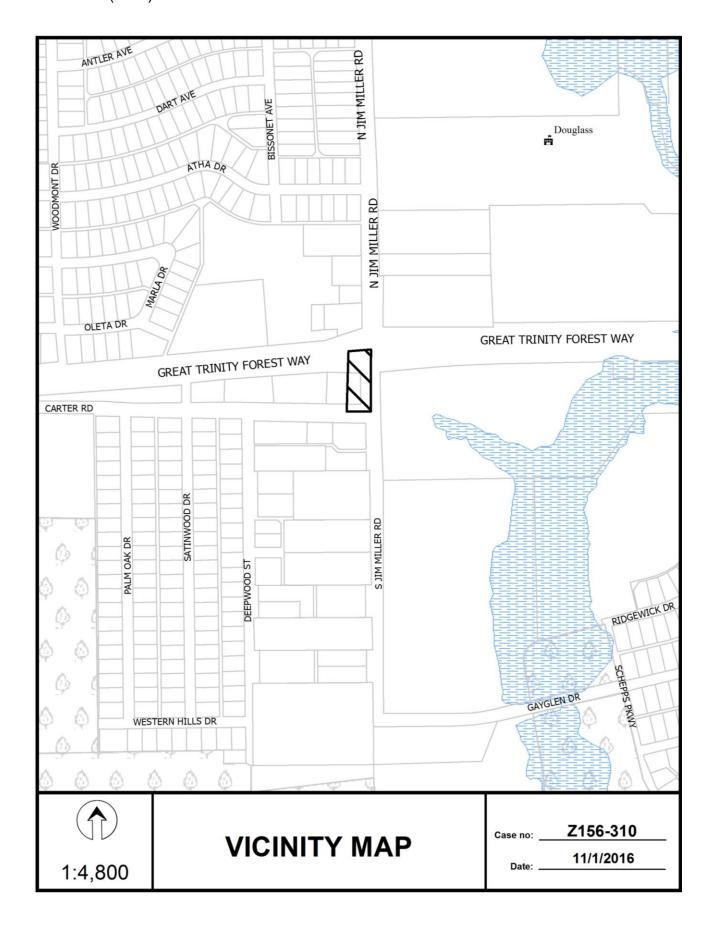
These restrictions shall continue in full force and effect for a period of twenty-five (25) years from the date of execution, and shall automatically be extended for additional period of ten (10) years unless terminated in the manner specified herein.

These restrictions shall not be altered, amended or terminated without a public hearing before the City Plan Commission and the City Council of the City of Dallas. Notice of such public hearings shall be given as would be required by law for a zoning change on the property described herein.

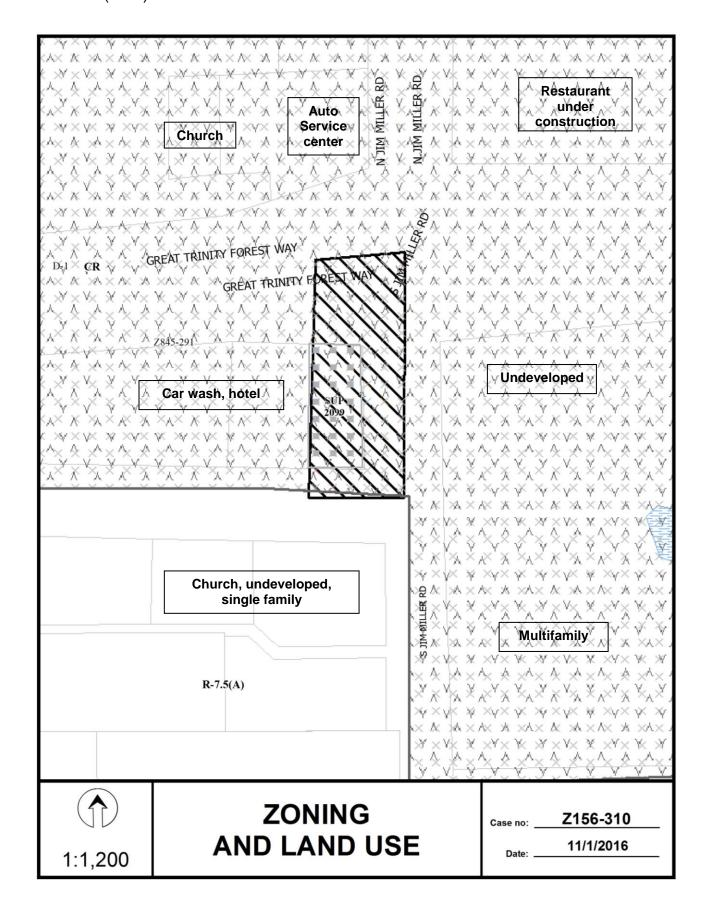
The restrictions contained herein are not in any manner intended to restrict the right of the City Council of the City of Dallas to exercise its legislative duties and powers insofar as zoning of the property is concerned.

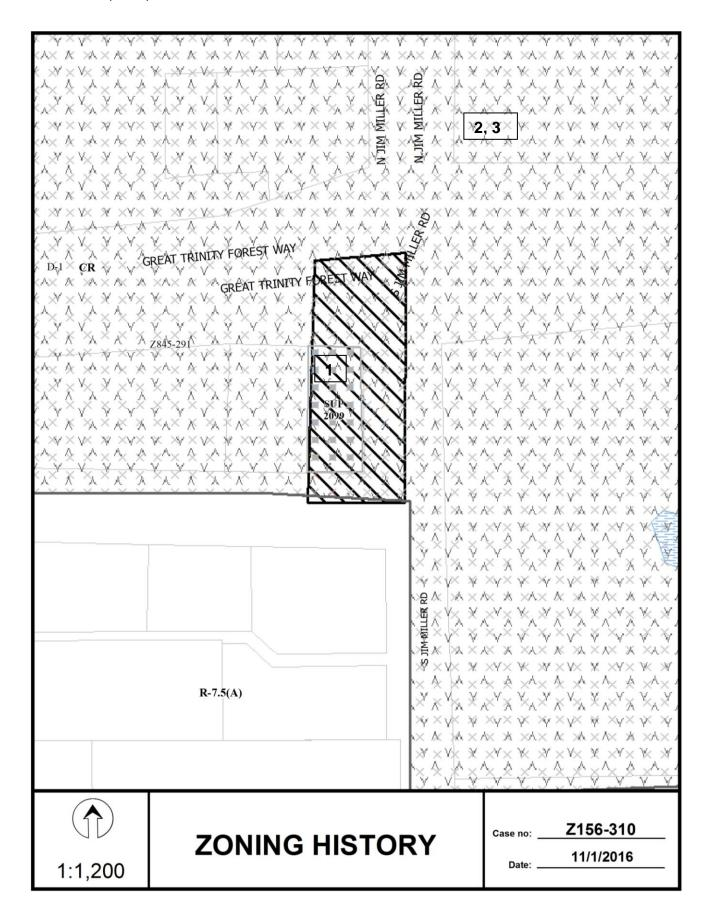
These restrictions inure to the benefit of the City of Dallas, and the undersigned owner hereof does grant to the City of Dallas the right to

86140 2745











11/16/2016

# Reply List of Property Owners Z156-310

13 Property Owners Notified 0 Property Owners in Favor 0 Property Owners Opposed

Reply L	abel #	Address		Owner
	1	7036	GREAT TRINITY FOREST WAY	JUNEJA PROPERTY HOLDINGS
	2	7028	GREAT TRINITY FOREST WAY	PHILLIPS LEO &
	3	6901	GREAT TRINITY FOREST WAY	CATHEDRAL OF FAITH
	4	7015	GREAT TRINITY FOREST WAY	CATHEDRAL OF FAITH
	5	120	DEEPWOOD ST	COX ERMA
	6	137	S JIM MILLER RD	MENDOZA JUAN
	7	7100	GREAT TRINITY FOREST WAY	VSB INVESTMENTS LLC
	8	116	N JIM MILLER RD	SANABEL INVESTMENT LP
	9	7020	GREAT TRINITY FOREST WAY	JUNEJA HOSPITALITY HOLDINGS
	10	7071	GREAT TRINITY FOREST WAY	ALEJANDRE ARCANGEL
	11	7004	CARTER RD	LOVE OF GOD CHURCH
	12	7026	CARTER RD	GIBSON KENNETH E
	13	7040	CARTER RD	HOUSE OF PRAYER

#### **AGENDA ITEM #31**

**KEY FOCUS AREA:** Economic Vibrancy

AGENDA DATE: February 8, 2017

COUNCIL DISTRICT(S): 4

**DEPARTMENT:** Sustainable Development and Construction

CMO: Mark McDaniel, 670-3256

MAPSCO: 55 N

#### **SUBJECT**

A public hearing to receive comments regarding an application for and an ordinance granting an amendment to Planned Development District No. 937 for R-7.5(A) Single Family District uses and an open-enrollment charter school on the southwest corner of Korgan Street and South Ewing Avenue

Recommendation of Staff and CPC: Approval, subject to conditions Z156-328(WE)

Note: This item was considered by the City Council at a public hearing on November 9, 2016, and was deferred until February 8, 2017, with the public hearing open

HONORABLE MAYOR & CITY COUNCIL WEDNESDAY, FEBRUARY 8, 2017

ACM: Mark McDaniel

**Evans** 

FILE NUMBER: Z156-328(WE) DATE FILED: December 23, 2014

**LOCATION:** Korgan Street and South Ewing Avenue, southwest corner

COUNCIL DISTRICT: 4 MAPSCO: 55-N

SIZE OF REQUEST: Approx. 4.885 acres CENSUS TRACT: 54.00

**APPLICANT / OWNER:** KIPP Dallas – Fort Worth, Inc.

**REPRESENTATIVE:** Tommy Mann and Laura Hoffman, Winstead, PC

City of Dallas

**REQUEST:** An application for an amendment to Planned Development

District No. 937 for R-7.5(A) Single Family District uses and

an open-enrollment charter school.

**SUMMARY:** The purpose of the request is to allow for modifications to

the non-business sign regulations that will allow two additional attached premise signs to be placed on the

school's eastern and northern facades.

**CPC RECOMMENDATION:** Approval, subject to conditions.

**STAFF RECOMMENDATION:** <u>Approval</u>, subject to conditions.

#### **BACKGROUND INFORMATION:**

- On February 25, 2013, the City Council approved Planned Development District for R-7.5(A) and open-enrollment charter school uses on property zoned an R-7.5(A) Single Family District and a CR Community Retail District.
- The request site is developed within an 81,298-square foot open-enrollment charter school from grades pre-kindergarten to eighth.
- The applicant's request to amend Planned Development District No. 937 will allow for a 182-square foot attached premise sign on the primary façade and a 169-square foot attached premise sign on the secondary facade. The primary façade is located on the northern façade, which faces Korgan Street.
- Currently, the open-enrollment charter school has one monument sign on the southeast quadrant of the campus, with an effective area of approximately 175 square feet. The school is allowed one attached sign on each façade. The nonbusiness sign regulations limits the signs to a maximum of 40 square feet of effective area and eight words per façade.
- On June 30, 2016, the City Plan Commission approved a waiver of the two year waiting period. The approval of the wavier allowed the applicant to submit a new application prior to February 25, 2017.
- The surrounding land uses consist primarily of single family residential uses and several retail and personal service uses that are adjacent to the properties southern property line.

**Zoning History**: There has been one zoning change in the surrounding area in the last five years.

 Z145-149 On February 25, 2015, the City Council approved Planned Development District for R-7.5(A) and openenrollment charter school uses on property zoned an R-7.5(A) Single Family District and a CR Community Retail District on the southwest corner of Korgan Street and South Ewing Avenue.

#### **Thoroughfares/Streets:**

Thoroughfare/Street	Туре	Existing ROW	Proposed ROW
Korgan Street	Local	25 ft.	25 ft.
South Ewing Avenue	Local	60 ft.	60 ft.

<u>Traffic:</u> The Engineering Division of the Sustainable Development and Construction Department has reviewed the request and determined that it will not have a detrimental impact on the surrounding street system. There are no changes to the Traffic Management Plan.

**COMPREHENSIVE PLAN:** The <u>forwardDallas! Comprehensive Plan</u> was adopted by the City Council in June 2006. The <u>forwardDallas! Comprehensive Plan</u> outlines several goals and policies which can serve as a framework for assisting in evaluating the applicant's request.

The additional signage that is being proposed to identify the entrances to the elementary and middle school buildings does not enhance nor detract from the neighborhood's character.

#### LAND USE ELEMENT

**GOAL 1.1** ALIGN LAND USE STRATEGIES WITH ECONOMIC DEVELOPMENT PRIORITIES

Policy 1.1.5 Strengthen existing neighborhoods and promote neighborhoods' unique characteristics.

#### **URBAN DESIGN**

#### **GOAL 5.2** STRENGTHEN COMMUNITY AND NEIGHBORHOOD IDENTITY

Policy 5.2.2 Promote the character of the city's significant districts, linkages and areas.

#### **STAFF ANALYSIS:**

#### **Land Use:**

	Zoning	Land Use		
Site	PDD No. 937	Open-enrollment charter		
		school		
North	R-7.5(A), CR	Single Family		
South	R-7.5(A), CR	Retail and personal service,		
		single family		
East	CR	Retail		
West	R-7.5(A)	Single Family		

Land Use Compatibility: The 4.885 acre site is developed with a two story openenrollment charter school. The proposed amendment to Planned Development District No. 937 will allow the applicant to add two signs to clearly identify the elementary and middle schools. The signs will be installed on the northern and eastern facades. The charter school is compatible with the adjacent uses. Even though the school is in a predominately residential area, the southern portion of the school is developed adjacent to a small retail development. The portion of the retail development is located within a Community Retail District. There are no additional changes to the conditions.

#### **Development Standards:**

DISTRICT	SETBACKS		Density	Height	Lot	Special	PRIMARY Uses
<u>DIOTRIOT</u>	Front	Side/Rear	Delisity	Height	Coverage	Standards	TRIMART OSES
Proposed PDD Charter School	25'- S. Ewing St., 15' Korgan St.	5'	1 Dwelling Unit/ 7,500 sq. ft.	35'	35%		Single family, Charter School

**<u>Landscaping</u>**: Landscaping of any development will be in accordance Article X, as amended. The request will not trigger any landscaping requirements on the site.

<u>Signage:</u> Currently, there is one monument sign located in the southeastern quadrant of the campus. The PD allowed the monument sign to have an effective area of 175 square feet. Under the current regulations, the school is allowed one attached sign on each façade not to exceed 40 square feet of effective area each conforming to the nonbusiness zoning district sign regulations.

The school proposes to add two attached signs several times the size currently allowed. The increase in the allowable effective area of the proposed signs would generally comply with the business district sign regulations instead of the nonbusiness sign regulations. The business regulations allow signs to have up to eight words above four inches in height as long as the signs do not exceed 25 percent (primary) or 15 percent (secondary) of the total façade. The applicant indicated the increase in size will provide more visibility in identifying the entrances to the elementary and middle school.

Below is a comparison chart of the sign regulations.

PDD No. 937 Non-business attached signs regulations	Development Code attached business premise sign regulations	CPCs Recommendation (additional signs)					
Facades							
<ul><li>1 sign per façade per occupant of premise.</li><li>40 square feet in effective area.</li></ul>	- Primary — combined effective area of all attached signs may not exceed 25 percent of total area of façade	<ul> <li>Primary – 16 percent of total area of façade</li> <li>185 square feet of effective area</li> </ul>					
	<ul> <li>Secondary - combined effective area of all attached signs may not exceed 15 percent of total area of façade</li> </ul>	<ul> <li>Secondary – 14 percent of total area of façade</li> <li>185 square feet of effective area</li> </ul>					
	Words / characters						
<ul> <li>Words consisting of characters all of which are less than four inches in height may be used without limit as to number.</li> <li>Maximum of eight words consisting of characters in excess of four inches in height</li> </ul>	<ul> <li>On any building façade, a maximum of eight words which contains any character of a height equal to or exceeding four inches and pertain to any premise or non-residential occupancy.</li> <li>Words consisting of characters less than four inches in height high may be used without limit.</li> </ul>	<ul> <li>Per Business sign regulations</li> <li>Words will be limited to school's name</li> </ul>					

#### CPC Action (October 6, 2016)

**Motion:** It was moved to recommend **approval** of an amendment to Planned Development District No. 937 for R-7.5(A) Single Family District and an open-enrollment charter school, subject to conditions on the southwest corner of Korgan Street and South Ewing Avenue.

Maker: Shidid Second: Murphy

Result: Carried: 13 to 0

For: 13 - Anglin, Rieves, Davis, Shidid, Anantasomboon, Haney, Jung, Housewright,

Schultz, Peadon, Murphy, Ridley, Tarpley

Against: 0

Absent: 1 - Houston Vacancy: 1 - District 7

Notices: Area: 500 Mailed: 187 Replies: For: 8 Against: 1

Speakers: None

#### LIST OF OFFICERS

KIPP Dallas – Fort Worth, Inc.

Peter Brodsky President/Director
David Ellett Director/Treasurer

Curtis Carlson Director/Secretary

Clint McDonough Director

Sharon Lyle Director/Superintendent

**Edwin Flores** Director David Monaco Director Cherri Musser Director Maria Mendez Director Victor Mendiola Director **Erin Patton** Director Michael Sorrell Director Jessica W. Thorne Director Nicole Weeldreyer Director

James Young Director

#### **CPC PROPOSED PDD CONDITIONS**

#### SEC. 51P-937.101. LEGISLATIVE HISTORY.

PD 937 was established by Ordinance No. 29665, passed by the Dallas City Council on February 25, 2015.

#### SEC. 51P-937.102. PROPERTY LOCATION AND SIZE.

PD 937 is established on property on the southwest corner of Korgan Court and Ewing Avenue. The size of PD 937 is approximately 4.89 acres.

#### SEC. 51P-937.103. DEFINITIONS AND INTERPRETATIONS.

- (a) Unless otherwise stated, the definitions and interpretations in Chapter 51A apply to this article.
- (b) Unless otherwise stated, all references to articles, divisions, or sections in this article are to articles, divisions, or sections in Chapter 51A.
  - (c) This district is considered to be a residential zoning district.

#### SEC. 51P-937.104. EXHIBITS.

The following exhibits are incorporated into this article:

- (1) Exhibit 937A: development plan.
- (2) Exhibit 937B: traffic management plan.

#### SEC. 51P-937.105. DEVELOPMENT PLAN.

- (a) For an open-enrollment charter school, development and use of the Property must comply with the development plan (Exhibit 937A). If there is a conflict between the text of this article and the development plan, the text of this article controls.
- (b) For all other uses, no development plan is required, and the provisions of Section 51A- 4.702 regarding submission of or amendments to a development plan, site analysis plan, conceptual plan, development schedule, and landscape plan do not apply.

#### SEC. 51P-937.106. MAIN USES PERMITTED.

(a) Except as provided in this section, the only main uses permitted are those main uses permitted in the R-7.5(A) Single Family District, subject to the same conditions applicable in the R-7.5(A) Single Family District, as set out in Chapter 51A. For example, a use permitted in the R-7.5(A) Single Family District only by specific use permit (SUP) is permitted in this district only by SUP, a use subject to development impact review (DIR) in the R-7.5(A) Single Family District is subject to DIR in this district, etc.

(b) Open-enrollment charter school is permitted by right.

#### SEC. 51P-937.107. ACCESSORY USES.

As a general rule, an accessory use is permitted in any district in which the main use is permitted. Some specific accessory uses, however, due to their unique nature, are subject to additional regulations in Section 51A-4.217. For more information regarding accessory uses, consult Section 51A-4.217. (Ord. 29665)

#### SEC. 51P-937.108. YARD, LOT, AND SPACE REGULATIONS.

(Note: The yard, lot, and space regulations in this section must be read together with the yard, lot, and space regulations in Division 51A-4.400. If there is a conflict between this section and Division 51A- 4.400, this section controls.)

- (a) In general. Except as provided in this section, the yard, lot, and space regulations for the R-7.5(A) Single Family District apply.
  - (b) Open-enrollment charter school.
    - (1) Front yard. Minimum front yard is 15 feet along Korgan Court.
    - (2) Height. Maximum structure height is 35 feet
- (3) <u>Lot coverage</u>. Maximum lot coverage is 40 percent. Above-ground parking structures are included in lot coverage calculations. Surface parking lots and underground parking structures are not.

#### SEC. 51P-937.109. OFF-STREET PARKING AND LOADING.

Consult the off-street parking and loading regulations (Division 51A-4.300 et seq.) for information regarding off-street parking and loading generally.

#### SEC. 51P-937.110. ENVIRONMENTAL PERFORMANCE STANDARDS.

See Article VI.

#### SEC. 51P-937.111. LANDSCAPING.

- (a) Landscaping must be provided in accordance with Article X.
- (b) Plant materials must be maintained in a healthy, growing condition.

#### SEC. 51P-937.112. TRAFFIC MANAGEMENT PLAN

- (a) <u>In general</u>. Operation of an open-enrollment charter school must comply with the traffic management plan (Exhibit 937B).
- (b) <u>Queuing.</u> Queuing is only permitted inside the Property. Student drop-off and pickup are not permitted within city rights-of-way.

#### (c) Traffic Study.

- (1) The Property owner or operator shall prepare a traffic study evaluating the sufficiency of the traffic management plan. The initial traffic study must be submitted to the director by March 1, 2016. After the initial traffic study, the Property owner or operator shall submit updates of the traffic study to the director by March 1st of each even-numbered year.
- (2) The traffic study must be in writing, performed by a licensed engineer, based on a minimum of four samples taken on different school days at different drop-off and pick-up times over a two-week period, and must contain an analysis of the following:
  - (A) ingress and egress points;
  - (B) queue lengths;
- (C) number and location of personnel assisting with loading and unloading of students;
  - (D) drop-off and pick-up locations;
  - (E) drop-off and pick-up hours for each grade level;
  - (F) hours for each grade level; and
  - (G) circulation.
- (3) Within 30 days after submission of a traffic study, the director shall determine if the current traffic management plan is sufficient.
- (A) If the director determines that the current traffic management plan is sufficient, the director shall notify the applicant in writing.
- (B) If the director determines that the current traffic management plan results in traffic hazards or traffic congestion, the director shall require the Property owner to submit an amended traffic management plan. If the Property owner fails to submit an amended traffic management plan within 30 days, the director shall notify the city plan commission.

- (d) <u>Phase II</u>. Before issuance of a building permit for Phase II, the Property owner or operator shall:
- (1) submit additional data to the director showing the number of students who live within walking distance of the school, how many students actually walk to school, and how many students use public transportation; and
  - (2) submit an amended traffic management plan.

#### (e) Amendment process.

- (1) A traffic management plan may be amended using the minor plan amendment fee and public hearing process in Section 51A-1.105(k)(3).
- (2) The city plan commission shall authorize changes in a traffic management plan if the proposed amendments improve queuing or traffic circulation; eliminate traffic hazards; or decrease traffic congestion.

#### SEC. 51P-937.113. SIGNS.

- (a) Except as provided in this section, signs must comply with the provisions for nonbusiness zoning districts contained in Article VII.
- (b) For an open-enrollment charter school, one monument sign is permitted in the location shown on the development plan. The maximum effective area for the monument sign is 175 square feet.
- (c) Two attached signs with a maximum effective area of 185 square feet per sign and characters 40 inches or less in height area allowed.
  - (d) Illuminated attached signs are prohibited.
- (e) The two attached premise signs may only display the name of the openenrollment charter school.

#### SEC. 51P-937.114. FENCES.

- (a) For an open-enrollment charter school, a perimeter fence with a minimum height of six feet must be provided in the location shown on the development plan.
- (b) For an open-enrollment charter school, the outdoor play area must be enclosed by a minimum four-foot-high fence, as shown on the development plan.
- (c) The fence materials may consist of chain link, masonry, wood, wrought iron, or any combination of these materials.

#### SEC. 51P-937.115. OPEN-ENROLLMENT CHARTER SCHOOL.

- (a) Classrooms. The maximum number of classrooms is 45.
- (b) Hours of operation. An open-enrollment charter school may only operate between 7:00 a.m. and 6:00 p.m., Monday through Friday.
- (c) Ingress-egress. Ingress and egress must be provided in the locations shown on the development plan. No other ingress or egress is permitted.
- (d) On street parking. On street parking is prohibited on the south side of Korgan Street. The property owner shall post "No Parking" signs on the south side of Korgan Street prior to the start of school operations.
- (e) Drive B. Vehicles exiting Drive B as shown on the traffic management plan are restricted to right turns only.

#### SEC. 51P-937.116. ADDITIONAL PROVISIONS.


(a) The Property must be properly maintained in a state of good repair and neat appearance. (b) Development and use of the Property must comply with all federal and state laws and regulations, and with all ordinances, rules, and regulations of the City.

#### SEC. 51P-937.117. COMPLIANCE WITH CONDITIONS.

- (a) All paved areas, permanent drives, streets, and drainage structures, if any, must be constructed in accordance with standard city specifications, and completed to the satisfaction of the City.
- (b) The building official shall not issue a building permit to authorize work, or a certificate of occupancy for a use, until there has been full compliance with this article, the Dallas Development Code, the construction codes, and all other ordinances, rules, and regulations of the city.

# PROPOSED SIGN LOCATION

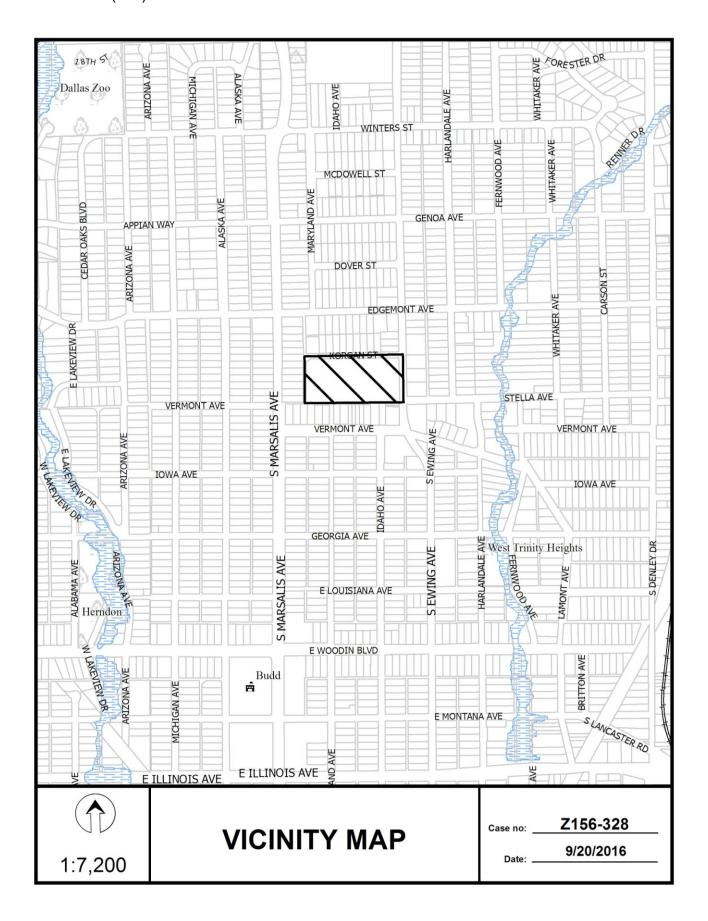
Primary façade For illustration Purposes only



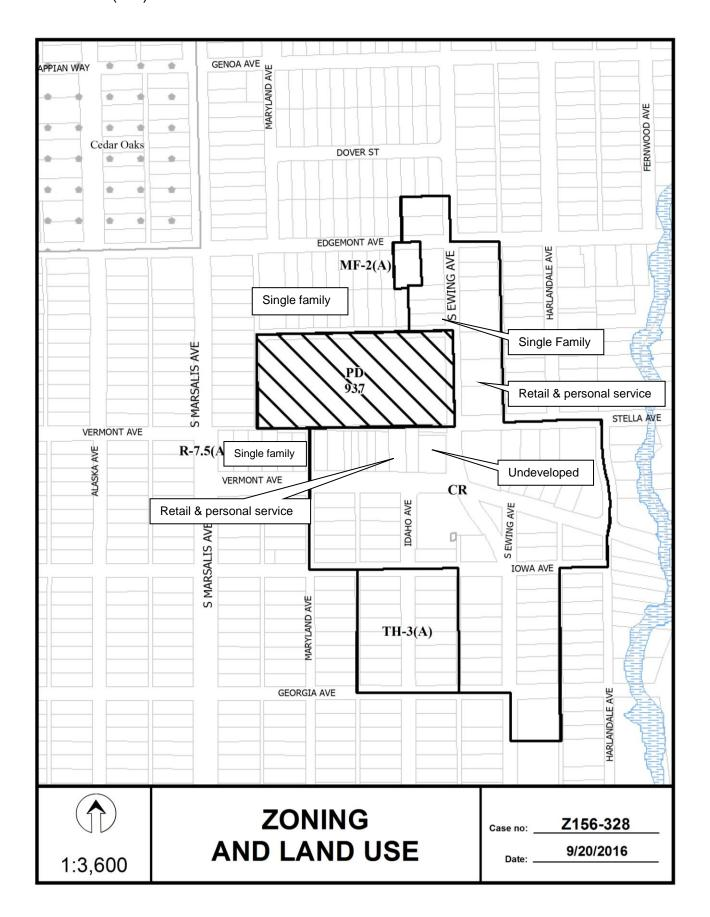
#### PROPOSED SIGN LOCATION

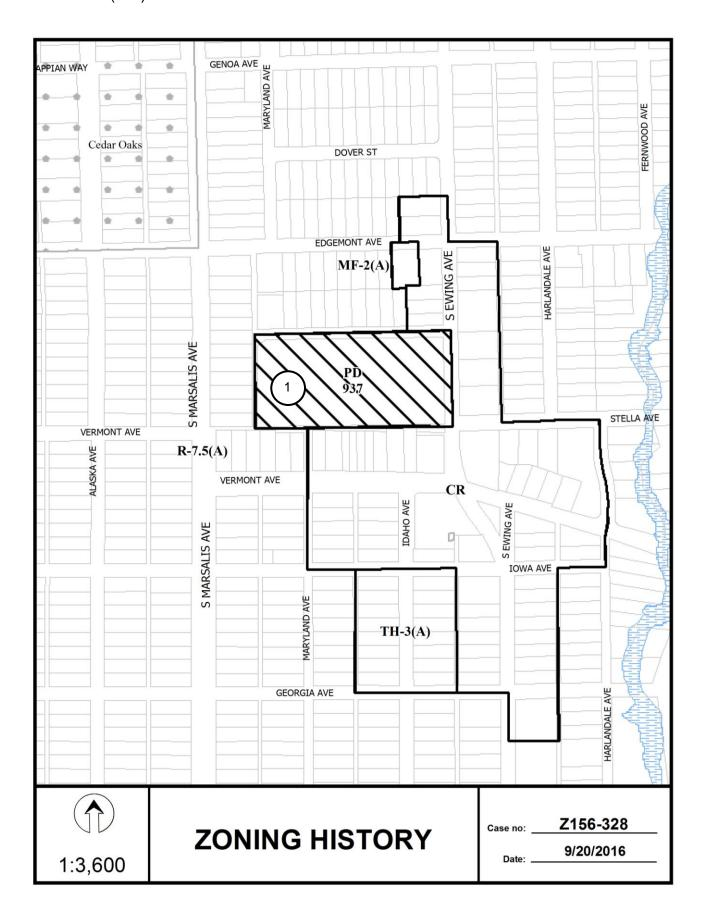
Secondary façade For illustration Purposes only



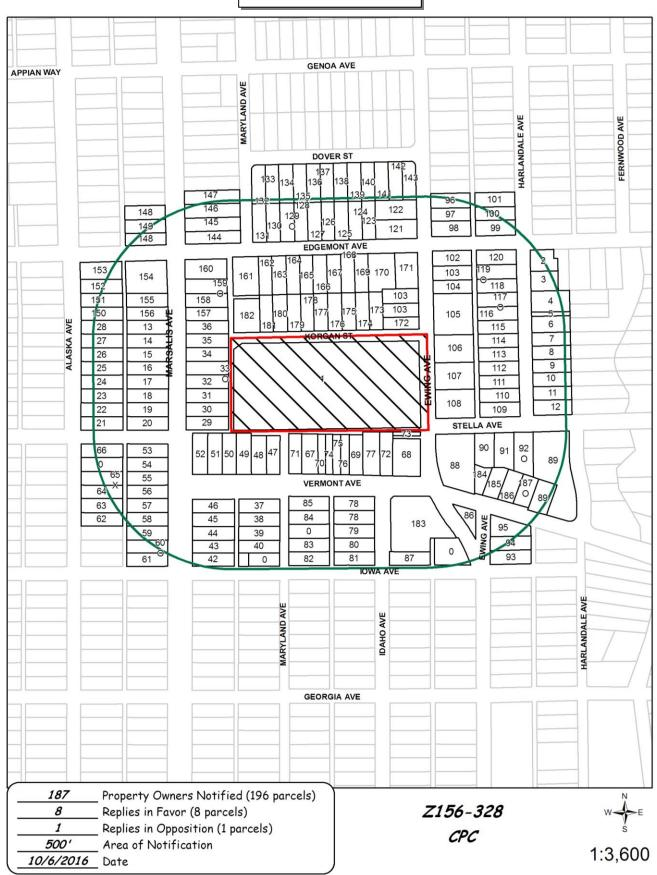








#### **CPC RESPONSES**



# **Notification List of Property Owners**

Z156-328(WE)

187 Property Owners Notified 8 Property Owners in Favor 1 Property Owners Opposed

Reply	Label #	Address		Owner
	1	1545	S EWING AVE	KIPP DALLAS FORT WORTH INC
	2	1500	HARLANDALE AVE	FINLEY I D
	3	1508	HARLANDALE AVE	DICKERSON SHARRIAN &
	4	1514	HARLANDALE AVE	TAYLOR JIMMY LEE &
	5	1522	HARLANDALE AVE	KING JUANITA
	6	1522	HARLANDALE AVE	POMPA ELVIRA
	7	1526	HARLANDALE AVE	POMPA RICARDO
	8	1530	HARLANDALE AVE	BROWN LOU E
	9	1534	HARLANDALE AVE	SMITH MARY L
	10	1538	HARLANDALE AVE	SIMMONS ERMA JEAN
	11	1542	HARLANDALE AVE	SANCHEZ GABRIEL
	12	1546	HARLANDALE AVE	ESTEBEZ ARACELY
	13	1603	S MARSALIS AVE	MCDUFF MARY K
	14	1607	S MARSALIS AVE	VERNON CLARK
	15	1611	S MARSALIS AVE	LEIJAGARCIA SOTERO
	16	1615	S MARSALIS AVE	MEADOWS BETTY MAY
	17	1619	S MARSALIS AVE	HAMILTON LILLIE ANN
	18	1623	S MARSALIS AVE	SHEFFIELD FRANCES
	19	1627	S MARSALIS AVE	RODRIGUEZ YSIDRO & CARMEN
	20	1631	S MARSALIS AVE	PASTERNAK VERONICA &
	21	1630	ALASKA AVE	POSADA MANUEL & MARIA D C
	22	1628	ALASKA AVE	HICKS DORIS
	23	1622	ALASKA AVE	YANG SENG
	24	1618	ALASKA AVE	HMK LTD
	25	1614	ALASKA AVE	MCDOWELL MERDIS
	26	1610	ALASKA AVE	RUTHERFORD ODESSIA

# Z156-328(WE)

Reply	Label #	Address		Owner
	27	1606	ALASKA AVE	MEDINA LUIS &
	28	1602	ALASKA AVE	MARTINEZ YOLANDA GONZALEZ &
	29	1628	S MARSALIS AVE	MORGAN HORACE RAY
	30	1622	S MARSALIS AVE	MONROY MARY ANGELES
	31	1620	S MARSALIS AVE	KING GLORIA G WILSON
	32	1618	S MARSALIS AVE	PENA GERMAN & ALEJANDRA
O	33	1614	S MARSALIS AVE	PENA LUIS C & RAMONA
	34	1610	S MARSALIS AVE	ARREOLA RAUL &
	35	1606	S MARSALIS AVE	RIBERA FRANCISCO
	36	1602	S MARSALIS AVE	IGBOKWE OBI I
	37	1719	MARYLAND AVE	TAYLOR JAN &
	38	1723	MARYLAND AVE	CLEWIS ALVIN JR
	39	1727	MARYLAND AVE	URQUIZA GABRIEL &
	40	1729	MARYLAND AVE	KELLY FAYE CLARK
	41	705	IOWA AVE	NOBLE ELNORA
	42	1734	S MARSALIS AVE	HERNANDEZ FRANCISCO
	43	1730	S MARSALIS AVE	MENDOZA JUANA
	44	1726	S MARSALIS AVE	TIRADO FRANCISCO &
	45	1722	S MARSALIS AVE	URQUIZA GABRIEL & ARACELI
	46	1718	S MARSALIS AVE	JONES LEVATE B
	47	723	VERMONT AVE	NICKELBERRY NORMAN
	48	719	VERMONT AVE	RUVALCABA ENRIQUE
	49	715	VERMONT AVE	HOLLOMAN EUGEN C & VERA ANGELA
				BROWN
	50	711	VERMONT AVE	DOUGLAS JOHNNIE LEE
	51	707	VERMONT AVE	PEEL RUTH ANN
	52	701	VERMONT AVE	HENDERSON MINNIE
	53	1703	S MARSALIS AVE	CUELLARCAMPOS ARTURO &
	54	1707	S MARSALIS AVE	BEECHUM LEAMON JR ESTATE
	55	1711	S MARSALIS AVE	VILLEGAS MOISES &
	56	1715	S MARSALIS AVE	SEGURA MARIO & ROSAURA IVONE
				PENA
	57	1719	S MARSALIS AVE	DABBS DARRYL & DONNA

# Z156-328(WE)

Reply	Label #	Address		Owner
	58	1723	S MARSALIS AVE	LIVING LIFE HOLY TEMPLE
	59	1727	S MARSALIS AVE	LIVING LIFE HOLY TEMPLE
O	60	1731	S MARSALIS AVE	DELGADILLO JESUS A &
	61	1735	S MARSALIS AVE	JONES JESSIE MAE
	62	1722	ALASKA AVE	HERNANDEZ JOSE
	63	1718	ALASKA AVE	LEDEZMA JUAN HERNANDEZ &
	64	1714	ALASKA AVE	MARCELL EVELYN O
X	65	1710	ALASKA AVE	BOYD FRANCIS
	66	1702	ALASKA AVE	CASTILLO MARTIN
	67	807	VERMONT AVE	MCNEELY RODNEY D
	68	1637	S EWING AVE	RUEDA JUAN & CAMILA
	69	819	VERMONT AVE	SAAD AL ABOUDI
	70	809	VERMONT AVE	MECCA TEMPLE #98
	71	801	VERMONT AVE	THOMAS KENNETH
	72	901	VERMONT AVE	RUEDA JUAN ROMAN
	73	1631	S EWING AVE	HEIDEN NADINE
	74	811	VERMONT AVE	HOSANA FULL GOSPEL
	75	813	VERMONT AVE	YANKELEWITZ SARA W
	76	815	VERMONT AVE	HAMMOND RONNIE
	77	825	VERMONT AVE	STRINGER ALLEN WAYNE &
	78	1717	IDAHO AVE	IGLESIA ALAS DE AGUILA AG
	79	1727	IDAHO AVE	GARCIA JOHANNA S &
	80	1731	IDAHO AVE	GONZALEZ OMAR
	81	1735	IDAHO AVE	RAMIREZ JOSE
	82	1734	MARYLAND AVE	COOK MILDRED EST OF
	83	1730	MARYLAND AVE	HAYNES JERRY
	84	1722	MARYLAND AVE	LOPEZ SALVADOR
	85	1718	MARYLAND AVE	MALONE JOE E
	86	1718	S EWING AVE	BURKINS TAMBRA
	87	1734	IDAHO AVE	HOUSE OF REFUGE CHURCH OF
	88	1005	VERMONT AVE	BALLAS VICTOR

Reply	Label #	Address		Owner
	89	1025	VERMONT AVE	FULL GOSPEL FIRST MISSION BAPTIST
				CHURCH INC
	90	816	STELLA AVE	MATA EDWARD
	91	822	STELLA AVE	HERNANDEZ GUADALUPE JR &
O	92	828	STELLA AVE	COPELAND WILLIE FAMILY TRUST
	93	1734	S EWING AVE	NEW SOLOMON CHURCH OF THE
				LIVING WORD
	94	1730	S EWING AVE	LIGHTHOUSE GOSPEL CENTER
				CHURCH
	95	1724	S EWING AVE	BRYAN DENROY SR
	96	1438	S EWING AVE	NELSON HARON & VERNA
	97	1442	S EWING AVE	CRUZ EDITH REACHI &
	98	1444	S EWING AVE	BENAVIDES OSCAR
	99	1445	HARLANDALE AVE	BROADNAX JASANDER
	100	1441	HARLANDALE AVE	VALDEZ HORTENSIA L
	101	1439	HARLANDALE AVE	DICKERSON CASTER
	102	1502	S EWING AVE	BROOKS VELMA LRSHIP
	103	1504	S EWING AVE	BROOKS VELMA
	104	1510	S EWING AVE	HAMPTON QUINCY C
	105	1514	S EWING AVE	MCNEELY RODNEY N
	106	1526	S EWING AVE	MCNEELY RODNEY D
	107	1536	S EWING AVE	REYES ROGELIO &
	108	1538	S EWING AVE	WATERS B J
	109	1547	HARLANDALE AVE	RAINES ELMA L
	110	1543	HARLANDALE AVE	THOMPSON O V
	111	1539	HARLANDALE AVE	MELGAREJO GRISELDA
	112	1535	HARLANDALE AVE	TIPPS TENEISHA L
	113	1531	HARLANDALE AVE	HILL ALBERT D
	114	1527	HARLANDALE AVE	MCPHERSON STEVEN ALLEN &
	115	1523	HARLANDALE AVE	MOORE CARRIETTA
	116	1519	HARLANDALE AVE	GUERRAFRANCO JOSE AMADO
Ο	117	1515	HARLANDALE AVE	ROY CLOVA LEE
	118	1511	HARLANDALE AVE	LEWIS STEPHANIE L

Reply	Label #	Address		Owner
O	119	1507	HARLANDALE AVE	RICHARD JEWEL
	120	1501	HARLANDALE AVE	NOYOLA MARIA LUISA
	121	1445	S EWING AVE	GRIFFIN RODNEY D
	122	1443	S EWING AVE	SEED TO HARVEST REAL ESTATE LLC
	123	735	EDGEMONT AVE	HOWELL MARGIE REE
	124	731	EDGEMONT AVE	CASTILLO JESUS &
	125	727	EDGEMONT AVE	TURNER CURTIS M &
	126	723	EDGEMONT AVE	DUARTE FELIPE &
	127	719	EDGEMONT AVE	BANDA ROBERTO
	128	715	EDGEMONT AVE	WASHINGTON MELVIN E
O	129	711	EDGEMONT AVE	HOLYFIELD THERON
	130	707	EDGEMONT AVE	COLEMAN CECIL B
	131	703	EDGEMONT AVE	BUNTON LILLIAN
	132	702	DOVER ST	NIXON MARTHA JO
	133	706	DOVER ST	POSADA HUMBERTO
	134	710	DOVER ST	MEDRANO ANTONIO
	135	714	DOVER ST	CONTRERAS SILVIA &
	136	718	DOVER ST	ROJAS MARIA
	137	722	DOVER ST	FOSTER JANICE M
	138	726	DOVER ST	SMITH TRACEY &
	139	730	DOVER ST	DELGADO HUMBERTO
	140	734	DOVER ST	VAZQUEZ JOSE & CECILIA
	141	738	DOVER ST	GREEN MINNIE W EST OF
	142	742	DOVER ST	SANCHEZ PPTY MGMT INC
	143	744	DOVER ST	PIZARRO CAROLYN
	144	1446	S MARSALIS AVE	LEFFALL EDWIN O
	145	1442	S MARSALIS AVE	ROJAS SILVINO &
	146	1438	S MARSALIS AVE	CGSZ LLC
	147	1434	S MARSALIS AVE	ARNOLD CORNELIUS M
	148	1439	S MARSALIS AVE	GONZALEZ NAYELI
	149	1443	S MARSALIS AVE	GONZALEZ JOSE & MARIA T
	150	1514	ALASKA AVE	MARTINEZ JOHNNY R

Reply	Label #	Address		Owner
	151	1510	ALASKA AVE	BALLARD TERESA
	152	1506	ALASKA AVE	JACKSON LULA E
	153	1502	ALASKA AVE	HEARN LAFAYETTE
	154	1503	S MARSALIS AVE	ROBINSON SYLVIA A
	155	1511	S MARSALIS AVE	RAMIREZ FELIX
	156	1515	S MARSALIS AVE	RUNNELS EARSEL
	157	1516	S MARSALIS AVE	THOMPSON CHARLES
	158	1512	S MARSALIS AVE	MUNOZ MARIANA
O	159	1508	S MARSALIS AVE	FRENCH PATRICIA
	160	1502	S MARSALIS AVE	WILLIAMS JOYCE
	161	702	EDGEMONT AVE	HOLLOWAY DORIS P
	162	706	EDGEMONT AVE	ZUNIGA JOSE
	163	710	EDGEMONT AVE	VILLARREAL GUADALUPE
	164	714	EDGEMONT AVE	MORALES ARELI & FRANCISCA
	165	718	EDGEMONT AVE	PEREZ CARLOS COLMENERO &
	166	722	EDGEMONT AVE	ARREZ MAGDALENA
	167	726	EDGEMONT AVE	RECORD BESSIE MAE CROSBY
	168	730	EDGEMONT AVE	GARCIA GUADALUPE &
	169	734	EDGEMONT AVE	VILLEGAS AUGUSTINA
	170	740	EDGEMONT AVE	JOSEPH GEORGE K
	171	1505	S EWING AVE	MONEY DOUGLAS L
	172	1523	S EWING AVE	GOMEZ GUADALUPE
	173	739	KORGAN ST	VERDIN JOAQUIN JR &
	174	735	KORGAN ST	VERDIN JOSE RAMON &
	175	731	KORGAN ST	ROBERTS ANDREW JR
	176	727	KORGAN ST	TREVINO ANDRES G
	177	723	KORGAN ST	TREVINO GUILLERMINA
	178	719	KORGAN ST	TREVINO ENRIQUE G &
	179	715	KORGAN ST	TREVINO ANTONIO D
	180	711	KORGAN ST	TREVINO TONY D
	181	707	KORGAN ST	HILL CURTIS L

# Z156-328(WE)

Reply	Label #	Address		Owner
	182	703	KORGAN ST	ADAMES SANTOS P
	183	900	VERMONT AVE	BASSAMPOUR FATEMAH
	184	1013	VERMONT AVE	RODRIGUEZ J RITO
	185	1015	VERMONT AVE	HERNANDEZ JOSE GUADALUPE
	186	1017	VERMONT AVE	HERNANDEZ GUADALUPE &
O	187	1019	VERMONT AVE	COPELAND CONCRETE

#### **AGENDA ITEM #32**

**KEY FOCUS AREA:** Economic Vibrancy

AGENDA DATE: February 8, 2017

COUNCIL DISTRICT(S): 7

**DEPARTMENT:** Sustainable Development and Construction

CMO: Mark McDaniel, 670-3256

MAPSCO: 49 U

#### **SUBJECT**

A public hearing to receive comments regarding an application for and an ordinance granting an MF-1(A) Multifamily District on property zoned an NS(A) Neighborhood Service District, on the south corner of Sam Houston Road and Masters Drive Recommendation of Staff and CPC: Approval

Z156-345(PD)

Note: This item was considered by the City Council at public hearings on January 11, 2017 and January 25, 2017, and was deferred until February 8, 2017, with the public hearing open

#### HONORABLE MAYOR & CITY COUNCIL

**WEDNESDAY, FEBRUARY 8, 2017** 

**ACM: Mark McDaniel** 

FILE NUMBER: Z156-345(PD)

DATE FILED: August 23, 2016

LOCATION: South corner of Sam Houston Road and Masters Drive

COUNCIL DISTRICT: 7 MAPSCO: 49U

SIZE OF REQUEST: ±1.294ac CENSUS TRACT: 121.00

**OWNER:** Phinias Pfuridzo

**APPLICANT/REPRESENTATIVE:** Dr. Don Any, ADI Engineering Inc.

**REQUEST:** An application for an MF-1(A) Multifamily District on

property zoned an NS(A) Neighborhood Service

District.

**SUMMARY:** The applicant proposes to develop the property with a

single story, 16 dwelling unit convalescent, and nursing homes, hospice care, and related institutions use. The zoning change will allow all uses within the

MF-1(A) district.

CPC RECOMMENDATION: <u>Approval</u>

STAFF RECOMMENDATION: <u>Approval</u>

#### **BACKGROUND INFORMATION:**

- The site is approximately ± 56,382 square feet.
- The site is heavily wooded and has never been developed.
- The applicant proposes to construct a 16-unit convalescent, and nursing homes, hospice care, and related institutions use.
- Building permits for an assisted living facility were applied for in June 2016 however permits were denied based on zoning prohibiting the use.
- Allowed in the MF-1 District, the convalescent, and nursing homes, hospice care, and related institutions use is subject to Residential Adjacency Review.

**Zoning History**: There have been no recent zoning changes in the area within the last five years.

#### **Thoroughfares/Streets:**

Thoroughfare/Street	Туре	Existing ROW
Sam Houston Road	Minor Arterial	100 feet of ROW
Masters Drive	Minor Arterial	100 feet ROW

#### Traffic:

The Engineering Division of the Sustainable Development and Construction Department has reviewed the request and determined that the zoning change will not have a detrimental impact on the surrounding street system.

#### **Comprehensive Plan:**

The <u>forwardDallas! Comprehensive Plan</u> was adopted by the City Council in June 2006. The <u>forwardDallas! Comprehensive Plan</u> outlines several goals and policies which can serve as a framework for assisting in evaluating the applicant's request.

The site meets the following goals and objectives of the comprehensive plan.

#### LAND USE

# **GOAL 1.1** ALIGN LAND USE STRATEGIES WITH ECONOMIC DEVELOPMENT PRIORITIES.

Policy 1.1.5 Strengthen existing neighborhoods and promote neighborhoods' unique characteristics. Acknowledge the importance of neighborhoods to the city's long-term health and vitality.

Implementation Measure 1.1.5.3 Encourage neighborhood-serving office, retail, or other non-residential uses to be located in residential community areas, primarily on significant roadways or at key intersections.

Implementation Measure 1.1.5.4 Provide appropriate transitions between non-residential uses and neighborhoods to protect stability and quality of life.

#### **Surrounding Land Uses:**

	Zoning	Land Use
Site	NS(A)	Undeveloped
Northwest	TH-3(A) with deed restrictions	Single Family
Northeast	City of Mesquite	Single Family, Vacant
South	CR-D-1	Undeveloped
Southwest	MF-2(A) and R-7.5(A)	Multifamily, Vacant & Undeveloped
Southeast	CS-D-1	Warehouse, Storage

#### STAFF ANALYSIS:

#### **Land Use Compatibility:**

The request site is approximately 56,382 square feet of land that has never been developed. The current zoning of the property is NS(A) Neighborhood Service District. The applicant's request for an MF-1(A) Multifamily District will allow for the development of a convalescent and nursing homes, hospice care, and related institutions use on the property.

#### Z156-345(PD)

The request site is adjacent to high density single family uses to the northwest; vacant, undeveloped and multifamily uses to the southwest; warehouse and storage uses to the southeast; and retail and undeveloped uses to the south. To the northeast is a vacant tract and single family uses that lie within the city limit boundary of Mesquite. The multifamily zoning district will not only be consistent with the overall land use pattern of dense land uses but will also serve as a buffer separating the residential land uses to the northwest, community retail district to the south and commercial service district to the southeast.

The development potential is also limited because the property is directly adjacent to residential uses which subjects the institutional and community service use to Residential Adjacency Review. Residential Adjacency Review will limit the height of the structure, location of parking, and necessitate increased screening. Therefore the integration of the multifamily zoning district will not only complement the adjacent residential land use-types but will not serve to debase or change the already established residential landscape. Therefore staff strongly believes that a variety of different land uses can coexist under the same umbrella while maintaining the character of the neighborhood. Thus, staff recommends approval of the MF-1(A) Multifamily District.

#### **Development Standards:**

DISTRICT	Setbacks		Density H	Height	Lot	Special	Primary Uses	
DISTRICT	Front	Side/Rear	Delisity	Height	Coverage	Standards	i iiiiai y Oses	
Existing								
NS(A) Neighborhood service	15'	20' adjacent to residential OTHER: No Min.	0.5 FAR	30' 2 stories	40%	Proximity Slope from SF, TH & MF	Retail & personal service, office	
Proposed	_							
MF-1(A) Multifamily	15'	10'	Min lot 3,000 sq. ft. 1,000 sq ft – E 1,400 sq. ft – 1 BR 1,800 sq ft – 2 BR +200 sq ft each add BR	36'	25%	Proximity Slope from SF, TH	Multifamily, duplex, single family	

**Landscaping:** Landscaping must be provided in accordance with the landscaping requirements in Article X, as amended.

## **City Plan Commission Action:**

November 17, 2016:

**Motion:** It was moved to recommend **approval** of an MF-1(A) Multifamily District on property zoned an NS(A) Neighborhood Service District, on the south corner of Sam Houston Road and Masters Drive.

Maker: Houston Second: Jung

Result: Carried: 13 to 0

For: 13 - Anglin, Rieves, Houston, Davis, Shidid,

Anantasomboon, Haney, Jung, Schultz,

Peadon, Murphy, Ridley, Tarpley

Against: 0

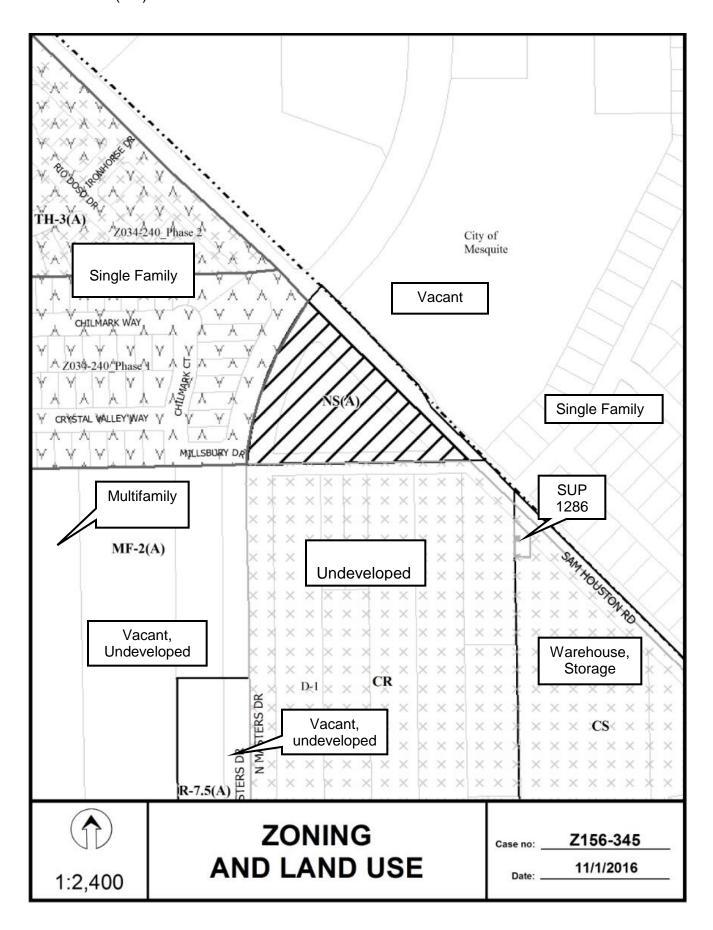
Absent: 1 - Housewright Vacancy: 1 - District 7

Notices: Area: 300 Mailed: 42 Replies: For: 0 Against: 2

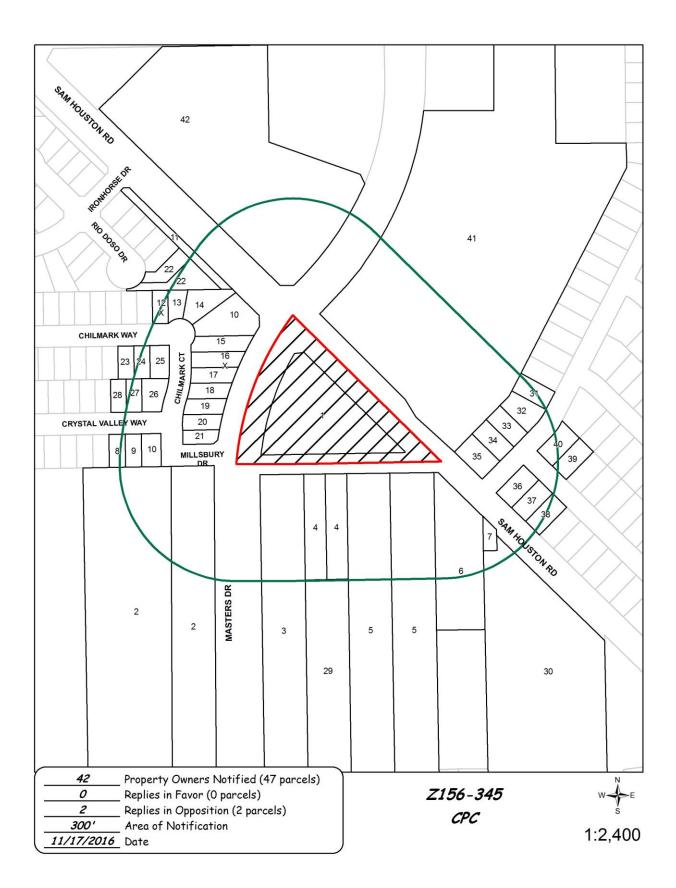
Speakers: None







#### **CPC RESPONSES**



11/16/2016

# Reply List of Property Owners Z156-345

42 Property Owners Notified

0 Property Owners in Favor

2 Property Owners Opposed

Reply	Label #	Address		Owner
	1	3401	SAM HOUSTON RD	PFURIDZO PHINIAS &
	2	10121	SCYENE RD	UNITED HOLINESS
	3	10209	SCYENE RD	POOLE ANNE FRANCES
	4	10210	MILLSBURY DR	MOTLEY SAM H
	5	10221	SCYENE RD	PAYMA KHAJEHNOORI FAMILY TRUST THE
	6	3207	SAM HOUSTON RD	GARCIA JUAN CARLOS & ALMA ROCIO
	7	10317	SCYENE RD	MILLWEE STEPHEN M
	8	9948	CRYSTAL VALLEY WY	GARCIA FRANCISCO & VIRGINIA SILVA
	9	9950	CRYSTAL VALLEY WY	JOYA THELMA
	10	9952	CRYSTAL VALLEY WY	SHEPHERD PLACE HOMES INC
	11	1	IRONHORSE DR	PARKWAY VILLAGE HOMEOWNERS
X	12	9953	CHILMARK WY	JONES VICKIE
	13	9955	CHILMARK WY	WEBB LATONYA &
	14	9957	CHILMARK WY	REYNOLDS GARRETT
	15	3528	CHILMARK CT	MOLINA ROBERT III &
X	16	3524	CHILMARK CT	NATIONAL FUNDING SERIES 1 LLC
	17	3520	CHILMARK CT	BRAZLE VAUGHN
	18	3516	CHILMARK CT	OLLOQUI JUAN
	19	3512	CHILMARK CT	PROX OSCAR
	20	3508	CHILMARK CT	NAVARRO HECTOR
	21	3504	CHILMARK CT	MACES ARTURO MARTINEZ &
	22	9991	RIO DOSO DR	IDAYI CHIEDU
	23	9948	CHILMARK WY	MSR I ASSETS CO LLC
	24	9950	CHILMARK WY	TZENG REALTY LLC
	25	9952	CHILMARK WY	ANDERSON DWAYNE
	26	9953	CRYSTAL VALLEY WY	PARRA RAMON &

# Z156-345(PD)

#### 11/16/2016

Reply	Label #	Address		Owner
	27	9951	CRYSTAL VALLEY WY	RODAS PATRICIA & JOSE
	28	9949	CRYSTAL VALLEY WY	REYNA RUBY
	29	10215	SCYENE RD	FARAN DENTAL ASSOCIATES
	30	10331	SCYENE RD	SCYENE STORAGE LP
	31	305	STONERIDGE DR	SUTTLES VICKI
	32	309	STONERIDGE DR	MALVEAUX KASHONA
	33	313	STONERIDGE DR	RODRIGUEZ DANIEL GARCIA
	34	317	STONERIDGE DR	EDWARDS UDUAK
	35	321	STONERIDGE DR	JORDAN WILLIAM &
	36	2937	MEADOWLARK DR	MURILLO LAURA
	37	2933	MEADOWLARK DR	TINOCO MICHELE
	38	2929	MEADOWLARK DR	GAHA FAMILY NO 10 LLC
	39	2928	MEADOWLARK DR	PALUMBO BRITTANY N &
	40	2932	MEADOWLARK DR	MENSAH MICHAEL K &
	41	3000	S TOWN EAST BLVD	BOWIE WILLIAM H ET AL
	42	3200	MILITARY PKWY	BOWIE WM H ET AL

#### **AGENDA ITEM #33**

**KEY FOCUS AREA:** Economic Vibrancy

AGENDA DATE: February 8, 2017

COUNCIL DISTRICT(S): 8

**DEPARTMENT:** Sustainable Development and Construction

CMO: Mark McDaniel, 670-3256

MAPSCO: 69 M

#### **SUBJECT**

A public hearing to receive comments regarding an application for and an ordinance granting an R-7.5(A) Single Family District on property zoned a CR-D-1 Community Retail District with a D-1 Liquor Control Overlay and deed restrictions on the northwest corner of Haymarket Road and Oakwood Drive

Recommendation of Staff and CPC: Approval with retention of the D-1 Liquor Control Overlay

#### Z156-347(LE)

Note: This item was considered by the City Council at a public hearing on January 11, 2017, and was deferred until February 8, 2017, with the public hearing open

#### **HONORABLE MAYOR & CITY COUNCIL**

**WEDNESDAY, FEBRUARY 8, 2017** 

**ACM: Mark McDaniel** 

FILE NUMBER: Z156-347(LE)

DATE FILED: August 24, 2016

**LOCATION:** Northwest corner of Haymarket Road and Oakwood Drive

COUNCIL DISTRICT: 8 MAPSCO: 69-M

SIZE OF REQUEST: ±.78 acres CENSUS TRACT: 116.02

**APPLICANT/OWNER:** Pedro F. Alvarez

**REQUEST:** An application for an R-7.5(A) Single Family District on

property zoned a CR-D-1 Community Retail District with a D-1 Liquor Control Overlay and deed restrictions

**SUMMARY:** The applicant proposes to develop the property with a

single family residence. The zoning change will allow all uses within the R-7.5(A) District. The property is

currently undeveloped.

**CPC RECOMMENDATION:** Approval with retention of the D-1 Liquor Control

Overlay.

**STAFF RECOMMENDATION:** <u>Approval</u> with retention of the D-1 Liquor Control

Overlay.

#### **BACKGROUND INFORMATION:**

- The site is approximately ± .78 acres in size and is currently undeveloped.
- The request is to rezone the property to allow for a single family residence.
- There are deed restrictions on the property that limit the use of the property to 'garden shop, plant sales, or green house use and all uses permitted in a R-7.5(A) zoning district.'
- A garden shop, plant sales, or green house use is not permitted in the R-7.5(A) District.
   Deed restrictions cannot permit a use that is prohibited by zoning.

**Zoning History**: There have been no recent zoning changes in the area within the last five years.

#### **Thoroughfares/Streets:**

Thoroughfare/Street	Туре	R.O.W.	
Oakwood Drive	Minor Arterial	60'	
Haymarket Road	Minor Arterial	60'	

#### Traffic:

The Engineering Division of the Sustainable Development and Construction Department has reviewed the request and determined that it will not have a detrimental impact on the surrounding street system.

#### **Land Use:**

	Zoning	Land Use
Site	CR-D-1 w/ deed restrictions	Undeveloped
North	R-7.5(A)	Single Family
South	R-7.5(A)	Single Family & Undeveloped
East	A(A)	Undeveloped
West	CR-D-1 w/ deed restrictions	Single Family & Retail

**Comprehensive Plan:** The fowardDallas! Comprehensive Plan was adopted by the City Council in June 2006. The fowardDallas! Comprehensive Plan outlines several goals and policies which can serve as a framework for assisting in evaluating the applicant's request. However, there are no specific goals and policies in the fowardDallas! Comprehensive Plan that either supports or discourages the proposed development. Staff supports the zoning change based on land use compatibility.

#### **STAFF ANALYSIS:**

#### Land Use Compatibility:

The request site encompasses approximately 33,977 square feet of undeveloped land. The existing zoning of the property is CR-D-1 Community Retail with a D-1 Liquor Control Overlay. There are also deed restrictions on the property that limit the allowed uses to: garden shop, plant sales, or green house use and all uses permitted in a R-7.5(A) District. The applicant is requesting the zoning change in order to build a single family residence on the property.

The property is surrounded by single family and undeveloped uses to the south; undeveloped uses to the east; single family use to the north; and single family and retail uses to the west. The deed restrictions will remain on the property, but garden shop, plant sales, or green house uses will not be allowed as the uses are not allowed in the R-7.5(A) District.

Staff has reviewed the applicant's request and supports the request for an R-7.5(A) District. The proposed zoning district and use of the property will be compatible with the surrounding zoning and development in the area.

#### **Development Standards:**

DISTRICT	Setbacks		Density	Height	Lot	Special	Primary Uses
Dietriet	Front	Side/Rear	Delisity	Height	Coverage	Standards	1 Tillial y Oses
Existing							
CR- Community retail with deed restrictions	15'	20' adjacent to residential OTHER: No Min.	0.75 FAR overall 0.5 office	54' 4 stories	60%	Proximity Slope Visual Intrusion	garden shop, plant sales, or green house use and all uses permitted in a R- 7.5(A)
Proposed							
R-7.5(A) Single Family*  (*Deed Restrictions will remain on the property, but garden shop, plant sales, or green house uses will not be allowed)	25'	Side 5'/ Rear 10'	1 Dwelling Unit/7,500 sq. ft.	30'	45%		Single Family

#### CPC Action November 10, 2016:

**Motion:** It was moved to recommend **approval** of an R-7.5(A) Single Family District with retention of the D-1 Liquor Control Overlay on property zoned a CR-D-1 Community Retail District with a D-1 Liquor Control Overlay with deed restrictions on the northwest corner of Haymarket Road and Oakwood Drive.

Maker: Haney Second: Peadon

Result: Carried: 14 to 0

For: 14 - Anglin, Rieves, Houston, Davis, Shidid,

Anantasomboon, Haney, Jung, Housewright,

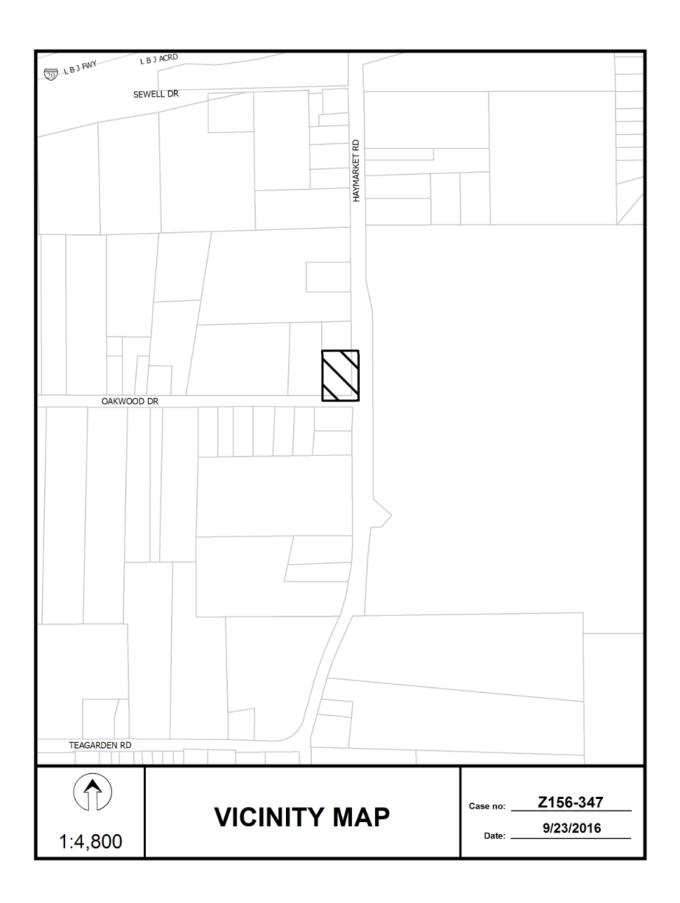
Schultz, Peadon, Murphy, Ridley, Tarpley

Against: 0 Absent: 0

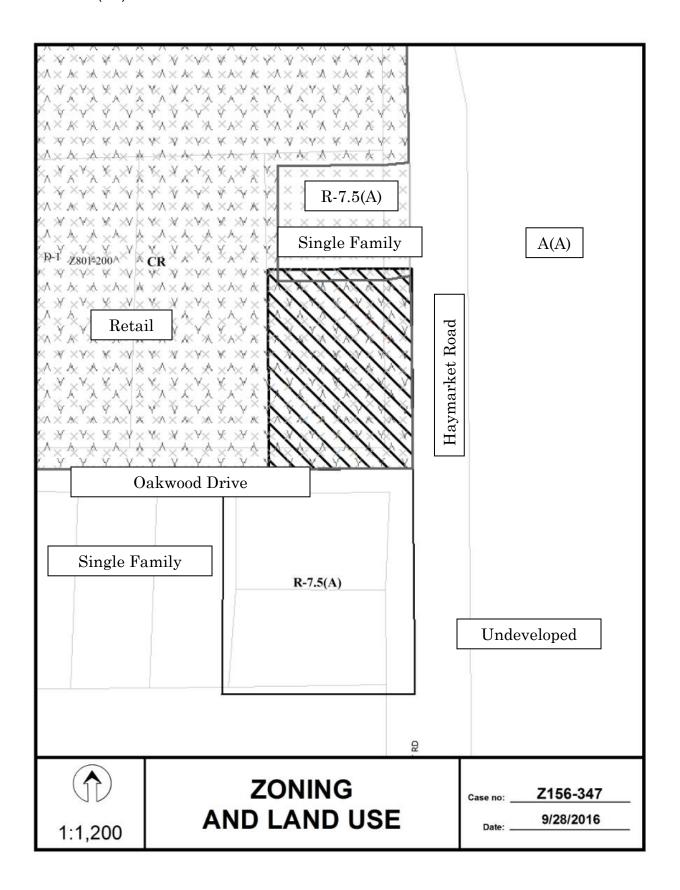
Vacancy: 1 - District 7

Notices: Area: 200 Mailed: 8
Replies: For: 0 Against: 0

Speakers: None







# **CPC Responses** 3 2 3 3 OAKWOOD DR 8 6 Property Owners Notified (10 parcels) Z156-347 Replies in Favor (0 parcels) 0 Replies in Opposition (0 parcels) Area of Notification

09/23/2016

0

200'

11/10/2016 Date

CPC

1:1,200

11/09/2016

# Reply List of Property Owners Z156-347

8 Property Owners Notified 0 Property Owners in Favor 0 Property Owners Opposed

Reply	Label #	Address		Owner
	1	10540	OAKWOOD DR	ALVAREZ PEDRO FERNANDO
	2	1699	HAYMARKET RD	SOSA JOSE HUGO & KAREN
	3	1651	HAYMARKET RD	RUIBAL FARMS LP
	4	10531	OAKWOOD DR	BAKER GERALD A
	5	10526	OAKWOOD DR	ESPINO GONZALO
	6	1723	HAYMARKET RD	SWEET BILLIE JEANE
	7	10530	OAKWOOD DR	MEDINA ARACELI &
	8	9999	OAKWOOD DR	GUTIERREZ ADEL

#### **AGENDA ITEM #34**

**KEY FOCUS AREA:** Economic Vibrancy

AGENDA DATE: February 8, 2017

COUNCIL DISTRICT(S): 6

**DEPARTMENT:** Sustainable Development and Construction

CMO: Mark McDaniel, 670-3256

**MAPSCO:** 22 C; G

#### **SUBJECT**

A public hearing to receive comments regarding an application for and an ordinance granting a CS Commercial Service District on property zoned an R-7.5(A) Single Family District, on the south side of Crown Road, east of Newberry Street Recommendation of Staff and CPC: Approval

Z167-111(AR)

Note: This item was considered by the City Council at a public hearing on January 25, 2017, and was deferred until February 8, 2017, with the public hearing open

#### HONORABLE MAYOR & CITY COUNCIL WEDNESDAY, FEBRUARY 8, 2017

ACM: Mark McDaniel

FILE NUMBER: Z167-111(AR) DATE FILED: October 13, 2016

**LOCATION:** South side of Crown Road, east of Newberry Street

COUNCIL DISTRICT: 6 MAPSCO: 22-C, G

SIZE OF REQUEST: ±3.88 acres CENSUS TRACT: 99.00

**APPLICANT:** Chris Choi

**OWNER:** Life Estate of Joyce Lynn Douglas

**REPRESENTATIVE:** Michael R. Coker

**REQUEST:** An application for a CS Commercial Service District on

property zoned an R-7.5(A) Single Family District.

**SUMMARY:** The purpose of this request is to allow the applicant to

develop the site with warehouse and contractor's

maintenance yard uses.

CPC RECOMMENDATION: <u>Approval</u>

STAFF RECOMMENDATION: Approval

#### **BACKGROUND:**

- The subject site contains approximately 3.88 acres and is currently developed with a single family structure and storage buildings.
- The applicant is requesting to change the zoning to CS Commercial Service
  District to allow for the development of warehouses and contractor's
  maintenance yard uses.
- The single family structure on the subject site, which was constructed in 1953, will be demolished to allow for the proposed redevelopment of the site.

#### **Zoning History**:

1. Z123-164	On August 14, 2013, the City Council approved an IM Industrial
	Manufacturing District with deed restrictions on property zoned an
	MU-3 Mixed Use District and IR Industrial Research District on the
	west side of Newberry Street, north of Crown Road

2. Z134-312 On December 10, 2014, the City Council approved an amendment to deed restrictions to allow sand, gravel, or earth sales and storage on the north side of Crown Rd, west of Newberry Street.

## **Thoroughfares/Streets:**

Thoroughfare/Street	Туре	Existing ROW	
Crown Road	Local	60 feet	

#### Traffic:

The Engineering Division of the Sustainable Development and Construction Department reviewed the proposed zoning and determined it will not have a negative impact on the existing street system.

<u>Comprehensive Plan:</u> The <u>fowardDallas! Comprehensive Plan</u> was adopted by the City Council in June 2006. The <u>fowardDallas! Comprehensive Plan</u> outlines several goals and policies which can serve as a framework for assisting in evaluating the applicant's request.

The request generally supports the characteristics of the *Industrial Area Building Block*. The applicant's use provides jobs in the industrial sector and is located in one of the City's industrial areas. Additionally, there are limited sidewalks in the area, a trait of industrial areas.

#### LAND USE ELEMENT

#### GOAL 1.2 PROMOTE DESIRED DEVELOPMENT

Policy 1.2.1 Use Vision Building Blocks as a general guide for desired development patterns.

## **Land Use Compatibility:**

	Zoning	Land Use
Site	R-7.5(A)	Single family
North	IR	Automotive repair and maintenance
East	IR	Freight Terminal
South	IR	Warehouse and Freight Terminal
West	IR	Warehouse

The subject site is ± 3.88 acres surrounded by warehouse and freight terminal uses. The subject site is entirely surrounded by the IR Industrial Research District. Surrounding land uses are primarily of an industrial nature. There is a small area of residential zoning to the west of the subject site. The surrounding area was once comprised of more residentially-zoned parcels; however, these have transitioned to more industrial uses and industrial zoning over time. The proposed CS Commercial Service District for warehouse and contractor's maintenance yard uses is compatible with the surrounding industrial area.

The request to rezone includes a contractor's maintenance yard use, which provides for the outside storage of equipment. This use must be surrounded by screening to meet the requirements of the Dallas Development Code according to SEC. 51A-4.213(3)(E)(i). The screening of the contractor's maintenance yard use requires a minimum height of six feet and is to be constructed of brick, stone, or concrete masonry, stucco, concrete, or wood, or any other combination of approved materials in SEC. 51A-4.602(b)(3).

### **Development Standards:**

DISTRICT	Setbacks		FAR	Height	Lot	Primary Uses		
BioTitioT	Front	Side/Rear	TAIX	Height	Coverage	1 milary 0303		
Existing	Existing							
R-7.5(A) Single family	25'	5'	-	30'	45%	Single family		
Proposed								
CS Commercial Service	0'	0'	0.5 to 0.75	45'	80%	Commercial & business serving uses that may involve outside storage, service, or display		

<u>Parking:</u> The parking requirements for a warehouse use is one space per 1,000 square feet of floor area up to 20,000 square feet, and one space per 4,000 square feet of floor area over 20,000 square feet. The parking requirements for a contractor's maintenance yard use is one space per 2,000 square feet of site area exclusive of parking area; a minimum of four spaces is required.

**<u>Landscaping:</u>** Landscaping of any development will be in accordance with Article X, as amended.

# CPC ACTION December 15, 2016

**Motion:** It was moved to recommend **approval** of a CS Commercial Service District on property zoned an R-7.5(A) Single Family District, on the south side of Crown Road, east of Newberry Street.

Maker: Murphy

Second: Anantasomboon Result: Carried: 14 to 0

For: 14 - Anglin, Rieves, Houston, Davis, Shidid,

Anantasomboon, Haney, Jung, Housewright,

Schultz, Peadon, Murphy, Ridley, Tarpley

Against: 0 Absent: 0

Vacancy: 1 - District 7

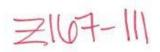
**Notices:** Area: 300 Mailed: 17 **Replies:** For: 3 Against: 0

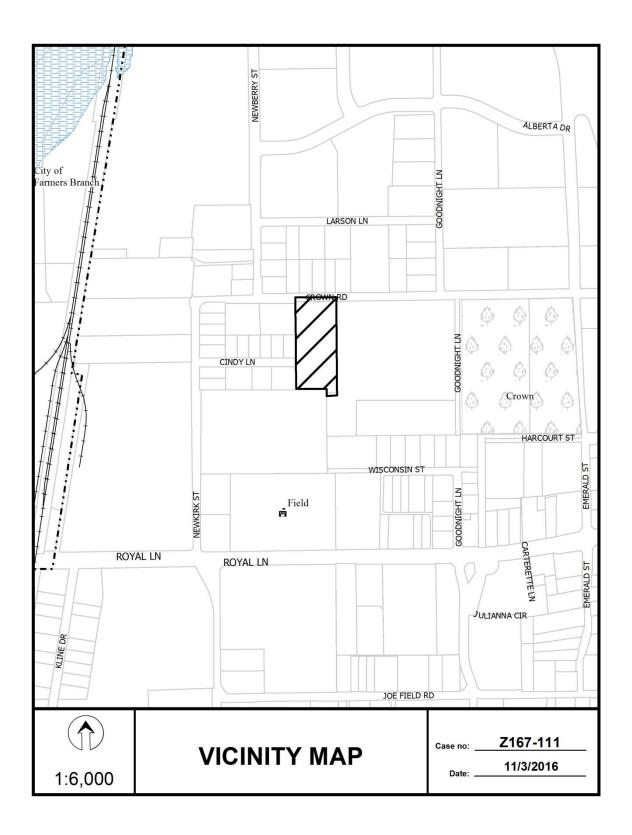
Speakers: None

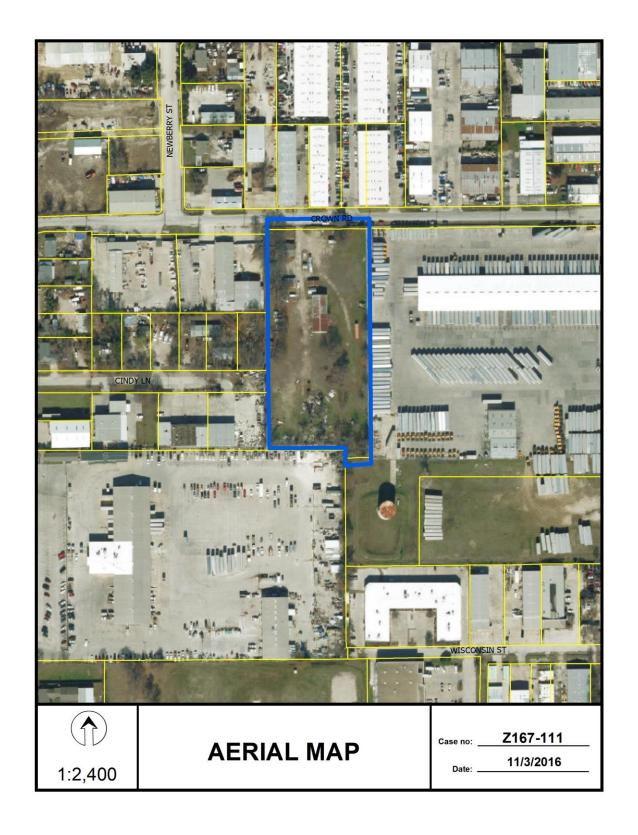
#### LIST OF OFFICERS

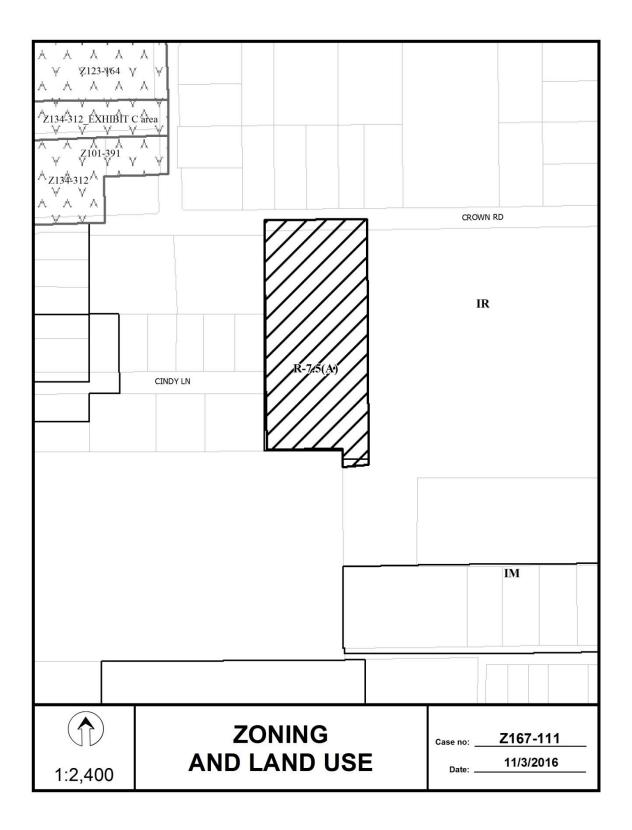
The John Leslie Douglas, Jr. and Joyce Lynn Douglas Family Living Trust

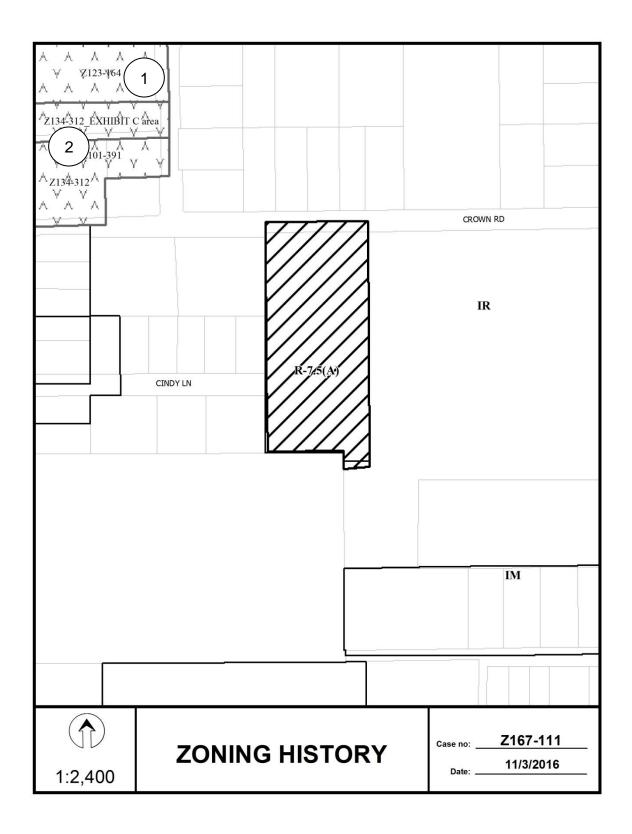
John Leslie Douglas, III - Trustee



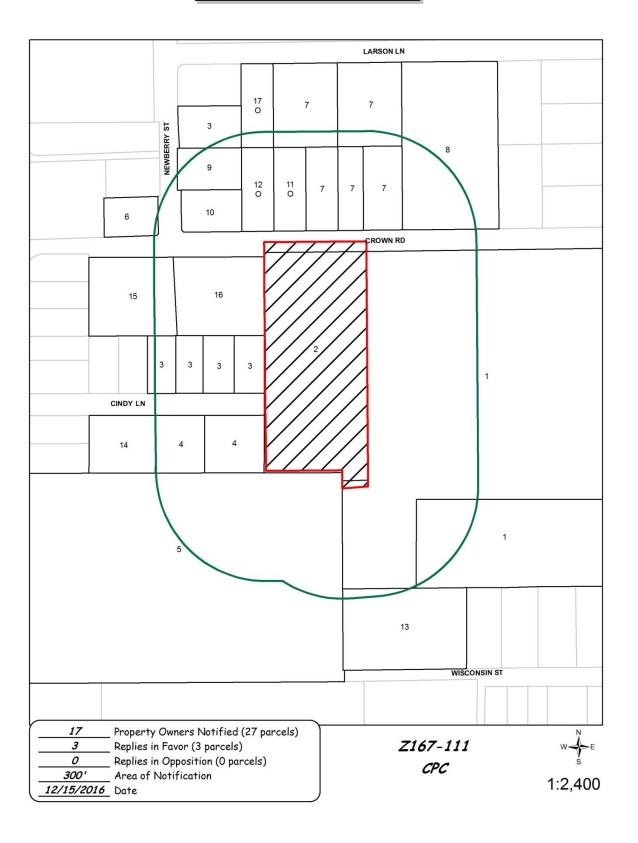








#### **CPC RESPONSES**



12/14/2016

### Reply List of Property Owners Z167-111

17 Property Owners Notified 3 Property Owners in Favor 0 Property Owners Opposed

Reply	Label#	Address		Owner
	1	11447	GOODNIGHT LN	GILBERT G A HOLDINGS LTD
	2	2222	CROWN RD	DOUGLAS JOYCE LYNN LIFE ESTATE OF
	3	2135	CINDY LN	CAVER FAMILY TRUST
	4	2132	CINDY LN	KEMNA PROPERTIES LLC
	5	11430	NEWKIRK ST	DUGAN OF DALLAS LLP
	6	2127	CROWN RD	LANKKENAU KIP & DEBRA
	7	2244	LARSON LN	LARSON INVESTMENTS INC
	8	2261	CROWN RD	BCK PROPERTIES JOINT
	9	11506	NEWBERRY ST	BIGVAND MASTANEH
	10	2211	CROWN RD	MJM HOLDINGS LTD
0	11	2223	CROWN RD	STEVENS JACK FAMILY LIMITED PARTNERSHIP
0	12	2217	CROWN RD	STEVENS JACK G FAMILY LMT PARTNERSHIP
	13	2209	WISCONSIN ST	JPH LP
	14	2120	CINDY LN	NUCCETELLI DAVID
	15	2128	CROWN RD	SPADARO HOLDINGS LLC
	16	2218	CROWN RD	CROWN ROYAL REAL EST
0	17	2224	LARSON LN	STEVENS JACK G FAMILY LIMITED PARTNERSHIP

#### **AGENDA ITEM #35**

**KEY FOCUS AREA:** Economic Vibrancy

AGENDA DATE: February 8, 2017

COUNCIL DISTRICT(S): 13

**DEPARTMENT:** Sustainable Development and Construction

CMO: Mark McDaniel, 670-3256

MAPSCO: 26 K

#### **SUBJECT**

A public hearing to receive comments regarding an application for and an ordinance granting an MU-3 Mixed Use District and a resolution accepting deed restrictions volunteered by the applicant on property zoned a GO(A) General Office District, on the east line of North Central Expressway, north of Meadow Road

Recommendation of Staff and CPC: Approval, subject to deed restrictions volunteered by the applicant

Z167-103(JM)

#### **HONORABLE MAYOR & CITY COUNCIL**

**WEDNESDAY, FEBRUARY 8, 2017** 

ACM: Mark McDaniel

FILE NUMBER: Z167-103(JM) DATE FILED: October 4, 2016

**LOCATION:** On the east line of North Central Expressway, north of Meadow Road.

COUNCIL DISTRICT: 13 MAPSCO: 26-K

SIZE OF REQUEST: Approx. 3.1791 acres CENSUS TRACT: 78.23

APPLICANT / OWNER: SCG/CP Meadow Park Tower, LLC

**REPRESENTATIVE:** Karl A Crawley, Masterplan

**REQUEST:** An application for an MU-3 Mixed Use District with deed

restrictions volunteered by the applicant on property zoned a

GO(A) General Office District.

**SUMMARY:** The purpose of the request is to allow retail and personal

service uses by right and remove the 10 percent of floor area size limitation and containment standards required by the

existing zoning of the GO(A) General District.

**CPC RECOMMENDATION:** Approval, subject to deed restrictions volunteered by

the applicant.

**STAFF RECOMMENDATION:** Approval, subject to deed restrictions volunteered by

the applicant.

#### **DESIGNATED ZONING CASE**

#### **BACKGROUND:**

- The site is developed with a 15-story office building. According to DCAD records, the 260,845 square feet of office space and a 269,892 square foot parking structure were constructed in 1986.
- The applicant would like to add a retail or personal service use component without existing restrictions which limit containment within the office building as well as a maximum of 10 percent of floor area ratio.
- The proposed MU-3 Mixed Use District would add 29 new uses, most notably including residential and retail and personal service uses. Deed restrictions have been offered by the applicant restricting 21 uses and allowing multifamily uses for mixed use projects solely.
- Surrounding uses include medical offices, hospitals, general offices, and multifamily residential units. Recent rezoning cases adjacent to the property are to add multifamily and mixed uses.

**Zoning History:** There have been three zoning cases in the area over the past five years.

- Z123-148—On March 26, 2014, the City Council approved Planned Development District No. 904 for non-residential uses on property zoned a GO(A) General Office District.
- Z123-212—On August 28, 2013, the City Council approved Planned Development District No. 895 for mixed uses on property zoned a GO(A) General Office District.
- 3. Z134-171—On October 8, 2014, the City Council approved Planned Development District No. 927 for mixed uses on property zoned an MF-2(A) Multifamily District and a GO(A) General Office District.

#### Thoroughfares/Streets:

Thoroughfare/Street	Туре	Existing ROW
North Central Expressway	US Highway	Variable

<u>Traffic:</u> The Engineering Division of the Sustainable Development and Construction Department has reviewed the request and determined that it will not have a detrimental impact on the surrounding street system.

<u>Comprehensive Plan</u>: The <u>forwardDallas! Comprehensive Plan</u> was adopted by the City Council in June 2006. The <u>forwardDallas! Comprehensive Plan</u> outlines several

goals and policies which can serve as a framework for assisting in evaluating the applicant's request. The comprehensive plan does not make a specific land use recommendation related to the request.

The Plan identifies the request site being within an Urban Neighborhood Building Block. The proposed MU-3 Mixed Use District is described as being for the development of high density retail, office, hotel, and/or multifamily residential uses in combination on single or contiguous building sites. This district ultimately supports the Building Block and existing land use on the subject site.

Finally, the request complies with the following land use goals and policies of the Comprehensive Plan:

#### LAND USE ELEMENT

#### GOAL 1.2 PROMOTE DESIRED DEVELOPMENT

Policy 1.2.1 Use Vision Building Blocks as a general guide for desired development patterns.

#### **ECONOMIC ELEMENT**

#### GOAL 2.1 Promote Balanced Growth

Policy 2.1.1 Ensure that zoning is flexible enough to respond to changing economic conditions.

Land Use Compatibility: The subject site is currently zoned a GO(A) General Office District. This district represents a group of uses which would accommodate office developments and may include certain complementary retail and residential uses as a minor component of such developments. The request is to change the zoning to an MU-3 Mixed Use District to maintain the existing office and personal service uses while adding retail and personal service uses as primary uses, rather than restricted to a maximum of 10 percent of the total floor area. The MU-3 Mixed Use District supports the urban mixed-use nature of the area. Considering the volume of multifamily units being added to the area, the addition of restaurants and shops allowed with the change of zoning will complement the area.

	Zoning	Land Use
Site	GO(A)	Office
North	PD No. 895	Multifamily
Southeast	MF-2(A)	Multifamily
South	MC-1 w/Deed Restrictions	Surgical Center
West	RR	Retail and personal service

Surrounding land uses are multifamily uses to the immediate north and southeast, medical offices and surgical centers to the south, and retail and personal service uses across North Central Expressway, to the west.

The proposed zoning district primarily allows an expanded list of residential uses (by right and as a primary use) and retail and personal service uses. A few commercial and business service, institutional and community service, and wholesale, distribution, and storage uses have also been added. For a full list of added uses with notes to special provisions, please refer to the *Land Use Comparison* table.

#### **Development Standards:**

DISTRICT	SET Front	BACKS Side/Rear	Density	Height	Lot Coverage	Special Standards	PRIMARY Uses
GO(A)- existing General Office	15'	0'	4.0 FAR	270'	80%	Proximity Slope U-form setback Tower spacing Visual Intrusion	Office, retail & personal service, lodging, residential, trade center
MU-3 –. proposed Mixed use-3	15'	20' adjacent residential OTHER: No Min.	3.2 FAR base 4.0 FAR maximum bonus for residential	270'	80%	Proximity Slope U-form setback Tower spacing Visual Intrusion	Office, retail & personal service, lodging, residential, trade center

Land Use Comparison:	Proposed	Existing
Use	MU-3	GO
Catering Service.	х	L
Custom business services.	DR	
Electronics service center.	х	L
Labor Hall	DR	
Tool or equipment rental.	DR	
Adult day care facility.	х	L
Child-care facility.	х	L
Convalescent and nursing homes, hospice care, and related institutions.	<del>RAR,</del> DR	
Convent or monastery.	х	RAR
Foster home.	DR	
Halfway house.	<del>SUP,</del> DR	

Overnight general purpose shelter.	<del>Check Use.,</del> DR	Check Use.
Handicapped group dwelling unit.		Check Use.
<del>Duplex.</del>	DR	Up to 5% of total floor area.
Group residential facility.	DR	Up to 5% of total floor area.
Multifamily.	х	Up to 5% of total floor area.
Residential hotel.	DR	
Animal shelter or clinic without outside runs.	<del>RAR,</del> DR	
Auto service center.	<del>RAR,</del> DR	
Car wash.	<del>RAR,</del> DR	
Commercial amusement (inside).	Check Use (SUP)	
Commercial amusement (outside).	SUP	
Commercial parking lot or garage.	RAR	
Convenience store with drive-through.	SUP	
Furniture store.	х	
General merchandise or food store greater than 3,500 square feet.	DR	
General merchandise or food store 100,000 square feet or more.	<del>SUP,</del> DR	
Household equipment and appliance repair.	DR	
<del>Liquor store.</del>	DR	
Mortuary, funeral home, or commercial wedding chapel.	DR	
Motor vehicle fueling station.	DR	Ł
Restaurant with drive-in or drive-through service.	<del>DIR,</del> DR	
Swap or buy shop.	SUP	
Temporary retail use.	х	
Theater.	х	SUP
Heliport.	SUP	
Radio, television, or microwave tower.	SUP	RAR
Mini-warehouse.	SUP	
Office, showroom/warehouse.	х	
Recycling buy-back center.	Check Use	

Recycling collection center.	Check Use	
Trade center.	Х	
X indicates permitted by right. SUP indicates permitted with a Specific Use Permit. RAR indicates permitted, but subject to Residential Adjacency Review. DIR indicates permitted, but subject to Development Impact Review. L indicates that it is a limited use. Check Use indicates permitted, but that the use must conform to specific regulations in different districts, as outlined in the Development Code. By CBO Authorization indicates that the use may be allowed with permission from the Chief Building Official. Strikethrough text and DR indicates items which are being voluntary deed restricted. Those uses will not be allowed. Alternating color pattern indicates a new category of uses.		

<u>Parking:</u> As this is a straight zoning request, parking will be provided according to the Dallas Development Code.

<u>Landscaping</u>: Landscaping must be provided in accordance with the landscaping requirements in Article X, as amended.

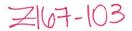
#### **List of Owners**

10440 North Central Expressway

OWNERSHIP:

SCG/CP MEADOW PARK TOWER OWNER, LLC
SCG/CP Meadow Park Tower, LLC, its sole member
Yego Meadow Park, LP, its manager
Yego Meadow Park GP, LLC, its general partner

Brian D. Neitzel, Manager William R. Cawley, Manager Todd K. Ashbrook, Manager



#### CPC Action: January 5, 2017

**Motion:** It was moved to recommend **approval** of an MU-3 Mixed Use District, subject to deed restrictions volunteered by the applicant on property zoned a GO(A) General Office District, on the east line of North Central Expressway, north of Meadow Road.

Maker: Murphy Second: Shidid

Result: Carried: 13 to 0

For: 13 - Anglin, Rieves, Houston, Davis, Shidid, Anantasomboon, Haney, Jung, Schultz,

Peadon, Murphy, Ridley, Tarpley

Against: 0

Absent: 1 - Housewright Vacancy: 1 - District 7

Notices: Area: 300 Mailed: 72 Replies: For: 0 Against: 0

**Speakers**: For (Did not speak): Karl Crawley, 900 Jackson St., Dallas, TX, 7520

Against: None

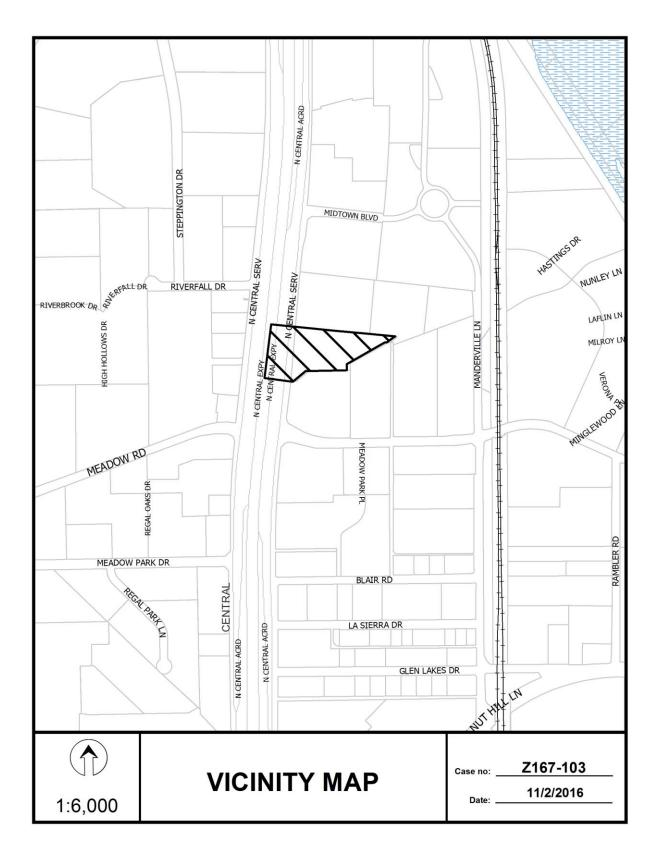
#### **Volunteered Deed Restrictions**

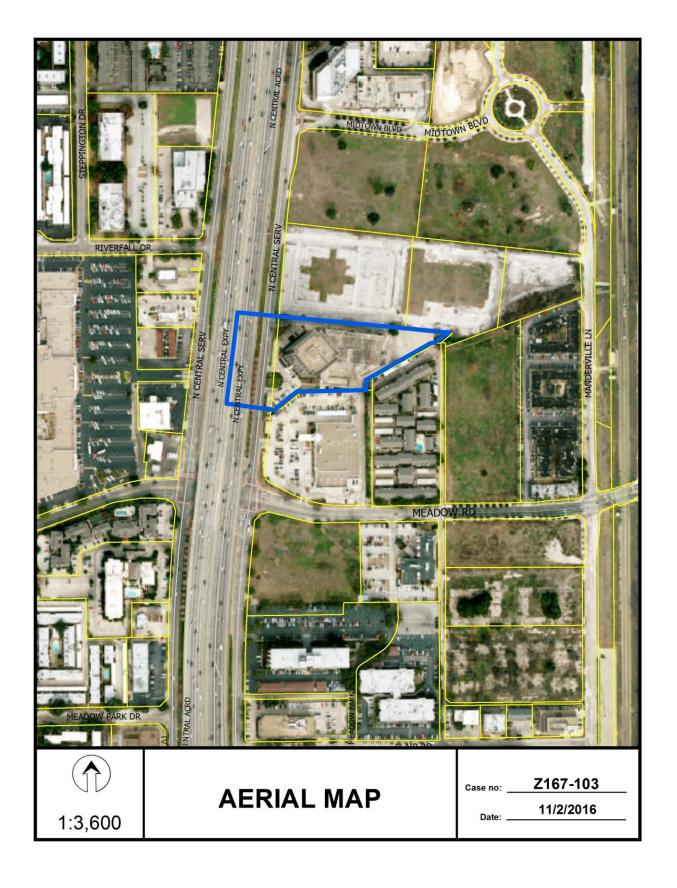
The Owner does hereby impress all of the Property with the following deed restrictions ("restrictions"), to wit:

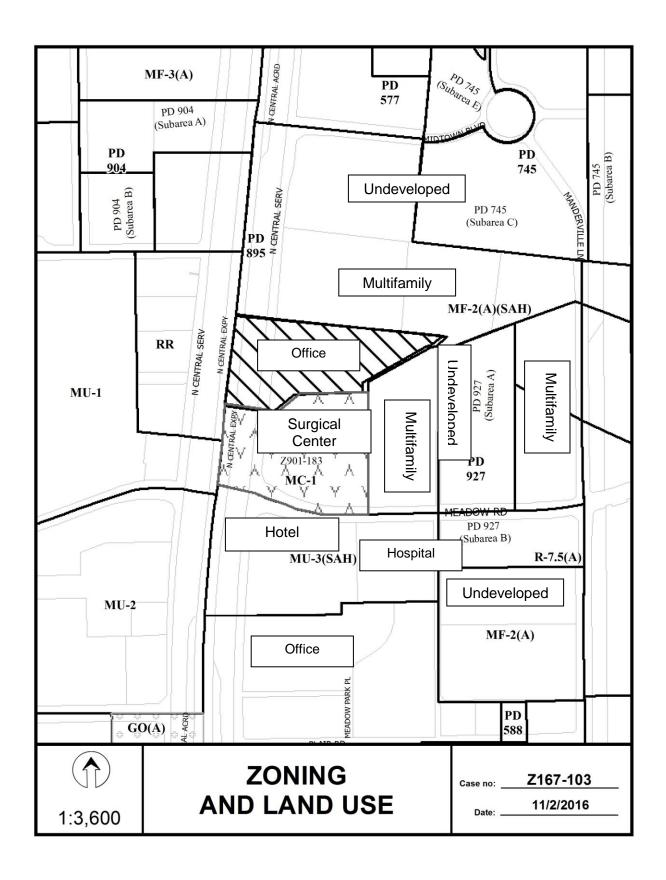
- (a) The following main uses are not permitted:
  - -- Convalescent and nursing homes, hospice care, and related institutions.
  - -- Custom business services.
  - -- Duplex.
  - -- Foster home.
  - -- General merchandise or food store greater than 3500 square feet.
  - -- General merchandise or food store 100,000 square feet or more.
  - -- Group residential facility.
  - -- Halfway house.
  - -- Household equipment and appliance repair.
  - -- Labor hall.
  - -- Liquor store.
  - -- Auto service center.
  - -- Motor vehicle fueling station.
  - -- Mortuary, funeral home, or commercial wedding chapel.
  - -- Residential hotel.
  - -- Restaurant with drive-in or drive-through service.
  - -- Retirement housing.
  - -- Tool or equipment rental.
  - -- Overnight general purpose shelter.
  - -- Animal shelter or clinic without outside runs.
  - -- Car wash.

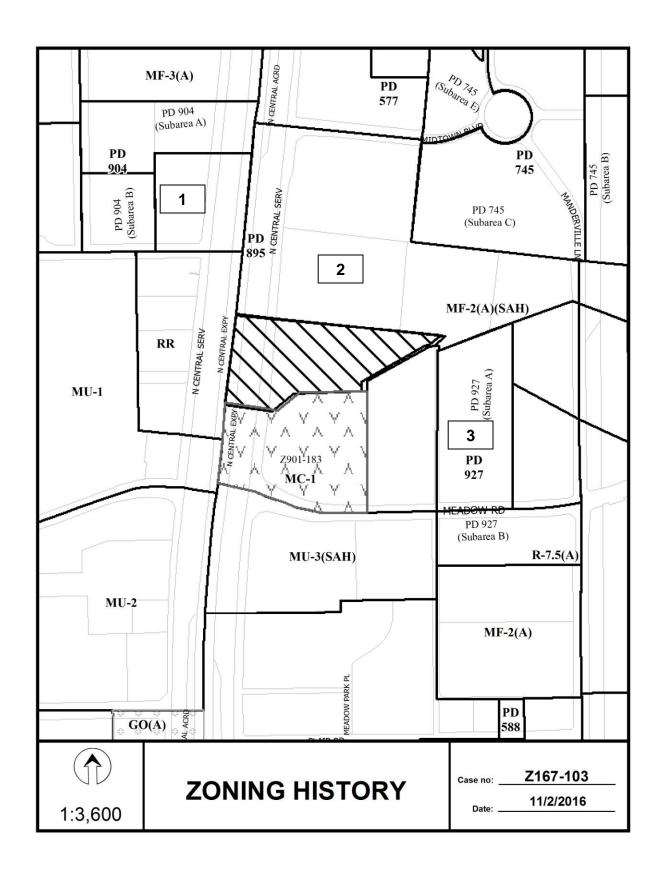
The following main use is only permitted as part of a mixed use project (See Section 51A-4.125 of the Dallas Development Code):

-- Multifamily.

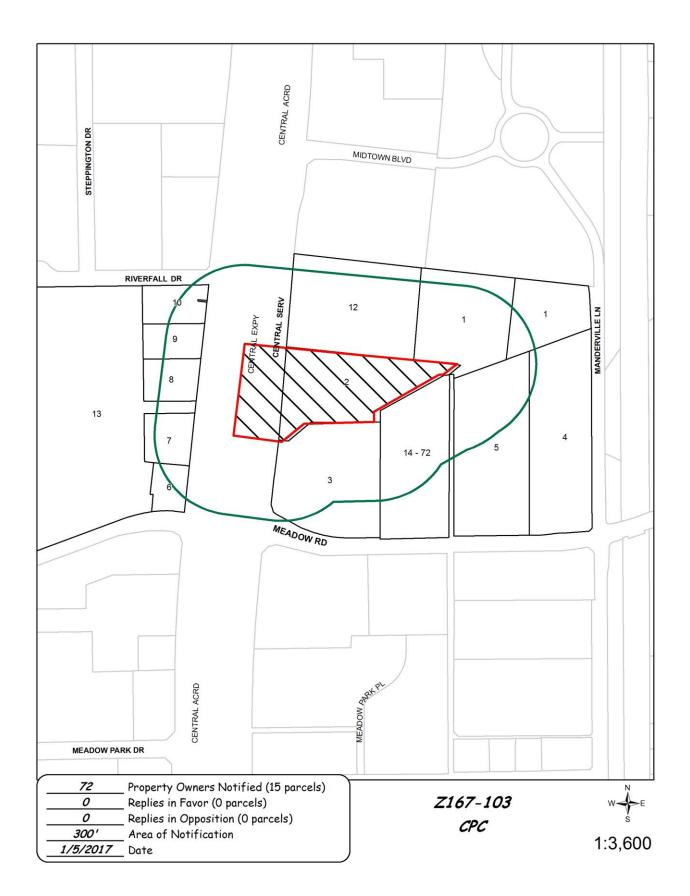








#### **CPC RESPONSES**



01/04/2017

# Reply List of Property Owners Z167-103

72 Property Owners Notified 0 Property Owners in Favor 0 Property Owners Opposed

Reply	Label #	Address		Owner
	1	8109	MANDERVILLE LN	COMMODORE PARTNERS LTD
	2	10440	N CENTRAL EXPY	SCG CP MEADOW PARK
	3	10400	N CENTRAL EXPY	MISI REALTY CC DALLAS LP
	4	8175	MEADOW RD	MEADOWS REDEVELOPMENT LTD
	5	8111	MEADOW RD	FIRST BAPTIST REALTY LLC
	6	10405	N CENTRAL EXPY	MEADOW & CENTRAL LTD PS
	7	10425	N CENTRAL EXPY	SRS MANAGEMENT LLC
	8	10433	N CENTRAL EXPY	CCP MEADOWCENT I LP
	9	10443	N CENTRAL EXPY	CHAN NELSON S & BELLE H
	10	10453	N CENTRAL EXPY	MEADOW & CENTRAL LTD PS
	11	10453	N CENTRAL EXPY	PRESCOTT INTERESTS BILLBOARDS LTD
	12	10550	N CENTRAL EXPY	MIDTOWN MARK LLC
	13	10455	N CENTRAL EXPY	MEADOW & CENTRAL LTD PS
	14	8059	MEADOW RD	MESSEYE ABEIR
	15	8059	MEADOW RD	TODORA TONY
	16	8057	MEADOW RD	MEADOWS NORTH INVESTMENTS LLC
	17	8057	MEADOW RD	8057 MEADOW ROAD #201 LAND TRUST
	18	8057	MEADOW RD	NEWAY ZEKARIAS
	19	8057	MEADOW RD	ABEBE ZUFAN
	20	8055	MEADOW RD	FRIEDRICH ELIZABETH E &
	21	8055	MEADOW RD	CUNNINGHAM SHEREICE
	22	8057	MEADOW RD	CUNNINGHAM SHEREICE
	23	8055	MEADOW RD	MEADOWS NORTH REALTY LLC
	24	8055	MEADOW RD	KEBEDE TAFESECH
	25	8065	MEADOW RD	MALLARD WARREN L
	26	8065	MEADOW RD	HUEY JOSEPH D & LORI A

#### 01/04/2017

Reply	Label #	Address		Owner
	27	8067	MEADOW RD	CHILDRESS CAROLYN H
	28	8065	MEADOW RD	YEMANE SOLOMON
	29	8065	MEADOW RD	JORDAN JAMES C &
	30	8067	MEADOW RD	SHARP ABRAHAM E & SUSAN A
	31	8069	MEADOW RD	BENAVIDES OSCAR
	32	8069	MEADOW RD	HARTGROVE GRACE T
	33	8069	MEADOW RD	ASKY MAZYAR
	34	8069	MEADOW RD	OUZTS JOHN B JR
	35	8071	MEADOW RD	GARCIA CYNTHIA
	36	8071	MEADOW RD	WOLTER DIANE
	37	8071	MEADOW RD	MESSEYE ABIER
	38	8071	MEADOW RD	YANACEK CANDACE L
	39	8075	MEADOW RD	PINNEBOG INVESTMENTS LLC
	40	8075	MEADOW RD	NGUYEN LAM P
	41	8075	MEADOW RD	SINGLETON PAULA K
	42	8075	MEADOW RD	MEDINA JUANA
	43	8081	MEADOW RD	MISGINA HAIMANOT BERAK
	44	8081	MEADOW RD	SALCEDO DANNIEL E
	45	8081	MEADOW RD	SOLOMON YEMANE KIFLU
	46	8081	MEADOW RD	VILLAFUERTE ARMANDO
	47	8083	MEADOW RD	MAYO HEDWIG J
	48	8083	MEADOW RD	VALDEZ FEDERICO C &
	49	8083	MEADOW RD	ARMSTRONG YENY A
	50	8083	MEADOW RD	LARUMBE ZULEMA
	51	8085	MEADOW RD	WALKER GEORGE FURMAN
	52	8085	MEADOW RD	MEADOW 8085#226 LAND TRUST
	53	8085	MEADOW RD	MITCHELL LAURENCE
	54	8087	MEADOW RD	KIRK CHARLES GLEN
	55	8087	MEADOW RD	HOLAN ANTHONY N &
	56	8087	MEADOW RD	HOLCOMB JAMES RUSSELL III
	57	8089	MEADOW RD	GLO NITE INC

#### 01/04/2017

Reply	Label #	Address		Owner
	58	8089	MEADOW RD	JOHNSTON HILLARY
	59	8089	MEADOW RD	HAILE TESHOME S
	60	8091	MEADOW RD	BENAVIDES OSCAR R JR
	61	8091	MEADOW RD	ALEMU HULUMSEW ABEBE
	62	8093	MEADOW RD	KIDANE MULU HABITE &
	63	8093	MEADOW RD	BENEVIDES OSCAR
	64	8091	MEADOW RD	CHOU AMY &
	65	8093	MEADOW RD	ABRAHA SELAMAWIT
	66	8095	MEADOW RD	MIZU KASSAHUN
	67	8095	MEADOW RD	TAN JINI L
	68	8095	MEADOW RD	SHEPHERD MARGARET
	69	8095	MEADOW RD	SEUBERT SALLY A
	70	8095	MEADOW RD	STOKES CATRIONA
	71	8095	MEADOW RD	FOSTER CORRIE LEE
	72	8079	MEADOW RD	MEADOWS NORTH REALTY LLC

#### **AGENDA ITEM #36**

**KEY FOCUS AREA:** Economic Vibrancy

AGENDA DATE: February 8, 2017

COUNCIL DISTRICT(S): 4

**DEPARTMENT:** Housing/Community Services

CMO: Alan Sims, Chief of Neighborhood Plus, 670-1611

MAPSCO: 65C

#### **SUBJECT**

A public hearing to receive comments on the proposed sale of one unimproved property acquired by the taxing authorities from the Sheriff to City Wide Community Development Corporation, a qualified non-profit organization; and, at the close of the public hearing, authorize the City Manager to: (1) quitclaim one unimproved property to City Wide Community Development Corporation, under the HB110 process of the City's Land Transfer Program; and (2) release the City's non-tax liens included in the foreclosure judgment and post-judgment non-tax liens, if any (list attached) - Revenue: \$1,000

#### **BACKGROUND**

The HB110 process of the City's Land Transfer Program, in accordance with Section 2-26 of the Dallas City Code ("Code") and with Section 253.010 of the Texas Local Government Code, permits the City to sell land, which the City has acquired as a trustee, for itself and the other taxing jurisdictions, from the Sheriff pursuant to the tax foreclosure process, to a qualified non-profit organization for the purpose of providing affordable housing, subject to the consent of the other taxing jurisdictions.

Property eligible for the HB110 process of the City's Land Transfer Program must be sold by quitclaim deed and include a possibility of reverter and right of re-entry, triggered under certain conditions, including if construction of affordable housing is not completed on the property within three years of the non-profit's receipt of the quitclaim deed. The quitclaim deed must also include deed restrictions that ensure the desired development of the property and maintain the affordability of the property as required by the Code. Per the Code, the sales price of each property is \$1,000 for up to 7,500 square feet of land plus \$0.133 for each additional square foot of land, which amount is distributed by the City to both the City and the other taxing jurisdictions in accordance with Section 34.06 of the Texas Tax Code, plus an amount equal to the actual fees charged for recording the Sheriff's deed and the quitclaim deed in the real property records. Prior to the approval of any sale, the Code requires that the City Council hold a public hearing to receive comments on the proposed sale of land and provide certain notices to the public.

#### **BACKGROUND** (continued)

City Wide Community Development Corporation (City Wide CDC), submitted a proposal to construct one (1) single-family home with the home containing approximately 1,405 to 1,700 square feet on the one unimproved HB110 process-eligible, Land Transfer Program property, identified on Exhibit A, attached to the resolution, for purchase by a low to moderate income homebuyer at a proposed sales price of \$130,000 to \$150,000 with construction to begin in April 2017.

This item calls for a public hearing to allow the public an opportunity to comment on the proposed sale of the one unimproved property to City Wide CDC and, at the close of the public hearing, authorizes the sale of the property to City Wide CDC by quitclaim deed and the release of the City's non-tax liens included in the foreclosure judgment and the post-judgment non-tax liens, if any.

In conformance with the Code, at least ten calendar days prior to the public hearing, a sign indicating the time and place of the public hearing was placed on the property, notification of the public hearing was mailed to property owners within 200 feet of the property, and notice of the public hearing was published in the Dallas Morning News.

#### PRIOR ACTION/REVIEW (COUNCIL, BOARDS, COMMISSIONS)

On January 11, 2017, City Council authorized a public hearing to receive comments on the proposed sale by quitclaim deed of one unimproved property acquired by the taxing authorities from the Sheriff to City Wide Community Development Corporation, by Resolution No. 17-0075.

#### FISCAL INFORMATION

Revenue - \$1,000

#### OWNER

#### **City Wide Community Development Corporation**

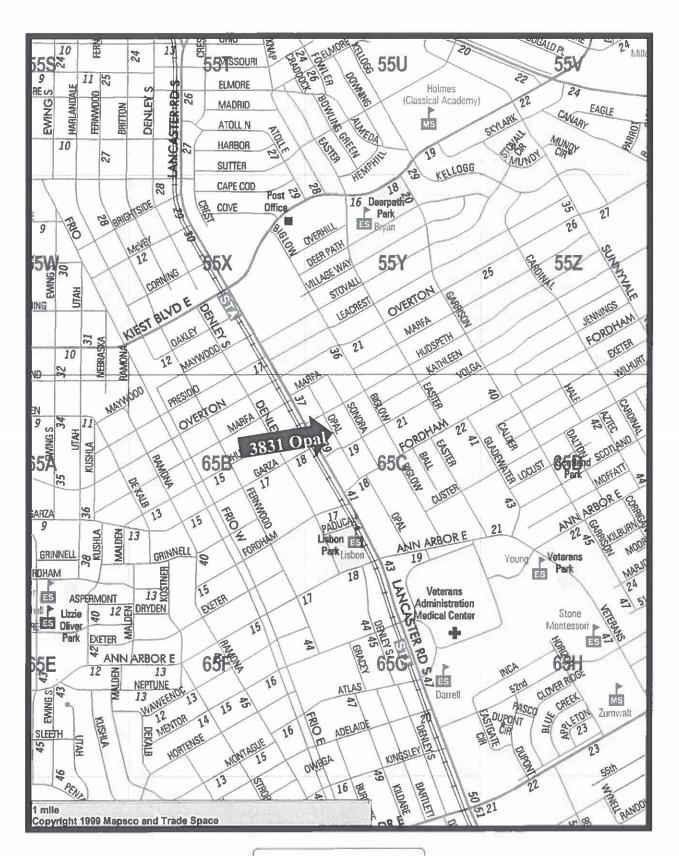
Sherman Roberts, President & Chief Executive Officer

#### MAP

Attached

## **Tax Foreclosure and Seizure Property Resale**

Pard Cou	cel ıncil	Non-Profit		DCAD	Sale	Vac/		
<u>No.</u> Dist	Address rict	<u>Organization</u>	<u>Mapsco</u>	<u>Amount</u>	<u>Amount</u>	<u>lmp</u>	<u>Zoning</u>	
1.	3831 Opal	City Wide Community Development Corporation	65C	\$7,000	\$1,000.00	V	R-7.5(A)	4



**MAPSCO 65C** 

WHEREAS, the City's Land Transfer Program, in accordance with Section 2-26 of the Dallas City Code ("Code") and with Section 253.010 of the Texas Local Government Code, permits the City to sell land, which the City has acquired as a trustee, for itself and the other taxing jurisdictions, from the Sheriff pursuant to the tax foreclosure process, to a qualified non-profit organization for the purpose of providing affordable housing, subject to the consent of the other taxing jurisdictions; and

WHEREAS, property eligible for the HB110 process of the City's Land Transfer Program must be sold by quitclaim deed and include a possibility of reverter and right of re-entry, triggered under certain conditions, including if construction of affordable housing is not completed on the property within three years of the non-profit's receipt of the quitclaim deed; and

**WHEREAS,** the quitclaim deed must also include deed restrictions that ensure the desired development of the property and maintain the affordability of the property as required by the Code; and

WHEREAS, per the Code, the sales price of each property is \$1,000 for up to 7,500 square feet of land plus \$0.133 for each additional square foot of land, which amount is distributed by the City to both the City and the other taxing jurisdictions in accordance with Section 34.06 of the Texas Tax Code, plus an amount equal to the actual fees charged for recording the Sheriff's deed and the quitclaim deed in the real property records; and

**WHEREAS,** prior to the approval of any sale, the Code requires that the City Council hold a public hearing to receive comments on the proposed sale of land and provide certain notices to the public; and

**WHEREAS,** City Wide Community Development Corporation (City Wide CDC) submitted a proposal to construct one (1) single-family home with the home containing approximately 1,450 to 1,700 square feet on one (1) unimproved HB110 process-eligible, Land Transfer Program property, identified on **Exhibit A**, attached hereto and made a part hereof (hereinafter the "property"), for purchase by a low to moderate income homebuyer at a proposed sales price of \$130,000 to \$150,000 with construction to begin in April 2017; and

**WHEREAS**, at least ten calendar days prior to the public hearing, a sign indicating the time and place of the public hearing was placed on the property, notification of the public hearing was mailed to property owners within 200 feet of the property, and notice of the public hearing was published in the Dallas Morning News;

NOW, THEREFORE,

BE IT RESOLVED BY THE CITY COUNCIL OF THE CITY OF DALLAS:

- **Section 1.** That upon receipt of the requisite monetary consideration from City Wide Community Development Corporation, (hereinafter the "non-profit organization") and the approval of the governing bodies of the other affected taxing jurisdictions, the City Manager is hereby authorized to execute a quitclaim deed, approved as to form by the City Attorney and attested by the City Secretary, quitclaiming the property, acquired by the taxing authorities from the Sheriff, to the non-profit organization, subject to the conditions contained in this resolution.
- **Section 2.** That the City Manager is hereby authorized to execute instruments, approved as to form by the City Attorney, releasing the City's non-tax liens included in the foreclosure judgment and post-judgment non-tax liens, if any, on the property.
- **Section 3.** That the non-profit organization's proposal for the development of affordable housing on the property, described in **Exhibit A**, is hereby approved.

#### **Section 4.** That the quitclaim deed shall contain:

- (a) A copy or summary of the proposal from the non-profit organization for the property and a requirement that the property be developed by the non-profit organization in accordance with the proposal, including the timetable specified in the proposal.
- (b) A possibility of reverter with right of re-entry if the director determines that the non-profit organization:
  - (i) has failed to take possession of the property within ninety calendar days after receiving the quitclaim deed;
  - (ii) has failed to complete construction of affordable housing on the property within three years after receiving the quitclaim deed or by the end of any extended development period approved by the City Council in accordance with Section 2-26.6(c) of the Code;
  - (iii) is not developing the property in compliance with the timetable specified in the non-profit organization's proposal;
  - (iv) is unable to develop the land in compliance with its proposal because a request for a zoning change has been denied;
  - (v) has incurred a lien on the property because of violations of the Code or other City ordinances within three years after receiving the quitclaim deed; and

- (vi) has sold, conveyed, or transferred the property without the consent of the City and the other affected taxing jurisdictions within three years after receiving the quitclaim deed.
- (c) Deed restrictions requiring the purchaser to:
  - (i) restrict the sale and resale of owner-occupied property to low-income individuals or families for five years after the date the deed from the non-profit organization to the initial homebuyer is filed in the real property records of the county in which the property is located;
  - (ii) require the non-profit organization to develop all proposed housing units on the property in accordance with the Code and all applicable City ordinances and state and federal laws within three years after receiving the quitclaim deed or by the end of any extended development period approved by the City Council in accordance with Section 2-26.6(c) of the Code, and to obtain inspections and approval of the housing units by the City before initial occupancy; and
  - (iii) require any low-income individual or family who purchases a housing unit on a property to maintain the housing unit in accordance with the Code and all applicable City ordinances and state and federal laws for a period of five years after the date the deed from the non-profit organization to the initial homebuyer is filed in the real property records of the county in which the property is located.
- (d) An indemnification by the non-profit organization of the City and other affected taxing jurisdictions.
- (e) A statement and acknowledgment that the property is quitclaim deed subject to all redemption rights provided by state law.
- (f) The non-profit organization's representation and agreement that it did not purchase the property on behalf of a "prohibited person" and will not sell or lease the property to a "prohibited person" for five years from the date of the quitclaim deed. A "prohibited person" is any party who was named as a defendant in the legal proceedings where the City obtained a final judgment for delinquent taxes and an order to foreclose its tax lien on the property or person in the judgment or seizure tax warrant, or the Sheriff's deed as the owner of the property, authorized seized and ordered sold for delinquent taxes and any municipal health and safety liens.

- **Section 5.** That the City Manager is authorized to execute instruments, approved as to form by the City Attorney, releasing the City's possibility of reverter with right of re-entry and terminating the deed restrictions to the property upon compliance with all terms and conditions of Section 2-26 of the Code and the quitclaim deed, including the deed restrictions and the proposal.
- **Section 6.** That the non-profit organization shall be responsible for the pro-rata taxes assessed on the property from the date of closing for the remaining part of the then-current calendar year. The property shall be placed back on the tax rolls effective as of the date of execution of the quitclaim deed.
- **Section 7.** That any procedures required by Section 2-24 of the Code that are not required by state law are hereby waived with respect to conveyance of the property.
- **Section 8.** That the monetary consideration received from the non-profit organization shall be distributed pursuant to Section 34.06 of the Texas Tax Code.
- **Section 9.** That any and all proceeds for the City's sale of the property to the non-profit organization be deposited to General Fund 0001, Agency DEV, Balance Sheet Account 0519.
- **Section 10.** That upon receipt of the monetary consideration from the non-profit organization, the Chief Financial Officer is authorized to disburse proceeds of the sale of the property in accordance with Section 34.06 of the Texas Tax Code, and which calculations for disbursement shall be provided by the Director of Sustainable Development and Construction, to the City of Dallas Land Based Receivables, the Dallas County District Clerk and the Dallas County Tax Office from the account specified in Section 9 above.
- **Section 11.** That this resolution shall take effect immediately from and after its passage in accordance with the provisions of the Charter of the City of Dallas, and it is accordingly so resolved.

# EXHIBIT "A"

	T	LAND TRANSFER PROPERTIES	ES	
PARCEL NUMBER	STREET ADDRESS LEGAL DESCRIPTION	QUALIFIED PURCHASER	NUMBER OF HOMEOWNER UNITS	SALE AMOUNT
-	3831 Opal Lot 9, Hillview Addition Block 4/4334	City Wide Community Development Corporation	1	\$1,000.00
TOTAL				\$1,000.00

#### **AGENDA ITEM #37**

**KEY FOCUS AREA:** Economic Vibrancy

AGENDA DATE: February 8, 2017

COUNCIL DISTRICT(S): 7

**DEPARTMENT:** Housing/Community Services

CMO: Alan Sims, Chief of Neighborhood Plus, 670-1611

MAPSCO: 46R Q

#### **SUBJECT**

A public hearing to receive comments on the proposed sale of four unimproved properties acquired by the taxing authorities from the Sheriff to South Dallas Fair Park Innercity Community Development Corporation, a qualified non-profit organization; and, at the close of the public hearing, authorize the City Manager to: (1) quitclaim four unimproved properties (list attached) to South Dallas Fair Park Innercity Community Development Corporation, under the HB110 process of the City's Land Transfer Program; and (2) release the City's non-tax liens included in the foreclosure judgment and post-judgment non-tax liens, if any (list attached) - Revenue: \$4,000

#### **BACKGROUND**

The HB110 process of the City's Land Transfer Program, in accordance with Section 2-26 of the Dallas City Code ("Code") and with Section 253.010 of the Texas Local Government Code, permits the City to sell land, which the City has acquired as a trustee, for itself and the other taxing jurisdictions, from the Sheriff pursuant to the tax foreclosure process, to a qualified non-profit organization for the purpose of providing affordable housing, subject to the consent of the other taxing jurisdictions.

Property eligible for the HB110 process of the City's Land Transfer Program must be sold by quitclaim deed and include a possibility of reverter and right of re-entry, triggered under certain conditions, including if construction of affordable housing is not completed on the property within three years of the non-profit's receipt of the quitclaim deed. The quitclaim deed must also include deed restrictions that ensure the desired development of the property and maintain the affordability of the property as required by the Code. Per the Code, the sales price of each property is \$1,000 for up to 7,500 square feet of land plus \$0.133 for each additional square foot of land, which amount is distributed by the City to both the City and the other taxing jurisdictions in accordance with Section 34.06 of the Texas Tax Code, plus an amount equal to the actual fees charged for recording the Sheriff's deed and the quitclaim deed in the real property records. Prior to the approval of any sale, the Code requires that the City Council hold a public hearing to receive comments on the proposed sale of land and provide certain notices to the public.

#### **BACKGROUND** (continued)

South Dallas Fair Park Innercity Community Development Corporation (ICDC), submitted a proposal to construct four (4) single-family homes with the homes containing approximately 1,300 to 1,400 square feet on the four unimproved HB110 process-eligible, Land Transfer Program properties, identified on Exhibit A, attached to the resolution, for purchase by low to moderate income homebuyers at a proposed sales price of \$95,000 to \$105,000 with construction to begin in June 2017.

This item calls for a public hearing to allow the public an opportunity to comment on the proposed sale of the four unimproved properties to ICDC and, at the close of the public hearing, the City Council will be asked to authorize the sale of the properties to ICDC by quitclaim deeds and the release of the City's non-tax liens included in the foreclosure judgment and the post-judgment non-tax liens, if any.

In conformance with the Code, at least ten calendar days prior to the public hearing, a sign indicating the time and place of the public hearing was placed on the property, notification of the public hearing was mailed to property owners within 200 feet of the property, and notice of the public hearing was published in the Dallas Morning News.

#### PRIOR ACTION/REVIEW (COUNCIL, BOARDS, COMMISSIONS)

On January 11, 2017, City Council authorized a public hearing to receive comments on the proposed sale by quitclaim deed of four unimproved properties acquired by the taxing authorities from the Sheriff to South Dallas Fair Park Innercity Community Development Organization, by Resolution No. 17-0076.

#### **FISCAL INFORMATION**

Revenue - \$4,000

#### **OWNER**

South Dallas Fair Park Innercity Community Development Corporation

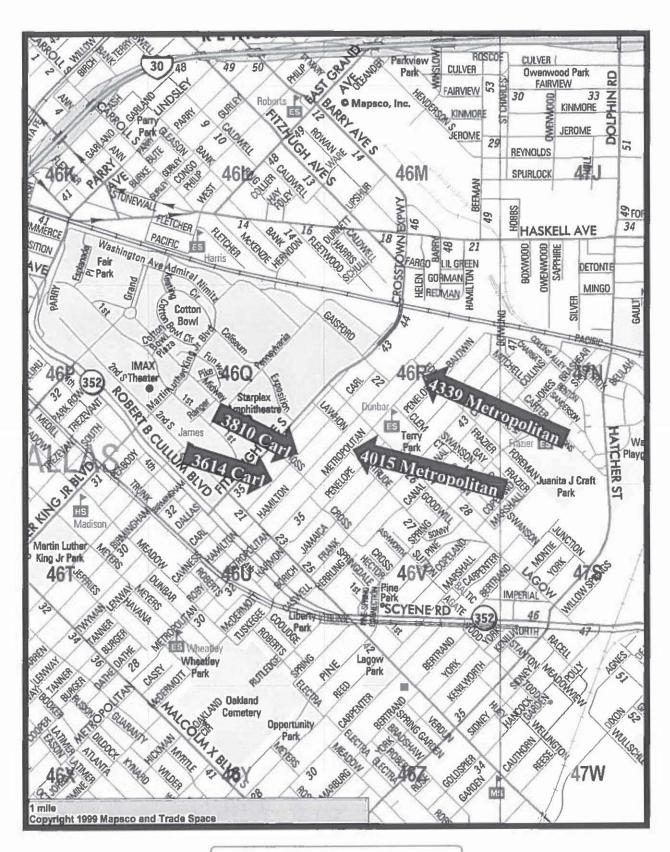
Diane Ragsdale, Managing Director

#### MAP

Attached

### **Tax Foreclosure and Seizure Property Resale**

Parc	cel Incil	Non-Profit		DCAD	Sale	Vac/		
	<u>Address</u>	<u>Organization</u>	Mapsco	<u>Amount</u>	<u>Amount</u>	<u>lmp</u>	Zoning	
1.	4015 Metropolitan	South Dallas Fair Park Innercity Community Development Corporation	46R	\$5,000	\$1,000.00	V	PD-595	7
2.	4339 Metropolitan	South Dallas Fair Park Innercity Community Development Corporation	46R	\$5,000	\$1,000.00	V	PD-595	7
3.	3614 Carl	South Dallas Fair Park Innercity Community Development Corporation	46Q	\$5,000	\$1,000.00	V	PD-595	7
4.	3810 Carl	South Dallas Fair Park Innercity Community Development Corporation	46Q	\$5,000	\$1,000.00	V	PD-595	7



**MAPSCO 46Q & 46R** 

WHEREAS, the City's Land Transfer Program, in accordance with Section 2-26 of the Dallas City Code ("Code") and with Section 253.010 of the Texas Local Government Code, permits the City to sell land, which the City has acquired as a trustee, for itself and the other taxing jurisdictions, from the Sheriff pursuant to the tax foreclosure process, to a qualified non-profit organization for the purpose of providing affordable housing, subject to the consent of the other taxing jurisdictions; and

WHEREAS, property eligible for the HB110 process of the City's Land Transfer Program must be sold by quitclaim deed and include a possibility of reverter and right of re-entry, triggered under certain conditions, including if construction of affordable housing is not completed on the property within three years of the non-profit's receipt of the quitclaim deed; and

**WHEREAS,** the quitclaim deed must also include deed restrictions that ensure the desired development of the property and maintain the affordability of the property as required by the Code; and

WHEREAS, per the Code, the sales price of each property is \$1,000 for up to 7,500 square feet of land plus \$0.133 for each additional square foot of land, which amount is distributed by the City to both the City and the other taxing jurisdictions in accordance with Section 34.06 of the Texas Tax Code, plus an amount equal to the actual fees charged for recording the Sheriff's deed and the quitclaim deed in the real property records; and

**WHEREAS,** prior to the approval of any sale, the Code requires that the City Council hold a public hearing to receive comments on the proposed sale of land and provide certain notices to the public; and

WHEREAS, South Dallas Fair Park Innercity Community Development Corporation (ICDC) submitted a proposal to construct four (4) single-family homes with the homes containing approximately 1,300 to 1,400 square feet on four unimproved HB110 process-eligible, Land Transfer Program properties, identified on Exhibit A, attached hereto and made a part hereof (hereinafter the "property"), for purchase by low to moderate income homebuyers at a proposed sales price of \$95,000 to \$105,000 with construction to begin in June 2017; and

**WHEREAS**, at least ten calendar days prior to the public hearing, a sign indicating the time and place of the public hearing was placed on the property, notification of the public hearing was mailed to property owners within 200 feet of the property, and notice of the public hearing was published in the Dallas Morning News;

NOW, THEREFORE,

BE IT RESOLVED BY THE CITY COUNCIL OF THE CITY OF DALLAS:

**Section 1.** That upon receipt of the requisite monetary consideration from South Dallas Fair Park Innercity Community Development Corporation, (hereinafter the "non-profit organization") and the approval of the governing bodies of the other affected taxing jurisdictions, the City Manager is hereby authorized to execute a quitclaim deed, approved as to form by the City Attorney and attested by the City Secretary, quitclaiming the properties, acquired by the taxing authorities from the Sheriff, to the non-profit organization, subject to the conditions contained in this resolution.

**Section 2.** That the City Manager is hereby authorized to execute instruments, approved as to form by the City Attorney, releasing the City's non-tax liens included in the foreclosure judgment and post-judgment non-tax liens, if any, on the property.

**Section 3.** That the non-profit organization's proposal for the development of affordable housing on the property, described in **Exhibit A**, is hereby approved.

#### **Section 4.** That the quitclaim deed shall contain:

- (a) A copy or summary of the proposal from the non-profit organization for the property and a requirement that the property be developed by the non-profit organization in accordance with the proposal, including the timetable specified in the proposal.
- (b) A possibility of reverter with right of re-entry if the director determines that the non-profit organization:
  - (i) has failed to take possession of the property within ninety calendar days after receiving the quitclaim deed;
  - (ii) has failed to complete construction of affordable housing on the property within three years after receiving the quitclaim deed or by the end of any extended development period approved by the City Council in accordance with Section 2-26.6(c) of the Code;
  - (iii) is not developing the property in compliance with the timetable specified in the non-profit organization's proposal;
  - (iv) is unable to develop the land in compliance with its proposal because a request for a zoning change has been denied;
  - (v) has incurred a lien on the property because of violations of the Code or other City ordinances within three years after receiving the quitclaim deed; and

- (vi) has sold, conveyed, or transferred the property without the consent of the City and the other affected taxing jurisdictions within three years after receiving the quitclaim deed.
- (c) Deed restrictions requiring the purchaser to:
  - (i) restrict the sale and resale of owner-occupied property to low-income individuals or families for five years after the date the deed from the non-profit organization to the initial homebuyer is filed in the real property records of the county in which the property is located;
  - (ii) require the non-profit organization to develop all proposed housing units on the property in accordance with the Code and all applicable City ordinances and state and federal laws within three years after receiving the quitclaim deed or by the end of any extended development period approved by the City Council in accordance with Section 2-26.6(c) of the Code, and to obtain inspections and approval of the housing units by the City before initial occupancy; and
  - (iii) require any low-income individual or family who purchases a housing unit on a property to maintain the housing unit in accordance with the Code and all applicable City ordinances and state and federal laws for a period of five years after the date the deed from the non-profit organization to the initial homebuyer is filed in the real property records of the county in which the property is located.
- (d) An indemnification by the non-profit organization of the City and other affected taxing jurisdictions.
- (e) A statement and acknowledgment that the property is quitclaim deed subject to all redemption rights provided by state law.
- (f) The non-profit organization's representation and agreement that it did not purchase the property on behalf of a "prohibited person" and will not sell or lease the property to a "prohibited person" for five years from the date of the quitclaim deed. A "prohibited person" is any party who was named as a defendant in the legal proceedings where the City obtained a final judgment for delinquent taxes and an order to foreclose its tax lien on the property or person in the judgment or seizure tax warrant, or the Sheriff's deed as the owner of the property, authorized seized and ordered sold for delinquent taxes and any municipal health and safety liens.

- **Section 5.** That the City Manager is authorized to execute instruments, approved as to form by the City Attorney, releasing the City's possibility of reverter with right of re-entry and terminating the deed restrictions to the property upon compliance with all terms and conditions of Section 2-26 of the Code and the quitclaim deed, including the deed restrictions and the proposal.
- **Section 6.** That the non-profit organization shall be responsible for the pro-rata taxes assessed on the property from the date of closing for the remaining part of the then-current calendar year. The property shall be placed back on the tax rolls effective as of the date of execution of the quitclaim deed.
- **Section 7.** That any procedures required by Section 2-24 of the Code that are not required by state law are hereby waived with respect to conveyance of the property.
- **Section 8.** That the monetary consideration received from the non-profit organization shall be distributed pursuant to Section 34.06 of the Texas Tax Code.
- **Section 9.** That any and all proceeds for the City's sale of the property to the non-profit organization be deposited to General Fund 0001, Agency DEV, Balance Sheet Account 0519.
- **Section 10.** That upon receipt of the monetary consideration from the non-profit organization, the Chief Financial Officer is authorized to disburse proceeds of the sale of the property in accordance with Section 34.06 of the Texas Tax Code, and which calculations for disbursement shall be provided by the Director of Sustainable Development and Construction, to the City of Dallas Land Based Receivables, the Dallas County District Clerk and the Dallas County Tax Office from the account specified in Section 9 above.
- **Section 11.** That this resolution shall take effect immediately from and after its passage in accordance with the provisions of the Charter of the City of Dallas, and it is accordingly so resolved.

# EXHIBIT "A"

	I	LAND TRANSFER PROPERTIES	ES	
PARCEL	STREET ADDRESS	QUALIFIED	NUMBER OF	SALE
NUMBER	LEGAL DESCRIPTION	PURCHASER	HOMEOWNER UNITS	AMOUNT
	4015 Metropolitan			
1	Lot 35, Camps Second Avenue Addition	South Dallas Eair Park Innercity Community Develonment Cornoration	1	\$1,000.00
	Block F/1817	boundaries and amounty community bottophism corporation		
	4339 Metropolitan			
2	Lot 27, Camps Alex Addition	South Dallas Fair Park Innercity Community Development Corporation	1	\$1,000.00
	Block G/1822			
	3614 Carl			
33	Lot 11	South Dallas Fair Park Innercity Community Development Cornoration	1	\$1,000.00
	Block 2/1557	1		
	3810 Carl			
4	Lot 3, 50 x 125 Carl 100FR Cross	South Dallas Fair Park Innercity Community Development Corporation	1	\$1,000.00
	Block 0/1813			
TOTAL				\$4,000.00