#### MOBILITY SOLUTIONS, INFRASTRUCTURE & SUSTAINABILITY COMMITTEE

DALLAS CITY COUNCIL COMMITTEE AGENDA

2017 OCT 16 AHII: 59
CITY SECRETARY
DALLAS, TEXAS

MONDAY, OCTOBER 23, 2017 CITY HALL COUNCIL BRIEFING ROOM, 6ES 1500 MARILLA STREET DALLAS, TEXAS 75201 1:00 P.M.-2:30 P.M.

Chair, Councilmember Lee M. Kleinman
Vice Chair, Councilmember Rickey D. Callahan
Councilmember Sandy Greyson
Councilmember Adam Medrano
Councilmember Casey Thomas, II
Councilmember Tennell Atkins

#### Call to Order

1. Approval of October 9, 2017 Minutes

#### **BRIEFINGS**

2. Transportation Equity and Access to Opportunity for Transit-Dependent Population in Dallas

Dr. Shima Hamidi, Director Institute of Urban Studies University of Texas at Arlington

Theresa O'Donnell Chief of Resilience

- 3. INTERAGENCY TRANSPORTATION REPORT (Information Only)
- 4. UPCOMING AGENDA ITEMS

#### October 25, 2017

- A. Agenda Item #2: Authorize a professional services contract with Garver, LLC to provide engineering design services for the Fuel Farm and Paving Project at Dallas Executive Airport – Not to exceed \$524,100 - Financing: Aviation Capital Construction Funds (AVI)
- B. Agenda Item #8: Authorize (1) the receipt and deposit of funds in an amount not to exceed \$23,204 from WWF Operating Company for certain material and labor costs associated with the construction of a new traffic signal at West Kiest Boulevard and South Ledbetter Drive; and (2) an increase in appropriations in an amount not to exceed \$23,204 in the Capital Projects Reimbursement Fund Not to exceed \$23,204 Financing: Capital Projects Reimbursement Funds (TRN)
- C. Agenda Item #28: Authorize a three-year master agreement for salt and magnesium chloride de-icer for the Public Works and Aviation Departments - The Bargain Source in the amount of \$45,948 and Southwest Envirotx Partners, LLC in the amount of \$104,400, lowest responsible bidders of two - Total not to exceed \$150,348 - Financing: Current Funds (\$149,160) and Aviation Current Funds (\$1,188) (AVI, PBW)
- D. Agenda Item #30: Authorize a contract for the reconstruction of street paving, storm drainage, water and wastewater main improvements for Bismark Drive from East Ledbetter Drive to 51st Street MACVAL Associates, LLC, lowest responsible bidder of five Not to exceed \$1,156,281 Financing: 2012 Bond Funds (\$835,201), Water Utilities Capital Improvement Funds (\$292,680) and Water Utilities Capital Construction Funds (\$28,400) (PBW, DWU)

- E. Agenda Item #31: Authorize acquisition from Glenn Ferguson and Jonette Ferguson, of approximately 28,539 square feet of land with a vacant single-family dwelling located in Hunt County for the Lake Tawakoni 144-inch Transmission Pipeline Project Not to exceed \$47,000 (\$44,043, plus closing costs and title expenses not to exceed \$2,957) Financing: Water Utilities Capital Improvement Funds (SDC, DWU)
- F. Agenda Item #32: Authorize acquisition from Johnny Mitchell, of approximately 17,464 square feet of land improved with a manufactured dwelling located in Van Zandt County for the Lake Tawakoni 144-inch Transmission Pipeline Project Not to exceed \$30,500 (\$27,500, plus closing costs and title expenses not to exceed \$3,000) Financing: Water Utilities Capital Improvement Funds (SDC, DWU)
- G. Agenda Item #33: A resolution authorizing the conveyance of a water easement containing approximately 3,922 square feet of land to the City of Forney for the construction, maintenance and use of water facilities across City-owned land located near the intersection of FM Highway 740 and FM Highway 460 Financing: No cost consideration to the City (SDC, DWU)
- H. Agenda Item #34: An ordinance abandoning an access easement to GCG-RICCA JV, LLC, the abutting owner, containing approximately 1,050 square feet of land located near the intersection of Henderson Avenue and Victor Street; and authorizing the quitclaim Revenue: \$10,500, plus the \$20 ordinance publication fee (SDC)
- I. Agenda Item #35: An ordinance abandoning a utility easement to Stephen Todd Weissmueller and Julia M. Weissmueller, the abutting owners, containing approximately 1,875 square feet of land located near the intersection of Joyce Way and Edgemere Road Revenue: \$5,400, plus the \$20 ordinance publication fee (SDC)
- J. Agenda Item #36: An ordinance abandoning a portion of a floodway easement to R. Holt Lunsford and Kaye Dawn Lunsford, the abutting owners, containing approximately 8,878 square feet of land located near the intersection of Meadowood Road and Walnut Hill Lane Revenue: \$5,400, plus the \$20 ordinance publication fee (SDC)
- K. Agenda Item #37: An ordinance abandoning a floodway easement and a floodway maintenance access easement to FWLB SKILLMAN, LP, the abutting owner, containing a total of approximately 51,408 square feet of land located near the intersection of Skillman and Larmanda Streets Revenue: \$5,400, plus the \$20 ordinance publication fee (SDC)
- L. Agenda Item #38: Authorize a Joint Funding Agreement with the United States Geological Survey to continue the operation of stream flow and water quality gauging stations in the Trinity River basin, a pharmaceutical and personal care products water quality study, and a zebra mussel sampling study and reservoir water quality study on each of the reservoirs in Dallas' water supply system from November 1, 2017 through September 30, 2018 Not to exceed \$779,600 Financing: Water Utilities Current Funds (subject to annual appropriations) (DWU)
- M. Agenda Item #39: Authorize a thirty-year Wholesale Treated Water Contract with the City of Coppell to continue providing water services from November 18, 2017 through November 17, 2047 Estimated Annual Revenue: \$3,920,411 (DWU)

Adjourn

Lee M. Kleinman, Chair

Lee M. Kleinmon

Mobility Solutions, Infrastructure and Sustainability Committee

#### **EXECUTIVE SESSION NOTICE**

A closed executive session may be held if the discussion of any of the above agenda items concerns one of the following:

- 1. seeking the advice of its attorney about pending or contemplated litigation, settlement offers, or any matter in which the duty of the attorney to the City Council under the Texas Disciplinary Rules of Professional Conduct of the State Bar of Texas clearly conflicts with the Texas Open Meetings Act. [Tex. Govt. Code §551.071]
- 2. deliberating the purchase, exchange, lease, or value of real property if deliberation in an open meeting would have a detrimental effect on the position of the city in negotiations with a third person. [Tex. Govt. Code §551.072]
- 3. deliberating a negotiated contract for a prospective gift or donation to the city if deliberation in an open meeting would have a detrimental effect on the position of the city in negotiations with a third person. [Tex. Govt. Code §551.073]
- 4. deliberating the appointment, employment, evaluation, reassignment, duties, discipline, or dismissal of a public officer or employee; or to hear a complaint or charge against an officer or employee unless the officer or employee who is the subject of the deliberation or hearing requests a public hearing. [Tex. Govt. Code §551.074]
- 5. deliberating the deployment, or specific occasions for implementation, of security personnel or devices. [Tex. Govt. Code §551.076]
- 6. discussing or deliberating commercial or financial information that the city has received from a business prospect that the city seeks to have locate, stay or expand in or near the city and with which the city is conducting economic development negotiations; or deliberating the offer of a financial or other incentive to a business prospect. [Tex Govt. Code §551.087]
- deliberating security assessments or deployments relating to information resources technology, network security information, or the deployment or specific occasions for implementations of security personnel, critical infrastructure, or security devices. [Tex. Govt. Code §551.089]

#### HANDGUN PROHIBITION NOTICE FOR MEETING OF GOVERNMENTAL ENTITIES

"Pursuant to Section 30.06, Penal Code (trespass by license holder with a concealed handgun), a person licensed under Subchapter H, Chapter 411, Government Code (handgun licensing law), may not enter this property with a concealed handgun."

"De acuerdo con la sección 30.06 del código penal (ingreso sin autorización de un titular de una licencia con una pistola oculta), una persona con licencia según el subcapítulo h, capítulo 411, código del gobierno (ley sobre licencias para portar pistolas), no puede ingresar a esta propiedad con una pistola oculta."

"Pursuant to Section 30.07, Penal Code (trespass by license holder with an openly carried handgun), a person licensed under Subchapter H, Chapter 411, Government Code (handgun licensing law), may not enter this property with a handgun that is carried openly."

"De acuerdo con la sección 30.07 del código penal (ingreso sin autorización de un titular de una licencia con una pistola a la vista), una persona con licencia según el subcapítulo h, capítulo 411, código del gobierno (ley sobre licencias para portar pistolas), no puede ingresar a esta propiedad con una pistola a la vista."

### Mobility Solutions, Infrastructure & Sustainability Committee Meeting Record

The Mobility Solutions, Infrastructure & Sustainability Committee meetings are recorded. Agenda materials are available online at <a href="https://www.dallascityhall.com">www.dallascityhall.com</a>. Recordings may be reviewed/copied by contacting the Mobility Solutions, Infrastructure & Sustainability Committee Coordinator at 214-671-9465.

Meeting Date: October 9, 2017 Convened: 1:04 p.m. Adjourned: 2:39 p.m.

**Committee Members Present:** 

Lee M. Kleinman, Chair Rickey D. Callahan, Vice Chair

Tennell Atkins Sandy Greyson Adam Medrano

Presenters:

Casey Thomas, II

Majed Al-Ghafry, Assistant City Manager Steven Duong, Senior Urban Planner, AECOM Michael Morris, Director of Transportation, NCTCOG Mark Duebner, Director, Aviation

City Staff Present:

Sarah Standifer Robert L. Sims Ashley Eubanks Terry Lowery Shanetta Haynes David Cossum Tanya Brooks Rick Galceran

**Committee Members Absent:** 

B. Adam McGough

Other Council Members Present:

**AGENDA** 

Call to Order (1:04 p.m.)

1. Approval of the September 25, 2017, Meeting Minutes

Presenter(s): Lee M. Kleinman, Chair

Action Taken/Committee Recommendation(s): A motion was made to approve the minutes for the September 25, 2017 Mobility Solutions, Infrastructure & Sustainability Committee meeting.

Motion made by: Tennell Atkins Item passed unanimously: X Item failed unanimously: Motion seconded by: Adam Medrano Item passed on a divided vote: Item failed on a divided vote:

2. Upcoming Agenda Items

Presenter(s): Lee M. Kleinman, Chair

Action Taken/Committee Recommendation(s): Information only

3. Hyperloop Texas

Presenter(s): Steven Duong, Senior Urban Planner, AECOM Action Taken/Committee Recommendation(s): Information only

4. Big Projects in Texas and the Dallas-Fort Worth Region

Presenter(s): Michael Morris, Director of Transportation, NCTCOG

Action Taken/Committee Recommendation(s): A motion was made to draft a letter to the Regional Transportation Council stating the City's support for the big projects presented, as well as formula allocation of funding.

Motion made by: Tennell Atkins Item passed unanimously: X Item failed unanimously:

Motion seconded by: Casey Thomas, II Item passed on a divided vote: Item failed on a divided vote:

#### 5. Dallas Executive Airport Land Use Study 2017

Presenter(s): Mark Duebner, Director, Aviation

Action Taken/Committee Recommendation(s): A motion was made to support the Dallas Executive Airport Land Use Study, as well as additional recommendations included by the Steering Committee, and move the item forward to the full City Council for approval.

Motion made by: Tennell Atkins Item passed unanimously: X Item failed unanimously: Motion seconded by: Casey Thomas, II Item passed on a divided vote: Item failed on a divided vote:

### 6. Dallas Love Field General Aviation Landing Fee

Presenter(s): Mark Duebner, Director, Aviation

Action Taken/Committee Recommendation(s): Information only

Adjourn (2:39 p.m.)

APPROVED BY:

ATTEST:

Lee M. Kleinman, Chair Mobility Solutions, Infrastructure, & Sustainability Committee

Chelsea Monty, Coordinator Mobility Solutions, Infrastructure, & Sustainability Committee

#### Memorandum



DATE October 20, 2017

The Honorable Members of the Mobility Solutions, Infrastructure and Sustainability

Committee: Lee M. Kleinman (Chair), Rickey D. Callahan (Vice-Chair), Sandy

Greyson, Adam Medrano, Casey Thomas, II and Tennell Atkins

Transportation Equity and Access to Opportunity for Transit-Dependent Population in Dallas

On October 23, 2017, the Mobility Solutions, Infrastructure and Sustainability committee will be briefed on Transportation Equity and Access to Opportunity for Transit-Dependent Population in Dallas by Dr. Shima Hamidi from the University of Texas at Arlington and Chief of Resilience Theresa O'Donnell. The briefing materials are attached.

Please contact my office at 214-670-3309 should you have any questions.

Theresa O'Donnell Chief of Resilience

C: Honorable Mayor and Members of the City Council
T.C. Broadnax, City Manager
Larry Casto, City Attorney
Craig D. Kinton, City Auditor
Billerae Johnson, City Secretary (Interim)
Daniel F. Solis, Administrative Judge
Kimberly Bizor Tolbert, Chief of Staff to the City Manager
Maied A. Al-Ghafry, Assistant City Manager

Jo M. (Jody) Puckett, Assistant City Manager (Interim)
Jon Fortune, Assistant City Manager
Joey Zapata, Assistant City Manager
M. Elizabeth Reich, Chief Financial Officer
Nadia Chandler Hardy, Chief of Community Services
Raquel Favela, Chief of Economic Development & Neighborhood Services
Directors and Assistant Directors

# Transportation Equity and Access to Opportunity for Transit-Dependent Population in Dallas

Mobility Solutions, Infrastructure and Sustainability Committee October 23, 2017

Theresa O'Donnell, Chief Resilience Officer City of Dallas

Dr. Shima Hamidi University of Texas at Arlington



### **Presentation Overview**

- Background information on Resilient Dallas
- Transportation Equity Study by Dr. Shima Hamidi, University of Texas at Arlington
- Next Steps and Questions

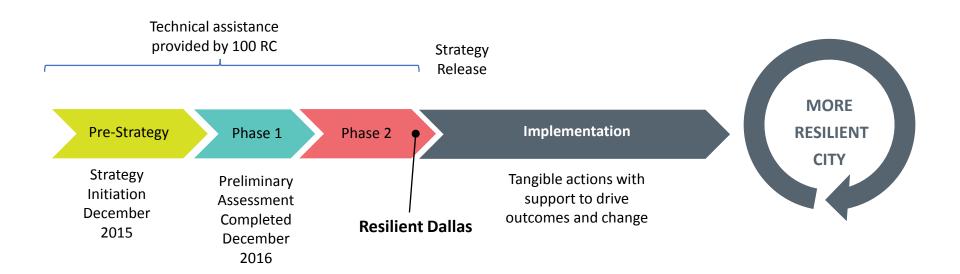


100RC partners with cities around the world to help them become more resilient to the social, economic and physical challenges that are a growing part of the 21st century.



### We are here

The Resilience Strategy is a tactical roadmap that articulates priorities and specific initiatives for implementation

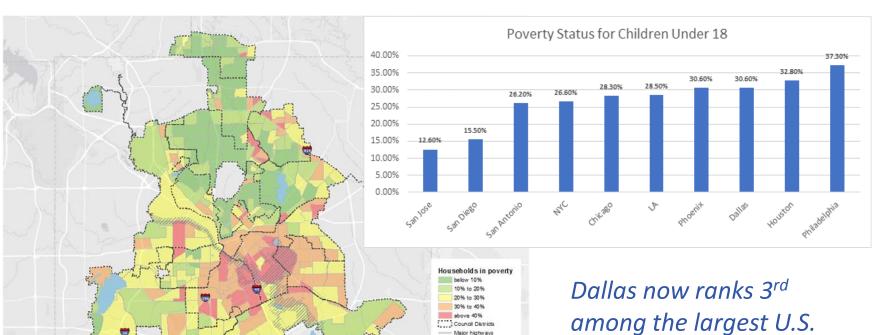


### Reducing the Epidemic of Poverty and Ending the Opportunity Gap



cities for child poverty

status.



ource; U.S. Census Bureau, Census 1990, 2000, 2010; American Community Survey 2015 5-Year Estimates. Map produced by City of Dallas Department of Planning and Urban Design

2015

City of Dallas

### Significant impact of the social and economic stresses on Dallas residents

- Dallas is one of the most segregated cities in the country in terms of race and income.
   Pew Research Center, 2015
- Dallas has the highest level of overall neighborhood-by-neighborhood inequality in the United States.

Urban Institute, 2015

 Dallas has the 3<sup>rd</sup> highest rate of child poverty (30%) of cities in the United States with populations over 1 million. Census Data

### **Building an Equitable Dallas**

Foundational principle of the Resilient Dallas Strategy is building a more Equitable Dallas

- No magic bullet, no single solution
- Solutions must be holistic and comprehensive
- Build from our strengths and leverage partnerships
- Major urban "systems" have been examined in an inter-related and coordinated
  - Economy
  - Housing
  - Transportation

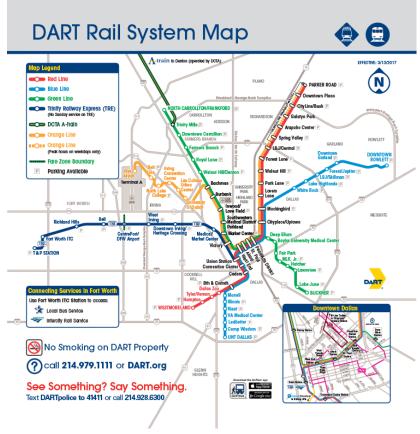
- Healthcare
- Education
- Social Cohesion

### **Four Discovery Areas**

- Harnessing the power of the robust North Central Texas economy to be more inclusive and create economic resilience for Dallas residents
- Exploring opportunities to improve Public Health outcomes and decrease health disparity
- Assessing the conditions in Dallas neighborhoods, and understanding the impacts of climate change on the natural and built environment
- Preparing for a 21st century Urban Mobility by leveraging the region's transportation investment to expand mobility options, and improve transportation equity

### **Transportation Equity**





### **Transportation Equity**

- What is the current state of transportation equity for Dallas residents?
- What projects or policies could Dallas' transit providers implement to provide transit dependent populations with improved access to employment, education, healthcare and basic retail services while also balancing the need to attract new riders?
- Partners University of Texas at Arlington, AECOM, Staff
- Stakeholders UTA, Dallas Area Rapid Transit, North Central Texas Council
  of Governments, Brunk Government Relations Services.
- Deliverables -
- Comprehensive policy analysis and quantitative study of transportation metrics including; transportation affordability, job accessibility by mode, transit coverage, transit quality, and accessibility
- Prioritized list of recommendations to improve bus coverage and accessibility to vulnerable populations and strategies for solving last mile transportation issues

### **Transportation Equity**

Understand how Dallas can leverage transportation investment to strengthen access to economic opportunities and improve the quality of life in low- and moderate-income neighborhoods.





### Transportation Equity and Access to Opportunity in Dallas

#### **Principal Investigator**

Dr. Shima Hamidi, Director of the Institute of Urban Studiers and Director of the Center for Transportation Equity, Decisions and Dollars (CTEDD) at the University of Texas Arlington

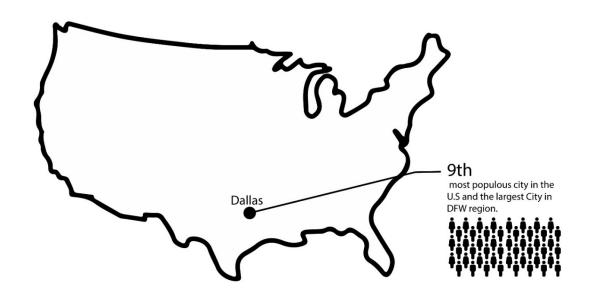








### Transit Ridership for the Top 20 Transit Agencies with Light Rail Transit Services







### Ranks 23 out of 39

large and medium sized transit agencies in the U.S. in terms of bus passenger miles per capita (APTA, 2014).



#### Ranks 15 out of 20

largest transit agencies in terms of light rail average transit trips per mile in the U.S. in terms of bus passenger miles per capita (APTA, 2014).

### Transit Ridership for the Top 20 Transit Agencies with Light Rail Transit Services

	System	Largest city served	Annual Ridership (2016)	System length	Avg. daily boardings per mile (Q4 2016)	Year opened	Stations
1	MBTA light rail:	Boston	69,236,700	26	8,711	1897	74
2	Muni Metro	San Francisco	52,597,300	35.7	4,602	1912	152
3	METRO LRT	Minneapolis-St. Paul	22,963,500	21.8	3,344	2004	37
4	Central Link	Seattle	19,121,621	20.4	3,245	2009	16
5	Hudson-Bergen LRT	Jersey City	15,450,736	17	3,051	2000	24
6	Metro Rail light rail	Los Angeles	65,829,000	88.1	2,403	1990	80
7	METRORail	Houston	18,335,800	23.8	2,378	2004	44
8	San Diego Trolley	San Diego	38,068,600	53.5	2,140	1981	53
9	MAX Light Rail	Portland	40,240,300	60	2,070	1986	97
10	Valley Metro Rail	Phoenix	16,322,800	26.3	1,947	2008	35
11	TRAX (UTA)	Salt Lake City	19,220,300	46.8	1,374	1999	56
12	Denver RTD:	Denver	24,585,000	58.5	1,297	1994	62
13	SEPTA light rail	Philadelphia	25,127,600	68.4	1,199	1906	>100
14	RTA Streetcars	New Orleans	8,084,400	22.3	1,117	1835	
15	DART	Dallas	29,619,500 Rank = 6/20	94 Rank =1/20	1,091 Rank = 15/20	1996	64
16	MetroLink	St. Louis	15,343,900	46	996	1993	37
17	Sacramento RT LRT	Sacramento	12,286,600	42.9	963	1987	53
18	The T: Pittsburgh LRT	Pittsburgh	7,783,100	26.2	814	1984	53
19	Santa Clara VTA LRT	San Jose	9,931,100	42.2	709	1987	62
20	Baltimore Light Rail	Baltimore	6,888,500	33	691	1992	33

### **Affordability**

Is transportation affordable in Dallas? How much do Dallas residents pay for transportation? Are DART transit fares affordable for transit dependent populations?

### Coverage

How much of the Dallas population is covered by transit? Is it equitable?

### **Frequency**

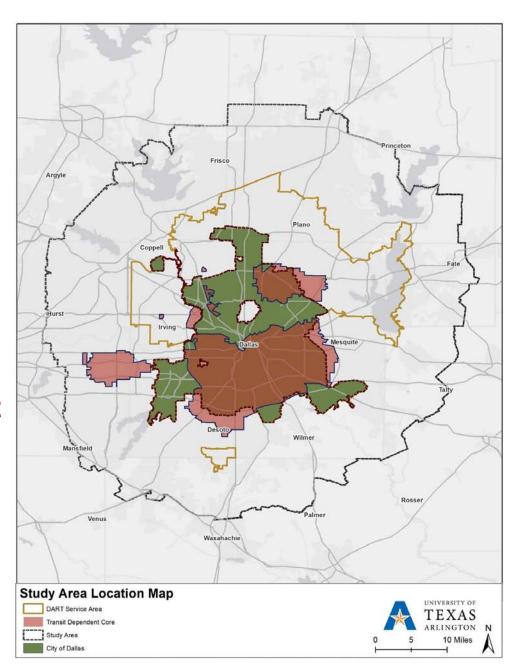
How much of the Dallas population has access to quality transit? Is it equitable?

### Accessibility

How many jobs could Dallas residents reach by transit versus driving?

### **Study Area**

- City of Dallas
- DART service area
- The extended suburban area
- Transit Dependent Core

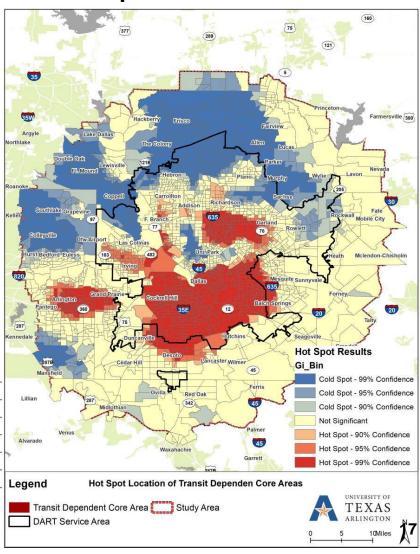


### Who is Transit Dependent?

- Minority groups
- Senior population
- Low-income groups
- People with disabilities and without a license to drive.

black	% of African American population	ACS 2014 - 5 Year Estimates
hisp	% of Hispanic population	ACS 2014 - 5 Year Estimates
senior	% of senior population (age over 65 years)	ACS 2014 - 5 Year Estimates
noveh	% of households without car	ACS 2014 - 5 Year Estimates
poverty	% of population below poverty level	ACS 2014 - 5 Year Estimates
lowrk	% of low wage workers	LEHD 2014

### Hot Spot Transit Dependent Locations



### **Component 1: Transit Affordability**

Is Transportation Affordable in Dallas?

### What Percentage of Income Do Dallas Residents Pay for Transportation?

Affordability Threshold


Dallas residents pay (in average)

Dart Service Area (in average)

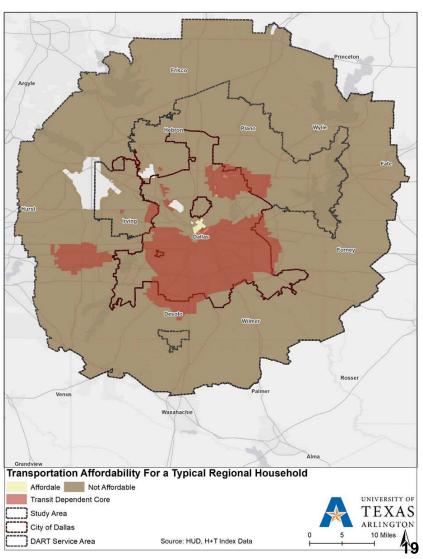
### Transportation is unaffordable to:



97.44% of population in Dallas



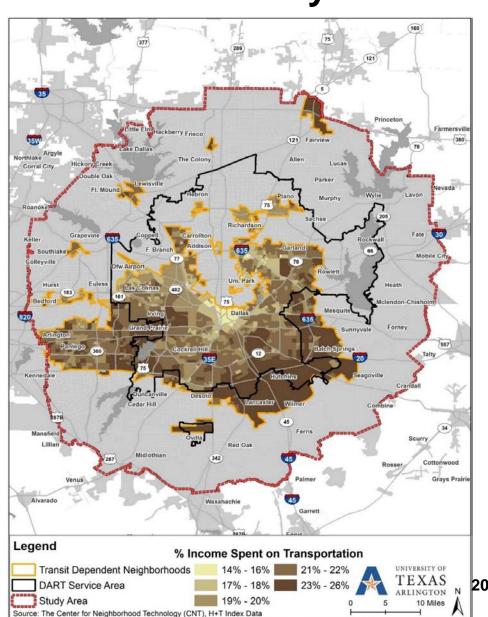
99.10% of of population in Transit Dependent Core



### **Disparities In Transportation Affordability**

Transportation Costs range from 14% to 26% of household income.

More than 73% of Section 8 Multifamily Affordable Housing properties in Dallas are unaffordable with regards to transportation costs.



### **Are DART Transit Fares Affordable for Transit Dependent Populations?**

- DART fare options are relatively affordable.
- Still, according to our case study analysis, there are more aggressive policies that could be adopted by DART to provide affordability for target groups of the population who need it the most.
- It is likely that fare affordability may not be a key contributor to the relatively low transit ridership rate in Dallas.

		Day	Pass	7 Day	Month	Annual	
	Fare Option	cost per pass	% of annual income	7 Day Pass	cost per pass	% of annual income	Pass
Dallas DART	Local	\$5	10.3%	\$25	\$80	5.4%	\$800
7	Regional	\$10	20.7%	\$50	\$160	10.9%	\$1,600
	Reduced*	\$2.5	5.2%	-	\$40	2.7%	
LA Metro	Local	\$5	11.8%	\$25	\$100	5.5%	-
	Reduced*	\$2.5		-	\$40		
New York City	Local	\$5.5	8.7%	\$32	\$121	6.5%	-
MTA	Reduced*	\$2.75		\$16	\$60		-
Chicago CTA	Local	\$10	19.2%	\$28	\$100	6.3%	-
	Reduced*	FREE		FREE	FREE		
Houston Metro	Local	\$3	13.2%	_	-		-
	Reduced*	-		-	-		
Phoenix Valley	Local	\$4	8.9%	\$20	\$64	3.3%	-
Metro	Regional	\$5.2	11.7%	-	-		-
	Reduced*	\$2		\$10	\$32		
San Diego MTS	Local	\$5	8.3%	\$22	\$72	2.3%	-
	Regional	\$12	20.0%	-	\$100	3.2%	-
'	Reduced*	-		-	\$18-36		
San Jose	Local	\$6	7.6%	_	\$70		\$770
	Regional	\$12	15.2%	_	\$140	1.7%	-
	Reduced*	\$2.5-5		-	\$25-45	3.5%	\$275-495

### **Component 2: Transit Coverage**

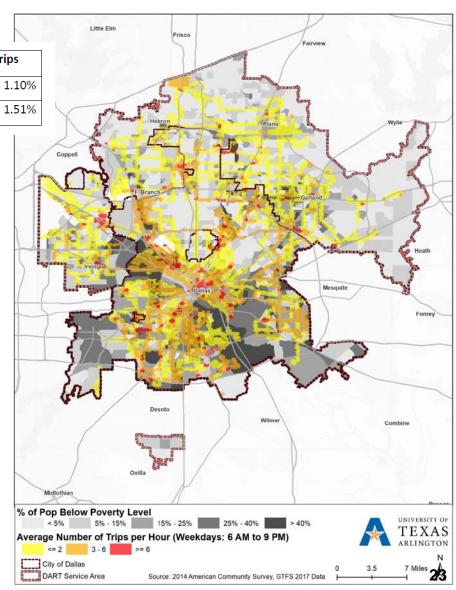
How Much of the Dallas Population Is Covered By Transit?

Is It Equitable?

### **Spatial Distribution of Transit Coverage**

	0 trips	>2 trips	3-6 trips	<6 trips
City of Dallas	36.83%	36.24%	25.83%	1.10%
Transit Dependent Core	32.34%	35.05%	31.11%	1.51%

- About a third of residents in Dallas and the transit dependent core do not have walking access (0.25 mile for bus and 0.5 mile for rail) to a transit station.
- Walking Access to the transit station does not guarantee walkability
- Physical distance to transit stations could be a major barrier of transit use for a third of the population.



### **Component 3: Transit Frequency**

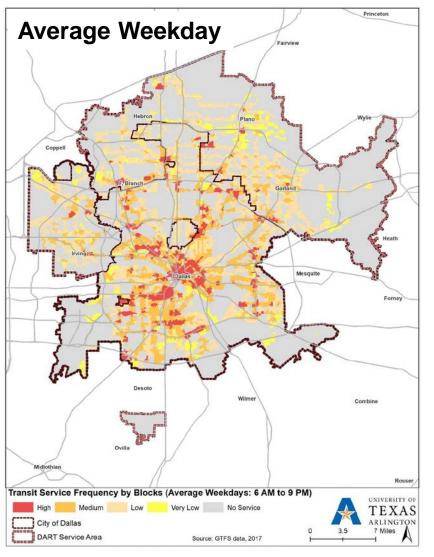
How Much of the Dallas Population Has Access to Quality Transit?

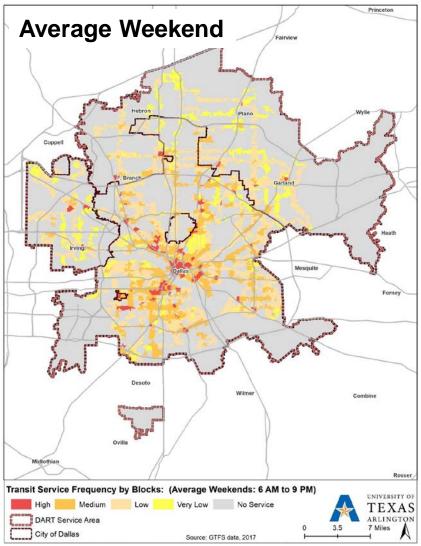
Is It Equitable?

# We Computed the Average Transit Frequency for 6 Time Frames for All Census Blocks in the Study Area As Shown Below:

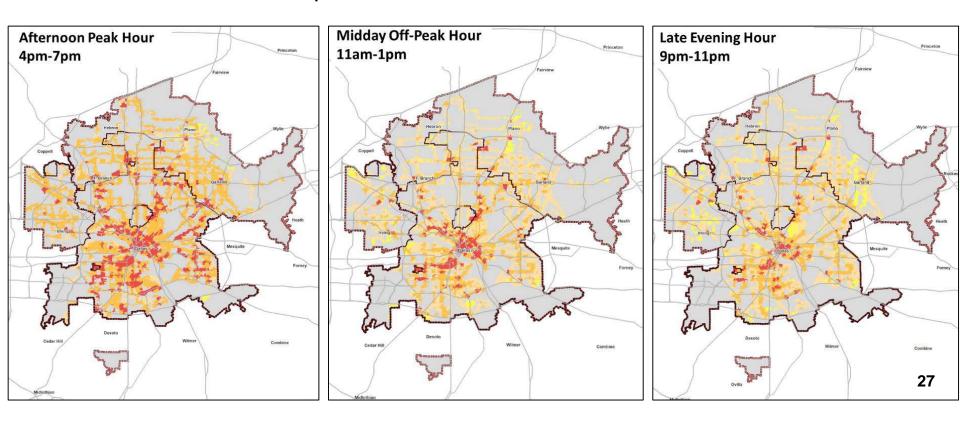
- Weekday morning peak hour: 6 am 9 am
- Weekday afternoon peak hour: 4 pm − 7 pm
- Weekday off-peak hour: 11am 1 pm
- Weekday evening and night hour: 9 pm 11 pm
- Average weekday: 6 am 9 pm
- Average weekend: 6 am 9 pm

Transit Frequency	Average H	leadway
High	More than 10 Services per Hour	Less than 6 min
Medium	4 - 10 Services per Hour	From 6 min to 15 min
Low	Less than 2-4 Services per Hour	More than 15 min-30
Very low	Less than 2 Services per Hour	More than 30 min
Transit deserts	No Service	No operation





- All maps show similar spatial patterns of frequency distribution.
- Except for a few places, residents in a significant part of the transit dependent core have to wait for more than 15 minutes for transit.
- The frequency of transit service in late hours (9pm 11pm) decreases considerably. The same applies to off-peak early morning service frequency (4am - 6am).
- This is a challenge for low-income and transit dependent populations who don't work a 9am - 5pm schedule.



With respect to access to high quality transit, one of the challenges is the transition from peak to off-peak hours, particularly in the late evening hours.

### **Peak hours**

On average, 18% and 22% of the population in Dallas have access to high
frequency transit during the morning and afternoon peak hours, respectively.
Another 40% and 42% have access to medium frequency service (6-10 min.
waiting time) during the morning and afternoon peak hours, respectively.

### Off-peak hours

However, when transitioning to off-peak hours, only 9% of the Dallas population has access to high frequency (less than 6 min. waiting time) transit and only 26% has access to medium quality (6-15 min. waiting time).

### Late evening hours

 This is even worse for late evening trips when more than half of the population in Dallas has to wait 30+ minutes for transit or has no transit service at all.

## Transit Frequency (as % of Population in Each Category) for Weekday Versus Weekend by Council District in Dallas

		Avera	ge we	ekday	Average weekend							
Transit Frequency	High	Medium	Low	Very Low	Transit Desert	High	Medium	Low	Very Low	Transit Desert		
Council District 1	33	37	17	1	12	15	48	12	12	12		
Council District 2	17	38	34	2	9	7	30	27	27	9		
Council District 3	3	23	17	13	44	0	11	13	18	58		
Council District 4	14	46	20	6	14	1	37	16	28	17		
Council District 5	8	29	31	4	28	1	21	13	37	28		
Council District 6	18	29	23	7	24	1	22	11	39	27		
Council District 7	14	38	15	5	27	3	29	11	28	29		
Council District 8	4	20	20	8	48	0	15	8	22	54		
Council District 9	3	24	33	1	39	0	18	32	11	39		
Council District 10	14	29	21	8	29	1	22	19	26	32		
Council District 11	3	22	40	10	25	0	20	15	39	27		
Council District 12	4	6	30	4	56	0	4	2	30	63		
Council District 13	6	27	21	2	44	2	23	10	17	47		
Council District 14	32	32	30	2	4	12	43	25	16	4		

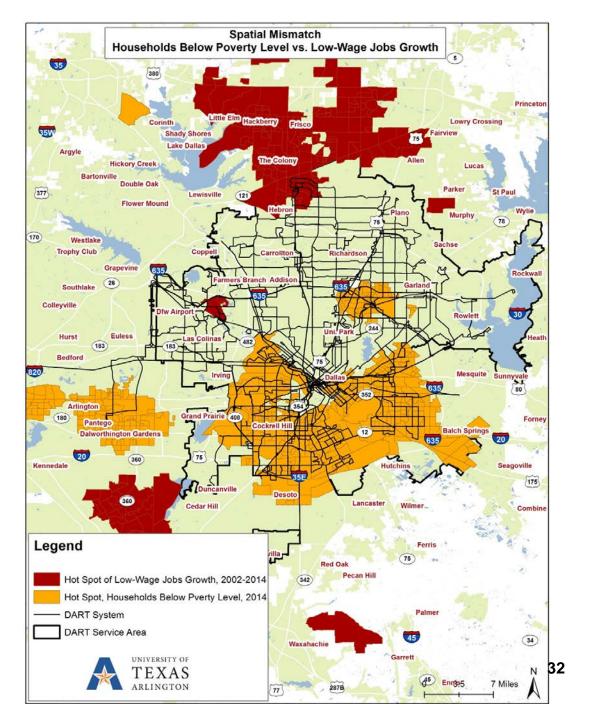
# Transit Frequency (as % of Population in Each Category) for Four Different Time Frames of a Typical Weekday by Council District in Dallas

		6a	m - 9a	am		11am - 1pm					4pm - 7pm					9pm - <b>11</b> pm				
Transit Frequency	High	Medium	Low	Very Low	Transit Desert	High	Medium	Low	Very Low	Transit Desert	High	Medium	Low	Very Low	Transit Desert	High	Medium	Low	Very Low	Transit Desert
Council District 1	42	44	1	0	12	29	38	9	12	12	45	41	1	1	12	17	45	4	21	12
Council District 2	28	48	13	2	9	15	29	27	20	9	28	60	1	2	9	10	28	12	41	9
Council District 3	7	28	10	11	44	1	25	6	14	54	13	28	5	10	44	0	20	9	17	54
Council District 4	24	49	7	5	15	7	39	25	13	16	25	50	6	5	14	6	43	16	19	16
Council District 5	16	39	13	4	28	1	24	10	37	28	19	44	6	4	28	1	24	10	37	28
Council District 6	21	40	8	6	24	11	25	16	23	25	21	43	4	7	25	9	17	24	19	31
Council District 7	20	44	5	5	27	10	32	6	24	28	24	42	2	5	27	4	31	1	36	28
Council District 8	7	28	9	8	48	1	14	11	23	51	13	28	4	7	48	0	13	7	24	55
Council District 9	7	46	7	1	39	1	22	20	18	39	16	43	1	1	39	0	22	7	33	39
Council District 10	17	47	1	6	29	8	33	6	22	31	19	45	1	6	29	1	28	3	37	31
Council District 11	5	44	16	10	25	1	20	11	42	25	11	52	1	10	25	0	24	1	49	25
Council District 12	4	33	4	3	56	4	4	2	34	56	6	34	2	3	56	4	4	2	34	56
Council District 13	21	26	7	2	44	3	27	14	13	44	21	32	1	2	44	2	25	13	16	44
Council District 14	32	47	14	2	4	34	29	15	18	4	45	48	0	2	4	11	43	9	<b>2</b> 9	8

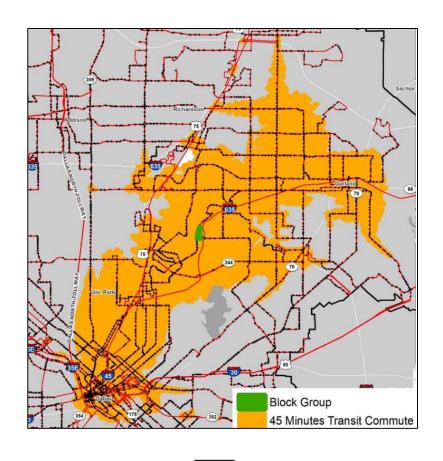
## **Component 4: Transit & Job Accessibility**

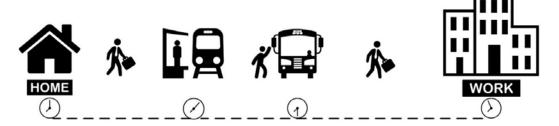
How Many Jobs Could Dallas Residents Reach By Transit versus Driving?

# Hot Spot Analysis of Low Wage Jobs and Low Income Population



To measure job accessibility by transit, we developed a unique multimodal transit network that measures door-to-door travel time for block groups in the study area.

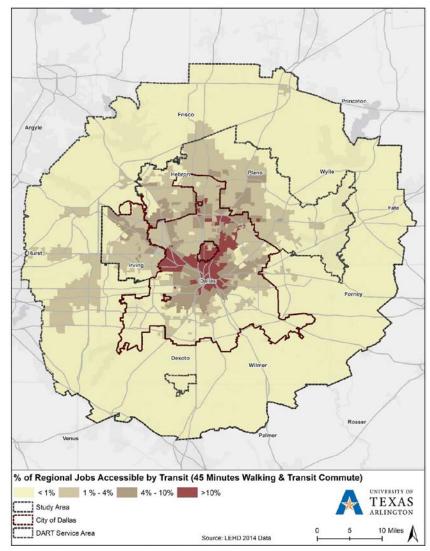




## **Job Accessibility by Transit**

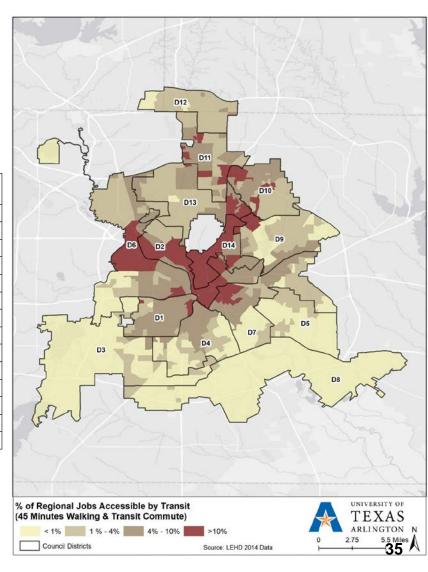
	access to less	access to 1-4%	access to 4-10%	access to more
	than 1% of	of jobs	of jobs	than 10% of
	jobs			jobs
DART Service Area	37.06%	33.41%	20.31%	9.22%
City of Dallas	30.41%	24.61%	29.64%	15.34%
Transit Dependent Core	41.57%	23.83%	26.95%	7.66%

More than 65% of residents living in the transit dependent core have access to less than 4% of regional jobs by a 45-minute transit (and walking) commute time



## **Job Accessibility by Transit by Council District**

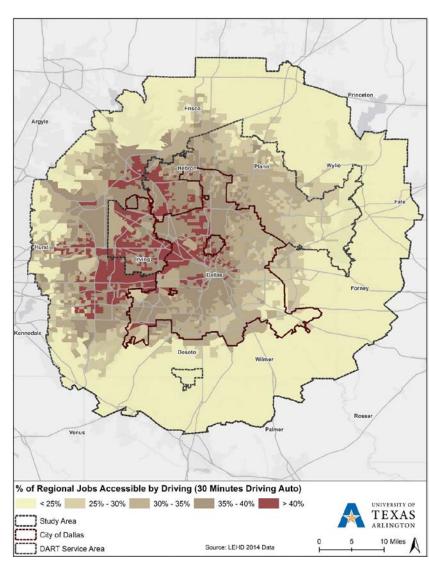
Council District	access to less	access to 1-4%	access to 4-	access to more
Council District	than 1% of jobs	of jobs	10% of jobs	than 10% of jobs
Council District 11	0%	52%	40%	8%
Council District 14	1%	1%	43%	55%
Council District 10	2%	46%	42%	9%
Council District 2	4%	12%	48%	35%
Council District 13	8%	42%	39%	11%
Council District 1	13%	12%	68%	6%
Council District 6	29%	29%	39%	3%
Council District 7	32%	15%	51%	2%
Council District 9	36%	30%	32%	3%
Council District 4	38%	26%	34%	3%
Council District 12	41%	52%	7%	0%
Council District 5	72%	24%	4%	0%
Council District 3	80%	14%	6%	0%
Council District 8	92%	8%	0%	0%

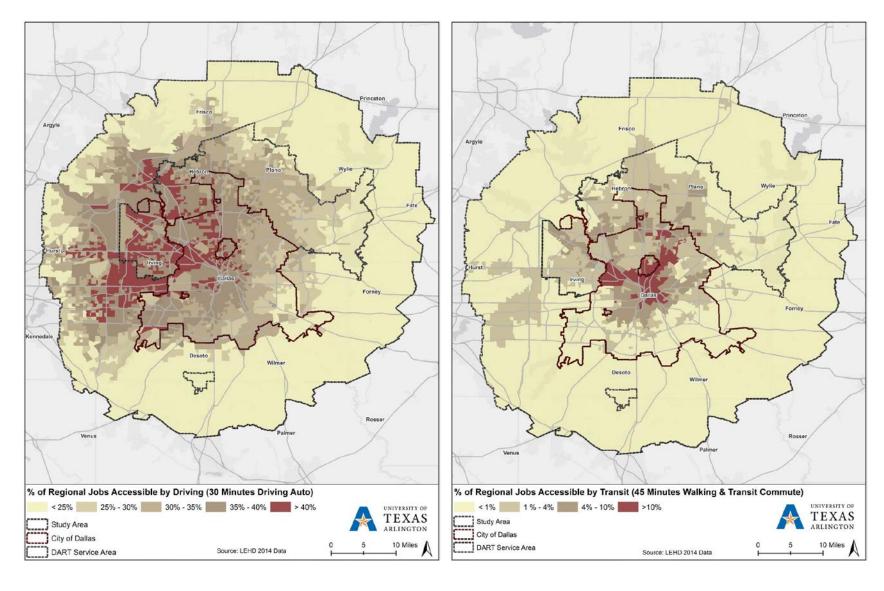


### **Job Accessibility by Driving**

	access to less than 25% of jobs	access to 25-30% of jobs	access to 30-35% of jobs	access to 35-40% of jobs	access to more than 40% of jobs
DART Service Area	7.72%	16.70%	30.44%	33.17%	11.97%
City of Dallas	6.01%	11.53%	31.36%	40.86%	10.23%
Transit Dependent Core	7.68%	17.36%	35.24%	31.18%	8.55%

- On average, 34% of jobs can be reached in 30 minutes of driving for Dallas residents.
- When categorizing jobs by income, we found no significant difference between access to jobs from different income categories (ranging from 34%-35%).



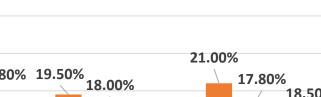


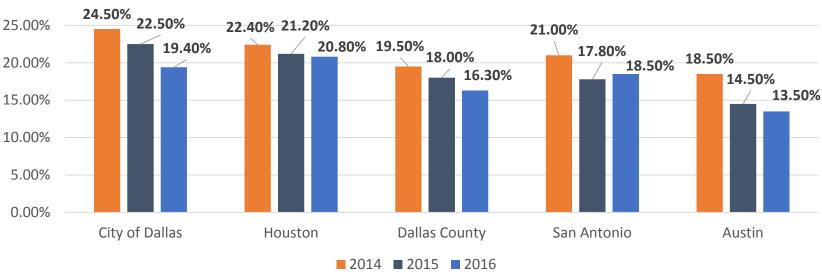
#### The Outcomes:

30.00%

Since 2000, the poverty rate in the City of Dallas has increased approximately 22% while the City's total population only increased by about 9.7%.

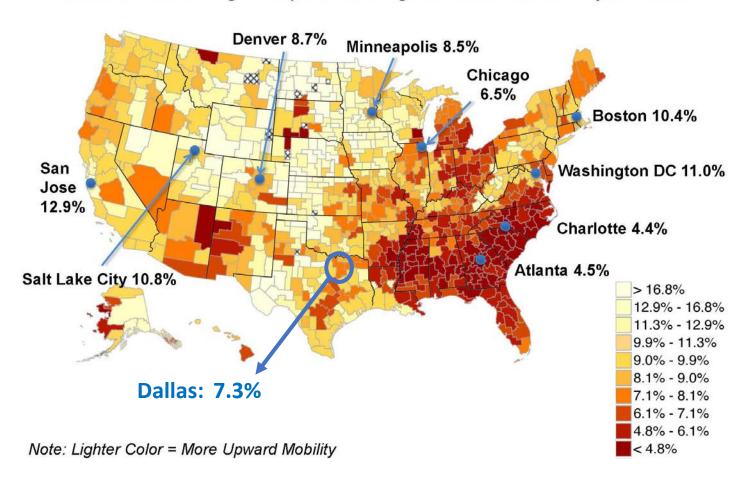
**Poverty Rates** 





#### The Geography of Upward Mobility in the United States

Chances of Reaching the Top Fifth Starting from the Bottom Fifth by Metro Area



## UTA Recommendations to the City of Dallas

- In-depth analysis of transportation needs and demands by communities in Dallas
- Innovative shared mobility options
- Land-use & transportation policy analysis
- Long-range Dallas mobility plan

## **Transportation Equity**

Ideas for preliminary recommendations were presented to HSN Committee on October 16, 2017. Staff will use today's committee input and work with our partners to finalize our policy recommendations.

#### **DART**

- More efficiency out of system
- Improved frequency and timing for off-peak workers
- Last mile/first mile solutions
- Mobility on demand pilots
- Transit amenities and facilities condition
- Contracting with non-member cities for Dallas residents to access jobs

#### **Dallas**

- Transportation/Mobility Strategy
- Consider transit when granting Economic Development and Housing projects and programs
- Infrastructure investments that support transit (sidewalks)
- Utilize TIF/PIDs to encourage employment center shuttles for first mile/last mile solutions

## **Next Steps and Questions**

 Present final recommendations to the City Council Committee on Human and Social Needs.

## Transportation Equity and Access to Opportunity for Transit-Dependent Population in Dallas

Mobility Solutions, Infrastructure and Sustainability Committee October 23, 2017

Theresa O'Donnell, Chief Resilience Officer City of Dallas

Dr. Shima Hamidi University of Texas at Arlington



## Interagency Transportation Report RTC / TxDOT / NTTA / DART / DRMC / DFW Airport / HSR October 2017

#### Regional Transportation Council (RTC)

Mobility 2045 Workshop. The RTC held a workshop to update members on the status of the comprehensive Metropolitan Transportation Plan (MTP) update, called Mobility 2045. NCTCOG staff is expected to brief the RTC monthly as they move toward release of the final recommendations in April 2018, and final approval by the RTC in June 2018. The USDOT is expected to confirm that the plan satisfies air quality conformity requirements by November 2018 so that regional transportation projects can continue to be constructed.

Update on the Next "Big Projects" in Texas and the Dallas-Fort Worth Region. The RTC approved three policy statements at its October meeting regarding the Texas Transportation Commission's (TTC) initiative to fund several big urban projects in Texas. The policy statements endorsed three projects in the DFW Region: (1) IH 635 LBJ East from US 75 to and including the IH 30 interchange, (2) Dallas CBD Highways including SH 183, IH 35E, IH 30, IH 45, and US 175, and (3) IH 20 "Y" Connection including IH 820 and US 287. All three statements affirmed support for formula allocation of transportation funds from the TTC to urban areas. The Dallas CBD Highways project is a response to the City of Dallas decision to reject the Trinity Parkway project, and will require that the City of Dallas, TxDOT and NCTCOG work cooperatively to develop an acceptable design for this project and build community consensus. An additional element was suggested by Sandy Greyson, and included in Lee Kleinman's motion to approve the item to the effect that the Dallas CBD Highways project would be developed within the existing highway alignments with minimal additional right-of-way acquisition. The TTC is expected to act on this initiative before the end of the year.

Funding Approved for Transit Programs Supporting Low-Income, Seniors and Disabled. The RTC approved funding for two Federal Transit Administration (FTA) programs: Enhanced Mobility of Seniors and Individuals with Disabilities Program (§5310) and Job Access/Reverse Commute Program (§5307). Approved projects included \$418,184 in federal funds for the City of Dallas' Senior Medical Transportation Program, and a total of \$390,045 in federal funds for two Workforce Solutions of Greater Dallas projects supporting access to Inland Port jobs from Southern Dallas.

CMAQ and STBG Funding Approved to Support Local Bond Programs. The RTC approved a package of funding partnerships with cities planning near-term bond programs. The idea behind the program is to help local agencies stretch their bond funds by matching local dollars with federal funds, and to help local agencies "sell" their bond programs to the public by showing that the bonds will leverage outside transportation funds. The RTC action authorized up to \$46.6 million in support of seven Dallas bond projects – this is in addition to the \$40 million that has already been pledged for the Southern Gateway pedestrian plaza.

New Technology for HOV Verification. The RTC was briefed on a pilot program to test a new technology that can be used to verify the number of passengers in a high-occupant vehicle to determine that the vehicle is eligible for the 50% HOV-discount on toll-managed lanes. The system, supplied by CARMA Technology, utilizes a smart phone app and an in-car beacon to verify that there are at least two passengers. The goal of the program is to simplify the process for the HOV user and to substantially reduce the enforcement cost for the public.

#### Texas Department of Transportation (TxDOT)

New Texas Transportation Commission Chairman. Governor Greg Abbott named J. Bruce Bugg, Jr. as Chair of the Texas Transportation Commission (TTC) on September 19th. Mr. Bugg was originally appointed to a six-year term in February 2015. He represents San Antonio on the Commission and recently spearheaded the Commission's "Clear Lanes" program to fund urban projects that provide congestion relief. Mr. Bugg replaces Mr. Tryon Lewis from Odessa as Chair of the Commission. This appears to signal a shift toward a more urban focus at the TTC which is supported by their "Big Projects" initiative.

Mr. Vic Vandergriff represents the DFW area on the Commission and was appointed by former Governor Perry in April 2013. His six-year term will end in April 2019.

Commission Schedules Workshop on "Big Projects" in Texas. The TTC will have a workshop on October 25th concerning their Unified Transportation Plan (UTP) update and development of a funding plan for the next big urban projects in the state. The IH 635 LBJ East and Dallas CBD Highways projects will be a part of this discussion. The DRMC is encouraging members to attend the meeting.

#### North Texas Tollway Authority (NTTA)

Ramp Improvements on Dallas North Tollway (DNT). In addition to the median replacement and resurfacing project that is currently underway on the DNT between LBJ Freeway and downtown, the NTTA will undertake a six-month ramp rehabilitation project in early 2018. The scope of the project includes full-depth concrete pavement repairs, curb and drainage structure repairs, pavement crack sealing, and pavement markings at select locations along six ramps: Oak Lawn Ave. (northbound entrance ramp), Lemmon Ave. (southbound entrance ramp), Lovers Lane (northbound exit ramp), Northwest Hwy. (northbound exit ramp), Walnut Hill Lane (southbound entrance ramp), Royal Lane (southbound entrance ramp).

#### Dallas Area Rapid Transit (DART)

<u>DART Board Elects New Officers</u>. On October 3rd, the DART Board elected new officers for the 2017-18 fiscal year. Sue Bauman (Dallas) was elected as Chair; Paul Wageman (Plano), Vice Chair; Michele Wong Krause (Dallas), Secretary; and Jonathan Kelly (Garland) Assistant Secretary. Gary Slagel (Richardson, Addison, Highland Park, and University Park) had served in the Secretary position this past year would normally have been expected to move into the Vice Chair role, but was successfully challenged by Mr. Wageman. This action continues the agency's practice of alternating the Chair position between a City of Dallas representative and a suburban representative each year.

<u>Board Approves D-Link Shuttle Service Funding Agreement</u>. The DART Board approved a one-year funding agreement with the City of Dallas and Downtown Dallas, Inc. (DDI) to continue the D-Link service when the current agreement expires on November 20th. DART will contribute \$494,576 or 46% of the total cost of the service under the new agreement.

Planning Committee Briefed on Cotton Belt Stations and Grade Separations. The Board's Planning Committee was briefed on the potential locations of stations, and the status of the street crossing grade-separation analysis. The Board will be asked on October 24th to call a public hearing in February 2018 to cover the environmental findings, alignment, grade separations, stations, and other facilities.

Operations, Safety, and Security Committee Briefed on 2018 Security Goal – Plans and Strategies. The Board's Operations, Safety, and Security Committee received a comprehensive briefing on security strategies that included physical/facility initiatives, service plan modifications, DART police operations, and marketing plans. The Board's questions exceeded the time available for this briefing and they asked that it be brought back for further discussion.

Board Briefing on Provision of Services Outside the DART Service Area. The DART Committee-of-the-Whole (COTW) was recently briefed on Policy III.07 which allows DART to provide transit services outside its member city service area, but requires that municipalities develop a transit system plan and a plan for DART membership within 36 months. This policy has been a topic of discussion at the DART Board for several years. Given the number of new members on the DART Board, they asked staff to schedule additional time for discussion of the policy.

#### Dallas Regional Mobility Coalition (DRMC)

The DRMC Executive Committee met on Friday, October 6th. DRMC staff provided a short legislative update followed by agency reports from the RTC, TxDOT, NTTA, DART, and the DCTA. Staff summarized several changes to Governor Abbott's staff and commented that the changes indicated that he was strengthening his team to provide stronger legislative coordination and communication. The upcoming TTC workshop on "Big Projects" was discussed, as well as the need to continue the push for formula allocation of state and federal highway funding.

#### <u>Dallas-Fort Worth International Airport (DFW Airport)</u>

<u>Board Approves New US Post Office</u>. At their October meeting, the DFW Board of Directors approved a new lease with the United States Postal Service (USPS) to construct and operate a Post Office at the Southgate Development, near the Airport's Administrative Headquarters. This new lease would relocate the airport's current post office, situated on the southwest side of the airport. This relocation would allow DFW Airport to keep its unique address and zip code (DFW Airport, TX 75261) and will provide a better customer experience with up-to-date facilities for tenants, the public and travelers.

#### **AGENDA ITEM #2**

STRATEGIC Mobility Solutions, Infrastructure, and Sustainability

PRIORITY:

AGENDA DATE: October 25, 2017

COUNCIL DISTRICT(S): 3

**DEPARTMENT:** Aviation

CMO: Jody Puckett, 670-3390

MAPSCO: 63P Q

#### **SUBJECT**

Authorize a professional services contract with Garver, LLC to provide engineering design services for the Fuel Farm and Paving Project at Dallas Executive Airport - Not to exceed \$524,100 - Financing: Aviation Capital Construction Funds

#### **BACKGROUND**

On April 18, 2016, six firms were short-listed from the Request For Qualifications for professional services for the Dallas Airport System Fuel Farm Development Projects. The firms selected to receive a Request For Proposal were Design Consulting Group, Inc., Exp U.S. Services Inc., Freese and Nichols, Inc., Garver, LLC, Huitt-Zollars, Inc. and Jacobs Engineering Group, Inc. On May 3, 2016, proposals were received from three of the six firms. The firms selected to interview were Exp U.S. Services Inc., Huitt-Zollars, Inc. and Garver, LLC. On June 3, 2016, the selection committee determined the most qualified firm was Garver, LLC.

This action will authorize a professional services contract with Garver, LLC to provide engineering design services for the Fuel Farm and Paving Project at Dallas Executive Airport. The project includes the expansion of the current fuel farm and spill protection improvements, which will allow the Dallas Executive Airport to expand its fueling program. This project will also include design improvements to the existing taxiway and apron pavement system.

#### **ESTIMATED SCHEDULE OF PROJECT**

Begin Design
Complete Design
Begin Construction
Complete Construction
February 2019

#### PRIOR ACTION/REVIEW (COUNCIL, BOARDS, COMMISSIONS)

Information about this item will be provided to the Mobility Solutions, Infrastructure & Sustainability Committee on October 23, 2017.

#### **FISCAL INFORMATION**

Aviation Capital Construction Funds - \$524,100

Design (this action) \$ 524,100 Construction (estimate) \$ 5,000,000

Total Contract Cost \$5,524,100

#### **M/WBE INFORMATION**

See attached.

#### <u>OWNER</u>

#### Garver, LLC

Daniel H. Williams, President Brock E. Hoskins, Senior Vice President Herbert J. Parker, Senior Vice President

#### MAP

Attached

#### **BUSINESS INCLUSION AND DEVELOPMENT PLAN SUMMARY**

PROJECT: Authorize a professional services contract with Garver, LLC to provide engineering design services for the Fuel Farm and Paving Project at Dallas Executive Airport - Not to exceed \$524,100 - Financing: Aviation Capital Construction Funds

Garver, LLC is a local, non-minority firm, has signed the "Business Inclusion & Development" documentation, and proposes to use the following sub-contractors.

PROJECT CATEGORY: Professional Services

#### LOCAL/NON-LOCAL CONTRACT SUMMARY

	<u>Amount</u>	<u>Percent</u>
Total local contracts	\$477,525.00	91.11%
Total non-local contracts	\$46,575.00	8.89%
TOTAL CONTRACT	\$524,100.00	100.00%

#### LOCAL/NON-LOCAL M/WBE PARTICIPATION

#### **Local Contractors / Sub-Contractors**

<u>Local</u>	<u>Certification</u>	<u>Amount</u>	<u>Percent</u>
EJES, Inc.	BMDB53984Y1017	\$76,355.88	15.99%
STL Engineers	HFDB34765Y0818	\$39,530.00	8.28%
Arredondo, Zepeda & Brunz, LLC	HMDB92987Y0618	\$46,450.00	9.73%
Total Minority - Local		\$162,335.88	34.00%

#### Non-Local Contractors / Sub-Contractors

None

#### TOTAL M/WBE CONTRACT PARTICIPATION

	<u>Local</u>	<u>Percent</u>	Local & Non-Local	<u>Percent</u>
African American	\$76,355.88	15.99%	\$76,355.88	14.57%
Hispanic American	\$85,980.00	18.01%	\$85,980.00	16.41%
Asian American	\$0.00	0.00%	\$0.00	0.00%
Native American	\$0.00	0.00%	\$0.00	0.00%
WBE	\$0.00	0.00%	\$0.00	0.00%
Total	\$162.335.88	34.00%	\$162.335.88	30.97%



**WHEREAS**, the Department of Aviation has a need for engineering design services for the Fuel Farm and Paving Project at Dallas Executive Airport; and

WHEREAS, the Department of Aviation needs to expand the current fuel farm and spill protection area to allow the Dallas Executive Airport to expand its fueling program and improve the existing taxiway and apron pavement system; and

**WHEREAS,** Garver, LLC was selected as the most qualified proposer of three as a result of a qualifications based selection process in accordance with City of Dallas procurement guidelines; and

**WHEREAS,** it is now desirable to authorize a professional services contract with Garver, LLC to provide engineering design services for the Fuel Farm and Paving Project at Dallas Executive Airport.

Now, Therefore,

#### BE IT RESOLVED BY THE CITY COUNCIL OF THE CITY OF DALLAS:

**SECTION 1.** That the City Manager is hereby authorized to sign a professional services contract with Garver, LLC, approved as to form by the City Attorney, to provide engineering design services for the Fuel Farm and Paving Project at Dallas Executive Airport, in an amount not to exceed \$524,100.

**SECTION 2.** That the Chief Financial Officer is hereby authorized to disburse funds in an amount not to exceed \$524,100 to Garver, LLC in accordance with the terms and conditions of the contract from Aviation Capital Construction Fund, Fund 0131, Department AVI, Unit W158, Activity AAIP, Object 4111, Program AVW158, Commodity 92500, Encumbrance/Contract No. CX-AVI-2017-00003940, Vendor VS0000016343.

**SECTION 3.** That this contract is designated as Contract No. AVI-2017-00003940.

**SECTION 4.** That this resolution shall take effect immediately from and after its passage in accordance with the provisions of the Charter of the City of Dallas, and it is accordingly so resolved.

#### **AGENDA ITEM #8**

STRATEGIC Mobility Solutions, Infrastructure, and Sustainability

PRIORITY:

AGENDA DATE: October 25, 2017

COUNCIL DISTRICT(S): 3

**DEPARTMENT:** Department of Transportation

CMO: Majed Al-Ghafry, 670-3302

MAPSCO: 52W

#### **SUBJECT**

Authorize (1) the receipt and deposit of funds in an amount not to exceed \$23,204 from WWF Operating Company for certain material and labor costs associated with the construction of a new traffic signal at West Kiest Boulevard and South Ledbetter Drive; and (2) an increase in appropriations in an amount not to exceed \$23,204 in the Capital Projects Reimbursement Fund - Not to exceed \$23,204 - Financing: Capital Projects Reimbursement Funds

#### **BACKGROUND**

The intersection of West Kiest Boulevard and South Ledbetter Drive was studied by Kimley-Horn & Associates in May 2017 and was found to meet traffic volume criteria for warranting a new traffic signal with existing traffic volumes.

WWF Operating Company will be responsible for 100 percent of the design and construction costs for the traffic signal for this location. WWF Operating Company has agreed to reimburse the City of Dallas a sum of \$23,203.55 for certain traffic signal equipment and labor costs incurred by City staff.

WWF Operating Company understands that, upon City Council approval of the required funding, an amount not to exceed \$23,203.55 will be deposited with the City of Dallas before any City supplied materials can be provided.

It is understood that the final construction costs will be determined by the City upon completion of the project, and that WWF Operating Company will be refunded any unused funds.

#### **ESTIMATED SCHEDULE OF PROJECT**

Begin Construction Early 2018
Complete Construction Fall 2018

#### PRIOR ACTION/REVIEW (COUNCIL, BOARDS, COMMISSIONS)

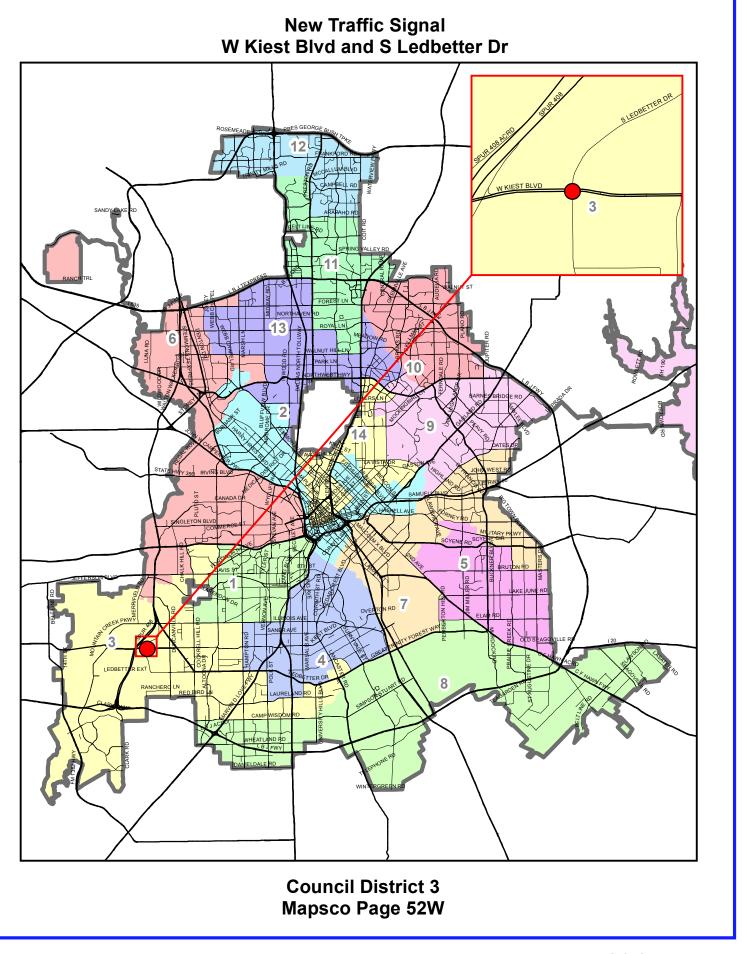
Information about this item will be provided to the Mobility Solutions, Infrastructure and Sustainability Committee on October 23, 2017.

#### **FISCAL INFORMATION**

Capital Projects Reimbursement Funds - \$23,203.55

#### <u>MAP</u>

Attached



WHEREAS, WWF Operating Company is paying 100 percent of the design and construction costs for a new traffic signal at the intersection of West Kiest Boulevard and South Ledbetter Drive; and

**WHEREAS**, the intersection was studied by Kimley-Horn & Associates in May 2017 and was found to meet the traffic volume criteria for warranting a new traffic signal; and

**WHEREAS**, WWF Operating Company has agreed to reimburse the City of Dallas for material, equipment, and labor costs related to the construction of a new traffic signal being built at the intersection of West Kiest Boulevard and South Ledbetter Drive, in an amount not to exceed \$23,203.55.

Now, Therefore,

#### BE IT RESOLVED BY THE CITY COUNCIL OF THE CITY OF DALLAS:

**SECTION 1.** That the Chief Financial Officer is hereby authorized to receive and deposit funds from WWF Operating Company, in an amount not to exceed \$23,203.55 in the Capital Projects Reimbursement Fund, Fund 0556, Department TRN, Unit W228, Revenue Code 8492.

**SECTION 2.** That the City Manager is hereby authorized to increase appropriations in an amount not to exceed \$23,203.55 in the Capital Projects Reimbursement Fund, Fund 0556, Department TRN, Unit W228, Object 4820, Activity THRG, Program TP17W228.

**SECTION 3.** That the Chief Financial Officer is hereby authorized to disburse funds received from WWF Operating Company, in an amount not to exceed \$23,203.55 from the Capital Projects Reimbursement Fund, Fund 0556, Department TRN, Unit W228, Object 4820, Activity THRG, Program TP17W228, for services related to the construction of the new traffic signal.

**SECTION 4.** That the Chief Financial Officer is hereby authorized to refund WWF Operating Company any unused funds.

**SECTION 5.** That this contract is designated as Contract No. TRN-2017-00003983.

**SECTION 6.** That this resolution shall take effect immediately from and after its passage in accordance with the provisions of the Charter of the City of Dallas, and it is accordingly so resolved.

#### **AGENDA ITEM #28**

**STRATEGIC** Public Safety

PRIORITY:

AGENDA DATE: October 25, 2017

COUNCIL DISTRICT(S): All

**DEPARTMENT:** Office of Procurement Services

Aviation

Public Works Department

CMO: Elizabeth Reich, 670-7804

Jody Puckett, 670-3390 Majed Al-Ghafry, 670-3302

MAPSCO: N/A

#### **SUBJECT**

Authorize a three-year master agreement for salt and magnesium chloride de-icer for the Public Works and Aviation Departments - The Bargain Source in the amount of \$45,948 and Southwest Envirotx Partners, LLC in the amount of \$104,400, lowest responsible bidders of two - Total not to exceed \$150,348 - Financing: Current Funds (\$149,160) and Aviation Current Funds (\$1,188)

#### **BACKGROUND**

This action does not encumber funds; the purpose of a master agreement is to establish firm pricing for goods, for a specific term, which are ordered on an as needed basis.

This master agreement will provide for salt and magnesium chloride de-icer for the Public Works and Aviation Departments. The rock salt, ice-slicer, and magnesium chloride de-icer are used when inclement weather results in icy conditions. The salt and ice-slicer are mixed with sand and dispensed on City streets by spreader trucks to improve traction when icy weather conditions occur.

As part of the solicitation process and in an effort to increase competition, the Office of Procurement Services used its procurement system to send out 143 email bid notifications to vendors registered under respective commodities. To further increase competition, the Office of Procurement Services uses historical solicitation information, the internet, and vendor contact information obtained from user departments to contact additional vendors by phone. Additionally, in an effort to secure more bids, the Office of Business Diversity's ResourceLINK Team sent notifications to 25 chambers of commerce, the DFW Minority Business Council, and the Women's Business Council - Southwest, to ensure maximum vendor outreach.

#### PRIOR ACTION/REVIEW (COUNCIL, BOARDS, COMMISSIONS)

On October 22, 2014, City Council authorized a three-year master agreement for salt and magnesium chloride de-icer for Street Services by Resolution No. 14-1784.

The Mobility Solutions, Infrastructure & Sustainability Committee will be briefed by memorandum regarding this matter on October 23, 2017.

#### **FISCAL INFORMATION**

Current Funds - \$149,160 Aviation Current Funds - \$1,188

#### **M/WBE INFORMATION**

20 - Vendors contacted

19 - No response

- 1 Response (Bid)
- 0 Response (No Bid)
- 1 Successful

The awardees have fulfilled the good faith effort requirements set forth in the Business Inclusion and Development (BID) Plan adopted on October 22, 2008, by Resolution No. 08-2826, as amended.

#### **BID INFORMATION**

The Office of Procurement Services received the following bids from solicitation number BW1712. We opened them on September 1, 2017. We recommend the City Council award this master agreement to the lowest responsive and responsible bidders by group.

<sup>\*</sup>Denotes successful bidders

<u>Bidders</u>	<u>Address</u>	<u>Amount</u>
*The Bargain Source	2516 Morningside Dr. Garland, TX 75041	Group 1 - \$ 1,695 Group 2 - \$ 44,253 Group 3 - \$111,000
*Southwest Envirotx Partners, LLC	10250 Grand Summit Blvd. Dripping Springs, TX 78620	Group 1 - No Bid Group 2 - \$ 47,358 Group 3 - \$104,400

#### **OWNERS**

#### **The Bargain Source**

Vandana Vivek Hiremath, President

#### **Southwest Envirotx Partners, LLC**

Clay Speer, President Scott Speer, Vice President Dan Dipprey, Vice President

#### **BUSINESS INCLUSION AND DEVELOPMENT PLAN SUMMARY**

PROJECT: Authorize a three-year master agreement for salt and magnesium chloride de-icer for the Public Works and Aviation Departments - The Bargain Source in the amount of \$45,948 and Southwest Envirotx Partners, LLC in the amount of \$104,400, lowest responsible bidders of two - Total not to exceed \$150,348 - Financing: Current Funds (\$149,160) and Aviation Current Funds (\$1,188)

The Bargain Source is a local, non-minority firm, has signed the "Business Inclusion & Development" documentation, and proposes to use their own workforce. Southwest Envirotx Partners, LLC is a non-local, non-minority firm, has signed the "Business Inclusion & Development" documentation, and proposes to use their own workforce. PROJECT CATEGORY: Goods

#### LOCAL/NON-LOCAL CONTRACT SUMMARY

	<u>Amount</u>	<u>Percent</u>
Total local contracts	\$45,948.00	30.56%
Total non-local contracts	\$104,400.00	69.44%
TOTAL CONTRACT	\$150,348.00	100.00%

#### LOCAL/NON-LOCAL M/WBE PARTICIPATION

**Local Contractors / Sub-Contractors** 

None

**Non-Local Contractors / Sub-Contractors** 

None

#### TOTAL M/WBE CONTRACT PARTICIPATION

	<u>Local</u>	<u>Percent</u>	Local & Non-Local	<u>Percent</u>
African American	\$0.00	0.00%	\$0.00	0.00%
Hispanic American	\$0.00	0.00%	\$0.00	0.00%
Asian American	\$0.00	0.00%	\$0.00	0.00%
Native American	\$0.00	0.00%	\$0.00	0.00%
WBE	\$0.00	0.00%	\$0.00	0.00%
Total	\$0.00	0.00%	\$0.00	0.00%

**WHEREAS,** on October 22, 2014, City Council authorized a three-year master agreement for salt and magnesium chloride de-icer for Street Services by Resolution No. 14-1784.

Now, Therefore,

#### BE IT RESOLVED BY THE CITY COUNCIL OF THE CITY OF DALLAS:

**SECTION 1.** That the City Manager is hereby authorized to sign a master agreement with The Bargain Source (504430) in the amount of \$45,948 and Southwest Envirotx Partners, LLC (VS85852) in the amount of \$104,400, approved as to form by the City Attorney, for the purchase of salt and magnesium chloride de-icer for the Public Works and Aviation Departments for a term of three years in a total amount not to exceed \$150,348.

**SECTION 2.** That the Purchasing Agent is authorized, upon appropriate request and documented need by a user department, to issue a purchase order for salt and magnesium chloride de-icer for the Public Works and Aviation Departments. If a written contract is required or requested for any or all purchases of salt and magnesium chloride de-icer for the Public Works and Aviation Departments under the master agreement instead of individual purchase orders, the City Manager is hereby authorized to execute a contract, approved as to form by the City Attorney.

**SECTION 3.** That the Chief Financial Officer is hereby authorized to disburse funds in an amount not to exceed \$150,348 to The Bargain Source and Southwest Envirotx Partners, LLC from Master Agreement Contract No. POM-2017-00004090.

**SECTION 4**. That this resolution shall take effect immediately from and after its passage in accordance with the provisions of the Charter of the City of Dallas, and it is accordingly so resolved.

#### **AGENDA ITEM #30**

STRATEGIC Mobility Solutions, Infrastructure, and Sustainability

PRIORITY:

AGENDA DATE: October 25, 2017

COUNCIL DISTRICT(S): 4

**DEPARTMENT:** Public Works Department

Water Utilities

CMO: Majed Al-Ghafry, 670-3302

MAPSCO: 66B

#### **SUBJECT**

Authorize a contract for the reconstruction of street paving, storm drainage, water and wastewater main improvements for Bismark Drive from East Ledbetter Drive to 51st Street - MACVAL Associates, LLC, lowest responsible bidder of five - Not to exceed \$1,156,281 - Financing: 2012 Bond Funds (\$835,201), Water Utilities Capital Improvement Funds (\$292,680) and Water Utilities Capital Construction Funds (\$28,400)

#### **BACKGROUND**

On September 25, 2013, City Council authorized a professional services contract with R. L. Goodson, Jr., Inc. for engineering design services for the reconstruction of Bismark Drive from East Ledbetter Drive to 51st Street to include street paving, storm drainage, water and wastewater main improvements, in an amount not to exceed \$61,271.00, by Resolution No. 13-1731.

On June 14, 2017, City Council authorized the rejection of all bids received for the reconstruction of Bismark Drive from East Ledbetter Drive to 51st Street and the re-advertisement for new bids by Resolution No. 17-0932.

This action will authorize a contract with MACVAL Associates, LLC, for the reconstruction of Bismark Drive from East Ledbetter Drive to 51st Street to include street paving, storm drainage, water and wastewater main improvements, in an amount not to exceed \$1,156,281.00.

#### **BACKGROUND** (continued)

The scope of the project on Bismark Drive from East Ledbetter Drive to 51st Street entails street paving, storm drainage, sidewalks, driveway approaches, barrier-free ramps, and water and wastewater main improvements.

The following chart illustrates MACVAL Associates, LLC's contractual activities with the City of Dallas for the past three years.

	<u>PBW</u>	<u>DWU</u>	<u>PKR</u>	<u>TWM</u>
Projects Completed	0	0	2	1
Change Orders	0	0	0	0
Projects Requiring Liquidated Damages	0	0	0	0
Projects Completed by Bonding Company	0	0	0	0

#### **ESTIMATED SCHEDULE OF PROJECT**

Began Design December 2013
Completed Design March 2017
Begin Construction January 2018
Complete Construction June 2018

#### PRIOR ACTION/REVIEW (COUNCIL, BOARDS, COMMISSIONS)

On September 25, 2013, City Council authorized a professional services contract with R. L. Goodson, Jr., Inc. for engineering design services for the reconstruction of Bismark Drive from East Ledbetter Drive to 51st Street by Resolution No. 13-1731.

On June 14, 2017, City Council authorized the rejection of all bids for the reconstruction of street paving, storm drainage, water and wastewater main improvements for Bismark Drive from East Ledbetter Drive to 51st Street and Haas Drive from 51st Street to Marjorie Avenue; and the re-advertisement for new bids by Resolution No. 17-0932.

Information about this item will be provided to the Mobility Solutions, Infrastructure and Sustainability Committee on October 23, 2017.

#### **FISCAL INFORMATION**

2012 Bond Funds - \$835,201.00 Water Utilities Capital Improvement Funds - \$292,680.00 Water Utilities Capital Construction Funds - \$28,400.00

Design (Bismark Drive	9)	61	1,271.00
-----------------------	----	----	----------

Construction (this action)

Paving & Drainage - PBW \$ 835,201.00 Water & Wastewater - DWU \$ 321,080.00

Total \$1,217,552.00

#### **M/WBE INFORMATION**

See attached.

#### **BID INFORMATION**

The following five bids with quotes were received and opened on August 11, 2017:

<sup>\*</sup>Denotes successful bidder

<u>Bidders</u>		<b>Bid Amount</b>
*MACVAL Associates, L 8600 N. Stemmons Fr Dallas, Texas 75247		\$1,156,281.00
Texas Standard Construction, Ltd. Camino Construction, LP Jeske Construction Company Tiseo Paving Company		\$1,338,552.05 \$1,406,592.00 \$1,425,359.00 \$1,568,660.00
Original estimate: PBV	V - \$1,088,755.00	

WTR - \$ 439,428.00

Total \$1,528,183.00

#### **OWNER**

#### **MACVAL Associates, LLC**

Aloysius A. Attah, P.E., President

#### <u>MAP</u>

Attached

#### **BUSINESS INCLUSION AND DEVELOPMENT PLAN SUMMARY**

PROJECT: Authorize a contract for the reconstruction of street paving, storm drainage, water and wastewater main improvements for Bismark Drive from East Ledbetter Drive to 51st Street - MACVAL Associates, LLC, lowest responsible bidder of five - Not to exceed \$1,156,281 - Financing: 2012 Bond Funds (\$835,201), Water Utilities Capital Improvement Funds (\$292,680) and Water Utilities Capital Construction Funds (\$28,400)

MACVAL Associates, LLC is a local, non-minority firm, has signed the "Business Inclusion & Development" documentation, and proposes to use the following sub-contractor.

PROJECT CATEGORY: Construction

#### LOCAL/NON-LOCAL CONTRACT SUMMARY

	<u>Amount</u>	<u>Percent</u>
Total local contracts	\$1,156,281.00	100.00%
Total non-local contracts	\$0.00	0.00%
TOTAL CONTRACT	\$1,156,281.00	100.00%

#### LOCAL/NON-LOCAL M/WBE PARTICIPATION

#### **Local Contractors / Sub-Contractors**

Local	<u>Certification</u>	<u>Amount</u>	<u>Percent</u>
Flow Line Utilities, Inc.	HMMB31596N0419	\$382,740.00	33.10%
Total Minority - Local		\$382,740.00	33.10%

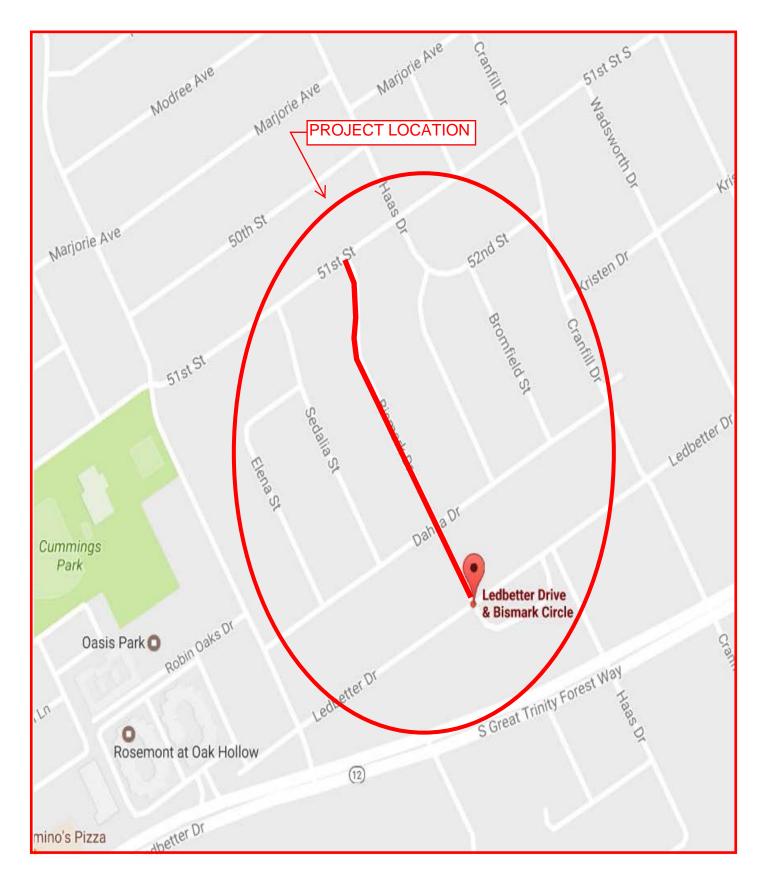
#### **Non-Local Contractors / Sub-Contractors**

None

#### TOTAL M/WBE CONTRACT PARTICIPATION

	<u>Local</u>	<u>Percent</u>	Local & Non-Local	<u>Percent</u>
African American	\$0.00	0.00%	\$0.00	0.00%
Hispanic American	\$382,740.00	33.10%	\$382,740.00	33.10%
Asian American	\$0.00	0.00%	\$0.00	0.00%
Native American	\$0.00	0.00%	\$0.00	0.00%
WBE	\$0.00	0.00%	\$0.00	0.00%
Total	\$382,740.00	33.10%	\$382,740.00	33.10%

## STREET RECONSTRUCTION BISMARK DRIVE FROM E. LEDBETTER DRIVE TO 51ST STREET



**MAPSCO 66B** 

**WHEREAS,** on September 25, 2013, City Council authorized a professional services contract with R. L. Goodson, Jr., Inc. for the engineering design services for Bismark Drive from East Ledbetter Drive to 51st Street, in an amount not to exceed \$61,271.00, by Resolution No. 13-1731; and

WHEREAS, the construction bids received on March 24, 2017, for the reconstruction of Bismark Drive from East Ledbetter Drive to 51st Street and Haas Drive from 51st Street to Marjorie Avenue were significantly higher than the available funding; and

**WHEREAS,** on June 14, 2017, City Council authorized the rejection of all bids received for the reconstruction of street paving, storm drainage, water and wastewater main improvements for Bismark Drive from East Ledbetter Drive to 51st Street and Haas Drive from 51st Street to Marjorie Avenue; and the re-advertisement for new bids by Resolution No. 17-0932; and

**WHEREAS,** on August 11, 2017, five bids were received for the reconstruction of street paving, storm drainage, water and wastewater main improvements for Bismark Drive from East Ledbetter Drive to 51st Street, as follows:

Now, Therefore,

\_. . .

#### BE IT RESOLVED BY THE CITY COUNCIL OF THE CITY OF DALLAS:

**SECTION 1.** That the City Manager is hereby authorized to sign a contract with MACVAL Associates, LLC, approved as to form by the City Attorney, for the reconstruction of street paving, storm drainage, water and wastewater main improvements for Bismark Drive from East Ledbetter Drive to 51st Street, in an amount not to exceed \$1,156,281.00, this being the lowest responsive bid received as indicated by the tabulation of bids.

# October 25, 2017

**SECTION 2.** That the Chief Financial Officer is hereby authorized to disburse funds in an amount not to exceed \$1,156,281.00 to MACVAL Associates, LLC, in accordance with the terms and conditions of the contract as follows:

Street and Transportation Improvements Fund Fund 2U22, Department PBW, Unit S448 Activity SREC, Object 4510, Program PB12S448 Encumbrance/Contract No. CX PBW-2017-00003209 Vendor VS0000025999	\$ 41,763.41
Street and Transportation Improvements Fund Fund 3U22, Department PBW, Unit S448 Activity SREC, Object 4510, Program PB12S448 Encumbrance/Contract No. CX PBW-2017-00003209 Vendor VS0000025999	\$ 793,437.59
Water Capital Improvement Fund Fund 2115, Department DWU, Unit PW42 Object 4550, Program 716001 Encumbrance/Contract No. CX PBW-2017-00003209 Vendor VS0000025999	\$ 164,120.00
Water Construction Fund Fund 0102, Department DWU, Unit CW42 Object 3221, Program 716001 Encumbrance/Contract No. CX PBW-2017-00003209 Vendor VS0000025999	\$ 18,450.00
Wastewater Capital Improvement Fund Fund 2116, Department DWU, Unit PS42 Object 4560, Program 716002 Encumbrance/Contract No. CX PBW-2017-00003209 Vendor VS0000025999	\$ 128,560.00
Wastewater Construction Fund Fund 0103, Department DWU, Unit CS42 Object 3222, Program 716002 Encumbrance/Contract No. CX PBW-2017-00003209 Vendor VS0000025999	\$ 9,950.00
Total amount not to exceed	\$1,156,281.00

# October 25, 2017

**SECTION 3.** That this resolution shall take effect immediately from and after its passage in accordance with the provisions of the Charter of the City of Dallas, and it is accordingly so resolved.

#### **AGENDA ITEM #31**

STRATEGIC Mobility Solutions, Infrastructure, and Sustainability

PRIORITY:

AGENDA DATE: October 25, 2017

COUNCIL DISTRICT(S): Outside City Limits

**DEPARTMENT:** Sustainable Development and Construction

Water Utilities

CMO: Majed Al-Ghafry, 670-3302

MAPSCO: N/A

#### **SUBJECT**

Authorize acquisition from Glenn Ferguson and Jonette Ferguson, of approximately 28,539 square feet of land with a vacant single-family dwelling located in Hunt County for the Lake Tawakoni 144-inch Transmission Pipeline Project - Not to exceed \$47,000 (\$44,043, plus closing costs and title expenses not to exceed \$2,957) - Financing: Water Utilities Capital Improvement Funds

## **BACKGROUND**

This item authorizes the acquisition from Glenn Ferguson and Jonette Ferguson, of approximately 28,539 square feet of land with a vacant single-family dwelling located in Hunt County. This property will be used for the construction of a 144-inch raw water transmission line for the Lake Tawakoni 144-inch Transmission Pipeline Project. The consideration is based on an independent appraisal. No relocation benefits are required.

This acquisition is part of the right-of-way required to construct approximately 32 miles of pipeline from Lake Tawakoni to the Interim Balancing Reservoir located in Terrell, Texas and then to the Eastside Water Treatment Plant located in Sunnyvale, Texas. The new raw water pipeline will augment the existing 72-inch and 84-inch pipelines. The construction of this pipeline will give Dallas Water Utilities the ability to utilize the full capacity of both the Lake Tawakoni and the Lake Fork raw water supply to meet the current City needs and future water demands.

## PRIOR ACTION/REVIEW (COUNCIL, BOARDS, COMMISSIONS)

Information about this item will be provided to the Mobility Solutions, Infrastructure & Sustainability Committee on October 23, 2017.

# **FISCAL INFORMATION**

Water Utilities Capital Improvement Funds - \$47,000 (\$44,043, plus closing costs and title expenses not to exceed \$2,957)

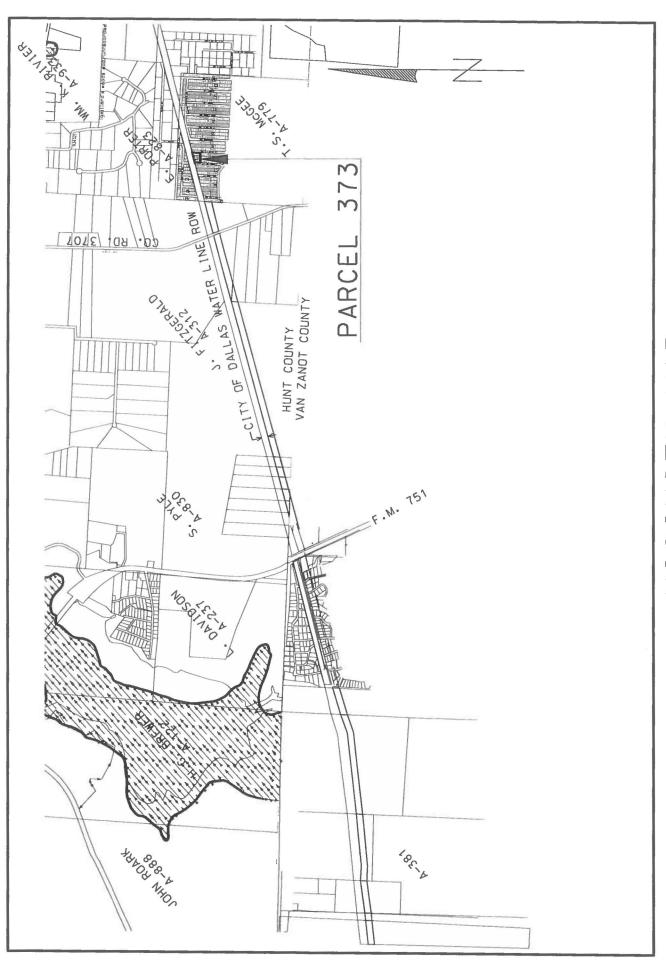
# **OWNERS**

Glenn Ferguson

Jonette Ferguson

# <u>MAP</u>

Attached



VICINITY MAP APPROXIMATE SCALE 1"=

# A RESOLUTION DETERMINING UPON THE NECESSITY OF ACQUIRING REAL PROPERTY AND AUTHORIZING ITS PURCHASE FOR PUBLIC USE.

**DEFINITIONS**: For the purposes of this resolution, the following definitions of terms shall apply:

"CITY": The City of Dallas

"PROPERTY": Approximately 28,539 square feet of land located in Hunt County, Texas, and being the same property more particularly described in Exhibit "A", attached hereto and made a part hereof for all purposes, and any and all improvements, rights and appurtenances appertaining thereto.

"PROJECT": Lake Tawakoni 144-inch Transmission Pipeline

"USE": The installation, use, and maintenance of a pipeline or lines for the transmission of treated water together with such appurtenant facilities as may be necessary, provided, however, to the extent fee title to the PROPERTY is acquired, such title and the PROPERTY shall not be limited to or otherwise deemed restricted to the USE herein provided.

"PROPERTY INTEREST": Fee Simple Title, subject to the exceptions, reservations, covenants, conditions and/or interests, if any, provided in the form instrument more particularly described in Exhibit "B" attached hereto and made a part hereof for all purposes.

"OWNER": Glenn Ferguson and Jonette Ferguson, provided, however, that the term "OWNER" as used in this resolution means all persons having an ownership interest, regardless of whether those persons are actually named herein.

"PURCHASE AMOUNT": \$44,043

"CLOSING COSTS AND TITLE EXPENSES": Not to exceed \$2,957

"AUTHORIZED AMOUNT": Not to exceed \$47,000

#### BE IT RESOLVED BY THE CITY COUNCIL OF THE CITY OF DALLAS:

**SECTION 1.** That the USE of the PROPERTY for the PROJECT is a public use.

**SECTION 2.** That public necessity requires that CITY acquire the PROPERTY INTEREST in the PROPERTY for the PROJECT.

**SECTION 3.** That the City Manager, and/or the City Manager's designees, is hereby authorized and directed to consummate and accept the purchase, grant, and conveyance to CITY of the PROPERTY INTEREST in and to the PROPERTY pursuant to the conveyancing instrument substantially in the form described in Exhibit "B", attached hereto and made a part hereof for all purposes, and approved as to form by the City Attorney and to execute, deliver and receive such other usual and customary documents necessary, appropriate and convenient to consummating this transaction.

**SECTION 4.** That to the extent the PROPERTY is being purchased wholly or partly with bond proceeds CITY has obtained an independent appraisal of the PROPERTY'S market value.

**SECTION 5.** That OWNER has been provided with a copy of the Landowner's Bill of Rights as contemplated by applicable state statute.

**SECTION 6.** That in the event this acquisition closes, the Chief Financial Officer is hereby authorized and directed to draw a warrant in favor of the OWNER, or the then current owner of record, or the title company closing the transaction described herein in the PURCHASE AMOUNT and CLOSING COSTS AND TITLE EXPENSES payable out of Water Utilities Capital Improvement Funds, Fund 3115, Department DWU, Unit PW20, Activity RWPT, Program 704041, Object 4210, Encumbrance/Contract No. CX-DWU-2017-00003050. The PURCHASE AMOUNT, CLOSING COSTS and TITLE EXPENSES together shall not exceed the AUTHORIZED AMOUNT.

**SECTION 7.** That CITY is to have possession and/or use, as applicable, of the PROPERTY at closing; and CITY will pay any title expenses and closing costs. All costs and expenses described in this section shall be paid from the previously described funds.

**SECTION 8.** That this resolution shall take effect immediately from and after its passage in accordance with the provisions of the Charter of the City of Dallas, and it is accordingly so resolved.

APPROVED AS TO FORM: LARRY E. CASTO, City Attorney

Assistant City Attorney

# FIELD NOTES

Exhibit A

# DESCRIBING A TRACT OF LAND FOR FEE SIMPLE ACQUISITION OF RIGHT-OF-WAY FOR THE LAKE TAWAKONI RAW WATER TRANSMISSION MAIN HUNT COUNTY, TEXAS

Parcel: 373

BEING a 28,539 square foot (0.6552 acre) tract of land in the T. McGee Survey, Abstract No. 779, being all of Lots 3-9, 37- 42, and 70-74, Block Y of the Waco Bay Estates Subdivision, Phase III as recorded in Volume 400, Page 631-633 of the Plat Records of Hunt County, Texas, said Lots 3-9, 37-42, and 70-74 being described in General Warranty Deed to Glenn Ferguson and Jonette Ferguson, husband and wife, dated October 16, 2009, as recorded in Document No. 2009-13921 of the Official Public Records of Hunt County, Texas.

All bearings for this tract refer to the NAD-83 Texas State Plane Coordinate System, North Central Zone 4202, according to measurements made at NGS continuously operating reference stations Collin CORS ARP, Dallas CORS ARP, Kaufman CORS ARP, Tyler CORS ARP, and Paris CORS ARP. The Kaufman County scale factor of 1.000114077 as published by the Texas Department of Transportation, Dallas District was used for this project.

A plat of even survey date herewith accompanies this legal description.

Company Name:

Surveyor's Name:

DAL-TECH Engineering, Inc.

**TBPLS Firm No. 10123500** 

By:

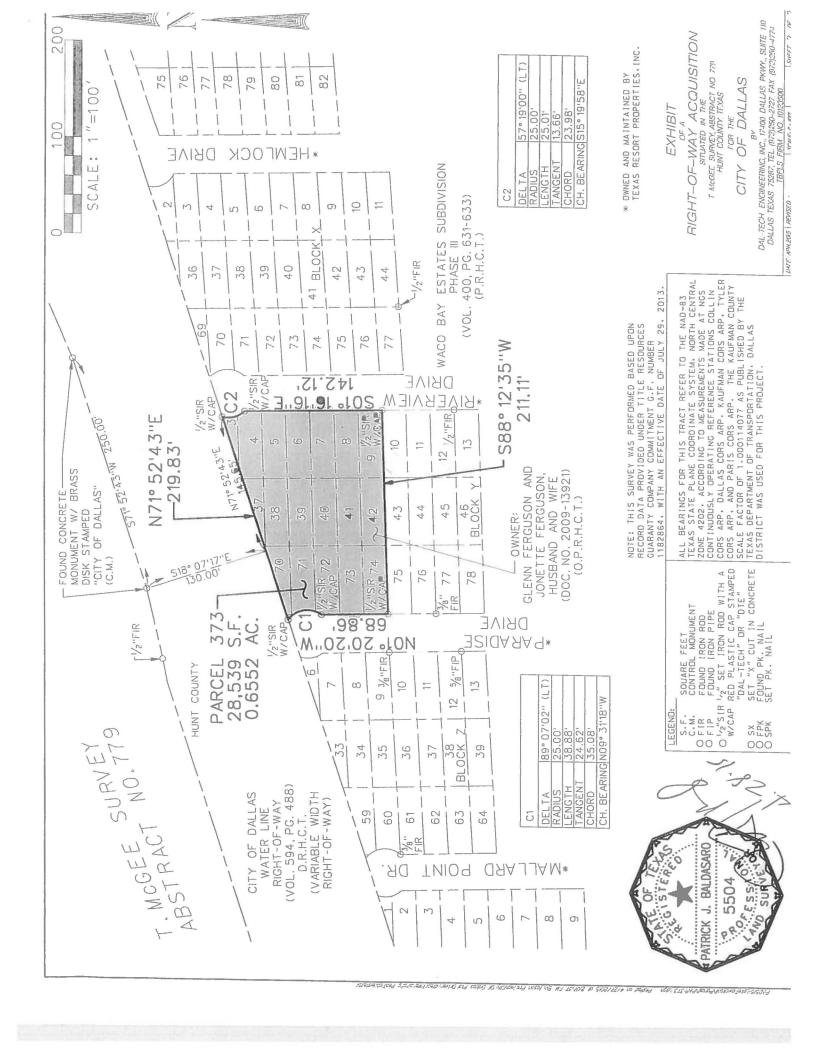
Patrick J. Baldasaro

Registered Professional Land Surveyor

Date:

Texas No. 5504

PATRICK J. BALDASARO





NOTICE OF CONFIDENTIALITY RIGHTS: IF YOU ARE A NATURAL PERSON, YOU MAY REMOVE OR STRIKE ANY OR ALL OF THE FOLLOWING INFORMATION FROM ANY INSTRUMENT THAT TRANSFERS AN INTEREST IN REAL PROPERTY BEFORE IT IS FILED FOR RECORD IN THE PUBLIC RECORDS: YOUR SOCIAL SECURITY NUMBER OR YOUR DRIVER'S LICENSE NUMBER.

# WARRANTY DEED

THE STATE OF TEXAS §

8

KNOW ALL PERSONS BY THESE PRESENTS:

COUNTY OF HUNT

That we Glenn Ferguson, and spouse, Jonette Ferguson (hereinafter called "Grantor" whether one or more natural persons or legal entities) of the County of Hunt, State of Texas, for and in consideration of the sum of FORTY FOUR THOUSAND FORTY THREE AND 00/100 DOLLARS (\$44,043.00) to the undersigned in hand paid by the City of Dallas, 1500 Marilla Street, Dallas, Texas, 75201, a Texas municipal corporation (hereinafter called "City"), the receipt of which is hereby acknowledged and confessed, has granted, sold and conveyed and does hereby grant, sell and convey unto City, its successors and assigns, all of the property described in Exhibit "A", attached hereto and made a part hereof by reference for all purposes.

SPECIAL PROVISIONS: NONE

TO HAVE AND TO HOLD the above described premises, together with all and singular the rights and appurtenances thereto in anywise belonging unto City, its successors and assigns forever, and Grantor binds Grantor and Grantor's heirs, executors, administrators or successors, to Warrant and Forever Defend all and singular the said premises unto City, its successors and assigns, against every person whomsoever lawfully claiming, or to claim the same or any part thereof.

EXECUTED this	day of	,
		Glenn Ferguson
		Jonette Ferguson

STATE OF TEXAS ' COUNTY OF HUNT '	
This instrument was acknowledged before me onby Glenn Ferguson.	_
Notary Public, State of TEXAS	
* * * * * * * * * * * * * * * * * * * *	
STATE OF TEXAS ' COUNTY OF HUNT '	
This instrument was acknowledged before me onby Jonette Ferguson.	_
Notary Dublic State of TEVAS	
Notary Public, State of TEXAS	

After recording return to:
City of Dallas

Department of Sustainable Development and Construction
Real Estate Division
320 East Jefferson Boulevard, Room 203
Dallas, Texas 75203
attn: Christian Roman

Warranty Deed Log No. 44019

### FIELD NOTES

Exhibit A

# DESCRIBING A TRACT OF LAND FOR FEE SIMPLE ACQUISITION OF RIGHT-OF-WAY FOR THE LAKE TAWAKONI RAW WATER TRANSMISSION MAIN HUNT COUNTY, TEXAS

Parcel: 373

BEING a 28,539 square foot (0.6552 acre) tract of land in the T. McGee Survey, Abstract No. 779, being all of Lots 3-9, 37-42, and 70-74, Block Y of the Waco Bay Estates Subdivision, Phase III as recorded in Volume 400, Page 631-633 of the Plat Records of Hunt County, Texas, said Lots 3-9, 37-42, and 70-74 being described in General Warranty Deed to Glenn Ferguson and Jonette Ferguson, husband and wife, dated October 16, 2009, as recorded in Document No. 2009-13921 of the Official Public Records of Hunt County, Texas.

All bearings for this tract refer to the NAD-83 Texas State Plane Coordinate System, North Central Zone 4202, according to measurements made at NGS continuously operating reference stations Collin CORS ARP, Dallas CORS ARP, Kaufman CORS ARP, Tyler CORS ARP, and Paris CORS ARP. The Kaufman County scale factor of 1.000114077 as published by the Texas Department of Transportation, Dallas District was used for this project.

A plat of even survey date herewith accompanies this legal description.

Company Name:

DAL-TECH Engineering, Inc.

TBPLS Firm No. 10123500

By:

Surveyor's Name:

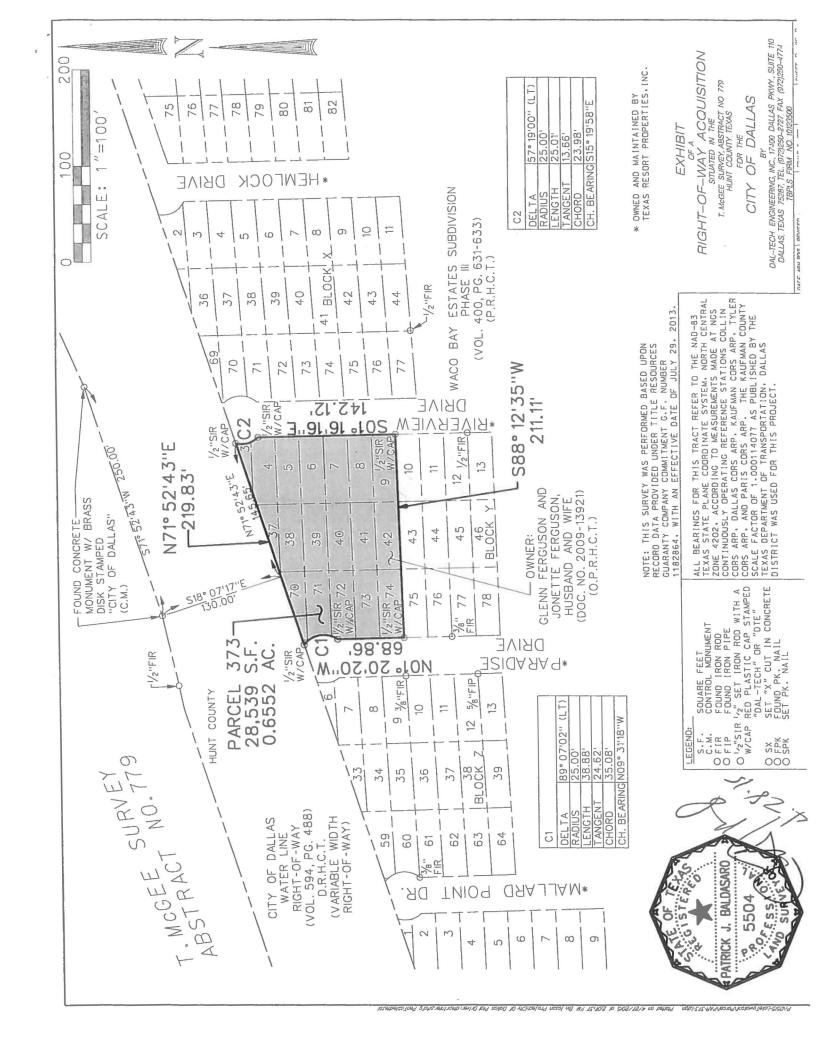
Patrick J. Baldasaro

Registered Professional Land Surveyor

Date:

Texas No. 5504





#### **AGENDA ITEM #32**

STRATEGIC Mobility Solutions, Infrastructure, and Sustainability

PRIORITY:

AGENDA DATE: October 25, 2017

COUNCIL DISTRICT(S): Outside City Limits

**DEPARTMENT:** Sustainable Development and Construction

Water Utilities

CMO: Majed Al-Ghafry, 670-3302

MAPSCO: N/A

### **SUBJECT**

Authorize acquisition from Johnny Mitchell, of approximately 17,464 square feet of land improved with a manufactured dwelling located in Van Zandt County for the Lake Tawakoni 144-inch Transmission Pipeline Project - Not to exceed \$30,500 (\$27,500, plus closing costs and title expenses not to exceed \$3,000) - Financing: Water Utilities Capital Improvement Funds

# **BACKGROUND**

This item authorizes the acquisition from Johnny Mitchell, of approximately 17,464 square feet of land improved with a manufactured dwelling located in Van Zandt County. This property will be used for the construction of a 144-inch raw water transmission line for the Lake Tawakoni 144-inch Transmission Pipeline Project. The consideration is based on an independent appraisal. The relocation benefits are estimated to be \$8,400.

This acquisition is part of the right-of-way required to construct approximately 32 miles of pipeline from Lake Tawakoni to the Interim Balancing Reservoir located in Terrell, Texas and then to the Eastside Water Treatment Plant located in Sunnyvale, Texas. The new raw water pipeline will augment the existing 72-inch and 84-inch pipelines. The construction of this pipeline will give Dallas Water Utilities the ability to utilize the full capacity of both the Lake Tawakoni and the Lake Fork raw water supply to meet the current city needs and future water demands.

# PRIOR ACTION/REVIEW (COUNCIL, BOARDS, COMMISSIONS)

Information about this item will be provided to the Mobility Solutions, Infrastructure & Sustainability Committee on October 23, 2017.

# **FISCAL INFORMATION**

Water Utilities Capital Improvement Funds - \$30,500 (\$27,500, plus closing costs and title expenses not to exceed \$3,000)

# <u>OWNER</u>

Johnny Mitchell

# <u>MAP</u>

Attached

VICINITY MAP APPROXIMATE SCALE 1"=

# A RESOLUTION DETERMINING UPON THE NECESSITY OF ACQUIRING REAL PROPERTY AND AUTHORIZING ITS PURCHASE FOR PUBLIC USE.

**DEFINITIONS**: For the purposes of this resolution, the following definitions of terms shall apply:

"CITY": The City of Dallas

"PROPERTY": Approximately 17,464 square feet of land located in Van Zandt County, Texas, and being the same property more particularly described in Exhibit "A", attached hereto and made a part hereof for all purposes, and any and all improvements, rights and appurtenances appertaining thereto.

"PROJECT": Lake Tawakoni 144-inch Transmission Pipeline

"USE": The installation, use, and maintenance of a pipeline or lines for the transmission of treated water together with such appurtenant facilities as may be necessary, provided, however, to the extent fee title to the PROPERTY is acquired, such title and the PROPERTY shall not be limited to or otherwise deemed restricted to the USE herein provided.

"PROPERTY INTEREST": Fee Simple Title, subject to the exceptions, reservations, covenants, conditions and/or interests, if any, provided in the form instrument more particularly described in Exhibit "B" attached hereto and made a part hereof for all purposes.

"OWNER": Johnny Mitchell, provided, however, that the term "OWNER" as used in this resolution means all persons having an ownership interest, regardless of whether those persons are actually named herein.

"PURCHASE AMOUNT": \$27,500

"CLOSING COSTS AND TITLE EXPENSES": Not to exceed \$3,000

"AUTHORIZED AMOUNT": Not to exceed \$30,500

#### BE IT RESOLVED BY THE CITY COUNCIL OF THE CITY OF DALLAS:

**SECTION 1.** That the USE of the PROPERTY for the PROJECT is a public use.

**SECTION 2.** That public necessity requires that CITY acquire the PROPERTY INTEREST in the PROPERTY for the PROJECT.

**SECTION 3.** That the City Manager, and/or the City Manager's designees, is hereby authorized and directed to consummate and accept the purchase, grant, and conveyance to CITY of the PROPERTY INTEREST in and to the PROPERTY pursuant to the conveyancing instrument substantially in the form described in Exhibit "B", attached hereto and made a part hereof for all purposes, and approved as to form by the City Attorney and to execute, deliver and receive such other usual and customary documents necessary, appropriate and convenient to consummating this transaction.

**SECTION 4.** That to the extent the PROPERTY is being purchased wholly or partly with bond proceeds CITY has obtained an independent appraisal of the PROPERTY'S market value.

**SECTION 5.** That OWNER has been provided with a copy of the Landowner's Bill of Rights as contemplated by applicable state statute.

**SECTION 6.** That in the event this acquisition closes, the Chief Financial Officer is hereby authorized and directed to draw a warrant in favor of the OWNER, or the then current owner of record, or the title company closing the transaction described herein in the PURCHASE AMOUNT and CLOSING COSTS AND TITLE EXPENSES payable out of Water Utilities Capital Improvement Funds, Fund 3115, Department DWU, Unit PW20, Activity RWPT, Program 704041, Object 4210, Encumbrance/Contract No. CX-DWU-2017-00002881. The PURCHASE AMOUNT, CLOSING COSTS and TITLE EXPENSES together shall not exceed the AUTHORIZED AMOUNT.

**SECTION 7.** That CITY is to have possession and/or use, as applicable, of the PROPERTY at closing; and CITY will pay any title expenses and closing costs. All costs and expenses described in this section shall be paid from the previously described funds.

**SECTION 8.** That this resolution shall take effect immediately from and after its passage in accordance with the provisions of the Charter of the City of Dallas, and it is accordingly so resolved.

APPROVED AS TO FORM: LARRY E. CASTO, City Attorney

Assistant City Attorney

# **Exhibit A**

#### FIELD NOTES

# DESCRIBING A TRACT OF LAND FOR FEE SIMPLE ACQUISITION OF RIGHT-OF-WAY FOR THE LAKE TAWAKONI RAW WATER TRANSMISSION MAIN VAN ZANDT COUNTY, TEXAS

Parcel: 230

BEING a 17,464 square foot (0.4009 acre) tract of land in the J. McCown Survey, Abstract No. 527, being all of Lots 195 and 196 of the Retirement Village Revision No. II, an Addition to Rolling Oaks Subdivision, as recorded in Slide 34-A of the Plat Records of Van Zandt County, Texas, said Lots 195 and 196 being described in Warranty Deed to Johnny Mitchell, as recorded in Volume 2059, Page 581, of the Official Public Records of Van Zandt County, Texas;

All bearings for this tract refer to the NAD-83 Texas State Plane Coordinate System, North Central Zone 4202, according to measurements made at NGS continuously operating reference stations Collin CORS ARP, Dallas CORS ARP, Kaufman CORS ARP, Tyler CORS ARP, and Paris CORS ARP. The Kaufman County scale factor of 1.000114077 as published by the Texas Department of Transportation, Dallas District was used for this project.

A plat of even survey date herewith accompanies this legal description.

Company Name:

DAL-TECH Engineering, Inc.

TBPLS Firm No. 10123500

Surveyor's Name:

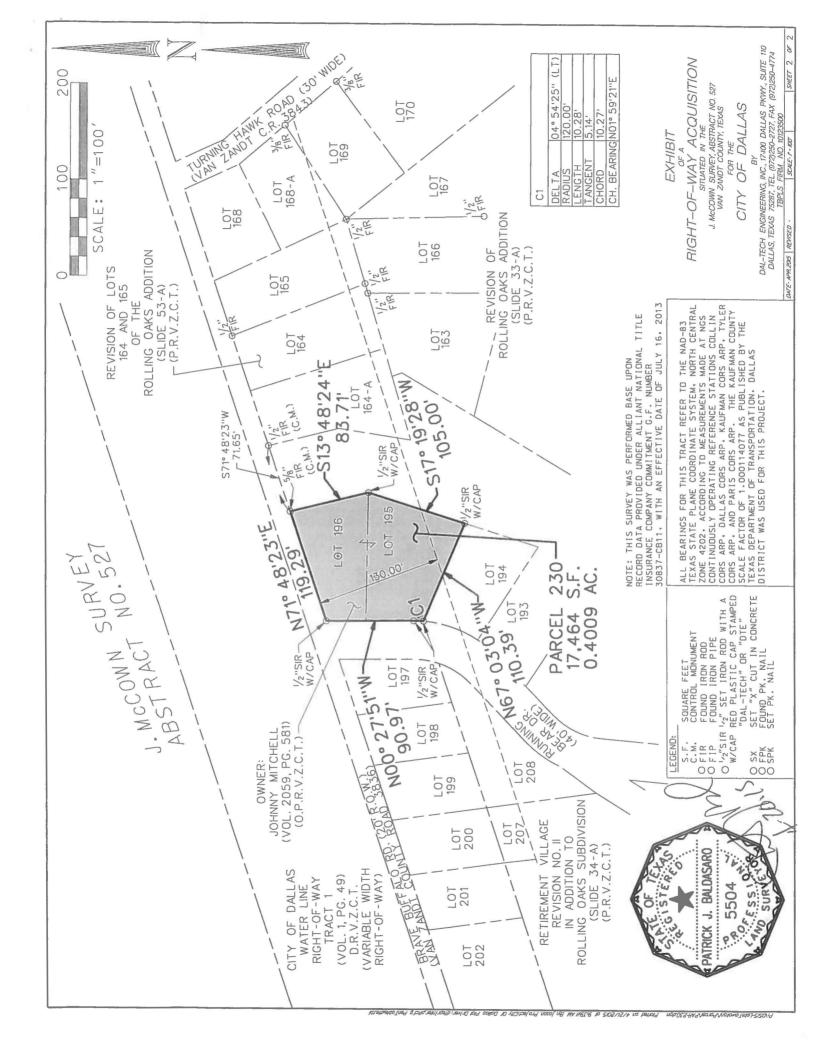
Patrick J. Baldasaro

Registered Professional Land Surveyor

Texas No. 5504

PATRICK J. BALDASARO





# **EXHIBIT B**

NOTICE OF CONFIDENTIALITY RIGHTS: IF YOU ARE A NATURAL PERSON, YOU MAY REMOVE OR STRIKE ANY OR ALL OF THE FOLLOWING INFORMATION FROM ANY INSTRUMENT THAT TRANSFERS AN INTEREST IN REAL PROPERTY BEFORE IT IS FILED FOR RECORD IN THE PUBLIC RECORDS: YOUR SOCIAL SECURITY NUMBER OR YOUR DRIVER'S LICENSE NUMBER.

# WARRANTY DEED

THE STATE OF TEXAS § KNOW ALL PERSONS BY THESE PRESENTS: COUNTY OF VAN ZANDT §

That Johnny Mitchell, a married person, not joined herein by spouse, as the property hereby conveyed constitutes no part of their business or residence homestead and is in his sole management and control (hereinafter called "Grantor" whether one or more natural persons or legal entities) of the County of Van Zandt, State of Texas, for and in consideration of the sum of TWENTY SEVEN THOUSAND FIVE HUNDRED AND 00/100 DOLLARS (\$27,500.00) to the undersigned in hand paid by the City of Dallas, 1500 Marilla Street, Dallas, Texas, 75201, a Texas municipal corporation (hereinafter called "City"), the receipt of which is hereby acknowledged and confessed, has granted, sold and conveyed and does hereby grant, sell and convey unto City, its successors and assigns, all of the property described in Exhibit "A", attached hereto and made a part hereof by reference for all purposes.

SPECIAL PROVISIONS: NONE

TO HAVE AND TO HOLD the above described premises, together with all and singular the rights and appurtenances thereto in anywise belonging unto City, its successors and assigns forever, and Grantor binds Grantor and Grantor's heirs, executors, administrators or successors, to Warrant and Forever Defend all and singular the said premises unto City, its successors and assigns, against every person whomsoever lawfully claiming, or to claim the same or any part thereof.

EXECUTED this	day of	· · · · · · · · · · · · · · · · · · ·	
		Johnny Mitchell	

STATE OF TEXAS ' COUNTY OF VAN ZANDT '			
This instrument was acknowledged before me onby Johnny Mitchell.			
Notary Public, State of	TEXA	AS	
* * * * * * * * * * * * * * * * * * * *	· *	*	*

After recording return to:
City of Dallas
Department of Sustainable Development and Construction
Real Estate Division
320 East Jefferson Boulevard, Room 203
Dallas, Texas 75203
attn: Christian Roman

Warranty Deed Log No. 44280

# FIELD NOTES DESCRIBING A TRACT OF LAND FOR FEE SIMPLE ACQUISITION OF RIGHT-OF-WAY FOR THE LAKE TAWAKONI RAW WATER TRANSMISSION MAIN VAN ZANDT COUNTY, TEXAS Parcel: 230

BEING a 17,464 square foot (0.4009 acre) tract of land in the J. McCown Survey, Abstract No. 527, being all of Lots 195 and 196 of the Retirement Village Revision No. II, an Addition to Rolling Oaks Subdivision, as recorded in Slide 34-A of the Plat Records of Van Zandt County, Texas, said Lots 195 and 196 being described in Warranty Deed to Johnny Mitchell, as recorded in Volume 2059, Page 581, of the Official Public Records of Van Zandt County, Texas;

All bearings for this tract refer to the NAD-83 Texas State Plane Coordinate System, North Central Zone 4202, according to measurements made at NGS continuously operating reference stations Collin CORS ARP, Dallas CORS ARP, Kaufman CORS ARP, Tyler CORS ARP, and Paris CORS ARP. The Kaufman County scale factor of 1.000114077 as published by the Texas Department of Transportation, Dallas District was used for this project.

A plat of even survey date herewith accompanies this legal description.

Company Name:

DAL-TECH Engineering, Inc.

TBPLS Firm No. 10123500

\_\_\_\_

Surveyor's Name:

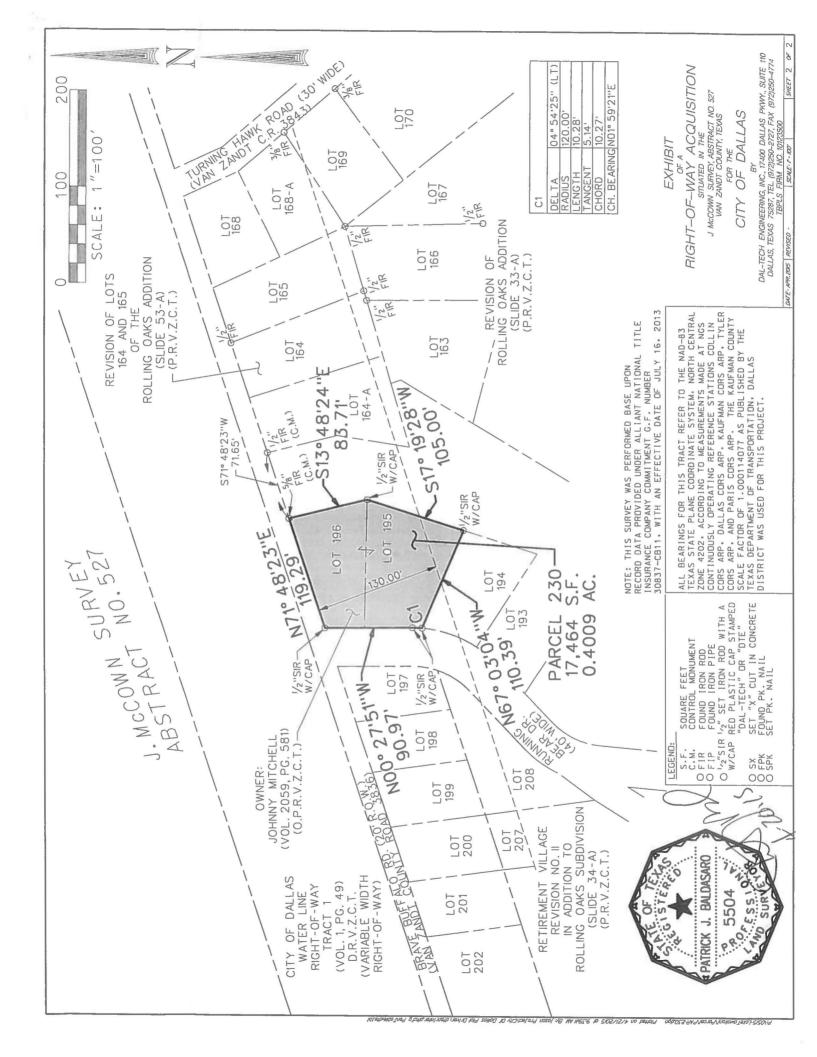
Patrick J. Baldasaro

Registered Professional Land Surveyor

Texas No. 5504

PATRICK J. BALDASARO

THELD NOTES APPROVED:



#### **AGENDA ITEM #33**

STRATEGIC Mobility Solutions, Infrastructure, and Sustainability

PRIORITY:

AGENDA DATE: October 25, 2017

COUNCIL DISTRICT(S): Outside City Limits

**DEPARTMENT:** Sustainable Development and Construction

Water Utilities

CMO: Majed Al-Ghafry, 670-3302

MAPSCO: 741N, P

#### **SUBJECT**

A resolution authorizing the conveyance of a water easement containing approximately 3,922 square feet of land to the City of Forney for the construction, maintenance and use of water facilities across City-owned land located near the intersection of FM Highway 740 and FM Highway 460 - Financing: No cost consideration to the City

### **BACKGROUND**

This item authorizes the conveyance of a water easement containing approximately 3,922 square feet of land to the City of Forney for the construction, maintenance and use of water facilities across City-owned land located near the intersection of FM Highway 740 and FM Highway 460. This property will be used for the Forney Reservoir Dam Site.

On March 7, 1963, an agreed Judgement was entered in the County Court of Kaufman County, Texas, in Cause No. 5872 in which the City of Dallas acquired certain lands for the purpose of constructing and maintaining the Forney Reservoir Dam Site and Appurtenances.

### PRIOR ACTION/REVIEW (COUNCIL, BOARDS, COMMISSIONS)

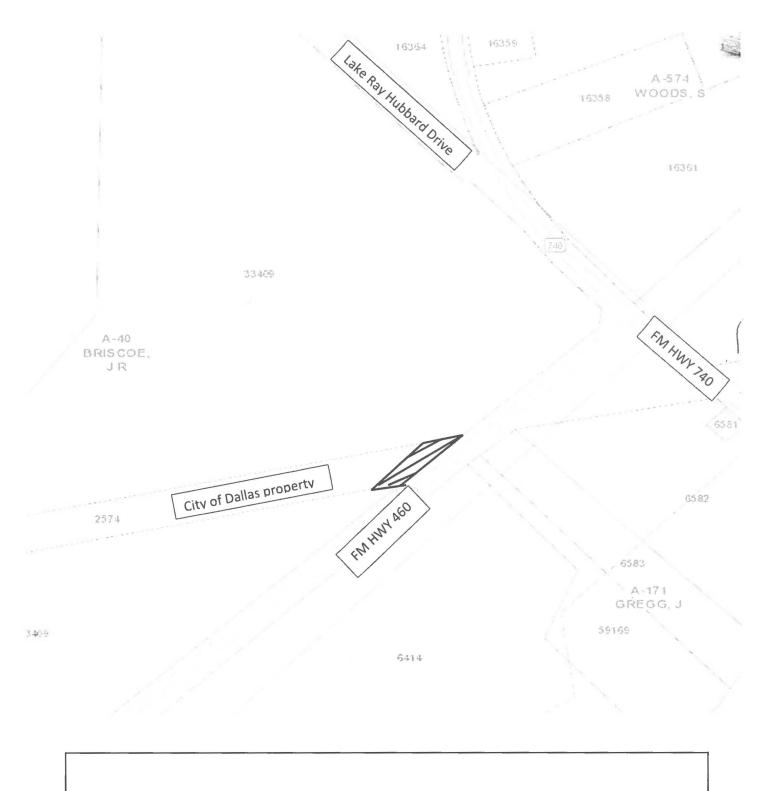
Information about this item will be provided to the Mobility Solutions, Infrastructure & Sustainability Committee on October 23, 2017.

# **FISCAL INFORMATION**

No cost consideration to the City.

# <u>MAP</u>

Attached



Water Easement for Forney Lake Water Supply Company

Approx. 3,922 SqFt Near the intersection of FM HWY 460 and FM HWY 740





October 25, 2017

**WHEREAS**, the City of Dallas owns a tract of land which is used for Forney Reservoir Dam Site; and

WHEREAS, the City of Forney has requested a water easement on said land for the construction, maintenance and use of drainage facilities containing approximately 3,922 square feet across City-owned land located near the intersection of FM Highway 460 and FM Highway 740, City of Forney, Kaufman County, Texas; and being more fully described in Exhibit "A" attached hereto and made a part of hereof for all purposes; and

**WHEREAS,** on October 22, 1962, City Council authorized an acquisition from William P. Clements, Jr., ET UX to construct and maintain the Forney Reservoir Dam Site and Appurtenances by Resolution No. 62-5242.

Now, Therefore,

BE IT RESOLVED BY THE CITY COUNCIL OF THE CITY OF DALLAS:

**SECTION 1.** That upon receipt of **TEN DOLLARS AND NO/100 (\$10.00)** from the City of Forney, the City Manager or designee is hereby authorized to execute a Water Easement, to be attested by the City Secretary, approved as to form by the City Attorney.

**SECTION 2.** That the sale proceeds shall be deposited into the Water and Sewer Revenue Fund, Fund 0100, Department DWU, Unit 7005, Revenue Code 8428 and Department of Sustainable Development and Construction-Real Estate Division shall be reimbursed for the costs of obtaining legal description, appraisal and other administrative costs incurred. The reimbursement processed shall be deposited in the General Fund, Fund 0001, Department DEV, Unit 1183, Object 5011.

**SECTION 3.** That this contract is designated as Contract No. DEV-2017-00003808.

**SECTION 4.** That this resolution shall take effect immediately from and after its passage in accordance with the provisions of the Charter of the City of Dallas, and it is accordingly so resolved.

APPROVED AS TO FORM: LARRY E. CASTO, City Attorney

Assistant City Attorney

# Field Notes Describing a 3,922 Square Foot (0.0900 Acre) 15' Water Pipeline Easement To Be Acquired In J.R. Briscoe Survey, Abstract Number 40 Kaufman County, Texas From City of Dallas, Texas

Being a 3,922 Square Foot (0.0900 Acre) tract of land out of the J.R. Briscoe Survey, Abstract Number 40, Kaufman County, Texas, and being part of Parcel No. 1 of Agreed Judgment, Cause No. 5872, City of Dallas vs. William P. Clements as recorded in Volume 10, Page 323, same being part of that called 19.50 acres of land per Certified Plat & Field Notes of Survey made by Forrest and Cotton, Inc. Consulting Engineers dated October 28, 1959 as recorded in Volume 454, Page 117 of the Deed Records of Kaufman County, Texas, and being further described as follows:

BEGINNING at a 5/8 inch steel rod set capped "Boundary Solutions" on the Northwest line of F.M. Highway No. 460 (90 foot right—of—way), and at the Northeast corner of said 19.50 acres, from which a City of Dallas concrete monument found at the Northwest corner of that called 1.89 acres of land per Certified Plat & Field Notes of Survey made by Forrest and Cotton, Inc. Consulting Engineers dated October 28, 1959 as recorded in Volume 443, Page 98 of the Deed Records of Kaufman County, Texas bears North 77 degrees 12 minutes 00 seconds East, 181.00 feet for witness, and from which a 1/2 inch steel rod found at cutback of right—of—way of said F.M. Highway No. 460 at the intersection with F.M. Highway No. 740 bears North 47 degrees 22 minutes 59 seconds East, 495.04 feet for witness;

THENCE South 47 degrees 22 minutes 59 seconds West, 261.45 feet along the Northwest line of said F.M. Highway No. 460 to a 5/8 inch steel rod set capped "Boundary Solutions" at the Southeast corner of said 19.50 acres;

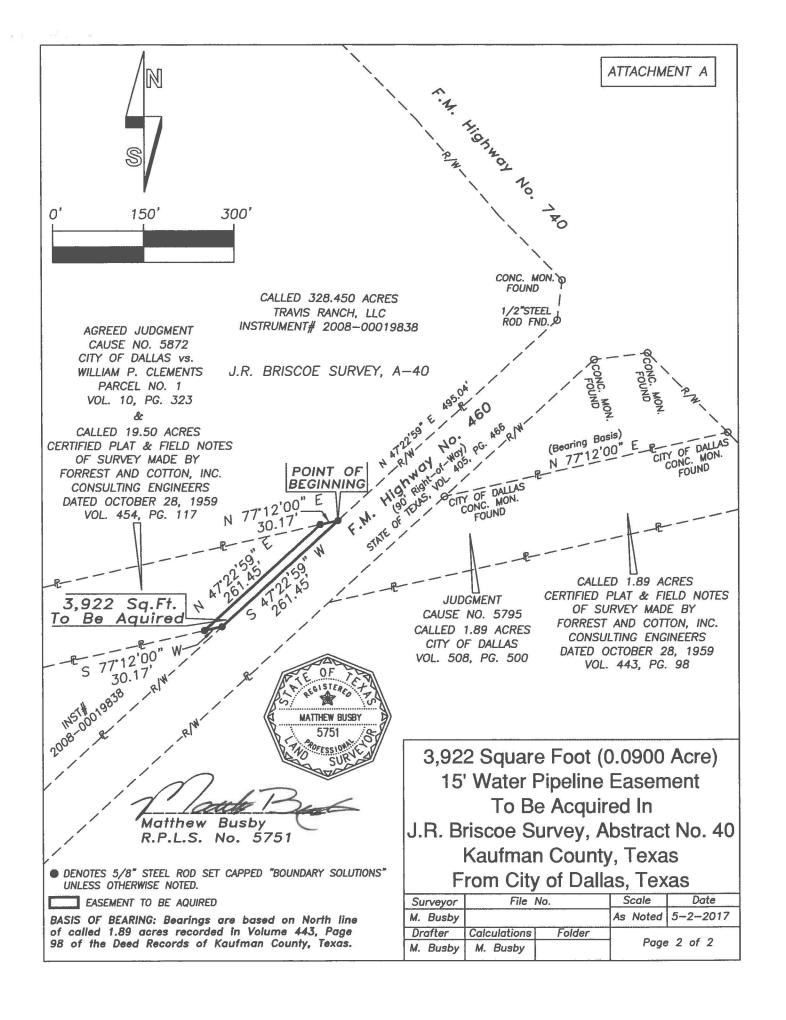
THENCE South 77 degrees 12 minutes 00 seconds West, 30.17 feet along the South line of said 19.50 acres to a 5/8 inch steel rod set capped "Boundary Solutions" for corner;

THENCE North 47 degrees 22 minutes 59 seconds East, 261.45 feet to a 5/8 inch steel rod set capped "Boundary Solutions" for corner on the North line of said 19.50 acres;

THENCE North 77 degrees 12 minutes 00 seconds East, 30.17 feet along the North line of said 19.50 acres to the POINT OF BEGINNING, containing 3,922 Square Feet, or 0.0900 acres of land.

BASIS OF BEARING: Bearings are based on North line of called 1.89 acres recorded in Volume 443, Page 98 of the Deed Records of Kaufman County, Texas.





#### **AGENDA ITEM #34**

STRATEGIC Mobility Solutions, Infrastructure, and Sustainability

PRIORITY:

AGENDA DATE: October 25, 2017

COUNCIL DISTRICT(S): 2

**DEPARTMENT:** Sustainable Development and Construction

CMO: Majed Al-Ghafry, 670-3302

MAPSCO: 46C

#### **SUBJECT**

An ordinance abandoning an access easement to GCG-RICCA JV, LLC, the abutting owner, containing approximately 1,050 square feet of land located near the intersection of Henderson Avenue and Victor Street; and authorizing the quitclaim - Revenue: \$10,5 00, plus the \$20 ordinance publication fee

#### **BACKGROUND**

This item authorizes the abandonment of an access easement to GCG-RICCA JV, LLC, the abutting owner. The area will be included with the property of the abutting owner for the construction of a multi-family development. The cost for this abandonment is the minimum processing fee pursuant to the Dallas City Code, therefore, no appraisal is required.

Notices were sent to 31 property owners located within 300 feet of the proposed abandonment area. There were 4 responses received in opposition to this request.

# PRIOR ACTION/REVIEW (COUNCIL, BOARDS, COMMISSIONS)

Information about this item will be provided to the Mobility Solutions, Infrastructure & Sustainability Committee on October 23, 2017.

## **FISCAL INFORMATION**

Revenue - \$10,500, plus the \$20 ordinance publication fee

#### OWNER

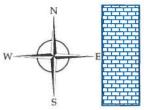
GCG-RICCA JV, LLC

John Ricca, Manager

# <u>MAP</u>

Attached





# **ABANDONMENT AREA**

ACCESS EASEMENT

Log #44912

<b>ORDINANCE</b>	NO.		
------------------	-----	--	--

An ordinance providing for the abandonment of an access easement located in City Block 1493 in the City of Dallas and County of Dallas, Texas; providing for the quitclaim thereof to GCG-RICCA JV, LLC; providing for the terms and conditions of the abandonment and quitclaim made herein; providing for barricading; providing for the indemnification of the City of Dallas against damages arising out of the abandonment herein; providing for the consideration to be paid to the City of Dallas; providing for the payment of the publication fee; and providing an effective date for this ordinance.

#### 000000

WHEREAS, the City Council of the City of Dallas, acting pursuant to law and upon the request and petition of GCG-RICCA JV, LLC, a Texas limited liability company, hereinafter referred to as GRANTEE, deems it advisable to abandon and quitclaim the hereinafter described tract of land to GRANTEE, and is of the opinion that, subject to the terms and conditions herein provided, said access easement is not needed for public use, and same should be abandoned and quitclaimed to GRANTEE, as hereinafter stated; and

**WHEREAS**, the City Council of the City of Dallas is of the opinion that the best interest and welfare of the public will be served by abandoning and quitclaiming the same to **GRANTEE** for the consideration and subject to the terms and conditions hereinafter more fully set forth.

Now, Therefore,

#### BE IT ORDAINED BY THE CITY COUNCIL OF THE CITY OF DALLAS:

**SECTION 1.** That the tract of land described in Exhibit A, which is attached hereto and made a part hereof for all purposes, be and the same is abandoned, vacated and closed insofar as the right, title and interest of the public are concerned; subject, however, to the conditions hereinafter more fully set out.

ML/44912 1

**SECTION 2.** That for and in monetary consideration of the sum of **TEN THOUSAND FIVE HUNDRED AND NO/100 DOLLARS (\$10,500.00)** paid by **GRANTEE**, and the further consideration described in Sections 8, 9, 10 and 11, the City of Dallas does by these presents **FOREVER QUITCLAIM** unto the said **GRANTEE**, subject to the conditions, reservations, and exceptions hereinafter made and with the restrictions and upon the covenants below stated, all of its right, title and interest in and to the certain tract of land hereinabove described in Exhibit A. **TO HAVE AND TO HOLD** all of such right, title and interest in and to the property and premises, subject aforesaid, together with all and singular the rights, privileges, hereditaments and appurtenances thereto in any manner belonging unto the said **GRANTEE** forever.

**SECTION 3.** That upon payment of the monetary consideration set forth in Section 2, **GRANTEE** accepts the terms, provisions, and conditions of this ordinance.

**SECTION 4.** That the Chief Financial Officer is hereby authorized to deposit the sum paid by **GRANTEE** pursuant to Section 2 above in the General Fund, Fund 0001, Department DEV, Balance Sheet 0519 and Department of Sustainable Development and Construction-Real Estate Division shall be reimbursed for the cost of obtaining the legal description, appraisal and other administrative costs incurred. The reimbursement proceeds shall be deposited in the General Fund, Fund 0001, Department DEV, Unit 1183, Object 5011 and any remaining proceeds shall be transferred to the General Capital Reserve Fund, Fund 0625, Department BMS, Unit 8888, Revenue Code 8416.

**SECTION 5.** That the abandonment and quitclaim provided for herein are made subject to all present zoning and deed restrictions, if the latter exist, and are subject to all existing easement rights of others, if any, whether apparent or non-apparent, aerial, surface, underground or otherwise and are further subject to the conditions contained in Exhibit B, which is attached hereto and made a part hereof for all purposes.

**SECTION 6.** That the terms and conditions contained in this ordinance shall be binding upon **GRANTEE**, its successors and assigns.

**SECTION 7.** That the abandonment and quitclaim provided for herein shall extend only to the public right, title, easement and interest, and shall be construed to extend only to

ML/44912 2

#### **SECTION 7.** (continued)

that interest the Governing Body of the City of Dallas may legally and lawfully abandon and vacate.

SECTION 8. That as a condition of this abandonment and as a part of the consideration for the quitclaim to GRANTEE herein, GRANTEE, its successors and assigns, agree to indemnify, defend, release and hold harmless the City of Dallas as to any and all claims for damages, fines, penalties, costs or expenses to persons or property that may arise out of, or be occasioned by or from: (i) the use and occupancy of the area described in Exhibit A by GRANTEE, its successors and assigns; (ii) the presence, generation, spillage, discharge, release, treatment or disposition of any Hazardous Substance on or affecting the area set out in Exhibit A; (iii) all corrective actions concerning any discovered Hazardous Substances on or affecting the area described in Exhibit A, which GRANTEE, its successors and assigns, agree to undertake and complete in accordance with applicable federal, state and local laws and regulations; and (iv) the abandonment, closing, vacation and quitclaim by the City of Dallas of the area set out in Exhibit A. **GRANTEE**, its successors and assigns, hereby agree to defend any and all suits, claims, or causes of action brought against the City of Dallas on account of same, and discharge any judgment or judgments that may be rendered against the City of Dallas in connection therewith. For purposes hereof, "Hazardous Substance" means the following: (a) any "hazardous substances" under the Comprehensive Environmental Response, Compensation, and Liability Act, 42 U.S.C. Section 9601 et seq., as amended; (b) any "hazardous substance" under the Texas Hazardous Substances Spill Prevention and Control Act, TEX. WATER CODE, Section 26.261 et seq., as amended; (c) petroleum or petroleum-based products (or any derivative or hazardous constituents thereof or additives thereto), including without limitation, fuel and lubricating oils; (d) any "hazardous chemicals" or "toxic chemicals" under the Occupational Safety and Health Act, 29 U.S.C. Section 651 et seq., as amended; (e) any "hazardous waste" under the Resource Conservation and Recovery Act, 42 U.S.C. Section 6901 et seq., as amended; and (f) any "chemical substance" under the Toxic Substance Control Act, 15 U.S.C. Section 2601 et seq., as amended.

ML/44912 3

#### **SECTION 8.** (continued)

References to particular acts or codifications in this definition include all past and future amendments thereto, as well as applicable rules and regulations as now or hereafter promulgated thereunder.

**SECTION 9.** That as a condition of this abandonment and as a part of the consideration for the quitclaim made herein, **GRANTEE** shall file a final replat of the adjoining properties prior to the issuance of any building permits affecting the tract of land abandoned and quitclaimed herein. This final replat shall be recorded by **GRANTEE** in the official real property records of the county in which the abandoned area is located after its approval by the City Plan Commission of the City of Dallas.

**SECTION 10.** That as a condition of this abandonment and as part of the consideration for the quitclaim made herein, **GRANTEE** shall contact the Texas Excavation Safety System (Texas811) to have facilities marked and located within affected easements before any excavations are started.

**SECTION 11.** That as a condition of this abandonment and as a part of the consideration for the quitclaim made herein, **GRANTEE** shall, immediately upon the passage of this ordinance, close, barricade and/or place signs in the area described in Exhibit A in accordance with detailed plans approved by the Director of Department of Sustainable Development and Construction. **GRANTEE's** responsibility for keeping the area described in Exhibit A closed, barricaded and/or the signs in place shall continue until the street improvements and intersection returns are removed by **GRANTEE**, its successors and assigns, to the satisfaction of the Director of Department of Sustainable Development and Construction.

**SECTION 12.** That the City Secretary is hereby authorized and directed to certify a copy of this ordinance for recordation in the official real property records of the county in which the abandonment area is located, which certified copy shall be delivered to the Director of Department of Sustainable Development and Construction, or designee. Upon receipt of the monetary consideration set forth in Section 2, plus the fee for the publishing of this ordinance, which **GRANTEE** shall likewise pay, the Director of Department of Sustainable Development and Construction, or designee: (i) shall deliver

ML/44912 4

#### **SECTION 12.** (continued)

to GRANTEE a certified copy of this ordinance, and (ii) is authorized to and shall prepare and deliver a QUITCLAIM DEED with regard to the area abandoned herein, to GRANTEE hereunder, same to be executed by the City Manager on behalf of the City of Dallas, attested by the City Secretary and approved as to form by the City Attorney. The Director of Department of Sustainable Development and Construction, or designee, shall be the sole source for receiving certified copies of this ordinance for one year after its passage.

**SECTION 13.** That this contract is designated as Contract No. DEV-2017-00002726.

SECTION 14. That this ordinance shall take effect immediately from and after its passage and publication in accordance with the provisions of the Charter of the City of Dallas, and it is accordingly so ordained.

APPROVED AS TO FORM: LARRY E. CASTO, City Attorney

DAVID COSSUM, Director

Department of Sustainable Development and

Construction

Passed

ML/44912 5

# 15' ACCESS EASEMENT ABANDONMENT PART OF LOT 1A, BLOCK 1493 SWALWELL ADDITION ROBERT MOORE SURVEY, ABSTRACT NO. 999 CITY OF DALLAS, DALLAS COUNTY, TEXAS

BEING a 1,050 square feet or 0.024 acre tract of land situated in the Robert Moore Survey, Abstract No. 999 in the City of Dallas, Dallas County, Texas, being a part of Lot 1A, Block 1493 of Swalwell Addition, an addition to the City of Dallas, Dallas County, Texas according to the plat thereof recorded in Volume 2001137, Page 920, Deed Records, Dallas County, Texas and same being conveyed to GCG-Ricca JV, LLC by Warranty Deed with Vendor's Lien recorded in Instrument No. 201600189973, Official Public Records, Dallas County, Texas, and being more particularly described by metes and bounds as follows:

COMMENCING at a 5/8 inch iron rod found (Controlling Monument) at the westerly corner of said GCG-Ricca tract and being the southerly corner of Lot 15, Block B/1488, of Bethurum Addition, an addition to the City of Dallas, Dallas County, Texas according to the map thereof recorded in Volume 1, Page 129, Map Records, Dallas County, Texas said iron rod found lying on the northeasterly right-of-way line of Henderson Avenue (Variable width right-of-way) Volume 1, Page 524 and Volume 562, Page 69, Map Records, Dallas County, Texas;

THENCE South 45 degrees 00 minutes 00 seconds East, along the northeasterly right-of-way line of said Henderson Avenue, a distance of 35.00 feet to the POINT OF BEGINNING and being the West corner of the herein described tract;

THENCE North 46 degrees 22 minutes 29 seconds East, departing said right-of-way, a distance of 70.00 feet to a point for the North corner of the herein described tract;

THENCE South 45 degrees 00 minutes 00 seconds East, departing a distance of 15.00 feet to a point for the East corner of the herein described tract;

THENCE South 46 degrees 22 minutes 29 seconds West, a distance of 70.00 feet to a point for the South corner of the herein described tract and lying on the northeasterly right-of-way line of said Henderson Avenue from which a 1/2 inch iron rod found (Controlling Monument) bears South 45 degrees 00 minutes 00 seconds East, a distance of 195.20';

THENCE North 45 degrees 00 minutes 00 seconds West, a distance of 15.00 feet to the POINT OF BEGINNING and containing 15.050 square feet or 0.024 of an acre of land.

Gary E. Johnson, R.P.L.S.# 5299

Bearing are based upon the deed recorded in Instrument No. 201600189973, Official Public Records, Dallas County, Texas, Basis of bearings is the northeast line of Henderson Avenue, (N 45°00'00" W).

SPRG NO:


(For SPRG use only)

8-25-17

Reviewed By: 6.5

Job# 1302725-6 Date: 1/16/2017 Revised 8/22/2017 Drawn by: JWR Page 1 of 3

TEXAS HERITAGE SURVEYING, INC. 10610 Metric Drive, Suite 124, Dallas, TX 75243 Office 214-340-9700 Fax 214-340-9710 txheritage.com Firm No. 10169300



Office 214-340-9700 Fax 214-340-9710 txheritage.com Firm No. 10169300

bearings is the northeast line of Henderson Avenue, (N 45°00'00" W).

Drawn by: JWR Page 2 of 3 Scale: 1" =30

# 15' ACCESS EASEMENT ABANDONMENT PART OF LOT 1A, BLOCK 1493 SWALWELL ADDITION ROBERT MOORE SURVEY, ABSTRACT NO. 999 CITY OF DALLAS, DALLAS COUNTY, TEXAS

EASEMENT LINE TABLE		
LINE#	LENGTH	DIRECTION
L1	35.00'	S45°00'00"E
L2	70.00'	N46°22'29"E
L3	15.00'	S45°00'00"E
L4	70.00'	S46°22'29"W
L5	15.00'	N45°00'00"W

(For SPRG use only)

Reviewed By: 6-5.

Date: 8-25-17

SPRG NO: 4183



### **EXHIBIT B**

#### ADDITIONAL ABANDONMENT PROVISIONS

That as a condition hereof, this abandonment is subject to any utilities or communication facilities, including without limitation water and wastewater lines, gas lines, and storm sewers, ("Facilities") presently located within the abandoned area described in Exhibit "A", owned and/or operated by the City of Dallas or any utility or communications company, public or private, ("Utility") and to the rights of any Utility for the use of the abandoned area for its Facilities. It is the intent of the foregoing to confirm and maintain and there is hereby reserved and excepted unto the City of Dallas, and not abandoned or conveyed hereunder, an easement (to which this abandonment is made expressly subject) over, upon, under, through, in, and across the abandoned area for each Utility for its respective Facilities located therein at the time of this abandonment, together with the right to make any subsequent alterations, additions, expansions, upgrades or modifications to such Facilities as may, from time to time be deemed necessary or convenient by the Utility owning and/or operating same. No buildings, structures (above or below ground) or trees shall be constructed or placed within the abandoned area without written consent of each affected Utility. Each Utility shall have the full right to remove and keep removed all or part of any buildings, fences, trees, or other improvements or growths which in any way may endanger or interfere with the construction, maintenance or efficiency of its respective Facilities lying within the abandoned area and shall at all times have the full right of ingress and egress to or from and upon the abandoned area for the purposes of reconstructing, removing, relocating, inspecting, patrolling, maintaining, expanding, upgrading, and/or adding to all or part of its Facilities without the necessity at any time of procuring the permission of anyone. The easement reserved hereunder and the conditions and restrictions to which this abandonment is subject shall remain for the benefit of the applicable Utility and/or operators of the Facilities until said Facilities are removed and relocated from the abandoned area. The relocation, removal or adjustment of any or all such Facilities, if made necessary by GRANTEE'S (whether one or more natural persons or legal entities) use of the abandonment area, shall be at the expense of GRANTEE herein, or GRANTEE'S successors and assigns. Should GRANTEE'S relocation or removal of the Facilities require the obtaining of new easements, the acquisition of same shall be at the expense of GRANTEE, GRANTEE'S successors and assigns. If any of the Facilities (or relocations thereof) are allowed to remain on any part of the abandoned area, the easements and buildings restrictions provided herein shall remain thereon. Upon removal or relocation of all of the Facilities, any easements reserved or created herein relating to such removed or relocated Facilities shall terminate, and any building restrictions herein created shall cease.

#### **AGENDA ITEM #35**

STRATEGIC Mobility Solutions, Infrastructure, and Sustainability

PRIORITY:

AGENDA DATE: October 25, 2017

COUNCIL DISTRICT(S): 13

**DEPARTMENT:** Sustainable Development and Construction

CMO: Majed Al-Ghafry, 670-3302

MAPSCO: 25Q

#### **SUBJECT**

An ordinance abandoning a utility easement to Stephen Todd Weissmueller and Julia M. Weissmueller, the abutting owners, containing approximately 1,875 square feet of land located near the intersection of Joyce Way and Edgemere Road - Revenue: \$5,400, plus the \$20 ordinance publication fee

#### **BACKGROUND**

This item authorizes the abandonment of a utility easement to Stephen Todd Weissmueller and Julia M. Weissmueller, the abutting owners. The area will be included with the property of the abutting owners for development of a single-family dwelling. The cost for this abandonment is the minimum processing fee pursuant to the Dallas City Code, therefore, no appraisal is required.

#### PRIOR ACTION/REVIEW (COUNCIL, BOARDS, COMMISSIONS)

Information about this item will be provided to the Mobility Solutions, Infrastructure & Sustainability Committee on October 23, 2017.

#### FISCAL INFORMATION

Revenue - \$5,400, plus the \$20 ordinance publication fee

#### **OWNERS**

Stephen Todd Weissmueller

Julia M. Weissmueller

#### <u>MAP</u>

Attached



ORDINANCE NO.	
---------------	--

An ordinance providing for the abandonment and relinquishment of a utility easement, located in City Block 2/5478 in the City of Dallas and County of Dallas, Texas; providing for the quitclaim thereof to Stephen Todd Weissmueller and Julia M. Weissmueller; providing for the terms and conditions of the abandonment, relinquishment and quitclaim made herein; providing for the indemnification of the City of Dallas against damages arising out of the abandonment herein; providing for the consideration to be paid to the City of Dallas; providing for the payment of the publication fee; and providing an effective date for this ordinance.

#### 0000000

WHEREAS, the City Council of the City of Dallas, acting pursuant to law and upon the request and petition of Stephen Todd Weissmueller and Julia M. Weissmueller, a married couple; hereinafter referred to collectively as **GRANTEE**, deems it advisable to abandon, relinquish and quitclaim the City of Dallas' right, title and interest in and to the hereinafter described tract of land to **GRANTEE**, and is of the opinion that, subject to the terms and conditions herein provided, said easement is no longer needed for municipal use, and same should be abandoned, relinquished and quitclaimed to **GRANTEE** as hereinafter provided, for the consideration hereinafter stated; and

**WHEREAS**, the City Council of the City of Dallas is of the opinion that the best interest and welfare of the City will be served by abandoning, relinquishing and quitclaiming the same to **GRANTEE** for the consideration and subject to the terms and conditions hereinafter more fully set forth.

Now, Therefore,

#### BE IT ORDAINED BY THE CITY COUNCIL OF THE CITY OF DALLAS:

**SECTION 1.** That the City of Dallas hereby abandons and relinquishes all of its right, title and interest in and to the tract of land described in Exhibit A, attached hereto and made a part hereof; subject, however, to the conditions hereinafter more fully set out.

**SECTION 2.** That for and in monetary consideration of the sum of **FIVE THOUSAND FOUR HUNDRED AND NO/100 (\$5,400.00) DOLLARS** paid by **GRANTEE**, and the further consideration described in Section 8, the City of Dallas does by these presents **FOREVER QUITCLAIM** unto the said **GRANTEE**, subject to the conditions, reservations, and exceptions hereinafter made and with the restrictions and upon the covenants below stated, all its right, title and interest in and to the certain tract or parcel of land hereinabove described in Exhibit A. **TO HAVE AND TO HOLD** all of such right, title and interest in and to the property and premises, subject aforesaid, together with all and singular the rights, privileges, hereditaments and appurtenances thereto in any manner belonging unto the said **GRANTEE** forever.

**SECTION 3.** That upon payment of the monetary consideration set forth in Section 2, **GRANTEE** accepts the terms, provisions, and conditions of this ordinance.

**SECTION 4**. That the Chief Financial Officer is hereby authorized to deposit the sum paid by **GRANTEE** pursuant to Section 2 above in the General Fund, Fund 0001, Department DEV, Balance Sheet 0519 and Department of Sustainable Development and Construction-Real Estate Division shall be reimbursed for the cost of obtaining the legal description, appraisal and other administrative costs incurred. The reimbursement proceeds shall be deposited in General Fund, Fund 0001, Department DEV, Unit 1183, Object 5011 and any remaining proceeds shall be transferred to the General Capital Reserve Fund, Fund 0625, Department BMS, Unit 8888, Revenue Code 8416.

**SECTION 5.** That the abandonment, relinquishment and quitclaim provided for herein are made subject to all present zoning and deed restrictions, if the latter exist, and are subject to all existing easement rights of others, if any, whether apparent or non-apparent, aerial, surface, underground or otherwise.

**SECTION 6.** That the terms and conditions contained in this ordinance shall be binding upon **GRANTEE**, their heirs and assigns.

**SECTION 7.** That the abandonment, relinquishment and quitclaim provided for herein shall extend only to that interest the Governing Body of the City of Dallas may legally and lawfully abandon, relinquish and quitclaim.

SECTION 8. That as a condition of this abandonment and as a part of the consideration for the quitclaim to **GRANTEE** herein, **GRANTEE**, their heirs and assigns, agree to indemnify, defend, release and hold harmless the City of Dallas as to any and all claims for damages, fines, penalties, costs or expenses to persons or property that may arise out of, or be occasioned by or from: (i) the use and occupancy of the area described in Exhibit A by GRANTEE, their heirs and assigns; (ii) the presence, generation, spillage, discharge, release, treatment or disposition of any Hazardous Substance on or affecting the area set out in Exhibit A, (iii) all corrective actions concerning any discovered Hazardous Substances on or affecting the area described in Exhibit A, which **GRANTEE**, their heirs and assigns agree to undertake and complete in accordance with applicable federal, state and local laws and regulations; and (iv) the abandonment, closing, vacation and quitclaim by the City of Dallas of the area set out in Exhibit A. **GRANTEE**, their heirs and assigns hereby agree to defend any and all suits, claims, or causes of action brought against the City of Dallas on account of same, and discharge any judgment or judgments that may be rendered against the City of Dallas in connection therewith. For purposes hereof, "Hazardous Substance" means the following: (a) any "hazardous substances" under the Comprehensive Environmental Response, Compensation, and Liability Act, 42 U.S.C. Section 9601 et seq., as amended; (b) any "hazardous substance" under the Texas Hazardous Substances Spill Prevention and Control Act, TEX. WATER CODE, Section 26.261 et seg., as amended; (c) petroleum or petroleum-based products (or any derivative or hazardous constituents thereof or additives thereto), including without limitation, fuel and lubricating oils; (d) any "hazardous chemicals" or "toxic chemicals" under the Occupational Safety and Health Act, 29 U.S.C. Section 651 et seq., as amended; (e) any "hazardous waste" under the Resource Conservation and Recovery Act, 42 U.S.C. Section 6901 et seg., as amended; and (f) any "chemical substance" under the Toxic Substance Control Act, 15 U.S.C. Section 2601 et seq., as amended. References to particular acts or codifications in this definition include all past and future amendments thereto, as well as applicable rules and regulations as now or hereafter promulgated thereunder.

SECTION 9. That the City Secretary is hereby authorized and directed to certify a copy of this ordinance for recordation in the Deed Records of Dallas County, Texas, which certified copy shall be delivered to the Director of Department of Sustainable Development and Construction, or designee. Upon receipt of the monetary consideration set forth in Section 2, plus the fee for the publishing of this ordinance, which GRANTEE shall likewise pay, the Director of Department of Sustainable Development and Construction, or designee shall deliver to GRANTEE a certified copy of this ordinance. The Director of Department of Sustainable Development and Construction, or designee, shall be the sole source for receiving certified copies of this ordinance for one year after its passage.

SECTION 10. That this contract is designated as Contract No. DEV-2016-00001335.

**SECTION 11.** That this ordinance shall take effect immediately from and after its passage and publication in accordance with the provisions of the Charter of the City of Dallas, and it is accordingly so ordained.

APPROVED AS TO FORM:	
LARRY E. CASTO, City Attorney	DAVID COSSUM, Director
	Department of Sustainable Development and
$\bigwedge$	Construction
BY:	BY: Mark Frock
Assistant City Attorney	Assistant Director
Passed .	

# 15' EASEMENT ABANDONMENT WALNUT CREST ADDITION PART OF LOT 1, BLOCK 2/5478,

F.P. SCRUGGS SURVEY, ABSTRACT NO. 1332 CITY OF DALLAS, DALLAS COUNTY, TEXAS

Being an 1,875 square foot (0.043 acre) tract of land situated in the F.P. Scruggs Survey, Abstract No. 1332, and being a part of Lot 1, in Block 2/5478, of Walnut Crest Addition, an Addition to the City of Dallas, Dallas County, Texas, according to the map recorded in Volume 9, Page 263, Map Records, Dallas County, Texas, same being part of that tract of land conveyed to Stephen Todd Weissmueller and Julia M. Weissmueller, by Warranty Deed recorded in Instrument No. 201700108609, Official Public Records, Dallas County, Texas, and being a part of a 15 foot easement created by said Walnut Crest Addition, and abandonment of said 15 foot easement being more particularly described by metes and bounds as follows:

BEGINNING at a 1/2 inch iron rod found at the common Northwest corner of Lot 2, Block 2/5478 of said Addition, and the Northeast corner of said Lot 1, Block 2/5478, said point being on the South right—of—way line of Joyce Way (40 foot right—of—way) created by map recorded in Volume 9, Page 263, Map Records, Dallas County, Texas;

THENCE South 01 degrees 58 degrees 14 seconds East, along the West line of said Lot 2, Block 2/5478, a distance of 124.75 feet to a point for corner on the North line of a 7.5 foot alley easement, created by map recorded in Volume 9, Page 263, Map Records, Dallas County, Texas, from which a 1 inch iron pipe found for witness has a bearing and distance of South 88 degrees 58 minutes 16 seconds East, 0.45 feet;

THENCE leaving said West line of Lot 2, Block 2/5478 and traversing through said Lot 1, Block 2/5478 as follows:

South 87 degrees 52 minutes 42 seconds West, along the North line of said 7.5 foot alley easement, a distance of 15.00 feet to a point for corner;

North 01 degrees 58 minutes 14 seconds West, a distance of 125.31 feet to a point for corner on the aforementioned South right—of—way line of Joyce Way;

THENCE East, along said South right—of—way line of Joyce Way, a distance of 15.01 feet to the POINT OF BEGINNING and containing 1,875 square feet or 0.043 acres of land.

(For SPRG use only)

Reviewed By: A.Rodiguez
Date: \$13017

SPRG No.:

4240

GENERAL NOTES:

1) ASSUMED BEARING, (EAST), ARE BASED ON WALNUT CREST ADDITION, VOL. 9, PG. 263, M.R.D.C.T.



CBG Surveying, Inc.

PLANNING SURVEYING

12025 Shiloh Road • Suite 230 Dallas, Texas 75228
P 214.349.9485 F 214.349.2216
Firm No. 10168800
www.cbgdfw.com

SHEET 1 OF 2 JOB NO. 1623465-01 DRAWN BY: JA/MC DATE: 08/22/17


CONNALLY

R.P.L.S. NO. 5513

## 15' EASEMENT ABANDONMENT WALNUT CREST ADDITION

Exhibit A

PART OF LOT 1, BLOCK 2/5478, F.P. SCRUGGS SURVEY, ABSTRACT NO. 1332 CITY OF DALLAS, DALLAS COUNTY, TEXAS



CBG Surveying, Inc.

PLANNING • SURVEYING

12025 Shiloh Road • Suite 230 • Dallas, Texas 75228
P 214.349.9485 • F 214.349.2216
Firm No. 10168800
www.cbgdfw.com

SHEET 2 OF 2 JOB NO. 1623465-01 DRAWN BY: JA/MC DATE: 08/22/17

#### **AGENDA ITEM #36**

STRATEGIC Mobility Solutions, Infrastructure, and Sustainability

PRIORITY:

AGENDA DATE: October 25, 2017

COUNCIL DISTRICT(S): 13

**DEPARTMENT:** Sustainable Development and Construction

CMO: Majed Al-Ghafry, 670-3302

MAPSCO: 24Q

#### **SUBJECT**

An ordinance abandoning a portion of a floodway easement to R. Holt Lunsford and Kaye Dawn Lunsford, the abutting owners, containing approximately 8,878 square feet of land located near the intersection of Meadowood Road and Walnut Hill Lane - Revenue: \$5,400, plus the \$20 ordinance publication fee

#### **BACKGROUND**

This item authorizes the abandonment of a portion of a floodway easement to R. Holt Lunsford and Kaye Dawn Lunsford, the abutting owners. The area will be included with the property of the abutting owners to construct a residential swimming pool. The cost for this abandonment is the minimum processing fee pursuant to the Dallas City Code, therefore, no appraisal is required.

#### PRIOR ACTION/REVIEW (COUNCIL, BOARDS, COMMISSIONS)

Information about this item will be provided to the Mobility Solutions, Infrastructure & Sustainability Committee on October 23, 2017.

#### FISCAL INFORMATION

Revenue - \$5,400, plus the \$20 ordinance publication fee

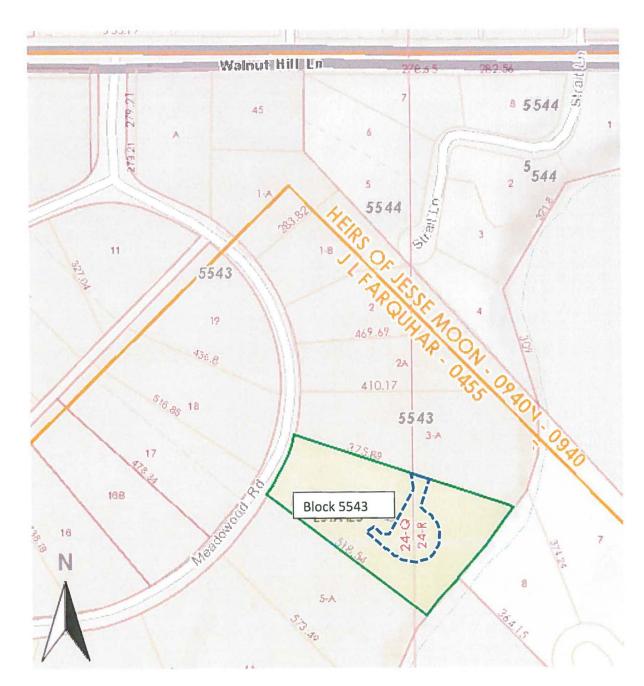
#### **OWNERS**

R. Holt Lunsford

Kaye Dawn Lunsford

#### <u>MAP</u>

Attached



Abandonment area:

ORDINANCE NO.	
---------------	--

An ordinance providing for the abandonment and relinquishment of a portion of a floodway easement, located in City Block 5543 in the City of Dallas and County of Dallas, Texas; providing for the quitclaim thereof to R. Holt Lunsford and Kaye Dawn Lunsford; providing for the terms and conditions of the abandonment, relinquishment and quitclaim made herein; providing for the indemnification of the City of Dallas against damages arising out of the abandonment herein; providing for the consideration to be paid to the City of Dallas; providing for the payment of the publication fee; and providing an effective date for this ordinance.

#### 0000000

WHEREAS, the City Council of the City of Dallas, acting pursuant to law and upon the request and petition of R. Holt Lunsford, an individual and Kaye Dawn Lunsford, an individual; hereinafter referred to collectively as GRANTEE, deems it advisable to abandon, relinquish and quitclaim the City of Dallas' right, title and interest in and to the hereinafter described tract of land to GRANTEE, and is of the opinion that, subject to the terms and conditions herein provided, said easement is no longer needed for municipal use, and same should be abandoned, relinquished and quitclaimed to GRANTEE as hereinafter provided, for the consideration hereinafter stated; and WHEREAS, the City Council of the City of Dallas is of the opinion that the best interest and welfare of the City will be served by abandoning, relinquishing and quitclaiming the same to GRANTEE for the consideration and subject to the terms and conditions hereinafter more fully set forth.

#### Now, Therefore,

#### BE IT ORDAINED BY THE CITY COUNCIL OF THE CITY OF DALLAS:

**SECTION 1.** That the City of Dallas hereby abandons and relinquishes all of its right, title and interest in and to the tract of land described in Exhibit A, attached hereto and made a part hereof; subject, however, to the conditions hereinafter more fully set out.

**SECTION 2.** That for and in monetary consideration of the sum of **FIVE THOUSAND FOUR HUNDRED AND NO/100 (\$5,400.00) DOLLARS** paid by **GRANTEE**, and the further consideration described in Section 8, the City of Dallas does by these presents **FOREVER QUITCLAIM** unto the said **GRANTEE**, subject to the conditions, reservations, and exceptions hereinafter made and with the restrictions and upon the covenants below stated, all its right, title and interest in and to the certain tract or parcel of land hereinabove described in Exhibit A. **TO HAVE AND TO HOLD** all of such right, title and interest in and to the property and premises, subject aforesaid, together with all and singular the rights, privileges, hereditaments and appurtenances thereto in any manner belonging unto the said **GRANTEE** forever.

**SECTION 3.** That upon payment of the monetary consideration set forth in Section 2, **GRANTEE** accepts the terms, provisions, and conditions of this ordinance.

**SECTION 4.** That the Chief Financial Officer is hereby authorized to deposit the sum paid by **GRANTEE** pursuant to Section 2 above in the General Fund, Fund 0001, Department DEV, Balance Sheet 0519 and Department of Sustainable Development and Construction-Real Estate Division shall be reimbursed for the cost of obtaining the legal description, appraisal and other administrative costs incurred. The reimbursement proceeds shall be deposited in General Fund, Fund 0001, Department DEV, Unit 1183, Object 5011 and any remaining proceeds shall be transferred to the General Capital Reserve Fund, Fund 0625, Department BMS, Unit 8888, Revenue Code 8416.

**SECTION 5.** That the abandonment, relinquishment and quitclaim provided for herein are made subject to all present zoning and deed restrictions, if the latter exist, and are subject to all existing easement rights of others, if any, whether apparent or non-apparent, aerial, surface, underground or otherwise.

**SECTION 6.** That the terms and conditions contained in this ordinance shall be binding upon **GRANTEE**, their heirs and assigns.

**SECTION 7.** That the abandonment, relinquishment and quitclaim provided for herein shall extend only to that interest the Governing Body of the City of Dallas may legally and lawfully abandon, relinquish and quitclaim.

SECTION 8. That as a condition of this abandonment and as a part of the consideration for the quitclaim to **GRANTEE** herein, **GRANTEE**, their heirs and assigns, agree to indemnify, defend, release and hold harmless the City of Dallas as to any and all claims for damages, fines, penalties, costs or expenses to persons or property that may arise out of, or be occasioned by or from: (i) the use and occupancy of the area described in Exhibit A by GRANTEE, their heirs and assigns; (ii) the presence, generation, spillage, discharge, release, treatment or disposition of any Hazardous Substance on or affecting the area set out in Exhibit A, (iii) all corrective actions concerning any discovered Hazardous Substances on or affecting the area described in Exhibit A, which **GRANTEE**, their heirs and assigns agree to undertake and complete in accordance with applicable federal, state and local laws and regulations; and (iv) the abandonment, closing, vacation and quitclaim by the City of Dallas of the area set out in Exhibit A. **GRANTEE**, their heirs and assigns hereby agree to defend any and all suits, claims, or causes of action brought against the City of Dallas on account of same, and discharge any judgment or judgments that may be rendered against the City of Dallas in For purposes hereof, "Hazardous Substance" means the connection therewith. following: (a) any "hazardous substances" under the Comprehensive Environmental Response, Compensation, and Liability Act, 42 U.S.C. Section 9601 et seq., as amended; (b) any "hazardous substance" under the Texas Hazardous Substances Spill Prevention and Control Act, TEX. WATER CODE, Section 26.261 et seg., as amended; (c) petroleum or petroleum-based products (or any derivative or hazardous constituents thereof or additives thereto), including without limitation, fuel and lubricating oils; (d) any "hazardous chemicals" or "toxic chemicals" under the Occupational Safety and Health Act, 29 U.S.C. Section 651 et seq., as amended; (e) any "hazardous waste" under the Resource Conservation and Recovery Act, 42 U.S.C. Section 6901 et seg., as amended; and (f) any "chemical substance" under the Toxic Substance Control Act, 15 U.S.C. Section 2601 et seq., as amended. References to particular acts or codifications in this definition include all past and future amendments thereto, as well as applicable rules and regulations as now or hereafter promulgated thereunder.

SECTION 9. That the City Secretary is hereby authorized and directed to certify a copy of this ordinance for recordation in the Deed Records of Dallas County, Texas, which certified copy shall be delivered to the Director of Department of Sustainable Development and Construction, or designee. Upon receipt of the monetary consideration set forth in Section 2, plus the fee for the publishing of this ordinance, which GRANTEE shall likewise pay, the Director of Department of Sustainable Development and Construction, or designee shall deliver to GRANTEE a certified copy of this ordinance. The Director of Department of Sustainable Development and Construction, or designee, shall be the sole source for receiving certified copies of this ordinance for one year after its passage.

SECTION 10. That this ordinance is designated as Contract No. DEV-2017-00003818.

**SECTION 11.** That this ordinance shall take effect immediately from and after its passage and publication in accordance with the provisions of the Charter of the City of Dallas, and it is accordingly so ordained.

APPROVED AS TO FORM:	
LARRY E. CASTO, City Attorney	DAVID COSSUM, Director Department of Sustainable Development and Construction
BY: Assistant City Attorney	BY: Mark Pook Assistant Director
Passed .	

#### FLOODWAY EASEMENT ABANDONMENT

FINN ADDITION
LOT 4B, BLOCK 5543,
A CORRECTION PLAT OF LOT 4A, BLOCK 5543
MEADOWOOD ESTATES, SECTION ONE
JAMES L. FARQUHAR SURVEY, ABSTRACT NO. 455
CITY OF DALLAS, DALLAS COUNTY, TEXAS

#### Exhibit A

Being a 8,878 square feet or a 0.204 acre floodway easement abandonment located in the JAMES L. FARGUHAR SURVEY, Abstract No. 455, City of Dallas, Dallas County, Texas, and being part of Finn Addition, Lot 4B, Block 5543, a Correction Plat of Lot 4A, Block 5543, MEADOWOOD ESTATES, SECTION ONE, an Addition to the City of Dallas, Dallas County, Texas, according to the plat thereof recorded in Volume 96028, Page 751, Deed Records, Dallas County, Texas, and being the same tract of land described in Warranty Deed with Vendor's Lien to R. Holt Lunsford and Kaye Dawn Lunsford, recorded in Instrument No. 201500108616, Official Public Records, Dallas County, Texas, and being more particularly described as follows:

Commencing at a 1/2" iron rod found in the Southeast line of Meadowood Drive, a 50' right-of-way, as shown on Meadowood Estates Section One, recorded in Volume 6, Page 445, Map Records, Dallas County, Texas, at the North corner of said Lot 4B, Block 5543, same being the Southwest corner of Lot 3A, Block 5543, of Meadowood Estates, Section One, an Addition to the City of Dallas Dallas County, Texas, according to the plat thereof recorded in Volume 87164, Page 1066, Deed Records, Dallas County, Texas;

Thence South 72°35'00" East, along the North line of said Lot 4B, a distance of 358,70' to a 3" aluminum disk found for corner at the PLACE OF BEGINNING of the tract of land described herein;

Thence South 72°35'00" East, continuing along said North line, a distance of 27.07' to a 1/2" iron rod with a yellow plastic cap stamped "RPLS 5310" set for corner, said point being North 72°35'00" West, a distance of 181.50' from a 3/8" iron rod found for for reference;

Thence passing through said Lot 4B, Block 5543, the following (15) fifteen courses and distances:

- 1) South 12°51'48" West, a distance of 55.36' to a 1/2" iron rod with a yellow plastic cap stamped "RPLS 5310" set for corner;
- 2) South 41°46'38" East, a distance of 20.53' to a 1/2" iron rod with a yellow plastic cap stamped "RPLS 5310" set for corner;
- 3) South 24°34'52" East, a distance of 26.33' to a 1/2" iron rod with a yellow plastic cap stamped "RPLS 5310" set for corner;
- 4) South 01°05'00" West, a distance of 16.36' to a 1/2" iron rod with a yellow plastic cap stamped "RPLS 5310" set for corner;
- 5) South 41°14'37" West, a distance of 28.71' to a 1/2" iron rod with a yellow plastic cap stamped "RPLS 5310" set for corner;
- 6) South 49°12'12" West, a distance of 32.09' to a 1/2" iron rod with a yellow plastic cap stamped "RPLS 5310" set for corner and being the beginning of a non-tangent curve to the right, having a delta angle of 23°48'01", a radius of 116.33', and a chord bearing and distance of North 81°13'16" West, 47.98';
- 7) Northwesterly, along said curve to the right, an arc distance of 48.32' to a 1/2" iron rod with a yellow plastic cap stamped "RPLS 5310" set for corner;
- 8) North 60°36'25" West, a distance of 32.22' to a 1/2" iron rod with a yellow plastic cap stamped "RPLS 5310" set for corner;
- 9) North 64°12'01" West, a distance of 24.60' to a 1/2" iron rod with a yellow plastic cap stamped "RPLS 5310" set for corner;
- 10) North 25°47'59" East, a distance of 6.38' to a 1/2" iron rod with a yellow plastic cap stamped "RPLS 5310" set for corner;
- 11) South 74°59'14" East, a distance of 22.13' to a 3" aluminum disk found for corner;
- 12) North 78°25'16" East, a distance of 17.22' to a 1/2" iron rod with a yellow plastic cap stamped "RPLS 5310" set for corner;
- 13) North 40°12'40" East, a distance of 25.03' to a 1/2" iron rod with a yellow plastic cap stamped "RPLS 5310" set for comer;
- 14) North 34°50'25" East, a distance of 75.32' to a 1/2" iron rod with a yellow plastic cap stamped "RPLS 5310" set for corner;
- 15) North 03°50'03" East, a distance of 42.09' to the PLACE OF BEGINNING and containing 8,878 square feet or 0.204 of an acre of land.

BASIS OF BEARINGS IS THE NORTH LINE OF LOT 4B, BLOCK 5543, (S 72\*35'00" E.) FROM PLAT, VOL. 96028, PG 751, D R D C.T.



#### A&W SURVEYORS, INC.

REVIEWED BY:

DATE

SPRG NO

Professional Land Surveyors
TEXAS REGISTRATION NO. 100174-00
P.O. BOX 870029, MESQUITE, TX. 75187
PHONE: (972) 681-4975 FAX: (972) 681-4954
WWW.AWSURVEY.COM

Job Number: 17-1603

Date: 08-03-2017

Drafter: 517

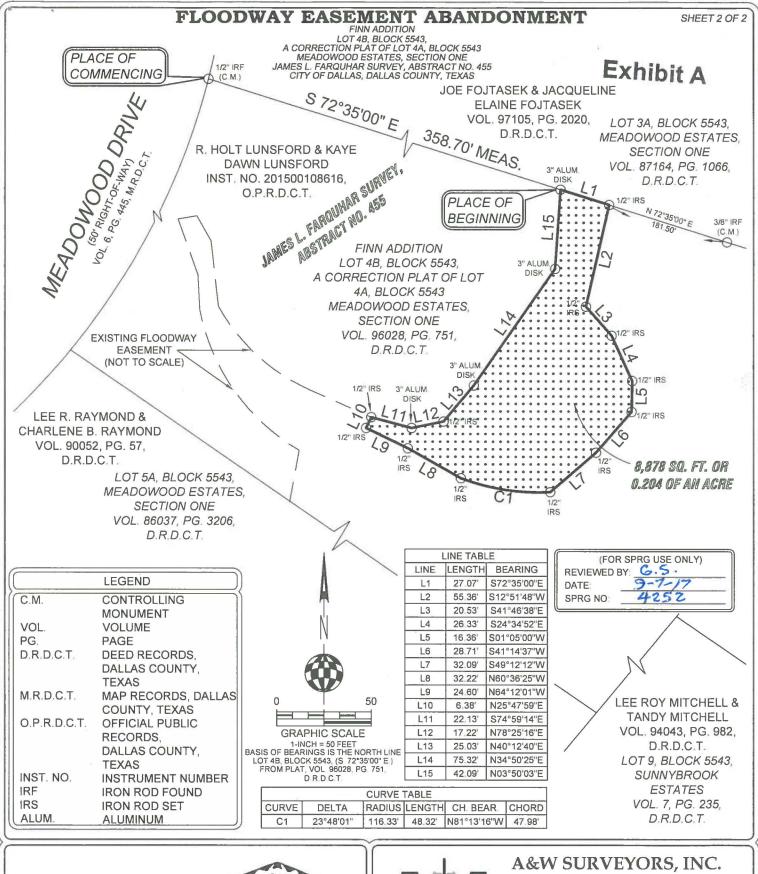
(FOR SPRG USE ONLY)

"A professional company operating in your best interest"

JOHN S. TURNER

#5310

John S. Turner, R.P.L.S. #5310







Professional Land Surveyors
TEXAS REGISTRATION NO. 100174-00
P.O. BOX 870029, MESQUITE, TX. 75187
PHONE: (972) 681-4975 FAX: (972) 681-4954
WWW.AWSURVEY.COM

Job Number: 17-1603 Date: 08-03-2017 Drafter: 517

"A professional company operating in your best interest"

#### **AGENDA ITEM #37**

STRATEGIC Mobility Solutions, Infrastructure, and Sustainability

PRIORITY:

AGENDA DATE: October 25, 2017

COUNCIL DISTRICT(S): 13

**DEPARTMENT:** Sustainable Development and Construction

CMO: Majed Al-Ghafry, 670-3302

MAPSCO: 26Z

#### **SUBJECT**

An ordinance abandoning a floodway easement and a floodway maintenance access easement to FWLB SKILLMAN, LP, the abutting owner, containing a total of approximately 51,408 square feet of land located near the intersection of Skillman and Larmanda Streets - Revenue: \$5,400, plus the \$20 ordinance publication fee

#### **BACKGROUND**

This item authorizes the abandonment of a floodway easement and a floodway maintenance access easement to FWLB SKILLMAN, LP, the abutting owner. The area will be included with the property of the abutting owner for the construction of a car wash. The cost for these abandonments is the minimum processing fee pursuant to the Dallas City Code, therefore, no appraisal is required.

#### PRIOR ACTION/REVIEW (COUNCIL, BOARDS, COMMISSIONS)

Information about this item will be provided to the Mobility Solutions, Infrastructure & Sustainability Committee on October 23, 2017.

#### **FISCAL INFORMATION**

Revenue - \$5,400, plus the \$20 ordinance publication fee

#### OWNER

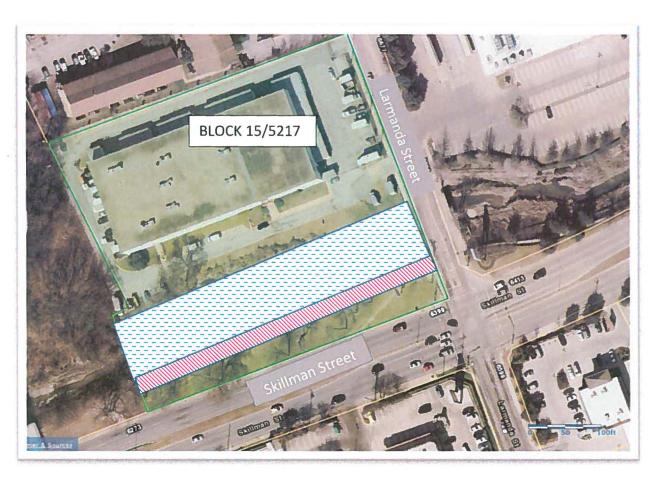
**FWLB SKILLMAN, LP** 

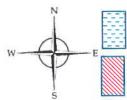
FWLB, LLC

Frank Nuchereno, Manager

#### <u>MAP</u>

Attached





#### FLOODWAY EASEMENT ABANDONMENT AREA

FLOODWAY MAINTENANCE ACCESS EASEMENT ABANDONMENT AREA

ORDINANCE NO.	
---------------	--

An ordinance providing for the abandonment and relinquishment of a floodway easement and a floodway maintenance access easement, located in City Block 15/5217 in the City of Dallas and County of Dallas, Texas; providing for the quitclaim thereof to FWLB SKILLMAN, LP; providing for the terms and conditions of the abandonment, relinquishment and quitclaim made herein; providing for the conveyance of a new easement to the City of Dallas and relocation of existing facilities; providing for the indemnification of the City of Dallas against damages arising out of the abandonments herein; providing for the consideration to be paid to the City of Dallas; providing a future effective date for the abandonment, relinquishment and quitclaim made herein; providing for the payment of the publication fee; and providing an effective date for this ordinance.

#### 000000

WHEREAS, the City Council of the City of Dallas, acting pursuant to law and upon the request and petition of FWLB SKILLMAN, LP, a Texas limited partnership; hereinafter referred to as GRANTEE, deems it advisable to abandon, relinquish and quitclaim the City of Dallas' right, title and interest in and to the hereinafter described tract of land to GRANTEE, and is of the opinion that, subject to the terms and conditions herein provided, said easement is no longer needed for municipal use, and same should be abandoned, relinquished and quitclaimed to GRANTEE as hereinafter provided, for the consideration hereinafter stated; and

**WHEREAS**, the City Council of the City of Dallas is of the opinion that the best interest and welfare of the City will be served by abandoning, relinquishing and quitclaiming the same to **GRANTEE** for the consideration and subject to the terms and conditions hereinafter more fully set forth.

Now, Therefore,

BE IT ORDAINED BY THE CITY COUNCIL OF THE CITY OF DALLAS:

**SECTION 1.** That the City of Dallas hereby abandons and relinquishes all of its right, title and interest in and to the tract of land described in Exhibit A, attached hereto and made a part hereof; subject, however, to the conditions and future effective date hereinafter more fully set out.

**SECTION 2.** That for and in monetary consideration of the sum of **FIVE THOUSAND FOUR HUNDRED AND NO/100 (\$5,400.00) DOLLARS** paid by **GRANTEE**, and the further consideration described in Sections 8, and 9 the City of Dallas does by these presents **FOREVER QUITCLAIM** unto the said **GRANTEE**, subject to the conditions, reservations, future effective date and exceptions hereinafter made and with the restrictions and upon the covenants below stated, all its right, title and interest in and to the certain tracts or parcels of land hereinabove described in Exhibit A. **TO HAVE AND TO HOLD** all of such right, title and interest in and to the property and premises, subject aforesaid, together with all and singular the rights, privileges, hereditaments and appurtenances thereto in any manner belonging unto the said **GRANTEE** forever.

**SECTION 3.** That upon payment of the monetary consideration set forth in Section 2, **GRANTEE** accepts the terms, provisions, and conditions of this ordinance.

**SECTION 4.** That the Chief Financial Officer is hereby authorized to deposit the sum paid by **GRANTEE** pursuant to Section 2 above in the General Fund, Fund 0001, Department DEV, Balance Sheet 0519 and Department of Sustainable Development and Construction-Real Estate Division shall be reimbursed for the cost of obtaining the legal description, appraisal and other administrative costs incurred. The reimbursement proceeds shall be deposited in General Fund, Fund 0001, Department DEV, Unit 1183, Object 5011 and any remaining proceeds shall be transferred to the General Capital Reserve Fund, Fund 0625, Department BMS, Unit 8888, Revenue Code 8416.

**SECTION 5.** That the abandonment, relinquishment and quitclaim provided for herein are made subject to all present zoning and deed restrictions, if the latter exist, and are subject to all existing easement rights of others, if any, whether apparent or non-apparent, aerial, surface, underground or otherwise.

**SECTION 6.** That the terms and conditions contained in this ordinance shall be binding upon **GRANTEE**, its successors and assigns.

**SECTION 7.** That the abandonment, relinquishment and quitclaim provided for herein shall extend only to that interest the Governing Body of the City of Dallas may legally and lawfully abandon, relinquish and quitclaim.

**SECTION 8.** That as a condition of this abandonment and as a part of the consideration for the quitclaim to GRANTEE herein, GRANTEE, its successors and assigns, agree to indemnify, defend, release and hold harmless the City of Dallas as to any and all claims for damages, fines, penalties, costs or expenses to persons or property that may arise out of, or be occasioned by or from: (i) the use and occupancy of the areas described in Exhibit A by GRANTEE, its successors and assigns; (ii) the presence, generation, spillage, discharge, release, treatment or disposition of any Hazardous Substance on or affecting the areas set out in Exhibit A; (iii) all corrective actions concerning any discovered Hazardous Substances on or affecting the areas described in Exhibit A, which **GRANTEE**, its successors and assigns agree to undertake and complete in accordance with applicable federal, state and local laws and regulations; and (iv) the abandonment, closing, vacation and quitclaim by the City of Dallas of the areas set out in Exhibit A. **GRANTEE**, its successors and assigns hereby agree to defend any and all suits, claims, or causes of action brought against the City of Dallas on account of same, and discharge any judgment or judgments that may be rendered against the City of Dallas in connection therewith. For purposes "Hazardous Substance" means the following: (a) any "hazardous substances" under the Comprehensive Environmental Response, Compensation, and Liability Act, 42 U.S.C. Section 9601 et seq., as amended; (b) any "hazardous substance" under the Texas Hazardous Substances Spill Prevention and Control Act, TEX. WATER CODE, Section 26.261 et seq., as amended; (c) petroleum or petroleum-based products (or any derivative or hazardous constituents thereof or additives thereto), including without limitation, fuel and lubricating oils; (d) any "hazardous chemicals" or "toxic chemicals" under the Occupational Safety and Health Act, 29 U.S.C. Section 651 et seq., as amended; (e) any "hazardous waste" under the Resource Conservation and Recovery Act, 42 U.S.C. Section 6901 et seg., as amended; and (f) any "chemical substance"

#### **SECTION 8.** (continued)

under the Toxic Substance Control Act, 15 U.S.C. Section 2601 et seq., as amended. References to particular acts or codifications in this definition include all past and future amendments thereto, as well as applicable rules and regulations as now or hereafter promulgated thereunder.

**SECTION 9.** That as a condition of this abandonment and as part of the consideration for the quitclaim to **GRANTEE** herein, **GRANTEE** shall obtain approval of fill permit from City of Dallas Trinity Watershed Management (TWM) and approval of engineering plans from City Engineering.

**SECTION 10.** That this abandonment, relinquishment and quitclaim of the City's right, title and interest in and to said portions of a floodway easement and a floodway maintenance access easement shall not become effective until and unless: (i) the existing installations and facilities are relocated, at **GRANTEE's** expense, to the new easement, to be provided by **GRANTEE** and acceptable to the Director of Department of Sustainable Development and Construction, as is hereinafter provided; and (ii) plans for the construction and relocation of installations within the new easement are approved by the Director of Department of Sustainable Development and Construction; and (iii) said construction and relocation of installations are completed, approved and accepted in writing by the Director of Department of Sustainable Development and Construction. **GRANTEE** will grant the new easement at no cost consideration to the City and all work shall be done at the sole cost of **GRANTEE** and to the satisfaction of the Director of Department of Sustainable Development and Construction. Failure to relocate to the new easement in accordance with the terms of the section shall render this ordinance null and void and of no further effect.

**SECTION 11.** That the City Secretary is hereby authorized and directed to certify a copy of this ordinance for recordation in the Deed Records of Dallas County, Texas, which certified copy shall be delivered to the Director of Department of Sustainable Development and Construction, or designee. Upon receipt of the monetary consideration set forth in Section 2, plus the fee for the publishing of this ordinance,

#### **SECTION 11.** (continued)

which **GRANTEE** shall likewise pay, the Director of Department of Sustainable Development and Construction, or designee shall deliver to **GRANTEE** a certified copy of this ordinance. The Director of Department of Sustainable Development and Construction, or designee, shall be the sole source for receiving certified copies of this ordinance for one year after its passage.

**SECTION 12.** That this contract is designated as Contract No. DEV-2017-00002297.

**SECTION 13.** That this ordinance shall take effect immediately from and after its passage and publication in accordance with the provisions of the Charter of the City of Dallas, and it is accordingly so ordained.

ADDDOVED AC TO FODAM	
APPROVED AS TO FORM:	
LARRY E. CASTO, City Attorney	DAVID COSSUM, Director
	Department of Sustainable Development and
$A \setminus A \setminus A \setminus A$	Construction
	10186
	BY: DVIJCUSCX
Assistant City Attorney	Assistant Director
Passed	

#### FLOODWAY EASEMENT **ABANDONMENT** LOT 1A. BLOCK 15/5217 RE-SUBDIVISION OF R.L. GUYER SUBDIVISION IN THE

W.P. WYCHE SURVEY, ABSTRACT NUMBER 1522 CITY OF DALLAS, DALLAS COUNTY, TEXAS

BEING a 1.026 (44,705 square feet) acre tract of land situated in the W. P. Wyche Survey, Abstract Number 1522, Dallas County, Texas, and being part of Lot 1A, Block 15/5217 of Re-Subdivision of R.L. Guyer Subdivision, Lots 1-9, City Block 15/5217, same being owned by FWLB Skillman, L.P. per that Special Warranty Deed recorded in Volume 2002244, Page 8216 of the Deed Records of Dallas County, Texas (D.R.D.C.T.), and being all of that 100-foot wide "Floodway Easement" per said plat of Lot 1A, Block 15/5217, and being more particularly described by metes and bounds as follows:

COMMENCING at a 5/8-inch iron rod found for the northeast corner of said Lot 1A, Block 15/5217, same being the southeast corner of that tract of land described in deed to Trail Meadows Partners I, L.P., as recorded in Instrument Number 200503640786 of the Official Public Records of Dallas County, Texas (O.P.R.D.C.T.), said iron rod being on the westerly right-of-way line of Larmanda Street (a called 60-foot wide public right-of-way through use, no deed of record found);

THENCE South 20 degrees 51 minutes 06 seconds East, along the common east line of said Lot 1A and said westerly line of Larmanda Street, a distance of 230.13 feet to a point (not monumented) for the POINT OF BEGINNING of the herein described tract;

THENCE South 20 degrees 51 minutes 06 seconds East, continuing along said common line, a distance of 100.18 feet to a point (not monumented) for corner;

THENCE South 65 degrees 41 minutes 16 seconds West, departing said common line and over and across said Lot 1A along the southerly line of said Floodway Easement, a distance of 446.91 to a point (not monumented) for corner on the common westerly line of said Lot 1A and the easterly line of the DART right-of-way (a variable width right-of-way, no deed of record found);

THENCE North 21 degrees 01 minute 06 seconds West, along said common line, a distance of 100.17 feet to a point (not monumented) for corner;

THENCE North 65 degrees 41 minutes 16 seconds East, departing said common line and over and across said Lot 1A along the northerly line of said Floodway Easement, a distance of 447.20 feet to the POINT OF BEGINNING and CONTAINING 44,705 square feet or 1.026 acres of land, more or less.

The Basis of Bearings is the Texas Coordinate System of 1983, North Central Zone (4202).

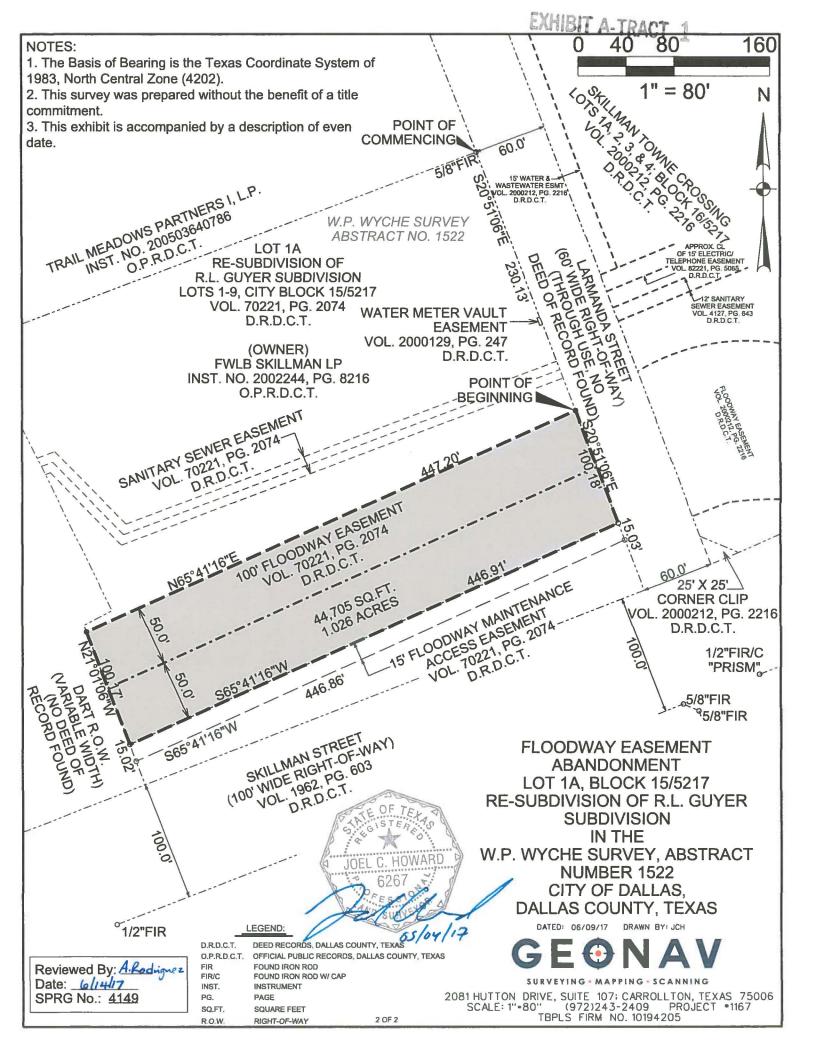
Joel C. Howard

Texas RPLS No. 6267

Reviewed By: A. Rodiguez

Date: (0/14/17

SPRG No.: 4149



### FLOODWAY MAINTENANCE ACCESS EASEMENT ABANDONMENT

#### EXHIBIT A-TRACT 2

LOT 1A, BLOCK 15/5217
RE-SUBDIVISION OF R.L. GUYER SUBDIVISION
IN THE
W.P. WYCHE SURVEY, ABSTRACT NUMBER 1522
CITY OF DALLAS,
DALLAS COUNTY, TEXAS

BEING a 0.1539 (6,703 square feet) acre tract of land situated in the W. P. Wyche Survey, Abstract Number 1522, Dallas County, Texas, and being part of Lot 1A, Block 15/5217 of Re-Subdivision of R.L. Guyer Subdivision, Lots 1-9, City Block 15/5217, same being owned by FWLB Skillman, L.P. per that Special Warranty Deed recorded in Volume 2002244, Page 8216 of the Deed Records of Dallas County, Texas (D.R.D.C.T.), and being all of that 15-foot wide "Floodway Maintenance Access Easement" per said plat of Lot 1A, Block 15/5217, and being more particularly described by metes and bounds as follows:

COMMENCING at a 5/8-inch iron rod found for the northeast corner of said Lot 1A, Block 15/5217, same being the southeast corner of that tract of land described in deed to Trail Meadows Partners I, L.P., as recorded in Instrument Number 200503640786 of the Official Public Records of Dallas County, Texas (O.P.R.D.C.T.), said iron rod being on the westerly right-of-way line of Larmanda Street (a called 60-foot wide public right-of-way through use, no deed of record found);

THENCE South 20 degrees 51 minutes 06 seconds East, along the common east line of said Lot 1A and said westerly line of Larmanda Street, a distance of 330.31 feet to a point (not monumented) for the POINT OF BEGINNING of the herein described tract;

THENCE South 20 degrees 51 minutes 06 seconds East, continuing along said common line, a distance of 15.03 feet to a point (not monumented) for corner;

THENCE South 65 degrees 41 minutes 16 seconds West, departing said common line and over and across said Lot 1A along the southerly line of said Floodway Maintenance Access Easement, a distance of 446.86 to a point (not monumented) for corner on the common westerly line of said Lot 1A and the easterly line of the DART right-of-way (a variable width right-of way, no deed of record found);

THENCE North 21 degrees 01 minute 06 seconds West, along said common line, a distance of 15.02 feet to a point (not monumented) for corner;

THENCE North 65 degrees 41 minutes 16 seconds East, departing said common line and over and across said Lot 1A along the northerly line of said Floodway Maintenance Access Easement, a distance of 446.91 feet to the POINT OF BEGINNING and CONTAINING 6,703 square feet or 0.1539 acres of land, more or less.

The Basis of Bearings is the Texas Coordinate System of 1983, North Central Zone (4202).

05/04/1.

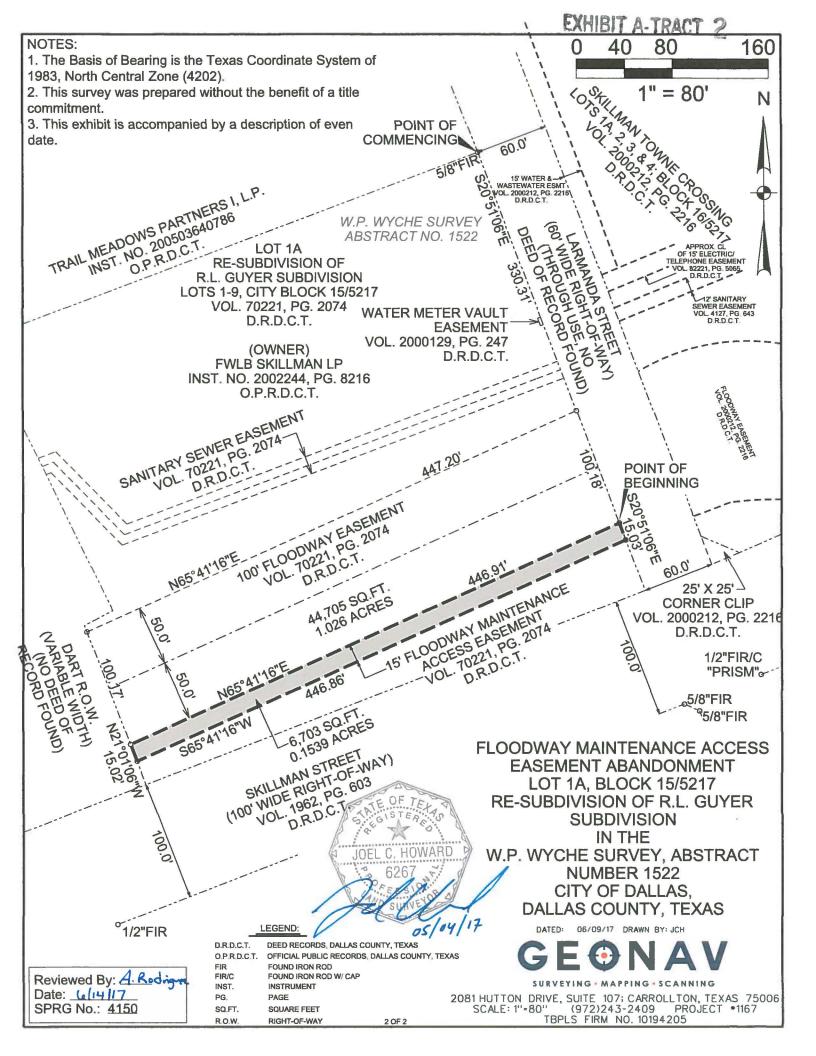
Joel C. Howard

Texas RPLS No. 6267

Reviewed By: A. Rodiguez

Date: 6/14/17

SPRG No.: 4150



#### **AGENDA ITEM #38**

STRATEGIC Mobility Solutions, Infrastructure, and Sustainability

PRIORITY:

AGENDA DATE: October 25, 2017

COUNCIL DISTRICT(S): All

**DEPARTMENT:** Water Utilities

CMO: Majed Al-Ghafry, 670-3302

MAPSCO: All

#### **SUBJECT**

Authorize a Joint Funding Agreement with the United States Geological Survey to continue the operation of stream flow and water quality gauging stations in the Trinity River basin, a pharmaceutical and personal care products water quality study, and a zebra mussel sampling study and reservoir water quality study on each of the reservoirs in Dallas' water supply system from November 1, 2017 through September 30, 2018 – Not to exceed \$779,600 - Financing: Water Utilities Current Funds (subject to annual appropriations)

#### **BACKGROUND**

The United States Geological Survey (USGS) provides basic water quality and flow monitoring data collection services throughout the United States. It is recognized as an unbiased agency whose data is unquestionably accepted by state and federal regulatory agencies.

The current cost-sharing agreement with the USGS includes monitoring water quality in the Trinity River. The City of Fort Worth, Trinity River Authority, Dallas County Park Cities Municipal Utility District, and Upper Trinity Regional Water District are also cost sharing partners in this agreement. This agreement also includes the operation and maintenance of stream flow stations. The stream flow data is used in operating Lake Grapevine, Lake Ray Hubbard, Lake Lewisville and Ray Roberts Lake. Dallas also participates in the collection of water quality monitoring at several stream flow and lake stations.

This agreement also includes the continuation of a pharmaceutical and personal care products water quality study on the Trinity River, as well as a zebra mussel sampling study and reservoir water quality study on Dallas' water supply reservoirs.

#### PRIOR ACTION/REVIEW (COUNCIL, BOARDS, COMMISSIONS)

Information about this item will be provided to the Mobility Solutions, Infrastructure & Sustainability Project Committee on October 23, 2017.

#### **FISCAL INFORMATION**

Water Utilities Current Funds - \$779,600 (subject to annual appropriations)

WHEREAS, the United States Geological Survey (USGS) has submitted a Joint Funding Agreement to continue the program from November 1, 2017 through September 30, 2018, with the City of Dallas' share of the cost at \$779,600. The total program cost of \$916,005 is to be shared between the USGS, City of Dallas, City of Fort Worth, Dallas County Park Cities Municipal Utility District, Upper Trinity Regional Water District and the Trinity River Authority; and

**WHEREAS,** a Joint Funding Agreement is the most cost-effective method for the City of Dallas to obtain the required data.

Now, Therefore,

#### BE IT RESOLVED BY THE CITY COUNCIL OF THE CITY OF DALLAS:

**SECTION 1.** That the City Manager is hereby authorized to sign a Joint Funding Agreement with the United States Geological Survey, approved as to form by the City Attorney, for the operation of stream flow and water quality gauging stations in the Trinity River basin, a pharmaceutical and personal care products water quality study, and a zebra mussel sampling study and reservoir water quality study on each of the reservoirs in Dallas' water supply system.

**SECTION 2.** That the Chief Financial Officer is hereby authorized to disburse funds in an amount not to exceed \$779,600 to the United States Geological Survey from the Water Utilities Current Fund, Fund 0100, Department DWU, Unit 7030, Object 3070, Encumbrance/Contract No. CX DWU-2017-00003912, Vendor 157940.

**SECTION 3.** That this resolution shall take effect immediately from and after its passage in accordance with the provisions of the Charter of the City of Dallas, and it is accordingly so resolved.

#### **AGENDA ITEM #39**

STRATEGIC Mobility Solutions, Infrastructure, and Sustainability

PRIORITY:

AGENDA DATE: October 25, 2017

**COUNCIL DISTRICT(S):** 6, Outside City Limits

**DEPARTMENT:** Water Utilities

CMO: Majed Al-Ghafry, 670-3302

MAPSCO: 1B S 11A N

#### **SUBJECT**

Authorize a thirty-year Wholesale Treated Water Contract with the City of Coppell to continue providing water services from November 18, 2017 through November 17, 2047 - Estimated Annual Revenue: \$3,920,411

#### **BACKGROUND**

This action is for authorization to enter into a new Wholesale Treated Water Contract with the City of Coppell, Texas. Coppell is currently receiving City of Dallas water services under an existing Wholesale Treated Water Contract that will expire on November 18, 2017.

The City of Coppell is located within Dallas Water Utilities' service area and desires to continue to purchase water services from the City of Dallas under the terms of a standard Wholesale Treated Water Contract.

#### PRIOR ACTION/REVIEW (COUNCIL, BOARDS, COMMISSIONS)

On November 18, 1987, City Council authorized a Wholesale Treated Water Contract with the City of Coppell to purchase wholesale water service from the City of Dallas for the period November 18, 1987 through November 17, 2017, by Resolution No. 87-3715.

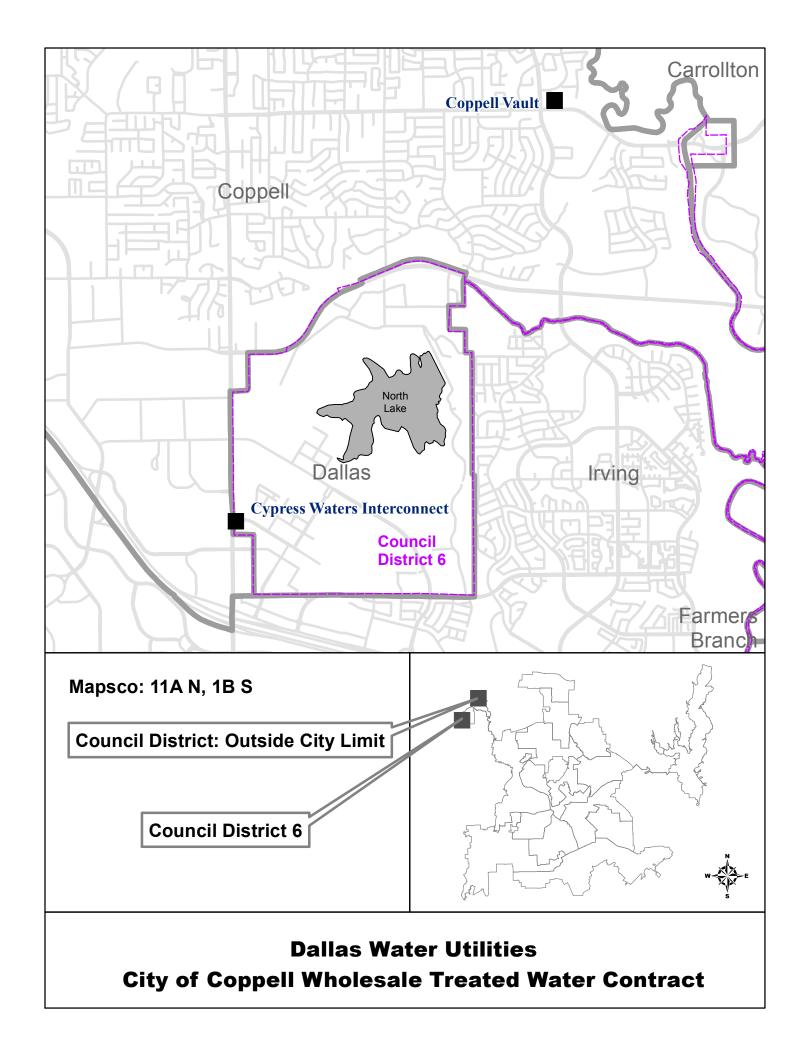
Information about this item will be provided to the Mobility Solutions, Infrastructure, and Sustainability Committee on October 23, 2017.

#### FISCAL INFORMATION

Estimated Annual Revenue: \$3,920,411 (at current wholesale water rate)

#### <u>MAP</u>

Attached



**WHEREAS,** on November 18, 1987, City Council authorized a Wholesale Treated Water Contract with the City of Coppell to purchase wholesale water services from the City of Dallas for the period November 18, 1987 through November 17, 2017, by Resolution No. 87-3715; and

**WHEREAS**, the current Wholesale Treated Water Contract will expire on November 18, 2017; and

**WHEREAS,** the City of Dallas and the City of Coppell desire to enter into a new Wholesale Treated Water Contract; and

**WHEREAS**, the term of the new thirty-year Wholesale Treated Water Contract will be November 18, 2017 through November 17, 2047; and

**WHEREAS,** authorization of the new contract would be in the best interest of the City of Dallas, as well as the City of Coppell.

Now, Therefore,

#### BE IT RESOLVED BY THE CITY COUNCIL OF THE CITY OF DALLAS:

**SECTION 1.** That the City Manager is hereby authorized to sign a Wholesale Treated Water Contract with the City of Coppell, approved as to form by the City Attorney, to continue providing water services, from November 18, 2017 through November 17, 2047, with an estimated annual revenue amount of \$3,920,411.

**SECTION 2.** That the Chief Financial Officer is hereby authorized to receive and deposit all receipts for service from the City of Coppell to the Water Utilities Current Fund in Fund 0100, Department DWU, Unit 7005, Revenue Code 7836.

**SECTION 3.** That this contract is designated as Contract No. DWU-2017-00004111.

**SECTION 4.** That this resolution shall take effect immediately from and after its passage in accordance with the provisions of the Charter of the City of Dallas, and it is accordingly so resolved.