Memorandum



DATE March 22, 2019

Honorable Members of the Quality of Life, Arts & Culture Committee: Sandy Greyson (Chair), Mark Clayton (Vice Chair), Rickey D. Callahan, Jennifer S. Gates, Scott Griggs, B. Adam McGough, Omar Narvaez

SUBJECT Five Mile Creek Urban Greenbelt – Phase 1 Implementation and Deal Points for Development Agreements

On Monday, March 25, 2019, you will be briefed on the Five Mile Creek Urban Greenbelt – Phase 1 Implementation and Deal Points for Development Agreement.

The briefing materials are attached for your review.

Please feel free to contact me if you have any questions or concerns.

man

Joey Zapata Assistant City Manager

c: T.C. Broadnax, City Manager Chris Caso, City Attorney (I) Carol Smith, City Auditor (I) Bilierae Johnson, City Secretary Preston Robinson, Administrative Judge Kimberly Bizor Tolbert, Chief of Staff to the City Manager Majed A. Al-Ghafry, Assistant City Manager Jon Fortune, Assistant City Manager Nadia Chandler Hardy, Assistant City Manager and Chief Resilience Officer M. Elizabeth Reich, Chief Financial Officer Laila Alequresh, Chief Innovation Officer Directors and Assistant Directors

urban greenbelt

CONNECTING SOUTHERN DALLAS WITH PARKS, TRAILS, AND NATURE

March 25, 2019 **Quality of Life, Arts & Culture Committee**





Dallas Park & Recreation

Five Mile Creek Presentation Summary

- Our Mission: Land for People
- Project Overview
 - Watershed Overview
 - Context Information: Park Access
 - Process
- The Five Mile Creek Urban Greenbelt Plan
 - Vision
 - Deliverables
 - Sections Included
- Implementation
- Outcomes





OUR MISSION: LAND FOR PEOPLE



WATERSHED OVERVIEW





RUGGED AND BEAUTIFUL SCENERY







RUGGED AND BEAUTIFUL SCENERY





Our Vision

FIVE MILE CREEK URBAN GREENBELT

In partnership with the community of Southern Dallas, develop a new master plan for an interconnected series of trails, parks, and greenspaces following the main stem and tributaries of Five Mile Creek. This greenbelt network will provide new recreational opportunities and unparalleled access to the natural beauty of the hills and valleys of Southern Dallas.



Deliverables

KEY ACTIVITIES

- 1. Five Mile Creek Urban Greenbelt Master Plan
- 2. Ten focus group interviews with key stakeholders
- 3. Three public visioning workshops
- 4. One community survey



Project Timeline

JUNE – JULY 2018

- Conduct background research
- Begin stakeholder interviews
 AUGUST 2018
- Initiate public survey and outreach
- Conduct watershed asset inventory
 SEPTEMBER 2018
- Conduct initial alignment study
 OCTOBER 2018
- Present at National Night Out
- Community Meeting #1 (For Oak Cliff)
 NOVEMBER 2018
- Community Meeting #2 (Highland Hills Library)
- Community Meeting #3 (Dallas Executive Airport)

DECEMBER 2018

- Synthesize community input
- Finalize trail alignment

JANUARY 2019

- Finalize equitable development
 recommendations
- Submit draft Master Plan to stakeholders for review

FEBRUARY 2019

- Present final Master Plan to community
- Dallas Park Board Approval



THE

Community Engagement KEY OUTCOMES

- 18 INTERVIEWS: City Councilmembers, Park Board Members, Park & Recreation Staff, Office of Environmental Quality & Sustainability, Friends of Oak Cliff Parks, University of North Texas, Paul Quinn College, Groundworks Dallas, Parkland Bluitt-Flowers Clinic, Opportunity Dallas, Dallas County – 39 total interviewees
- **3 PUBLIC WORKSHOPS:** For Oak Cliff, Highland Hills Library, and Dallas Executive Airport – *89 total attendance*
- COMMUNITY SURVEY: Administered online via Facebook and email, with shorter paper version at workshops – 135 total responses









Community Engagement KEY FINDINGS

92%

88%

68%

of survey respondents said they would like to see **more trails** in the Five Mile Creek Corridor of survey respondents use trails for **exercise** and **fitness** of survey respondents said increased security was a top concern for parks and trails in the Five Mile Creek Corridor

Community Engagement

"There needs to be a balance between preserving nature and not adding too much concrete. Keep the greenbelt green!"

JASON MEDINA

President, Southern Hills Neighborhood Association "This urban wilderness is home to old growth burr oaks, blackland prairie, and migrating birds. Trails, interpretive signage, and educational programming would help everyone access the creek and enjoy its natural beauty."

ELLEN FITZSIMMONS

Friends of Oak Cliff Parks

"Five Mile Creek presents us with the opportunity to create something that connects us with the rest of the City of Dallas. The greenbelt could be magnetic and transformative." MICHAEL SORRELL

President, Paul Quinn College



FEBRUARY 16, 2019 COMMUNITY REVIEW MEETING

Vision Themes

 URBAN REFUGE: Parks and trails in the Five Mile Creek corridor should increase access to greenspace while providing reprieve from daily urban life.

2. RESTORATION / REMEDIATION:

Trails and parks within the watershed should not only provide access to these features, but where necessary, restore and remediate their natural ecology.









Vision Themes

3. RESEARCH + INSTITUTIONS:

Greenbelt parks and trails can serve as an outdoor learning lab, providing opportunities for students to experience and study ecology, water quality, and nature.

4. RECREATION + HEALTH:

Increase park and trail use for a healthier, more active community by creating more close-to-home parks for all.











Equitable Development PARKS FOR ALL PEOPLE

- Organizations working in the Five Mile Creek Corridor should work in concert with residents to address their concerns and design for their needs.
- Organizations working in the corridor should partner and advocate for programs that ensure economic development is equitable.
- Neighborhoods may need assistance in legal processes that can help prepare them for investment.



Environmental Resiliency GREENING DALLAS

- Throughout the Five Mile Creek watershed— on both greenspaces and in the built environement— there are opportunities to deploy green infrastructure to address environmental challenges.
- The use of green infrastructure in parks and trails, as well as in new developments in the corridor, should be considered holistically and at a variety of scales to suit community context.

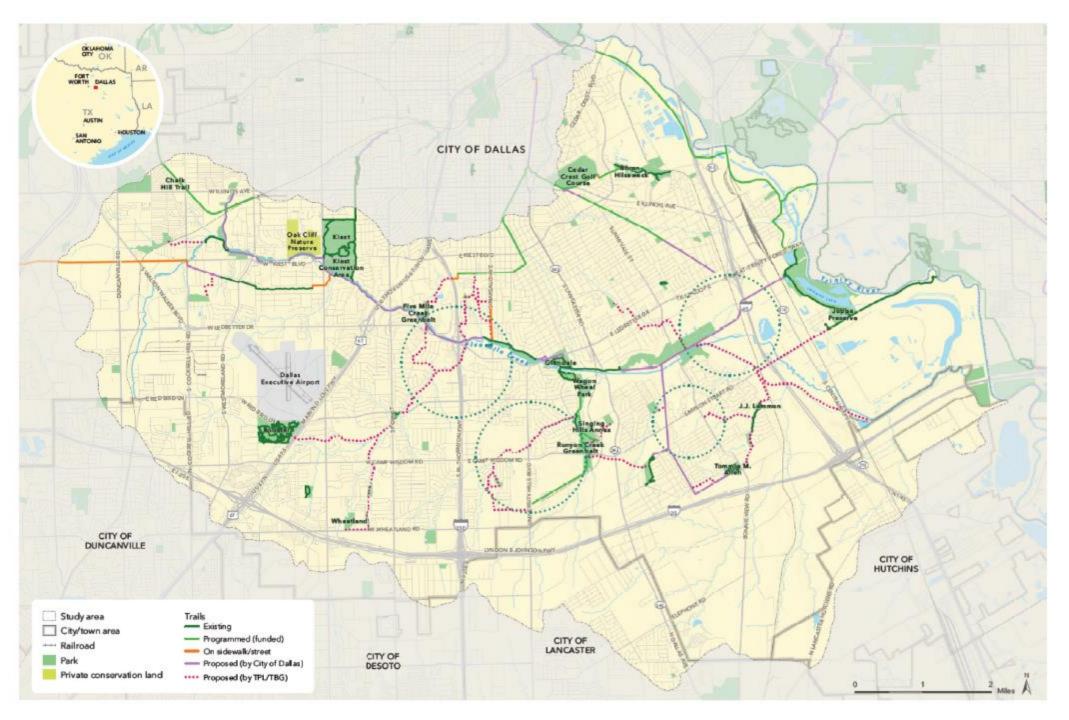


Designing for Safety

- Safety and crime prevention are of paramount importance.
- Locate high-activity zones near site edges to encourage circulation on a main path and attract users.
- Clear signage, wayfinding, and lighting enhance feelings of safety and comfort.
- Ensure regular and property maintenance and cleaning.
- Partner with DPD and Park Rangers to ensure regular patrols of greenbelt. 19



FIVE MILE CREEK URBAN GREENBELT



Our Vision:

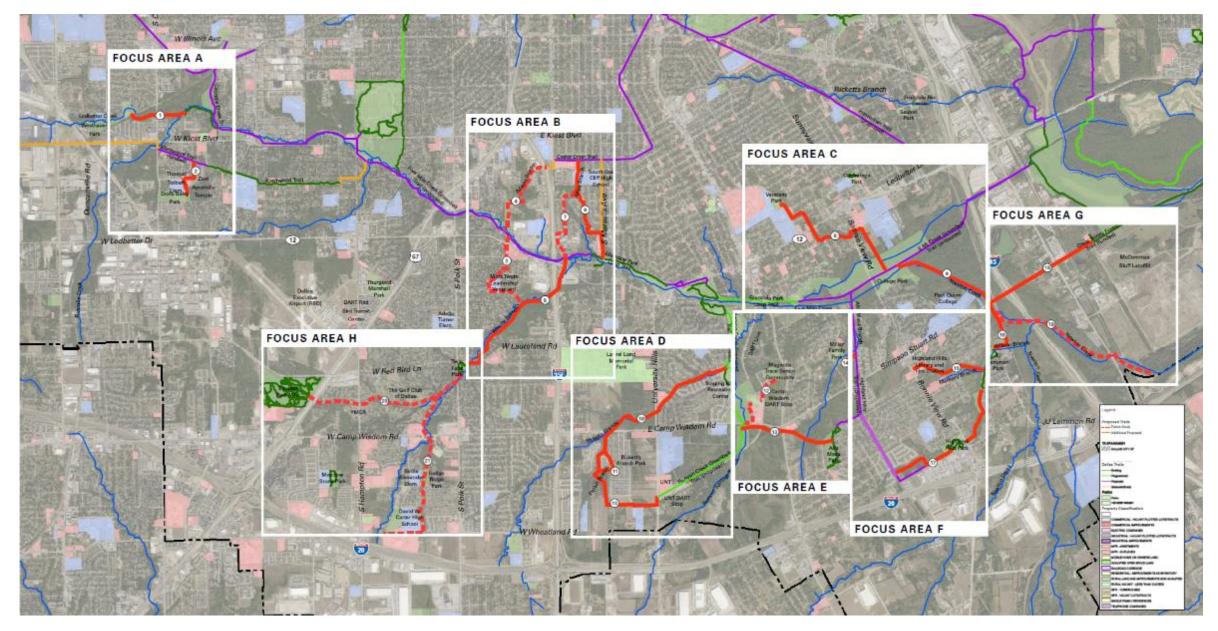
An interconnected series of trails, parks, and greenspaces following the main stem and tributaries of Five Mile Creek. This greenbelt network will provide new recreational opportunities and unparalleled access to the natural beauty of the hills and valleys of Southern Dallas.

23.2 miles NEW TRAILS

4 target areas NEW PARKS

PROPOSED NEW TRAILS

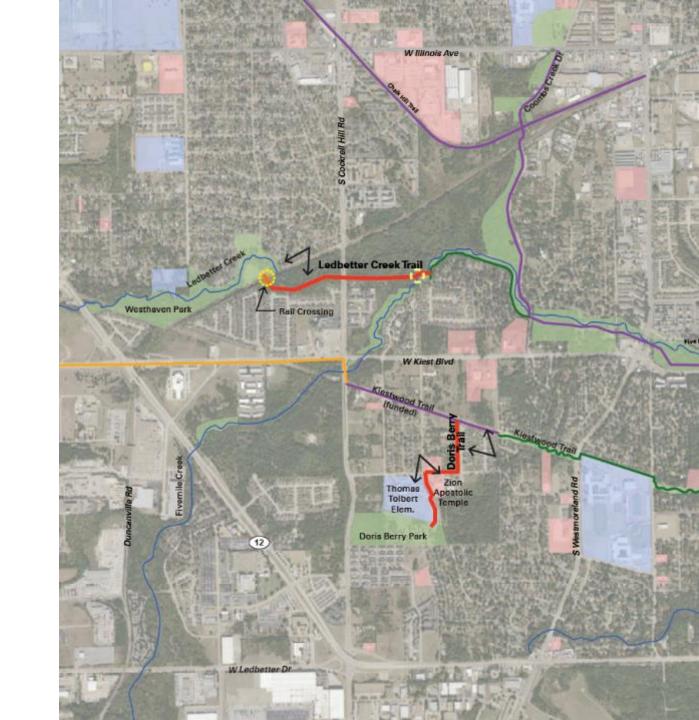




TRAIL MASTER PLAN MAP

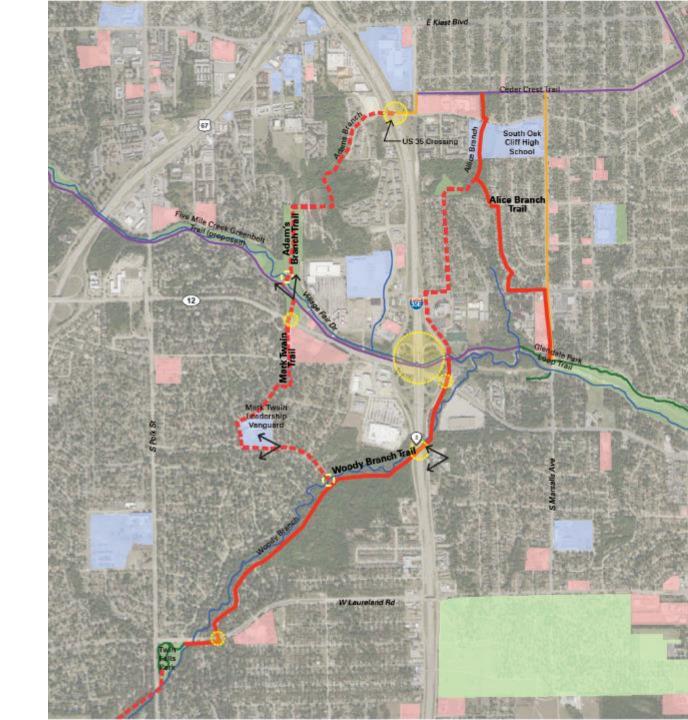
Focus Area A KIESTWOOD

- Ledbetter Creek Trail: Follows
 Ledbetter Creek and connects
 Pecan Gove Park with Westhaven
 Park.
- Doris Berry Trail: On-street
 connection between Doris Berry
 Park and existing Kiestwood Trail,
 passing Thomas Tolbert Elementary
 School.



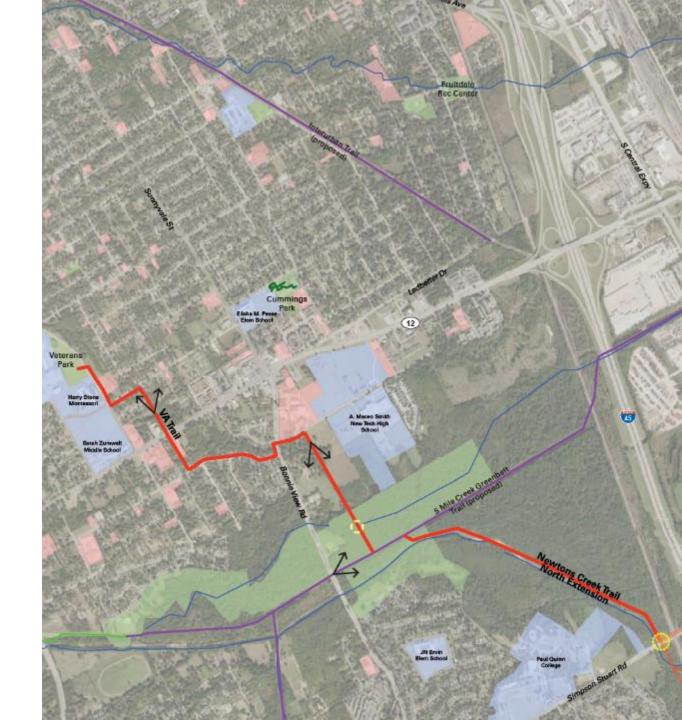
Focus Area B south oak cliff

- Alice Branch Creek Trail:
 Connects South Oak Cliff High
 School, Parkland Bluitt-Flowers
 Clinic, and Glendale Park
- Woody Branch Trail: Traverses a heavily-forested 88-acre site and provides connection to Mark Twain Elementary and Twin Falls Park



Focus Area C va hospital district

- Veteran's Trail: Passes through mixture of wooded land and residential neighborhoods to connect Veteran's Park to the main branch of Five Mile Creek.
- Newton Creek Trail: Traverses
 through heavily wooded land owned
 by City of Dallas north of Paul Quinn
 College.



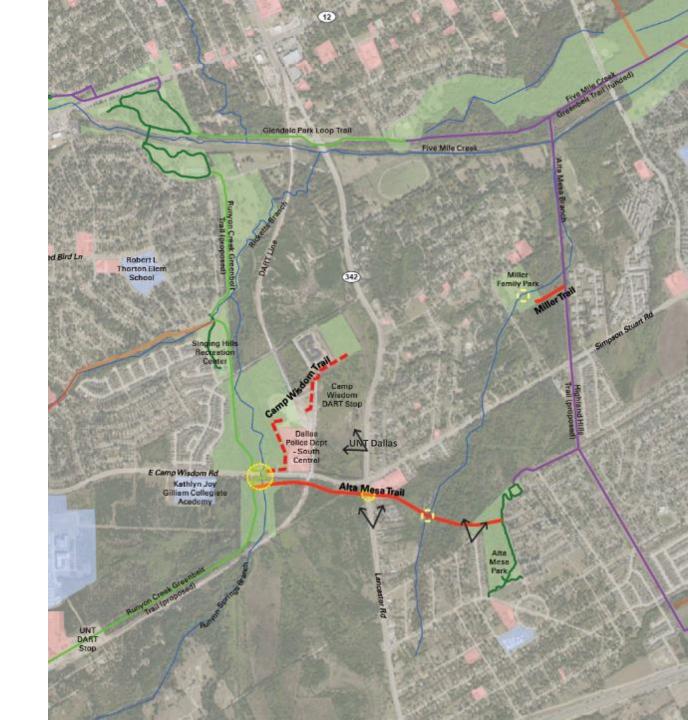
Focus Area D

- Rickett's Branch Trail: Connects
 with Runyon Creek Trail to create a
 4.5-mile loop through the University
 Hills neighborhood, anchored by
 UNT Dallas and Singing Hills
 Recreation Center
- UNT Dallas: Trail will provide outdoor education opportunities for university and improve student quality-of-life



Focus Area E singing hills

- Alta Mesa Trail: Connects Runyon Creek Trail with Alta Mesa Park. This connection forms the southern leg of an approximately 5.5-mile loop, anchored by Glendale Park and Singing Hills Recreation Center.
- Miller Trail: Short spur trail connecting Miller Family Park with rest of trail network



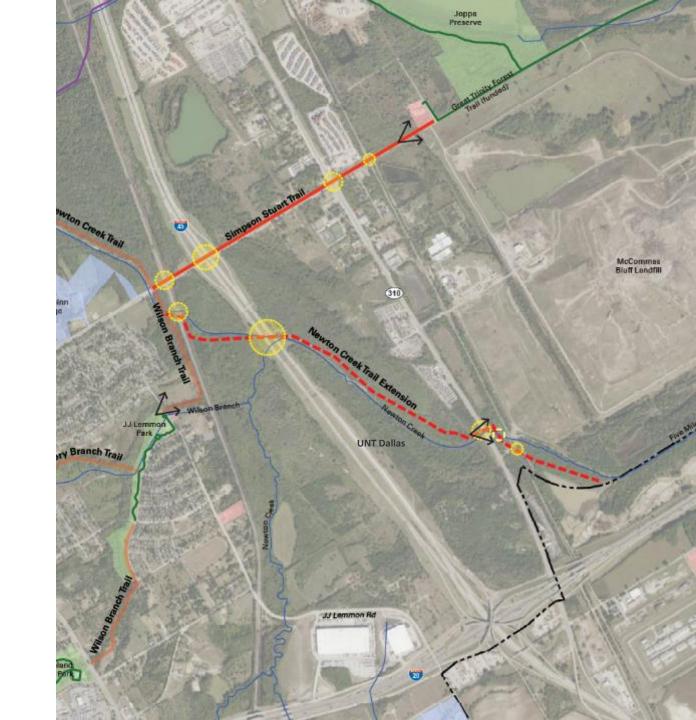
Focus Area F

- Wilson Branch Trail: Connects
 Paul Quinn College to Tommie M.
 Allen Recreation Center at
 Highland Hills Park.
- Highland Hills Trail: Connects
 Tommie M. Allen Recreation Center
 to proposed Highland Hills Trail.
- Memory Branch Trail: Spur trail connecting Highland Hills Library to rest of trail network.



Focus Area G Newton Creek

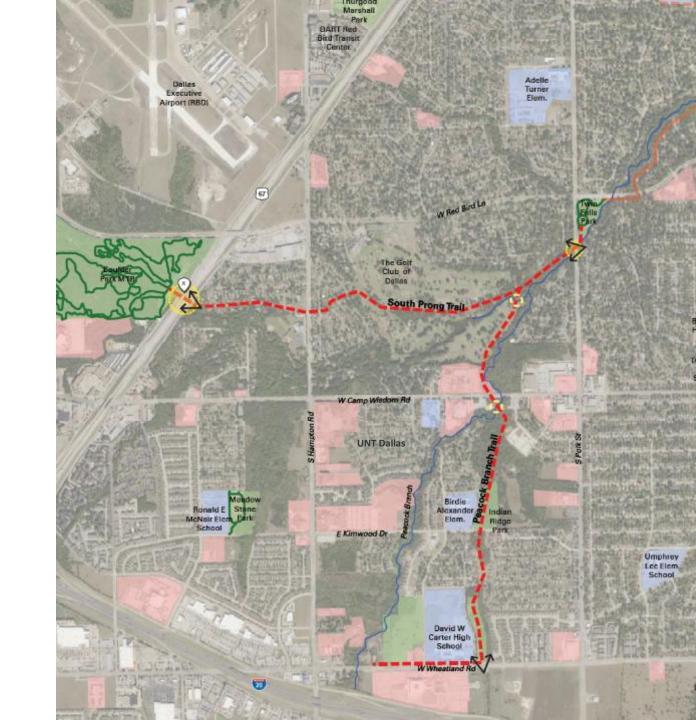
- Simpson Stuart Trail: Provides sidewalk or on-street connection following Simpson Stuart Rd, across IH-45, and connecting to Great Trinity Forest Trail.
- Newton Creek Trail Extension: Trail follows Newton Creek to the Trinity River. Area for future study.



Focus Area H

SOUTH PRONG AND PEACOCK BRANCH

- South Prong Trail: Trail follows
 South Prong across Golf Club of
 Dallas to connect with Boulder
 Park. Area for future study.
- Peacock Branch Trail: Connects
 Twin Falls Park to Indian Ridge
 Park and David W. Carter High
 School. Area for future study.




PROPOSED PARKS





PROPOSED PARK AREAS

IMPLEMENTATION



The Parklands at Floyd's Fork AN IMPLEMENTATION MODEL

- 4,000-acre public park system in Louisville, KY
- Network of parks and trails following watershed, provides varied and unique recreation opportunities
- Entire system developed between
 2006 2016
- Managed by "21st Century Parks," a non-profit organization founded by Dan Jones









Proposed Timeline

2019 - 2028





Estimated Costs for Full Implementation

TRAILS	LAND ACQUISITION	PARK DEVELOPMENT
23.2 miles	\$95,000 per acre	\$50,000 - \$250,000 per acre
Low: \$18.5 million	Low (50 acres): \$4,750,000	Low: \$17.5 million
High: \$27.6 million	High: (350 acres): \$33,250,000	High: \$87.7 million



Phase 1 Opportunity 2019-2021

- Simpson Stuart Park: 40.4 acre community park, featuring natural areas and athletic facilities.
- 2. Alice Branch Creek: One-mile greenbelt with 1.9-acre anchor park.





Simpson Stuart Park

- 40.4 acres
- 3,567 people within 10-minute walk
- Unique opportunity to co-locate urban wilderness preservation, prairie restoration, and recreation amenities
- Approximately half-mile from Paul Quinn College



Simpson Stuart Park

- First phase development to include:
 - Prairie restoration
 - Soft surface nature trails with interpretation
 - Athletic facilities to meet community needs
- Potential partners: Paul Quinn
 College, UNT Dallas, Groundwork
 Dallas

"A renaissance opportunity for Highland Hills" – Bob Mong

Alice Branch Creek

HEALTH AND WELLNESS TRAIL

- Approximately 1-mile long greenbelt following Alice Branch Creek, anchored by a 1.9-acre neighborhood park
- Connects key community institutions, including Cedar Crest Trail, Parkland Bluitt-Flowers Health Center, South Oak Cliff High School, and Glendale Park



Alice Branch Creek HEALTH AND WELLNESS TRAIL

- Improved health, education, and public safety outcomes
- Will create multi-generational gathering space for community
- Will serve nearly 7,000 people within a 10-minute walk
- South Oak Cliff High School and Alumni Association are key supporters and advocates



Leveraged Funding

Potential Public Sources:

- National Endowment for the Arts
- National Fish and Wildlife Foundation
- National Park Service Outdoor Recreation Legacy Partnership
- TxDOT Safe Routes to School
- Texas Parks & Wildlife Urban
 Outdoor Grant
- Capital Bond Funds
- Dallas Tree Mitigation Fund
- Dallas Park Land Dedication
 Ordinance

Philanthropic Support Received to Date:

- Sapphire Foundation
- Community Impact Fund of the Dallas
 Foundation
- Trust for Public Land Community Impact Fund
- Katherine Carmody Trust, Bank of America, N.A., Trustee
- Rosewood Foundation





Outcomes

- **HEALTH:** Nearby greenspace associated with 48.8% increase in physical activity.¹
- EDUCATION: Students with access to greenspace have higher standardized test scores.²
- **PUBLIC SAFETY:** Converting vacant lots to parks associated with reductions in vandalism and assaults.³
- ECONOMIC GROWTH: Dallas parks have a 1-to-7 economic impact.⁴
- **COMMUNITY VITALITY:** Parks increase social interactions between neighbors.⁵

A HEALTHIER, MORE CONNECTED, AND MORE RESILIENT DALLAS



"The waterways and green spaces of Five Mile Creek have the capacity to become wonderful parts of our city's resilience systems and social infrastructure – if only we have the vision." – Chris Dowdy, VP of Academic Affairs, Paul Quinn College

Thank you.

Robert Kent | North Texas Area Director robert.kent@tpl.org | 469-615-5448

Molly Plummer | North Texas Program Manager Molly.Plummer@tpl.org | 214-433-1361

