#### Memorandum



DATE April 7, 2016

The Honorable Members of the Transportation and Trinity River Project Committee:

Lee M. Kleinman (Chair), Deputy Mayor Pro Tem Erik Wilson (Vice-Chair), Sandy Greyson,

Mayor Pro Tem Monica R. Alonzo, Adam Medrano, and Casey Thomas II

SUBJECT 2040 Transit System Plan

On Monday, April 11, 2016 you will be briefed on the 2040 Transit System Plan. The briefing materials are attached for your review.

Please feel free to contact me if you have any questions or concerns.

Alan E. Sims

Chief of Neighborhood Plus

Par The Charle

 Honorable Mayor and Members of the City Council A.C. Gonzalez, City Manager
 Warren M.S. Ernst, City Attorney
 Craig D. Kinton, City Auditor
 Rosa A. Rios, City Secretary
 Daniel F. Solis, Administrative Judge
 Ryan S. Evans, First Assistant City Manager Eric D. Campbell, Assistant City Manager
Jill A. Jordan, P.E., Assistant City Manager
Mark McDaniel, Assistant City Manager
Joey Zapata, Assistant City Manager
Jeanne Chipperfield, Chief Financial Officer
Sana Syed, Public Information Officer
Elsa Cantu, Assistant to the City Manager – Mayor & Council



# 2040 Transit System Plan

**City of Dallas** 

Transportation and Trinity River Project Committee Briefing

April 11, 2016

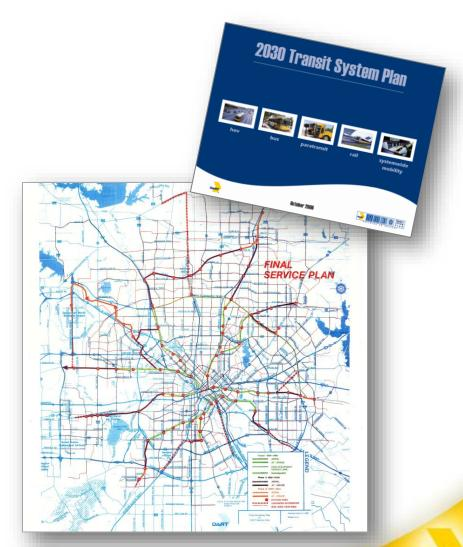


# **Agenda**

- Background
- Plan Development Process
- Phase 1 Comprehensive Operations Analysis (COA)
- Phase 2 2040 Plan Development
- Next Steps

# What is the Transit System Plan?

- Long-range element of DART Service Plan
- Guide for future capital and operating programs
- Programming tool that feeds into 20-Year Financial Plan
- Policy guidance
- Vision for future our message to the region



# **System Plan Relationships**



**Project** 

**Studies** 








NCTCOG Metropolitan Transportation Plan

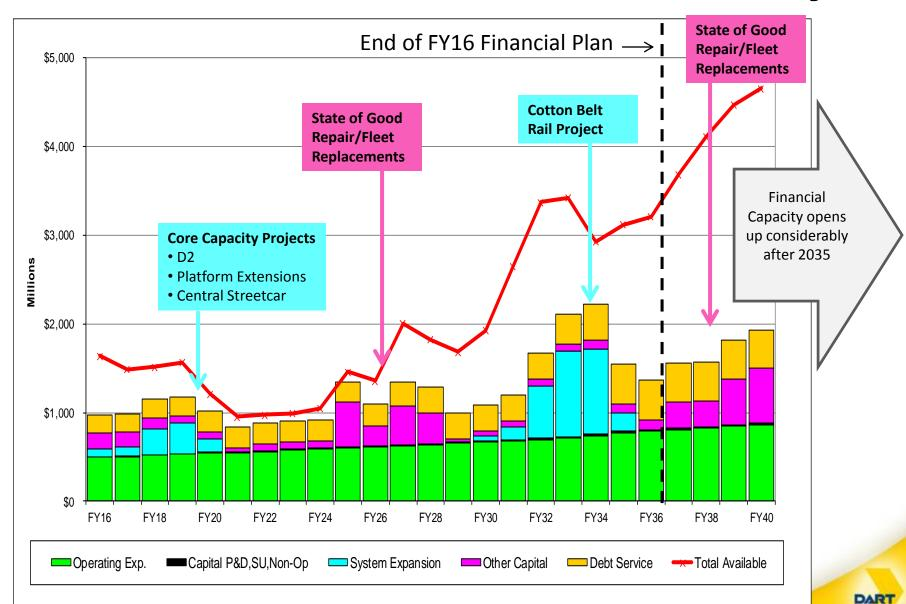




DART Financial Plan



# **FY16 Financial Plan Affordability**



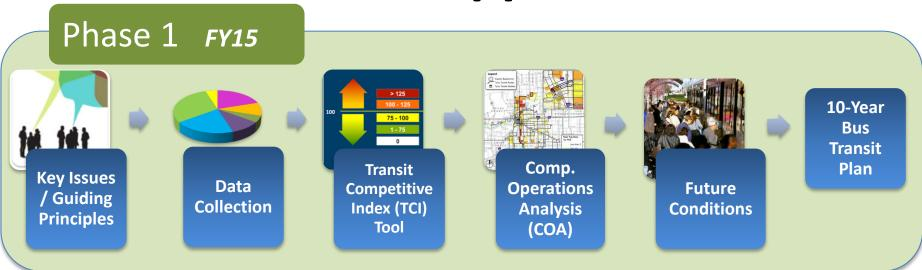
# **Current Projects**

- Dallas Streetcar
   extension to Bishop Arts
   District
  - Opening August 2016
- Blue Line Extension to UNT Dallas
  - Opening October 2016





# **Phased Approach**





# **Plan Development Process**





# Phase 1 Comprehensive Operations Analysis (COA)

#### What is a COA?

- Evaluates overall transit service efficiency and effectiveness, system route structure and delivery methods
- Results in a comprehensive review of all transit service as a system
- Culminates in a set of service recommendations, usually over a 5-10 year period

#### **COA GOALS**

- Increase route and system efficiency
- Better serve existing and emerging transit markets
- Improve ridership and productivity
- Ensure services are equitable
- Develop support through public and stakeholder input

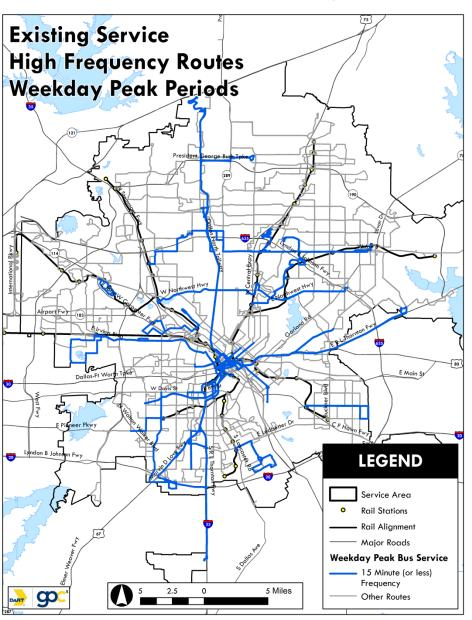
## **Common Themes Heard during COA**

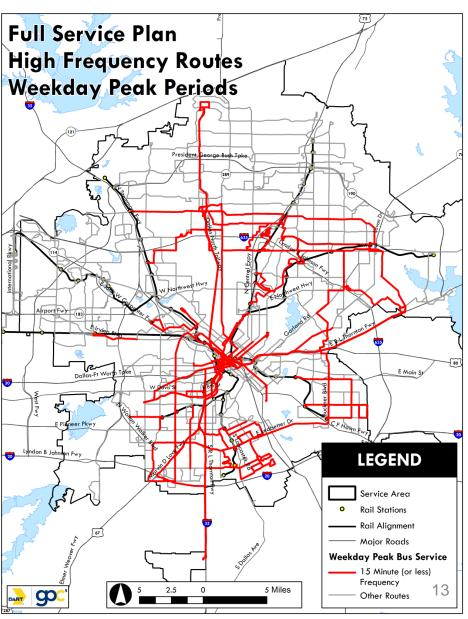
- Bus Network Design (simplify routes)
- Increase Frequency
- Late Night / Weekend Service
- Express Service (Bus and Rail)
- Crosstown Service (Bus, Cotton Belt)
- Specific Bus Route Ideas
- Service Area Expansion

# **Draft Service Plan Key Elements**

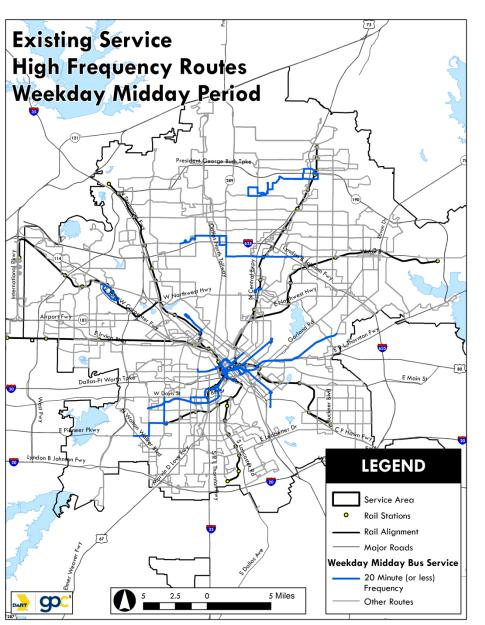
- Core Frequent Route network
  - To strengthen local and crosstown routes
- High-frequency Rapid Ride network
- Crosstown / Airport Express network
- Other bus service improvements:
  - More consistent service headways (bus-rail connections)
  - Improved weekend service
  - More direct routing
  - Improved Uptown service

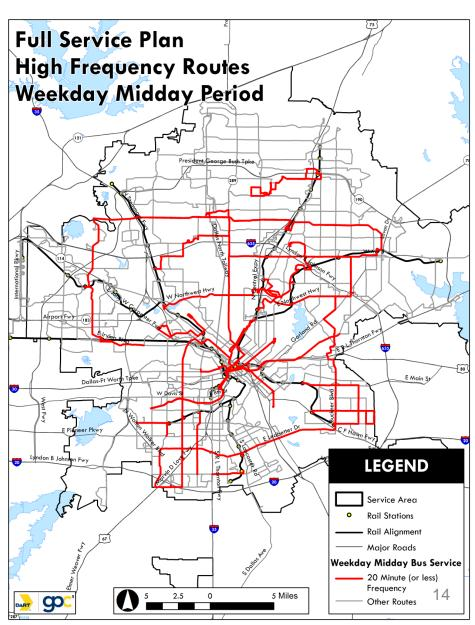
Weekday Peak Service (15 minute or less)



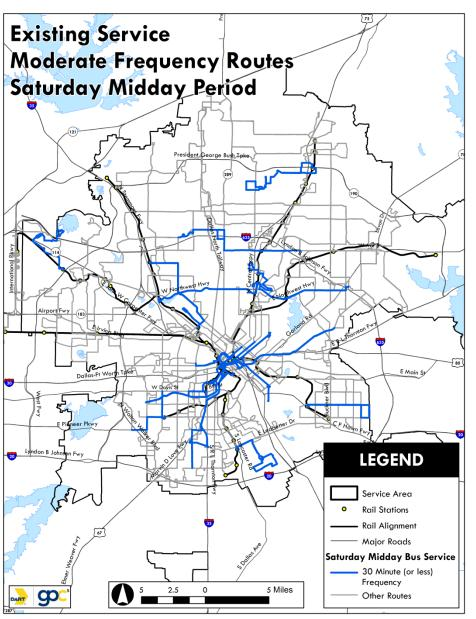


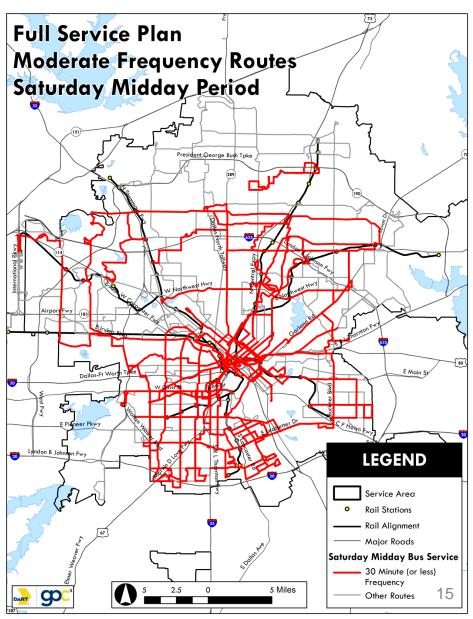
Weekday Midday Service (20 minute or less)



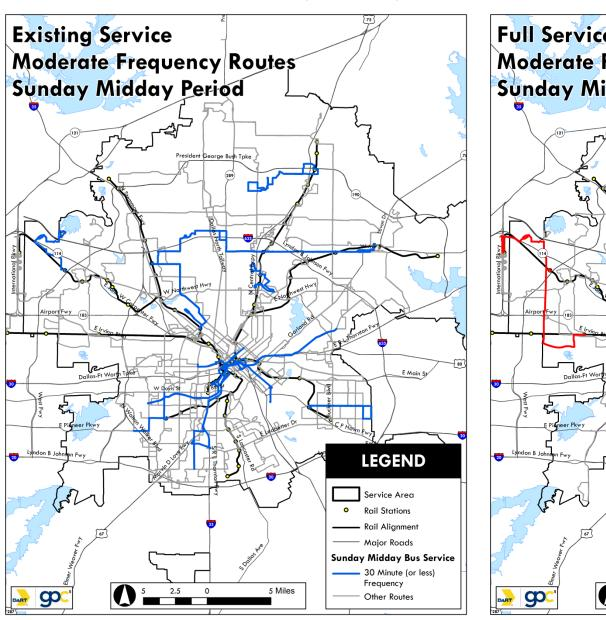


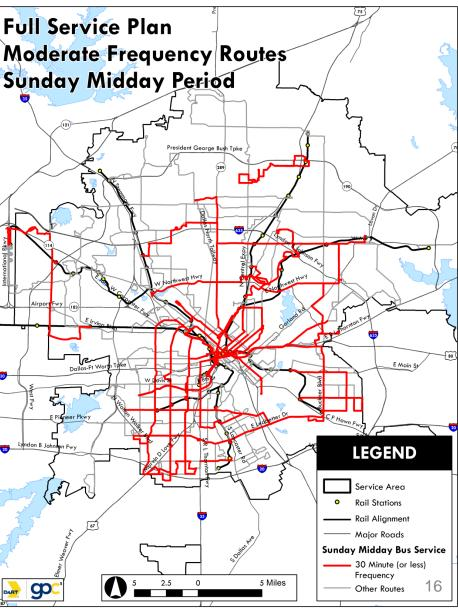
Saturday Midday Service (30 minute or less)

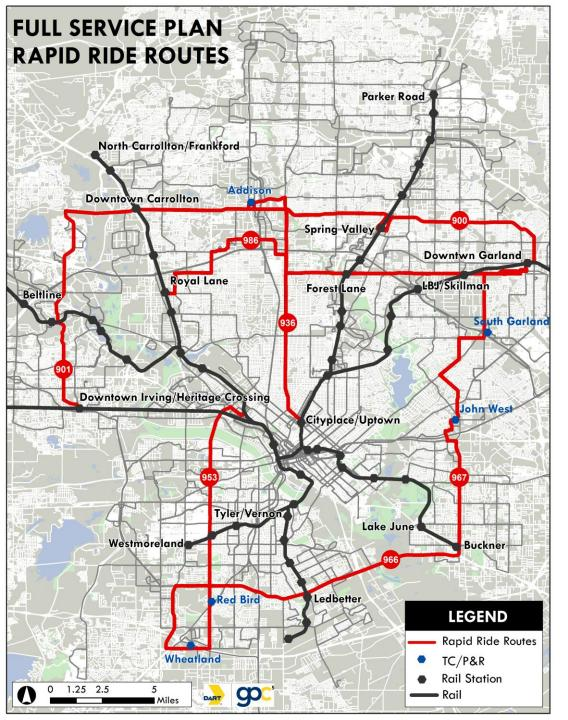




**Sunday Midday Service (30 minute or less)** 



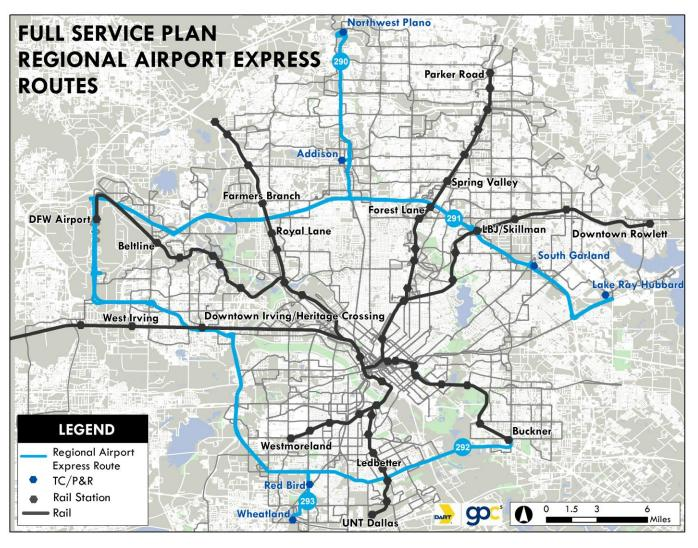




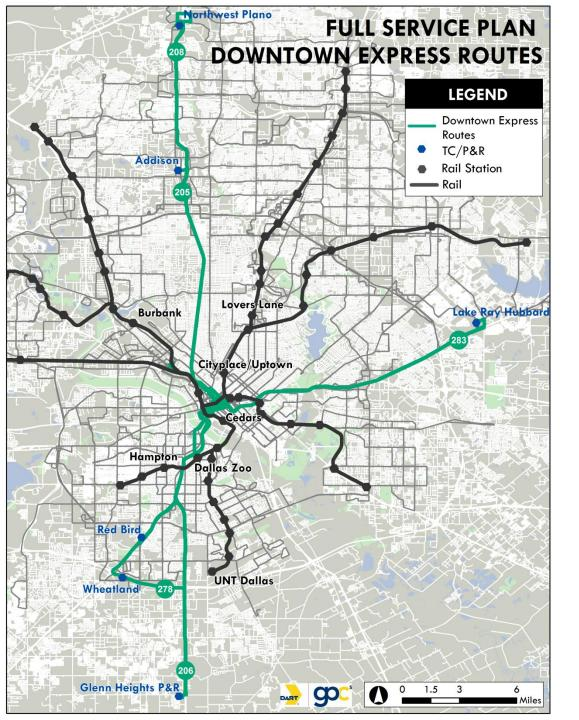
# Rapid Ride Element

- Seven (7) corridors
- Frequent, limited stop layered over local routes
- Fills the crosstown service gap not met by rail
- 20,000 daily riders projected in 2028

# Crosstown/Airport Express Element

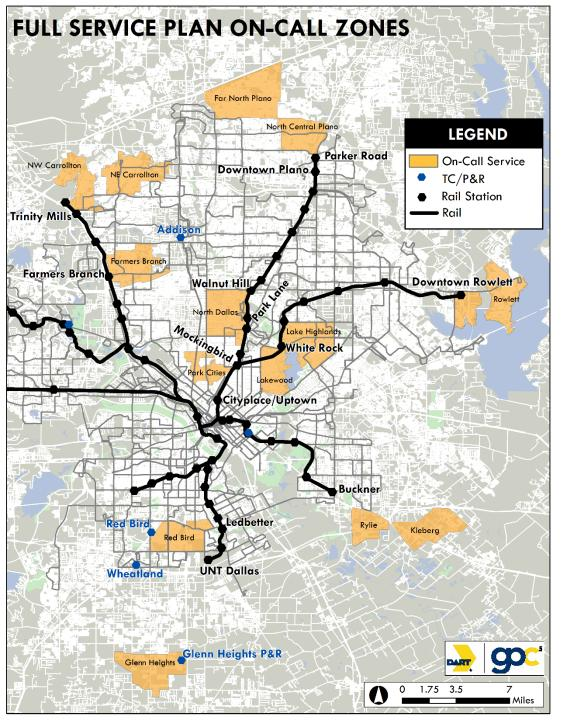


- Four (4) corridors
- Fills gap for key crosstown travel markets and airport access
- May be preliminary step to longerterm rail improvements



# Downtown **Express Element**

- Similar to today's express routes
- Modifies
   downtown
   routing to provide
   direct links to
   growing
   employment
   centers (Uptown
   and Medical
   District)



#### **On-Call Zones**

- Expand from 8 to 14 zones
- New on-call zones proposed for:
  - Northwest Carrollton
  - Northeast Carrollton
  - Rylie
  - Kleberg
  - Far North Plano
  - Red Bird
- Other potential changes:
  - Far North Plano (and potentially other areas) as demonstration project for taxis and private auto ride services such as Uber and Lyft.
  - Sunday only on-call service in North Garland.

#### **Benefits of Draft Service Plan**

- Responds to key comments received during outreach
- Targets new/growing travel markets
- Increases ridership and adds service to accommodate population growth
- Increases DART coverage for employment/population within ½ mile of key corridors

# **Next COA Steps**

- Review public and stakeholder feedback on draft recommendations
- Complete phasing plan
- Cost associated capital improvements mainly buses and bus facilities
- Integrate recommendations into 2040 Plan Phase 2 work

#### Phase 2 - 2040

- 2030 Plan Status
- Demographic Growth
- Potential Alternatives to Consider

# 2030 Transit System Plan Approved October 24, 2006













**Managed HOV Lanes** DART Participation No DART Participation

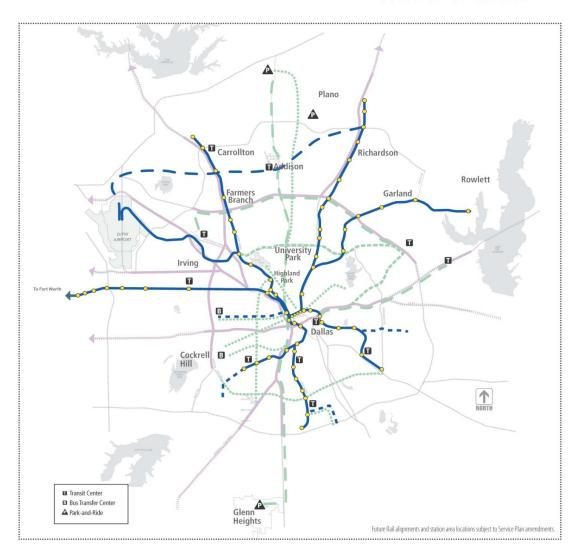


**Paratransit** service provided systemwide)



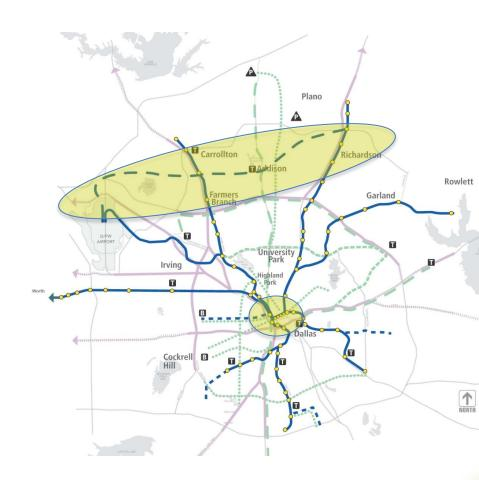
#### **Systemwide Mobility**

- •Intelligent Transportation Systems
- •Transportation System Management
- Travel Demand Management
- Safety and Security
- Passenger Facilities
- Bicycle/Pedestrian Integration
- System Accessibility



# What's Changed since 2006?

- Economic recession
  - All new 2030 bus/rail
     corridors deferred to after
     2030, including D2
- By 2015, some projects added to Financial Plan
  - Program of Projects (D2, Red/Blue Platforms, Streetcar)
  - Cotton Belt Corridor
- 2040 Plan will re-evaluate remaining corridors



# **Program of Interrelated Projects**



# Red and Blue Line Platform Extensions

28 LRT Stations

2

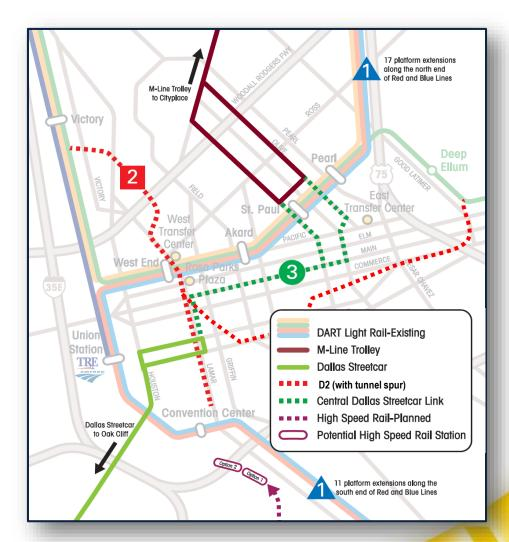
# Downtown Second Light Rail Alignment (D2)

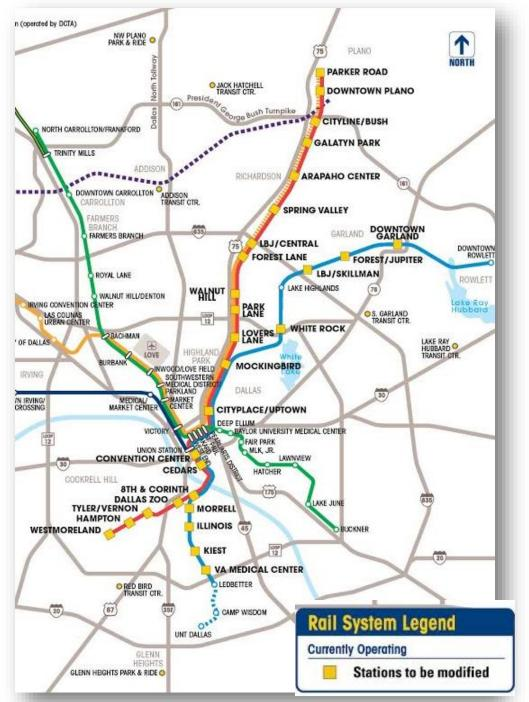
 Victory Station to Green Line

3

#### Dallas Central Streetcar Link

 Omni Hotel to St. Paul LRT Station





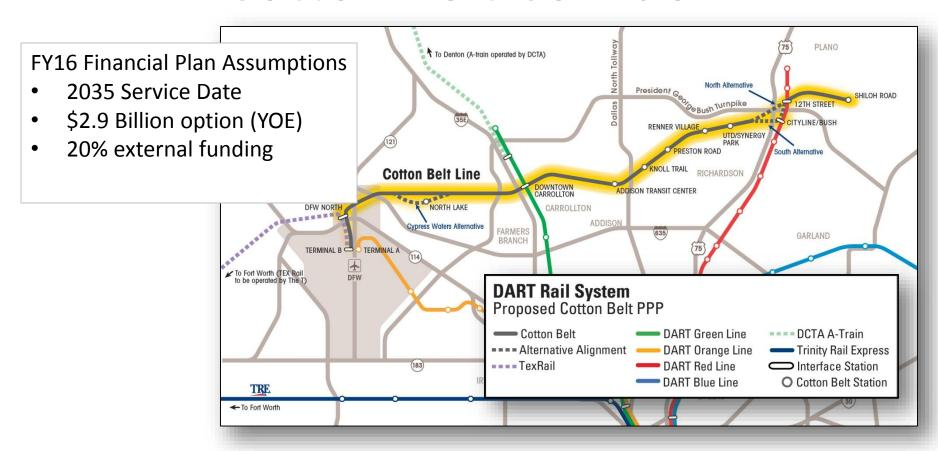


# Platform Extensions

- All DART Stations constructed since 2004 can accommodate 3-car trains
- CBD stations modified in 2008

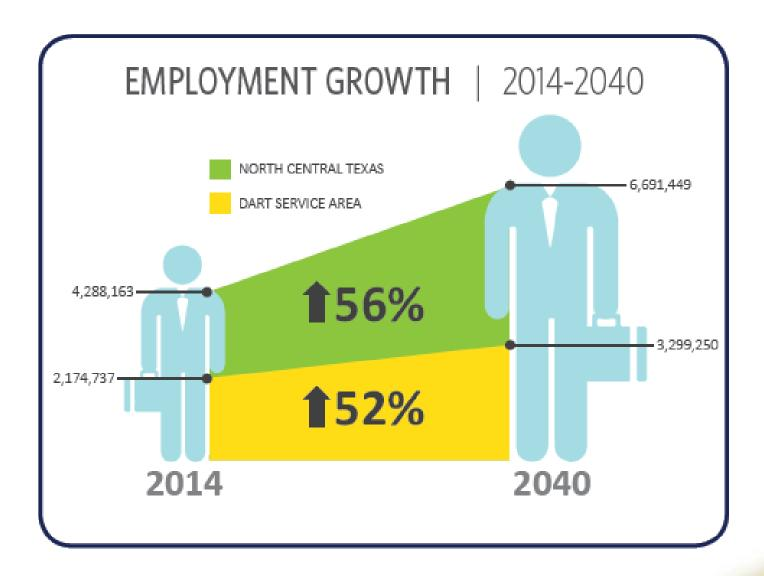
   2009
- 28 Red & Blue stations can only accommodate 2-car trains
- \$120 M Project Cost
  - \$60 M Texas Mobility Funds
  - \$58 M FTA Grant budgeted

#### **Cotton Belt Corridor**

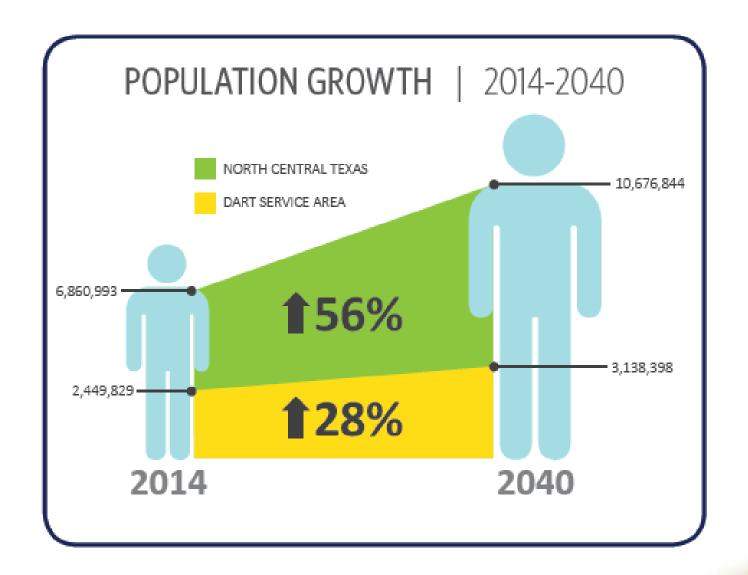


 Current efforts focused on public-private partnership options to accelerate and phase service.

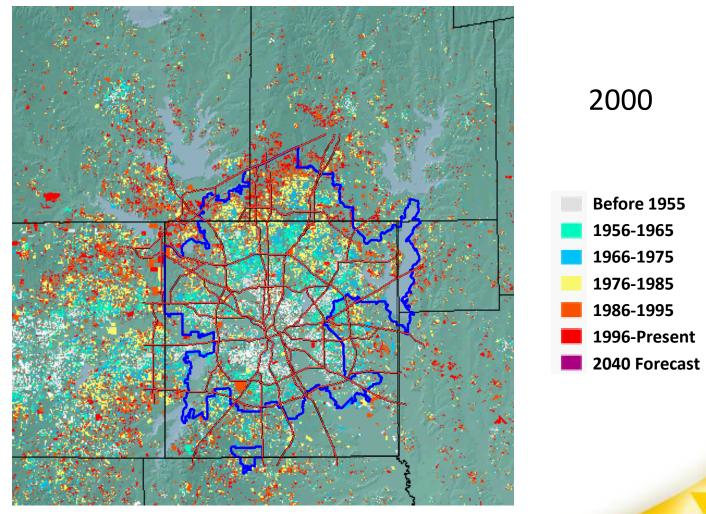
# **Employment Growth**



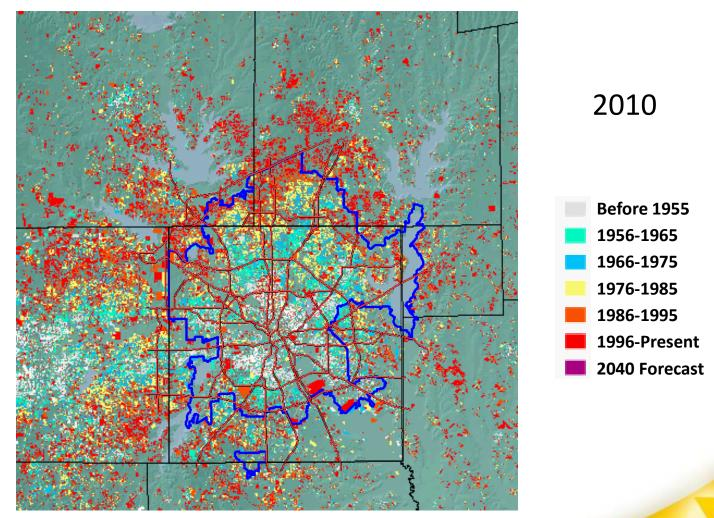
# **Population Growth**



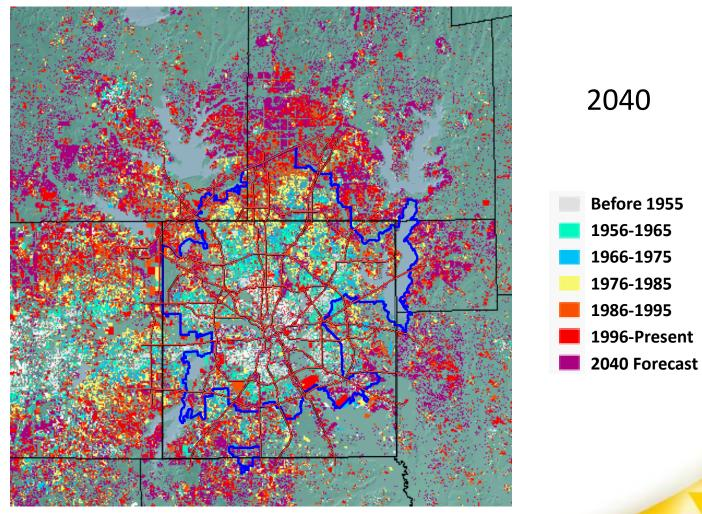
## 1950-2040 Growth Animation



## 1950-2040 Growth Animation



## 1950-2040 Growth Animation



#### **Initial Alternatives**

- Several initial alternatives to consider are based on prior DART plan and NCTCOG plan
  - DART 2030 Transit System Plan
  - DART 2030 Vision Element
  - NCTCOG 2040 Recommendations

West Dallas

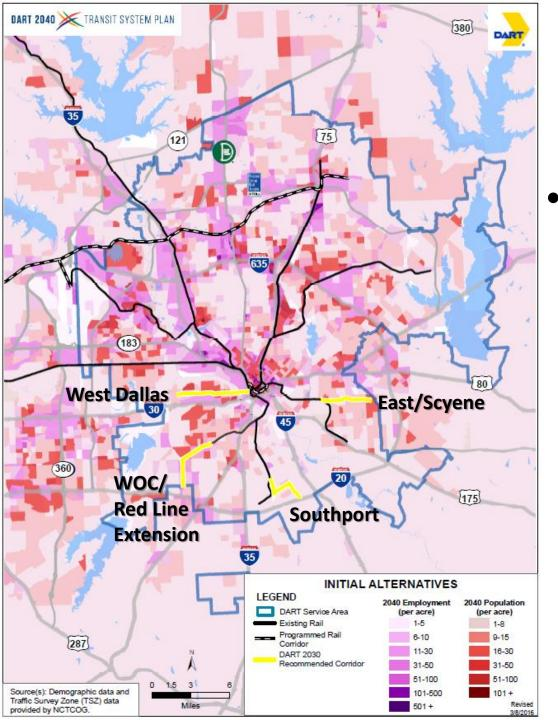


Midtown/Valley View Dallas



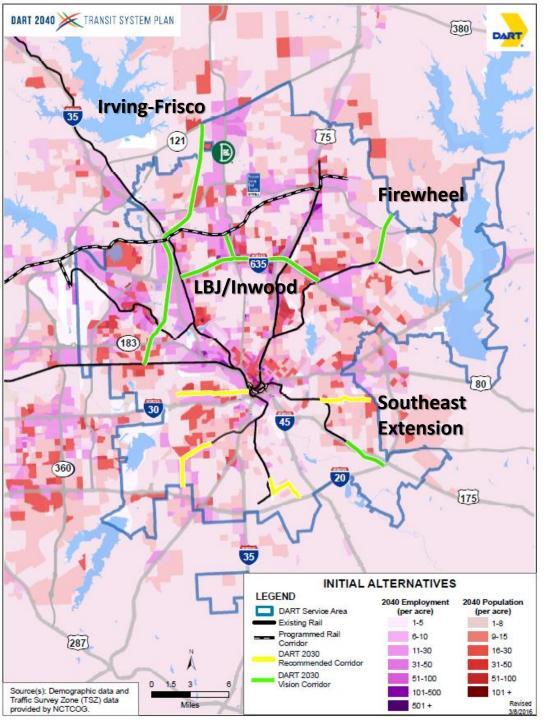
Legacy West Plano





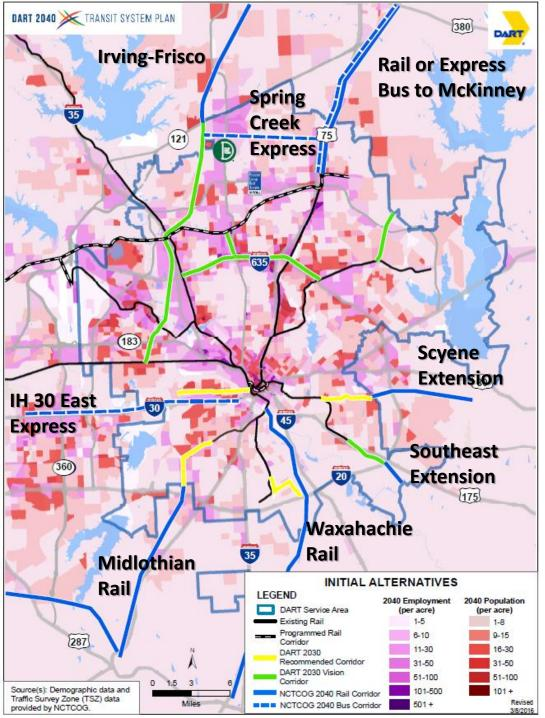
# Initial Alternatives

Deferred 2030
 Transit System Plan
 Corridors



# Initial Alternatives

- Deferred 2030
   Transit System Plan
   Corridors
- 2030 Vision
   Corridors



# Initial Alternatives

- Deferred 2030
   Transit System Plan
   Corridors
- 2030 Vision Corridors
- NCTCOG 2040 Plan Rail and Bus Corridors

# **Financial Capacity**

- There are many potential projects to consider
  - but there is limited financial capacity.
- 2040 Plan will be closely tied to the DART 20-Year Financial Plan :
  - What level of COA/Bus Service Plan changes DART can afford over the next 10-15 years?
  - What longer-range projects or programs can we afford through 2040?

# **Recent Community Meetings**



Monday, March 21 | 6:30pm Gale Fields Recreation Center 1701 Dairy Road, Garland



Wednesday, March 23 | Noon DART Board Room 1401 Pacific Avenue, Dallas



Wednesday, March 23 | 6:30pm Eastfield College Pleasant Grove Campus 802 South Buckner. Dallas



**Thursday, March 24 | 6:30pm** Addison Conference Centre 15650 Addison Road, Addison



**Tuesday, March 29 | 6:30pm** West Dallas Multipurpose Center 2828 Fish Trap Road, Dallas



Wednesday, March 30 | 6:30pm Hampton Illinois Library 2951 S Hampton Road, Dallas



Thursday, March 31 | Noon
Urban Towers
222 W. Las Colinas Blvd, Irving



### **Outreach Efforts**

- March 9 City/Agency Staff Meeting
- www.DART.org/2040 / www.transporteDART.org
- DART MySidewalk page <u>www.DART.org/Talk2040</u>
- Email to 2040Plan@DART.org
- Email/text notifications to subscriber lists
- Social media posts
- Bilingual brochure on buses/trains
- Community meetings
- Stakeholder briefings

# Suggestions We've Heard

#### **RAIL**

BUS

- Dallas North Tollway Rail
- TRE Extension south to HSR station area
- Streetcar to Knox-Henderson area, other
- Infill Knox-Henderson Station
- Operational improvements to the current rail system

- More frequent service
- Express and Rapid Bus service
- Crosstown routes
- Weekend service
- Straighter/simpler network
- New or enhanced last mile connections/ partnerships.

# **Next Steps**

- Review public and stakeholder input
- Define initial alternatives
- Develop evaluation criteria and analysis tools
- Conduct evaluation to develop short list of projects and programs
- Update financial affordability relative to FY17 Financial Plan development
- Continue briefings with DART Board of Directors and key stakeholders

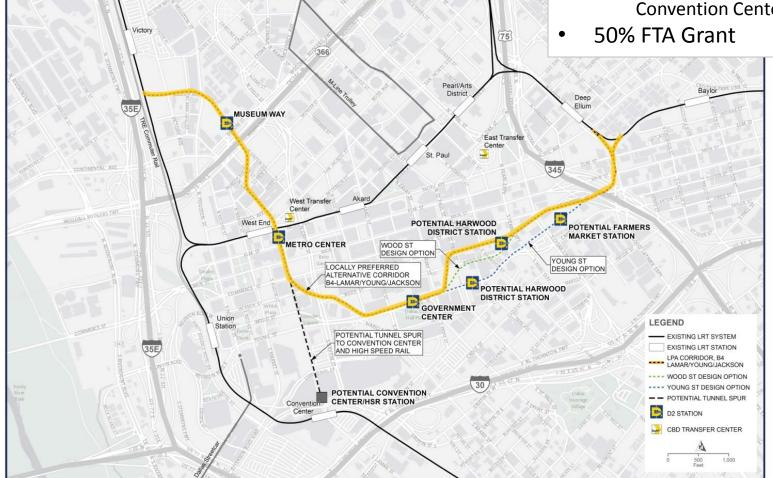


214.979.1111 www.DART.org 2

# **D2 Project**

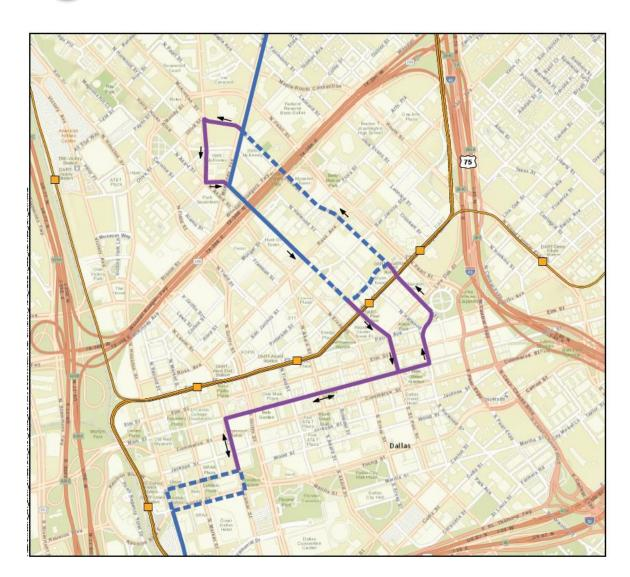
#### **FY16 Financial Plan Assumptions**

- 2021 Service Date
- \$650 M Project Cost (YOE)
  - Excluding tunnel spur to Convention Center



# 3

## **Dallas Streetcar Central Link**



- Proposed Locally Preferred Alternative
- DART FY16

   Financial Plan
   includes \$80M
   for project
  - \$40M external funds

