Memorandum



DATE May 5, 2016

The Honorable Members of the Transportation and Trinity River Project Committee:

Lee M. Kleinman (Chair), Deputy Mayor Pro Tem Erik Wilson (Vice-Chair), Sandy Greyson,
Mayor Pro Tem Monica R. Alonzo, Adam Medrano, and Casey Thomas II

SUBJECT 2017 Bond Program Technical Criteria/Policy for Flood, Drainage, and Erosion Propositions

On Monday, May 9, 2016, you will be briefed on 2017 Bond Program Technical Criteria/Policy for Flood, Drainage and Erosion Propositions. The briefing materials are attached for your review.


Please feel free to contact me if you have any questions or concerns.

Mark McDaniel

Assistant City Manager

c: Honorable Mayor and Members of the City Council A.C. Gonzalez, City Manager Christopher D. Bowers, Interim City Attorney Craig D. Kinton, City Auditor Rosa A. Rios, City Secretary Daniel F. Solis, Administrative Judge Ryan S. Evans, First Assistant City Manager

Eric D. Campbell, Assistant City Manager
Jill A. Jordan, P.E., Assistant City Manager
Joey Zapata, Assistant City Manager
Jeanne Chipperfield, Chief Financial Officer
Sana Syed, Public Information Officer
Elsa Cantu, Assistant to the City Manager – Mayor & Council



2017 Bond Program

Technical Criteria/Policy for Flood, Drainage and Erosion Propositions

Transportation and Trinity River Project
Committee

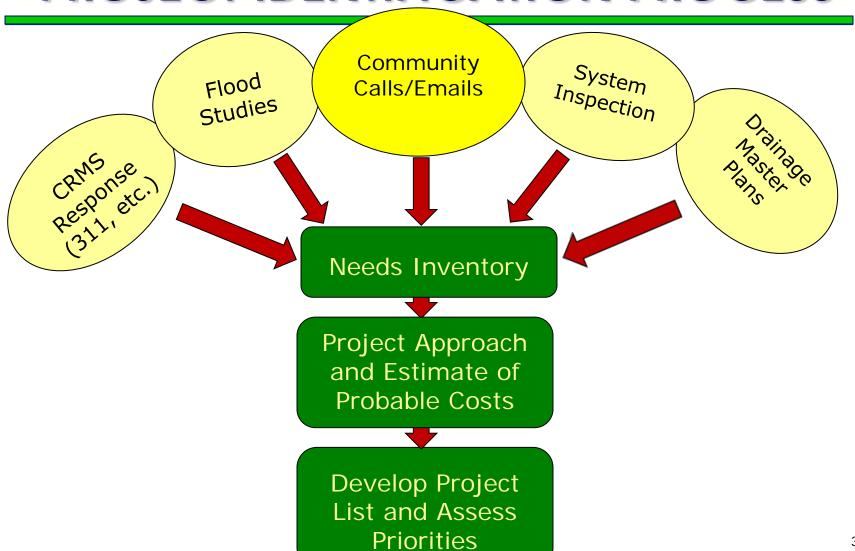
May 9, 2016

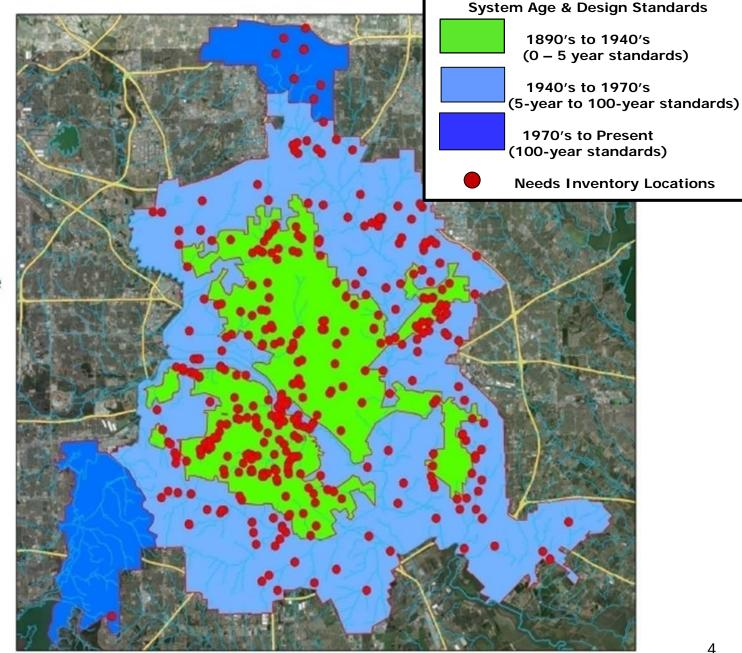


PURPOSE

- Provide overview of how projects are identified
- Seek feedback on priorities for Bond Program Improvements (Technical Selection Criteria)
- Confirm policy for drainage projects in the 2017 Bond Program

PROJECT IDENTIFICATION PROCESS





in the City are associated with areas developed with inadequate standards

The majority

of the needs

History of Urbanization in Dallas

POLICY AND TECHNICAL SELECTION CRITERIA

- Project selection should advance Council Objectives
- Technical Criteria used to initially rank each project
- Approval is needed for Technical Selection Criteria

TWO STEP EVALUATION PROCESS

Technical Criteria

- Primary Focus: Public Safety!!
- Project cost effectiveness
- Number of people and properties benefitted

Balancing Criteria:

- Supports Neighborhood Plus
- Supports Economic Development
- Provides enhanced Quality of Life
- Leverages matching funds, cost share agreements

Typical Priority Order:

Critical Infrastructure

Community Needs

Othe<mark>r Projects</mark> with Local Impact as Funding Allows

DRAINAGE BOND CATEGORIES

- Flood Protection
- Storm Drainage Relief Systems
- Erosion Control



Pavaho Pump Station - 2006 Bond Program

CATEGORIES OF NEEDS: REGULATORY PROJECT COMPLIANCE

Drainage projects must comply with one or more:

- Applicable Local, State and Federal Law (in particular, Clean Water Act, Section 404)
- FEMA Floodplain Management Policy that requires minimum design to no less than 100-year flood elevation PLUS 2 to 3 feet freeboard
- City of Dallas Floodplain Ordinance (§ 51A.105)
- City of Dallas Drainage Criteria Manual (under revision as part of Urban Design Initiative)

CATEGORIES OF NEEDS: PROJECT PLANNING AND DEVELOPMENT

Drainage projects are implemented through project definition from one or more:

- East/West Interior Drainage Plans
- Watershed Master Plans and Drainage Studies
- Local Hydrologic and Hydraulic studies
- Steady and unsteady state computer modeling to reflect how water passes through an area

FLOOD PROTECTION CATEGORY


Implements recommendations from Floodplain Management Plans and Studies: bridges, channels, levees, pump stations and sump improvements, voluntary purchase of flood prone properties and major maintenance

Technical Ranking Criteria	Points
Frequency of flooding	Up to 25
Depth of flooding (100-year frequency event)	Up to 30
Depth x velocity of flow over bridges	Depth x velocity
Number of structures affected	3 points/structure
Ratio of project costs per protected structure	Up to 10

Total Points: Up to 500 points

FLOOD PROTECTION: POLICY QUESTIONS

- Do you want majority of flood protection category to focus on City-wide projects?
- Do you prefer a neighborhood focus?
- Should we consider weighing the ability to match/leverage other funds?



STORM DRAINAGE RELIEF CATEGORY

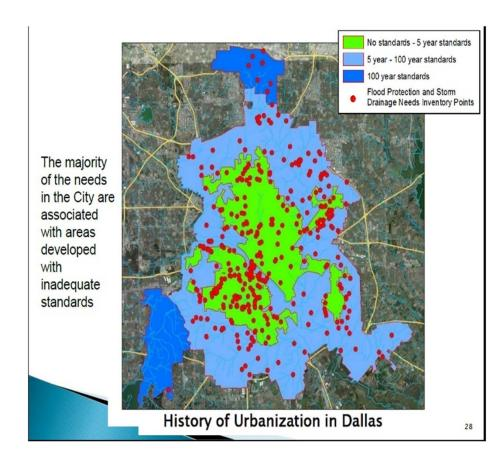
Provides additional drainage systems for areas served by undersized drainage systems: upgrades and/or extensions of storm drain systems, also can include repetitive loss

Technical Ranking Criteria	Points
Type/effects of flooding	Up to 20 points
Frequency of flooding	Up to 25 points
Depth of 100-year flooding	Up to 30 points
Number of affected structures	3 points per structure
Ratio of cost/affected structure	Up to 10 points

Total Points: Up to 500 points

STORM DRAINAGE RELIEF POLICY QUESTIONS:

 Do you want to apply any weight to projects that advance neighborhood initiatives?



EROSION CONTROL CATEGORY


Provides armoring and erosion control for public and private property along natural creeks: includes protection for streets, bridges, alleys and homes

Technical Ranking Criteria	Points
Ratio of Distance to structure/depth of erosion	Up to 40 points
Rate of creek bank loss	Up to 40 points
Ratio of cost to number of structures protected	Up to 20 points
Type of threat: 1: Homes, garages, streets, alleys, bridges 2: Pools and other permanent structures 3: Fences, yards, privately owned retaining walls	Up to 15 points Up to 5 points 0 points

Total Points: Up to 115 points

EROSION CONTROL POLICY QUESTIONS:

- Do we want to continue to provide erosion control to private property?
- If so, should we consider implementing 50/50 cost share?



Meadowcliff Drive, 2015

ADDITIONAL POLICY QUESTIONS

Repetitive Loss Purchase of Flood Prone Properties:

- Should we purchase Flood Prone Properties?
- If so, should we strictly use FEMA guidelines of purchase of repetitive loss properties that have flood insurance only?
- If so, should we consider purchase of properties where the cost of related improvements exceeds the cost of purchase?

SUMMARY OF POLICY QUESTIONS

- Do you want majority of flood protection category to focus on City-wide projects?
- 2. Do you prefer a neighborhood focus?
- 3. Should we consider weighing the ability to match/leverage other funds?
- 4. Do you want to apply any weight to projects that advance neighborhood initiatives?
- 5. Do we want to continue to provide erosion control to private property?
- 6. If so, should we consider implementing an 50/50 cost share for erosion projects?

SUMMARY OF POLICY QUESTIONS (Continued)

- 7. Should we purchase flood prone properties?
- 8. If so, should we strictly use FEMA guidelines of purchase of repetitive loss properties that have flood insurance only?
- 9. If so, should we consider purchase of properties where the cost of related improvements exceeds the cost of purchase?

Questions?

APPENDIX A

CAPITAL IMPROVEMENT PROGRAM PROJECT RATING FORM

CATEGORY: FLOOD MANAGEMENT1

This category includes sites for which channel improvements, levees, detention basins, or bridge or culvert replacements are necessary to reduce flooding; also included is the voluntary purchase of homes in the flood plain when no other viable alternative exists.

Projec	t: Date:	
No.	Criteria	Points
1	Frequency of flooding	
2	Depth of flooding	
3	Depth X velocity over bridges	
4	Number of affected structures X 3	
5	Ratio of (cost/affected structures)	
	TOTAL POINTS	

Criteria: 1. Frequency of flooding

Frequency	Points
2-year or less	25
5-year	20
10-year	18
25-year	15
100-year	10



2. Depth of flooding (100-year)

Depth	Points
4 feet or more	30
2 to 4 feet	25
1 to 2 feet	15
Less than 1 foot	5

3. Depth and velocity of flow over bridges (100-year)

(depth of flow on roadway in feet) X (velocity in fps) = points

4. Number of affected structures

3 points per affected structure

5. Ratio of cost per affected structure

Value	Points
Less than 100,000	10
100,000 to 500,000	5
Greater than 500,000	1

21

CAPITAL IMPROVEMENT PROGRAM PROJECT RATING FORM


CATEGORY: STORM DRAINAGE RELIEF SYSTEMS1

This category includes additional drainage inlets and storm sewer pipe systems to optimize existing inadequate drainage systems in developed areas.

Project: Date:		
No.	Criteria	Points
1	Type/effect of flooding	
2	Frequency of flooding	
3	Depth of flooding	
4	Number of affected structures X 3	
5	Ratio of (cost/affected structure)	
	TOTAL POINTS:	

Criteria: 1. Type/effect of flooding

Type/effect	Points
Multiple structures	20
Single structure	10
Street only	5



2. Frequency of flooding

Frequency	Points
2-year or less	25
5-year	20
10-year	18
25-year	15
100-year	10

3. Depth of flooding (100-year)

Depth	Points
3 feet or more	30
1 to 3 feet	20
Less than 1 foot	5

2. Number of affected structures

3 points per affected structure

3. Ratio of cost per affected structure

Value	Points
Less than 50,000	10
50,000 to 500,000	5
Greater than 500,000	1

CAPITAL IMPROVEMENT PROGRAM PROJECT RATING FORM

CATEGORY: EROSION CONTROL¹

This category would provide armoring of natural creek banks to protect soil against further erosion loss. Potential projects are classified by type as follows:

- Type 1: Threat to houses, attached garages, streets, alleys and bridges.
- Type II: Threat to pools and other permanent structures not included in Type I.
- Type III: Threat to fences, yards and private retaining walls.

Project: Date:		E
No.	Criteria	Points
1	Ratio of (distance creek bank to structure/depth of creek)	
2	Rate of creek bank loss	
3	Ratio of (cost/number of structures protected)	
4	Type of threat	
	TOTAL POINT	S

Criteria:

1. Ratio of (distance to structure)/(depth)

Ratio value	Poin
0 to 0.25	40
0.26 to 0.59	35
0.60 to 1.00	30
1.01 to 1.25	20
1.26 to 1.50	10
1.51 to 2.00	5
Greater than 2.00	0

SCORE = (TOTAL POINTS X 0.8696) + (3 - Ratio Value)



2. Rate of creek bank loss

Rate	Points
Rapid	40
Moderately fast	30
Moderate	25
Moderately slow	20
Slow	10
Very slow	5

3. Ratio of (cost)/(number of structures protected)

Ratio	Points
0 to 50,000	20
50,001 to 150,000	15
Greater than 150,000	5

4. Type of threat

Type	Points
1	15
II	5
II	0

1 Revised 10/28/05

WHY ARE FLOOD CONTROL AND DRAINAGE CRITICAL?

RECENT DALLAS FLOOD HISTORY

- May 1995 Baylor Emergency Room, Fair Park, highway underpasses and drainage sumps flooded. Fourteen (14) high water related deaths in Dallas
- <u>July 2004</u> Homes and businesses in Ricketts Branch area and various locations in southern Dallas flooded
- March 2006 Sumps on both side of Trinity flooded outside their banks, numerous homes and businesses in those vicinities flooded, some of Baylor's facilities flooded, street flooding occurred north of White Rock Lake
- April 2006 Numerous homes and businesses flooded in the middle part of Mill Creek watershed
- Sept 2007 Flooding of streets and some homes in M Streets (Mill Creek and Peaks Branch)
- March 2008 Numerous homes and businesses flooded in east Dallas, Water levels reached dangerously high levels in sumps,
- <u>June 2009</u> Flooding of streets and some homes in north and west of Fair Park
- Sept 2010 Street flooding in far north and east Dallas
- May/June 2015 Street flooding in West Dallas and Loop 12 Closure; Street flooding in Elm Fork area near Northwest Highway

FLOOD PROTECTION AND DRAINAGE SAVES LIVES



Two lives at risk because of inadequate drainage infrastructure

FLOOD PROTECTION AND DRAINAGE SAVES LIVES

16 deaths blamed on storm



Paul Griffin on Saturday examines some of the damage inflicted on cars at Fair Park during Friday's storm.

4 missing after floods; 100 hurt

and Nora López

The stunning violence of the latest spring storm to slam through the Dallas area became clear Saturday: At least 16 people were dead and as much as \$450 million worth of property damaged after Priday night's ram-

most destructive storms in history were five members of an Oak Cliff family who drowned when floodwaters washed away their car.

At least seven people drowned in other flooded areas. A lightning-caused fire killed a Dallas woman, and a lightning strike killed an Irving boy. Late Saturday, at least four people were missing and feared dead. Late Saturday, searchers continued going through a

911 response times criticized

Please see 16 DEATHS on Page 29A.

By Nora López and Jason Sickles Staff Writers of The Dallas Morning News

During Friday's devastating rains and hail, hundreds of motorists were stranded in city streets submerged under several feet of water. Roofs collapsed under the strain of heavy rain. Families watched in horror as loved ones were swept away in storm drains. Nearly all turned to 911 for help. Many times, all

they got was a busy signal. City officials said the demand for city services was so great late Friday that the calls simply overloaded the 911 system, resulting in busy signals and delayed

response times of up to an hour. "We practice. We train. We study. And we prepar Please see CALLERS on Page 28A.

Fancher, 69, of Lancaster, died in separate incident. Location: South Industrial Blvd. near R.L. Thornton Freeway.

6. Two men drown when their

vehicles enter high water. One of

those killed was 41-year-old Jesus

Vega of Dallas, whose pickup truc

another car from rising water. Loy

was submerged after he pulled

Multiple flood deaths in Sump A drainage area on Industrial Blvd and several other locations after flash flooding during the evening of May 5, 1995

Lives lost, families torn

Storm victims from all walks of life, neighborhoods

By Bill Minutaglio and Eric Garcia Staff Writers of The Dallas Morning News

boundaries when it claimed its vic- headed for a restaurant.

in her neighborhood. The teacher who had proudly posed for a recent photo with her young students. The The marauding storm knew no family of five swept away as they

One woman was saved from the There was the elderly woman flooding - only to be engulfed who quietly cared for the animals Please see VICTIMS on Page 30A.

FW's damage. 30A III Driving tips.

NORTH TEXAS STORMS

FLOOD PROTECTION AND DRAINAGE PROTECT CRITICAL FACILITIES



Flooding of part of Baylor Hospital facilities on March 19, 2006

FLOOD PROTECTION AND DRAINAGE PREVENTS PROPERTY LOSS



Car swept off road, July 29, 2004



Photo 3.10 - Market Hall Parking Lot, Hampton-Oak Lawn Sump Area - March 19, 2006 (source: Dallas Morning News)

FLOOD PROTECTION AND DRAINAGE PREVENTS COMMERCIAL LOSSES




Photo 3.11 - R.L. Thornton Freeway (IH30) "Canyon" at South St. Paul Street, Able Sump Area - March 19, 2006 (source: Dallas Morning News)



Photo 3.7 - Inwood Road at Stemmons Freeway (IH35E), Record Crossing Sump Area - March 19, 2006

FLOOD PROTECTION AND DRAINAGE REDUCES FLOOD INSURANCE COSTS FOR PROPERTY OWNERS



Vicinity of Market Hall

Townhomes on Caddo Street in Mill Creek

