Memorandum



DATE May 19, 2016

The Honorable Members of the Transportation and Trinity River Project Committee: Lee M. Kleinman (Chair), Deputy Mayor Pro Tem Erik Wilson (Vice-Chair), Sandy Greyson, Mayor Pro Tem Monica R. Alonzo, Adam Medrano, and Casey Thomas II

SUBJECT

S.M. Wright Project (I-45, US 175, SH 310) and Road to Work Opportunity Program

On Monday, May 23, 2016, you will be briefed on the S.M. Wright Project (I-45, US 175, SH 310) and Road to Work Opportunity Program. The briefing materials are attached for your review.

Please do not hesitate to contact me if you have any questions or need additional information.

Alan E. Sims, Chief of Neighborhood Plus Planning & Urban Design Department

c: Honorable Mayor and Members of the City Council A.C. Gonzalez, City Manager Christopher D. Bowers, Interim City Attorney Craig D. Kinton, City Auditor Rosa A. Rios, City Secretary Daniel F. Solis, Administrative Judge Ryan S. Evans, First Assistant City Manager Eric D. Campbell, Assistant City Manager Mark McDaniel, Assistant City Manager Jill A. Jordan, P.E., Assistant City Manager Joey Zapata, Assistant City Manager Jeanne Chipperfield, Chief Financial Officer Sana Syed, Public Information Officer Elsa Cantu, Assistant to the City Manager – Mayor & Council

TEXAS DEPARTMENT OF TRANSPORTATION



S.M. Wright Project (I-45, US 175, SH 310) and Road to Work Opportunity Program

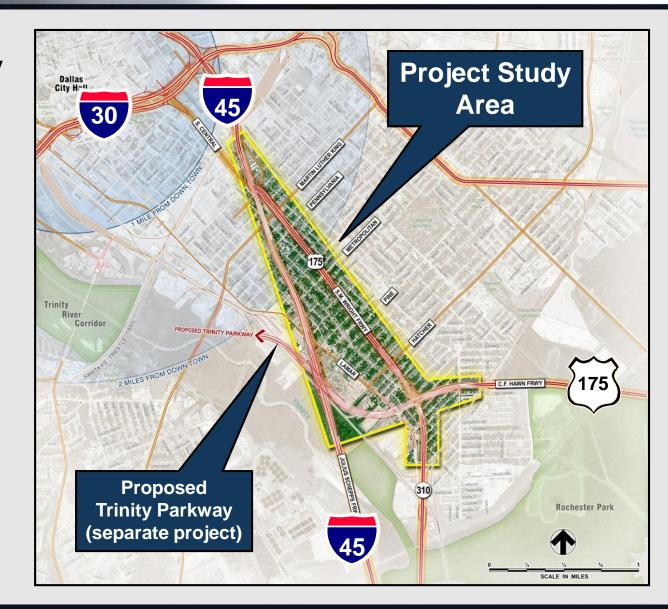
Transportation and Trinity River Project Committee

May 23, 2016



Project Scope

- Increase safety by removing the existing CF Hawn to S.M. Wright curve
- Improve mobility and efficiency
- Enhance community connectivity and aesthetics





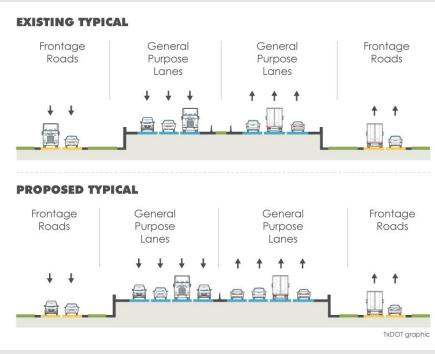
Texas Department of Transportation



Phase I (Under Construction)

 Provides lane balance on I-45 to facilitate new direct connecting CF Hawn ramps

Under Construction

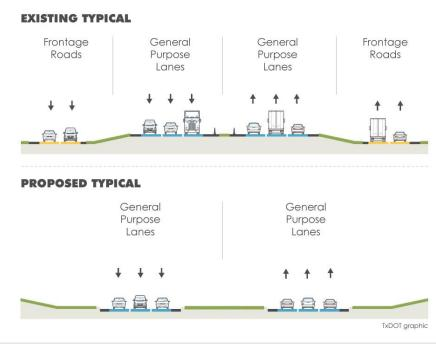


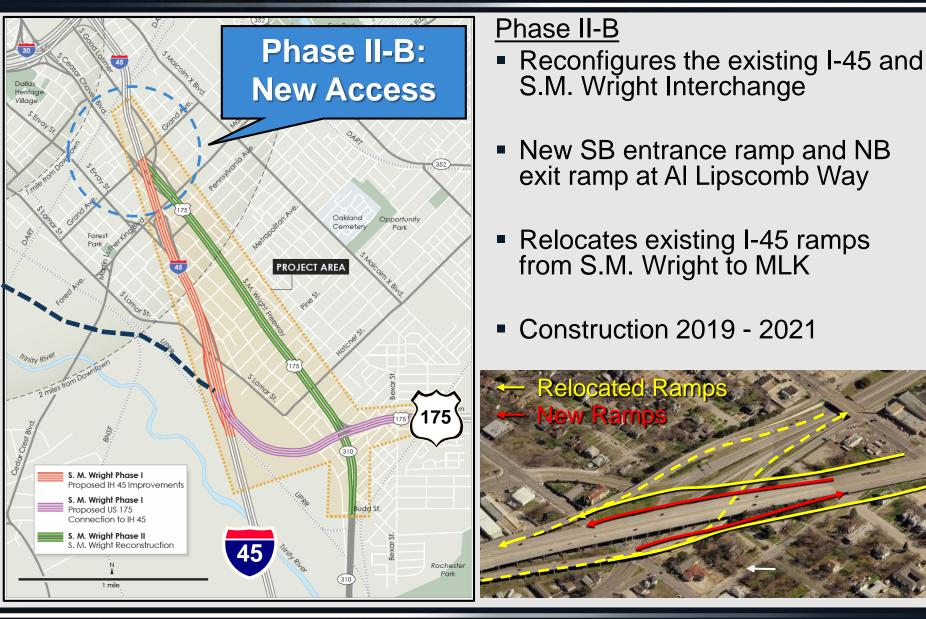


Phase II

 Converts S.M. Wright to a low speed, signalized, pedestrian friendly landscaped arterial

Construction 2019 - 2021





SM Wright Fundamentals

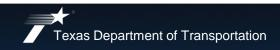


- Current 6-Lane freeway & frontage roads serve over 82,000 vehicles per day (vpd)
- Diversion to I-45 and Trinity Parkway reduces S.M. Wright traffic to about 50,000 vpd
- No longer needs freeway or bridges on S.M. Wright with reduction in traffic
- Remaining local and through traffic volume requires only 6-lane signalized arterial

Existing Traffic Configuration



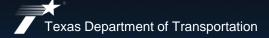
⊢-→ Existing Commuter Flow



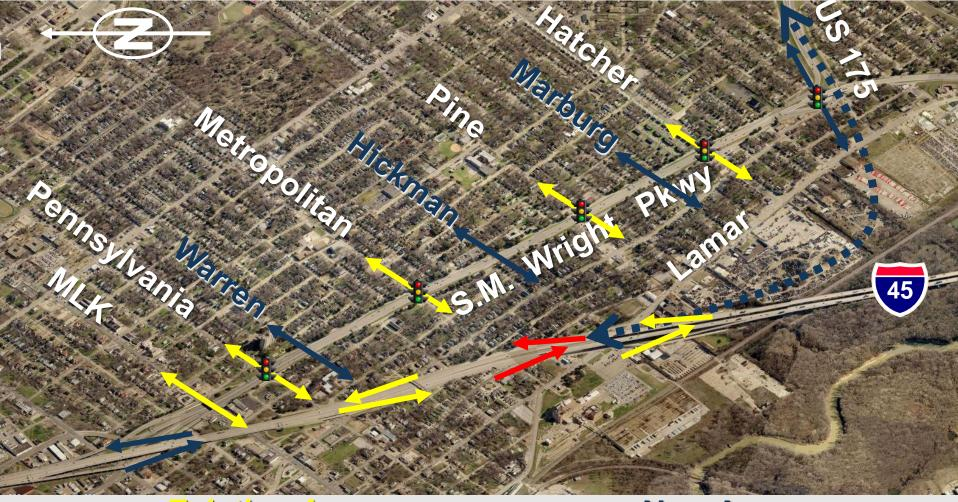
Phase I Proposed Traffic Configuration



Existing Commuter Flow Proposed Commuter Flow



Proposed Access Phase I and Phase II






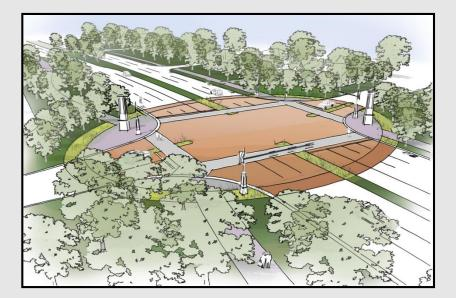


Texas Department of Transportation

Phase II – SM Wright Redevelopment

Conceptual Enhancement Plan







Anticipated ROW Impacts

Phase I (I-45 and US 175)

- Approximately 33 Acres of Additional ROW
- 22 Potential Displacements

Phase II (SM Wright)

- O Acres of Additional ROW
- 0 Potential Displacements

Phase II-B

- Approximately 2 Acres of Additional ROW
- 3 Potential Displacements

Project Estimated Costs

Phase I

- Construction Cost: \$103.9 Million
- ROW Cost: \$17.3 Million
- Total Cost: \$121.2 Million

Phase II

- Estimated Construction Cost: \$37.4 Million
- Estimated ROW Cost: \$0.0 Million
- Estimated Total Cost: \$37.4 Million
- Phase IIB (Funding Not Allocated)
- Estimated Construction Cost: \$31.4 Million
- Estimated ROW Cost: \$3.3 Million
- Estimated Total Cost: \$34.7 Million

Phase I

Environmental Clearance: September 2013 Letting: February 2016

Phase II

Environmental Clearance: September 2013 Letting: February 2019

Phase IIB Public Hearing: Summer 2016 Environmental Clearance: Fall 2016 Letting: February 2019 Open to Traffic: February 2021

PHASE II-B PLANNING



Proposed NB Exit to AI Lipscomb

EXISTING IH 45 -

45

-SAR CHAVEZ

PROPOSED NB ENTRANG

PROPOSED SB ENTRANCE RAMP FROM GRAND

SM WRIGHT (PHASE II-A)

PROPOSED SB IH 45 FRONTAGE ROAD

400

SCALE: 1"=400'

PRELIMINARY SUBJECT TO CHANGE

600 800

EXISTING SB IH 45 -FRONTAGE ROAD

> PROPOSED NB IH 45 FRONTAGE ROAD

- EXISTING NB ENTRANCE RAMP FROM LAMAR

EXISTING NB IH 45 FRONTAGE ROAD - PROPOSED SM WRIGHT (PHASE II-B)

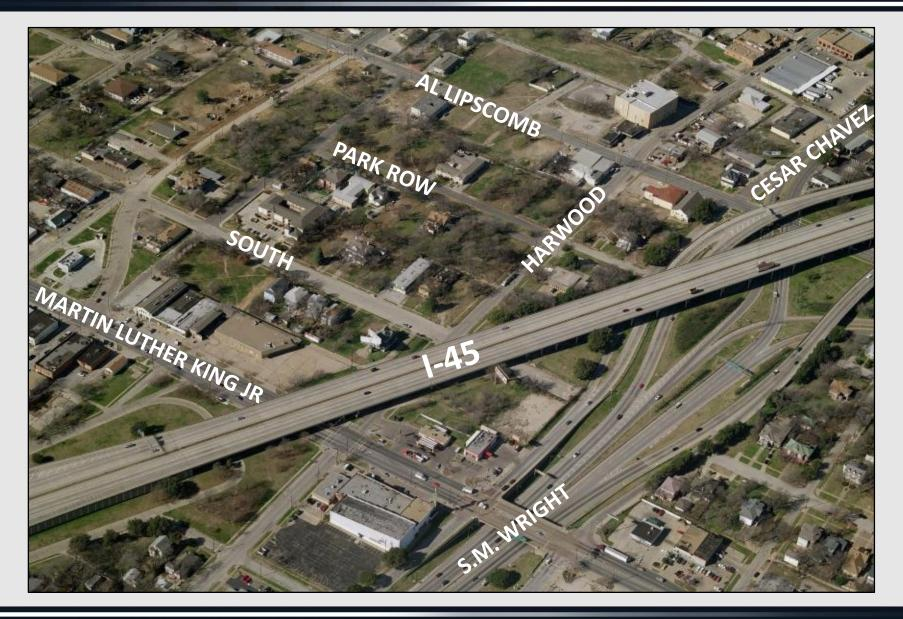
LEGEND:

PROPOSED NB EXIT RAMP TO GRAND

 PROPOSED BRIDGE
EXISTING BRIDGE TO REMAIN
PROPOSED MAINLANES
EXISTING MAINLANES TO REMAIN
PROPOSED RAMP
EXISTING RAMP TO REMAIN
PROPOSED FRONTAGE ROAD
EXISTING FRONTAGE ROAD TO REMAIN
PROPOSED LOCAL STREET
 EXISTING ROW
 PROPOSED ROW
 PROPOSED CURB/EDGE OF PAVEMENT
PROPOSED REMOVAL OF PAVEMENT
LANE DIRECTION ARROWS



Existing View Looking Northwest



Proposed View Looking Northwest



Proposed SB Entrance from AI Lipscomb

EXISTING IH 45 -

45

ESAR CHAVEA

PROPOSED NB ENTRANG RAMP FROM MLK

PROPOSED SB ENTRANCE RAMP FROM GRAND

SM WRIGHT (PHASE II-A)

PROPOSED SB IH 45 -FRONTAGE ROAD

PROPOSED RECONSTRUCTED — SB EXIT RAMP TO LAMAR

EXISTING SB IH 45 -FRONTAGE ROAD

> PROPOSED NB IH 45 FRONTAGE ROAD

- EXISTING NB ENTRANCE RAMP FROM LAMAR

EXISTING NB IH 45 FRONTAGE ROAD

600 800

0 400 60 SCALE: 1"=400'

PRELIMINARY SUBJECT TO CHANGE

- PROPOSED SM WRIGHT (PHASE II-B)

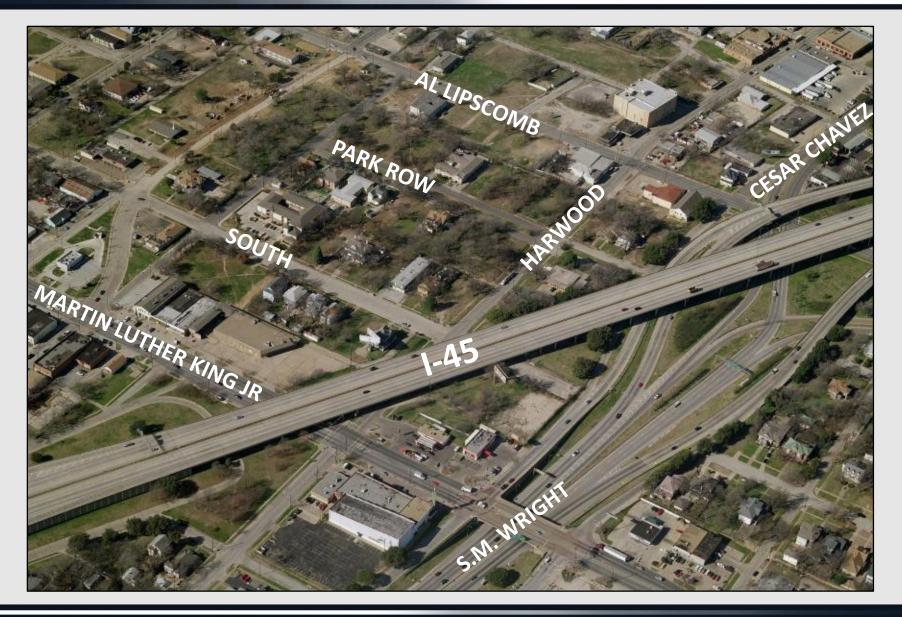
LEGEND:

PROPOSED NB EXIT

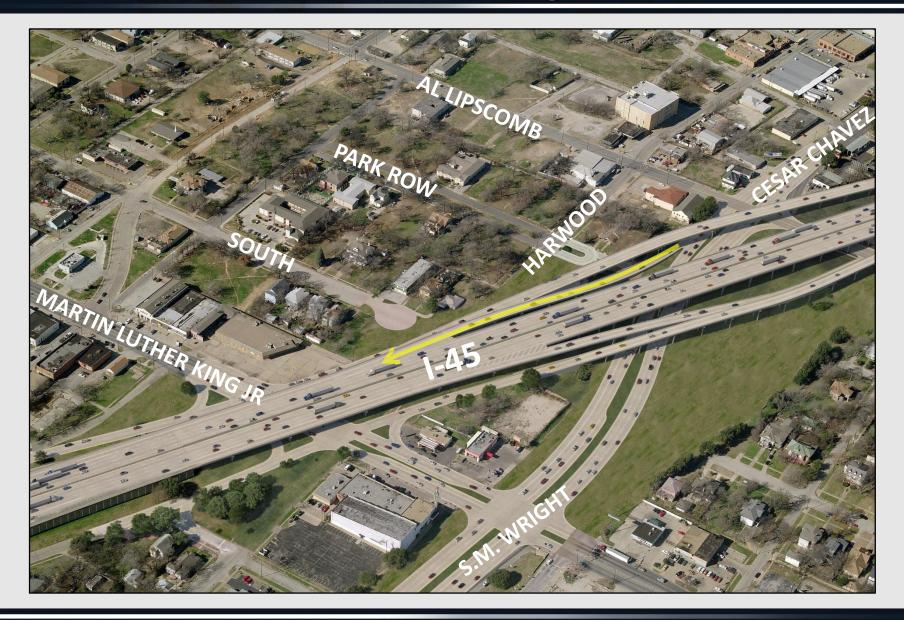
PROPOSED BRIDGE
EXISTING BRIDGE TO REMAIN
PROPOSED MAINLANES
EXISTING MAINLANES TO REMAIN
PROPOSED RAMP
EXISTING RAMP TO REMAIN
PROPOSED FRONTAGE ROAD
EXISTING FRONTAGE ROAD TO REMAIN
PROPOSED LOCAL STREET
EXISTING ROW
PROPOSED ROW
PROPOSED CURB/EDGE OF PAVEMENT
PROPOSED REMOVAL OF PAVEMENT
LANE DIRECTION ARROWS



Existing View Looking Northwest



Proposed View Looking Northwest



Reconfigure Existing Interchange

EXISTING IH 45 -

45

ISAR CHAVEL

PROPOSED NB ENTRANG RAMP FROM MLK

PROPOSED SB ENTRANCE RAMP FROM GRAND

SM WRIGHT (PHASE II-A)

PROPOSED SB IH 45 -FRONTAGE ROAD

EXISTING SB IH 45 -FRONTAGE ROAD

> PROPOSED NB IH 45 FRONTAGE ROAD

- EXISTING NB ENTRANCE RAMP FROM LAMAR

EXISTING NB IH 45 FRONTAGE ROAD

600 800

0 400 60 SCALE: 1''=400'

PRELIMINARY SUBJECT TO CHANGE

- PROPOSED SM WRIGHT (PHASE II-B)

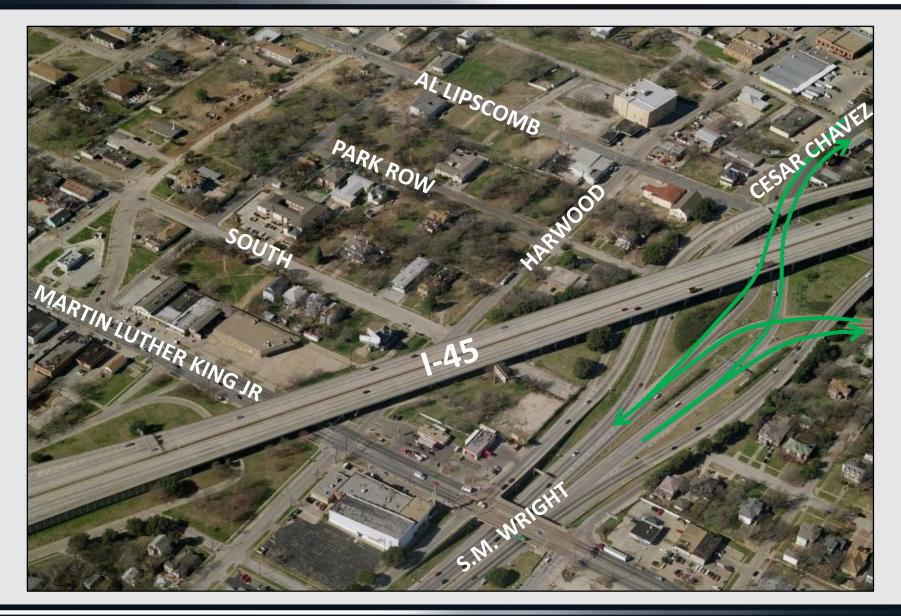
LEGEND:

PROPOSED NB EXIT RAMP TO GRAND

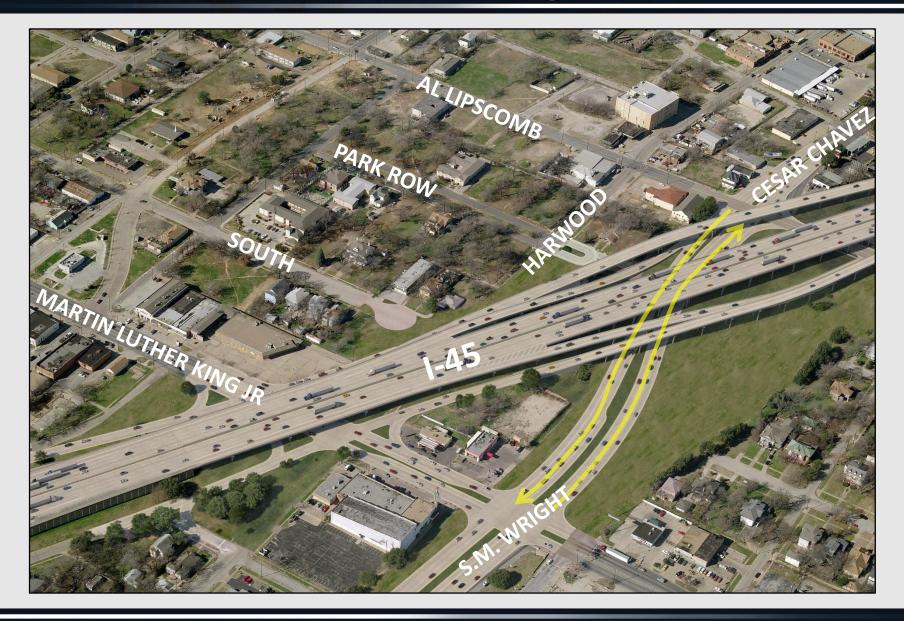
PROPOSED BRIDGE
EXISTING BRIDGE TO REMAIN
PROPOSED MAINLANES
EXISTING MAINLANES TO REMAIN
PROPOSED RAMP
EXISTING RAMP TO REMAIN
PROPOSED FRONTAGE ROAD
EXISTING FRONTAGE ROAD TO REMAIN
 PROPOSED LOCAL STREET
 EXISTING ROW
 PROPOSED ROW
 PROPOSED CURB/EDGE OF PAVEMENT
PROPOSED REMOVAL OF PAVEMENT
LANE DIRECTION ARROWS



Existing View Looking Northwest



Proposed View Looking Northwest



Relocate NB Entrance from MLK

EXISTING IH 45 -

45

SARCHAVER

PROPOSED NB ENTRANG RAMP FROM MLK

PROPOSED SB ENTRANCE RAMP FROM GRAND

SM WRIGHT (PHASE II-A)

PROPOSED SB IH 45 FRONTAGE ROAD

EXISTING SB IH 45 -FRONTAGE ROAD

> PROPOSED NB IH 45 FRONTAGE ROAD

- EXISTING NE ENTRANCE RAMP FROM LAMAR

EXISTING NB IH 45 FRONTAGE ROAD

600

0 400 60 SCALE: 1''=400'

PRELIMINARY SUBJECT TO CHANGE

800

- PROPOSED SM WRIGHT (PHASE II-B)

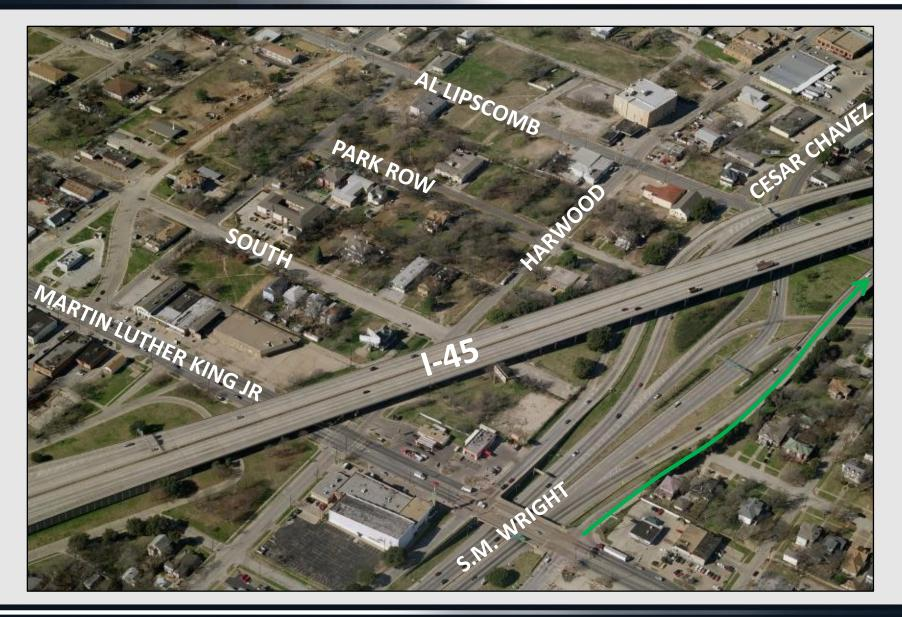
LEGEND:

PROPOSED NB EXIT RAMP TO GRAND

	PROPOSED BRIDGE
	EXISTING BRIDGE TO REMAIN
	PROPOSED MAINLANES
	EXISTING MAINLANES TO REMAIN
	PROPOSED RAMP
	EXISTING RAMP TO REMAIN
	PROPOSED FRONTAGE ROAD
	EXISTING FRONTAGE ROAD TO REMAIN
1	PROPOSED LOCAL STREET
	EXISTING ROW
	PROPOSED ROW
	PROPOSED CURB/EDGE OF PAVEMENT
*****	PROPOSED REMOVAL OF PAVEMENT
\Rightarrow	LANE DIRECTION ARROWS



Existing View Looking Northwest



Proposed View Looking Northwest



Relocate SB Exit to MLK

EXISTING IH 45 -

45

-SAR CHAVEZ

PROPOSED NB ENTRANG

PROPOSED SB ENTRANCE RAMP FROM GRAND

SM WRIGHT (PHASE II-A)

PROPOSED SB IH 45 -FRONTAGE ROAD

PROPOSED NB IH 45 FRONTAGE ROAD

- EXISTING NB ENTRANCE RAMP FROM LAMAR

EXISTING NB IH 45 FRONTAGE ROAD

600

0 400 60 SCALE: 1''=400'

PRELIMINARY SUBJECT TO CHANGE

800

- PROPOSED SM WRIGHT (PHASE II-B)

LEGEND:

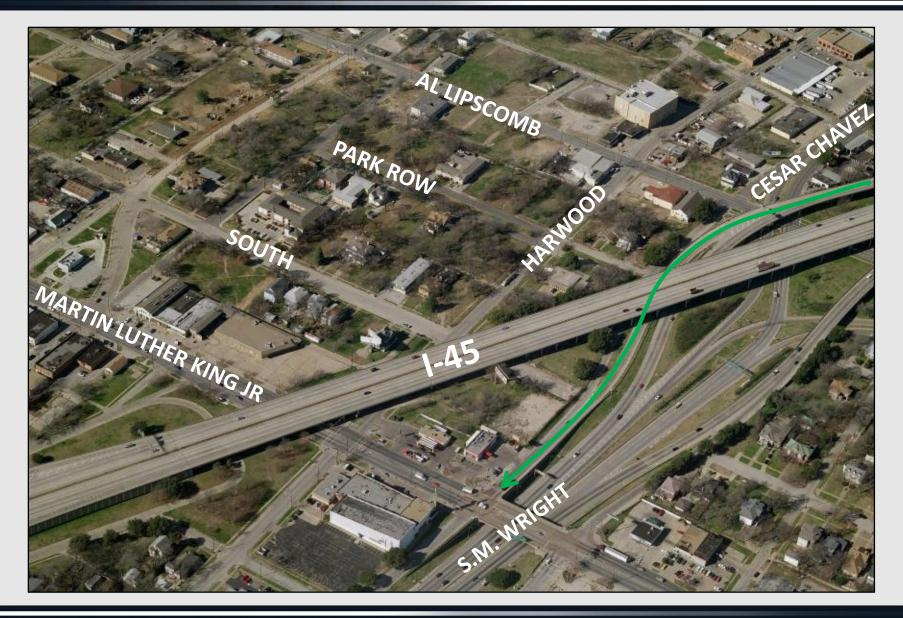
88

PROPOSED NB EXIT RAMP TO GRAND

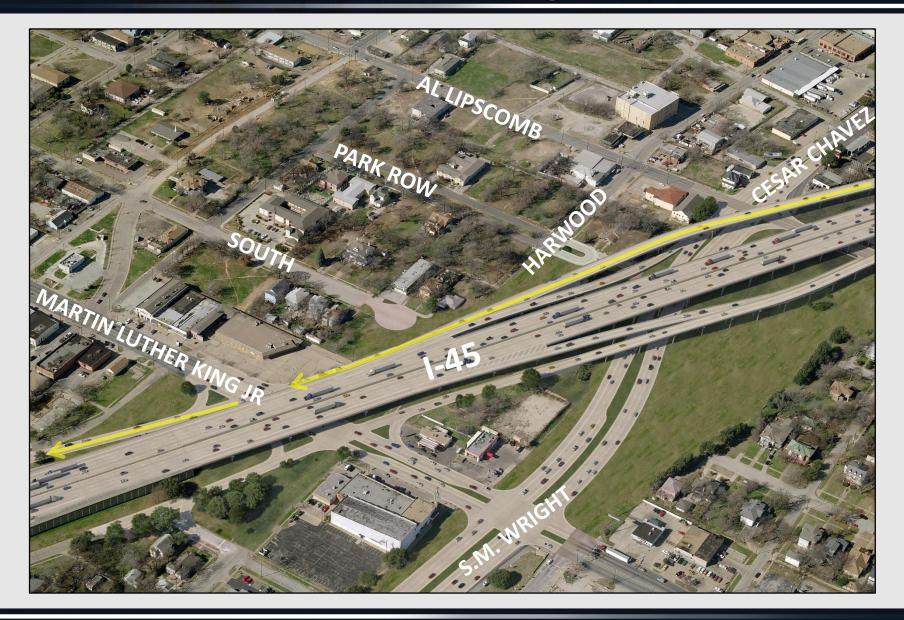
	PROPOSED BRIDGE
	EXISTING BRIDGE TO REMAIN
	PROPOSED MAINLANES
	EXISTING MAINLANES TO REMAIN
	PROPOSED RAMP
	EXISTING RAMP TO REMAIN
	PROPOSED FRONTAGE ROAD
	EXISTING FRONTAGE ROAD TO REMAIN
	PROPOSED LOCAL STREET
	EXISTING ROW
	PROPOSED ROW
	PROPOSED CURB/EDGE OF PAVEMENT
*****	PROPOSED REMOVAL OF PAVEMENT
\Rightarrow	LANE DIRECTION ARROWS




Existing View Looking Northwest




Proposed View Looking Northwest



View on SM Wright Looking North



View Looking Southwest



Phase II-B Contact Information

TxDOT Project Manager Mr. Stephen Endres, P.E. Texas Department of Transportation 4777 E Highway 80 Mesquite, Texas 75150 Phone: (214) 320-4469 Fax: (214) 320-4470 Email: <u>stephen.endres@txdot.gov</u>

> Additional information available at: <u>smwrightproject.org</u>



PHASE I CONSTRUCTION



General Information

Project Information

US 175 From I-45 to East of Bexar Street

Project Scope

- Construction of freeway facility and direct connectors
- Roadway, Bridges, Traffic Control Plan, Retaining Walls, Drainage, Traffic, Etc.

Letting: February 2016 Construction Time:819 Working Days Contractor: Webber, LLC Construction Cost: \$103,886,639.99

First 60 Days of Construction

First 60 Days of Construction Will Include The Following:

Bridge Construction

Drill Shafts, Footings, Columns at I-45

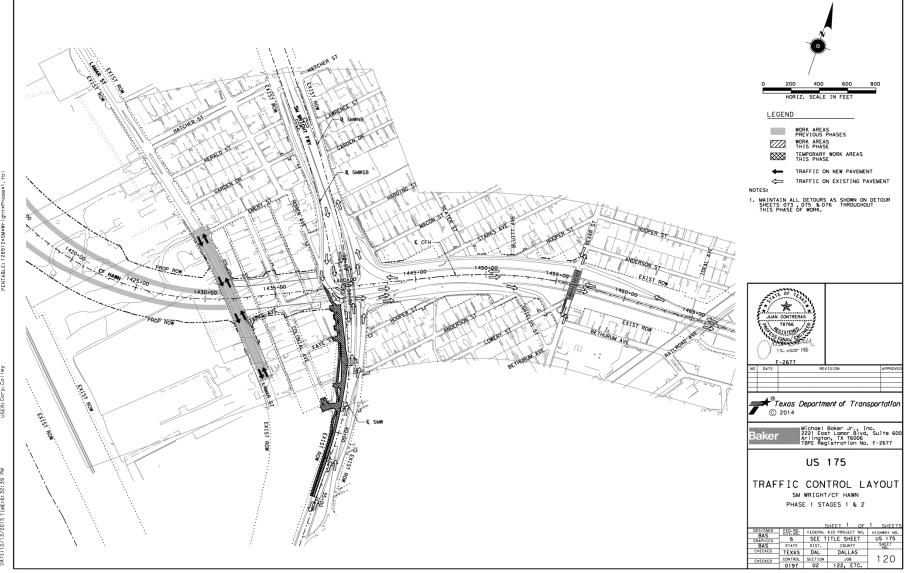
Roadway Construction

Pavement work along I-45, SH 310, US 175 and Lamar Street

Local Street Closures

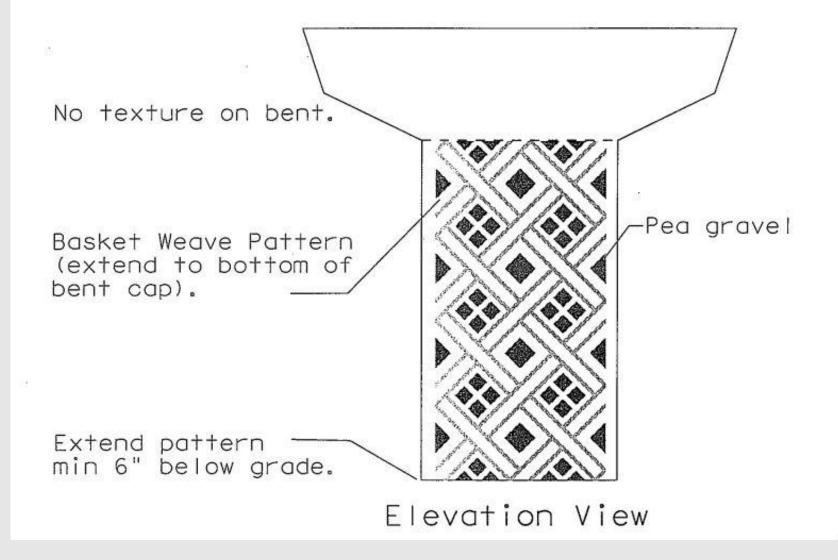
Frontage Road access to SH 310 will be closed at the following streets: Haven Street, Colonial Ave, Faye Street, Starks Ave.

Local Street Closures

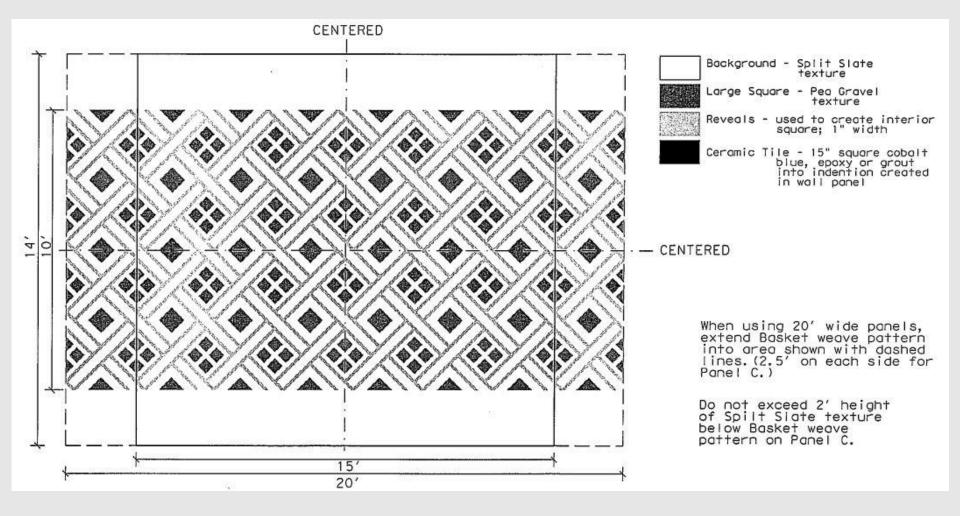


ugb

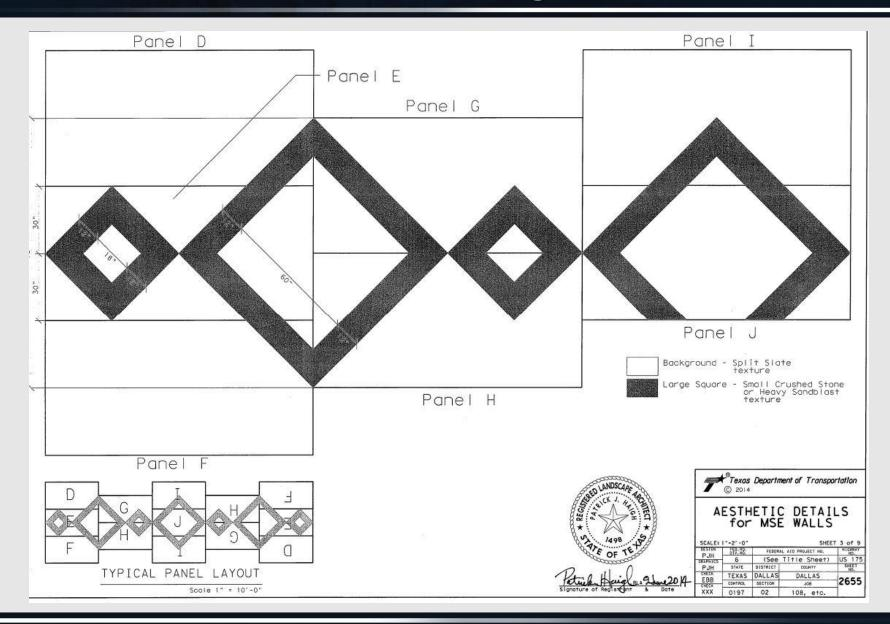
Aesthetics - Bridges



Aesthetics - Noise walls

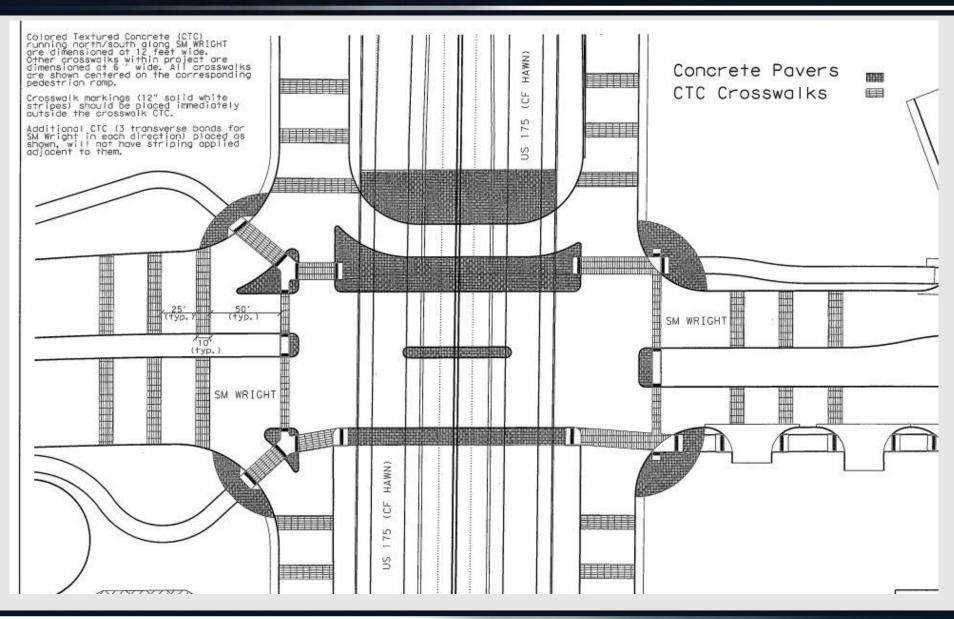


Aesthetics - Retaining Walls





Aesthetics - Intersections



Texas Department of Transportation

Phase I Contact Information

TxDOT Construction Project Manager Mr. Jason Mashell, P.E. Texas Department of Transportation 4777 E Highway 80 Mesquite, Texas 75150 Phone: (214) 320-4446 Email: jason.mashell@txdot.gov

Area Engineer: Noel Paramanantham, P.E.

Assistant Area Engineer: Elliott Stovall, P.E.

Public Information Officer: Michelle Raglon

Road-to-Work Opportunity Program



The Road-to-Work Opportunity Program is:

- A response to community's request for jobs and contracts associated with the S.M. Wright Parkway construction project
- A North Central Texas Council of Governments (NCTCOG) project, funded by the Federal Highway Administration (FHWA) and TxDOT
- Currently entering 3rd year of a four-year pilot program

Road-to-Work - Goals

- Increase workforce diversification of experienced workers, primarily those living within the target area of South Dallas/Fair Park
- Increase Disadvantaged Enterprise Program (DBE) firms' capacity to compete for transportation contracts
- Strengthen the economic viability of the community



Road-to-Work - Services

- Candidate recruitment and screening
 - Skills-matching
 - Drug Testing
- Participant coaching
 - Soft skills development
 - Problem resolution
- Training Partnerships
 - CitySquare
 - UTA
- Employer interview coordination

Road-to-Work – Current Status

- 300+ applicants to date
 - 69% with prior construction experience
 - 58% Southern Dallas; 16% from Fair Park area
 - Participants from 80 different zip codes
- 65 placements to date
 - 42% exceeded 90 days
- Challenges
 - Contractors want valid Texas License
 - S.M. Wright Parkway contract re-letting; Jobs further away

Questions?