TRANSPORTATION & TRINITY RIVER PROJECT COMMITTEE

DALLAS CITY COUNCIL COMMITTEE AGENDA

RECEIVED

2016 JAN -7 PM 4:41

CITY SECRETARY DALLAS, TEXAS MONDAY, JANUARY 11, 2016 CITY HALL COUNCIL BRIEFING ROOM, 6ES 1500 MARILLA DALLAS, TEXAS 75201 1:00 P.M. – 2:30 P.M.

Chair, Councilmember Lee M. Kleinman
Vice-Chair, Deputy Mayor Pro Tem Erik Wilson
Councilmember Sandy Greyson
Mayor Pro Tem Monica R. Alonzo
Councilmember Adam Medrano
Councilmember Casey Thomas, II

Call to Order

- Approval of Minutes
- DFW Airport Board Interviews and Selection Recommendation
 - Sam Coats
 - V. Raj Narayanan
 - Amir Rupani
 - William Tsao

Lee M. Kleinman, Chair

BRIEFINGS

3. LBJ East Corridor Mobility Options

Michael Morris, Director of

Transportation, North Central Texas

Council of Governments

4. Advanced Funding Agreement for Skyline Trail (Briefing Memo)

Sarah Standifer, Director, Trinity Watershed Management

- 5. **INTERAGENCY TRANSPORTATION REPORT** (For Informational Purposes only)
- 6. UPCOMING AGENDA ITEMS

January 13, 2016

- A. Agenda Item #2: Authorize a twenty-four month professional services contract with M S Benbow and Associates for specialty consulting on aviation projects for the Dallas Airport Systems and Dallas Love Field for the period January 2016 through January 2018 (AVI)
- B. Agenda Item #27: Authorize a professional services contract with TranSystems Corporation d/b/a TranSystems Corporation Consultants for the engineering design of a street petition project for Lonsdale Avenue from Sarah Lee Drive to Lake June Road and two bridge repair projects along Second Avenue over White Rock Creek (PBW)
- Agenda Item #28: Authorize the rejection of bids for a thirty-six month sidewalk and barrier free ramp installation paving services contract; and, the re-advertisement for new bids (PBW)

A quorum of the City Council may attend this Council Committee meeting

- D. Agenda Item #33: Authorize (1) a Local Transportation Project Advanced Funding Agreement with the Texas Department of Transportation for the design and construction of the Trinity Skyline Trail from Sylvan Avenue to the City of Irving's Campion Trail; (2) the receipt and deposit of Transportation Alternatives Program Funds from the Texas Department of Transportation in an amount not to exceed \$2,989,994; (3) an increase in appropriations in the amount of \$2,989,994 in the TXDOT Transportation Advance Management System Fund; and (4) payment to the Texas Department of Transportation in the amount of \$180,000 (TWM)
- E. Agenda Item #34: Ratify the emergency rental of pumps and pumping equipment for pumping operations to relieve flooding at Loop 12 and Eagle Ford Sump - Moir Watershed Services, L.L.C - Not to exceed \$125,600 (TWM)
- F. Agenda Item #36: Authorize an increase in the contract with AUI Contractors, LLC for additional construction services associated with the major maintenance and rehabilitation improvements project at the Southside Wastewater Treatment Plant Not to exceed \$195,126, from \$8,212,864 to \$8,407,990 (DWU)
- G. Agenda Item #37: Authorize Supplemental Agreement No. 3 to the engineering services contract with HDR Engineering, Inc. for additional construction administration services associated with process improvements at the Central Wastewater Treatment Plant Not to exceed \$149.806, from \$4,370,475 to \$4,520,281 (DWU)
- H. Addendum Item: Authorize an application for Grant Project (Materials Management Call) from the North Central Texas Council of Governments through funding from the Texas Commission on Environmental Quality to support litter and illegal dumping abatement and community cleanup events from April 2016 thru June 2017 (CCS)
- I. Addendum Item: Authorize the (1) deposit of the amount awarded by the Special Commissioners in the condemnation proceeding styled <u>City of Dallas v. Greenville Ross Partners, Ltd., et al.</u>, Cause No. CC-15-04756-B, pending in Dallas County Court at Law No. 2, to acquire a subsurface easement under approximately 7,621 square feet of land located on Live Oak Street at its intersection with Haskell Avenue for the Mill Creek/Peaks Branch/State Thomas Drainage Relief Tunnel Project; and (2) settlement of the condemnation proceeding for an amount not to exceed the award Not to exceed \$30,436 (\$27,436 plus closing costs and title expenses not to exceed \$3,000); an increase of \$1,525 from the amount Council originally authorized for this acquisition (TWM)

January 27, 2016

- A. Draft Agenda Item: An ordinance approving Dallas/Fort Worth International Airport Board Resolution No. 2015-11-224, amendments to the Construction and Fire Prevention Standards to adopt the 2014 National Electrical Code and certain 2015 series model codes published by the International Code Council, Inc. (IGS)
- B. Draft Agenda Item: An ordinance amending Chapter 43, Article VIII of the Dallas City Code, relating to improvements in public right-of-way by (1) amending registration requirements; (2) modifying the permit application requirements; (3) amending trench and backfill requirements; (4) providing additional signage requirements for vehicles and equipment in the right-of-way; (5) providing additional notification requirements; and (6) making conforming changes (PBW)
- C. Draft Agenda Item: Authorize a contract with RBR Infrastructure & Road, LLC, lowest responsible bidder of two, for the reconstruction of alley paving, storm drainage and drive approaches for Alley Reconstruction Group 12-2037 (list attached) Not to exceed \$1,436,079 (PBW)
- Draft Agenda Item: Authorize a contract with Ark Contracting Services, LLC, lowest responsible bidder of two, for the reconstruction of alley paving, storm drainage, drive approaches, and wastewater main and adjustment improvements for Alley Reconstruction Groups 12-2041 and 12-2043 (list attached) - Not to exceed \$2,871,476 (PBW)
- E. Draft Agenda Item: Authorize a twenty-four month sidewalk and barrier free ramp installation paving services contract at various locations throughout the city - Vescorp Construction, LLC dba Chavez Concrete Cutting, lowest responsible bidder of four - Not to exceed \$3,501,400 (PBW)

- F. Draft Agenda Item: Authorize an increase in the contract with North Texas Contracting, Inc. for the removal of unsuitable subgrade material discovered during excavation and replacing the void with select fill material, pavement marking modifications and to provide necessary slope stabilization measures to prevent erosion along the Colorado Boulevard extension from Interstate Highway 30 eastbound service road to Westmoreland Road Not to exceed \$218,406, from \$4,219,951 to \$4,438,357
- G. Draft Agenda Item: Authorize Supplemental Agreement No. 1 with O'Brien Engineering, Inc. to provide engineering services for design and construction documents for a parking area adjacent to the Tom Braniff Channel Cover project at Dallas Love Field Not to exceed \$49,874, from \$195,596 to \$245,470 Financing: Aviation Capital Construction Funds (PBW)
- H. Draft Agenda Item: Authorize Supplemental Agreement No. 2 to the professional services contract with HNTB Corporation to provide design, construction documents and bidding services for a Runway Incursion Project identified by the Federal Aviation Administration to be part of the Runway 18-36 Conversion Project at Dallas Love Field Not to exceed \$287,434, from \$762,421 to \$1,049,855 (PBW)
- Draft Agenda Item: Authorize an increase in the contract with Siemens Industry, Inc., for fire and closed circuit television camera monitoring at Klyde Warren Park - Not to exceed \$62,664, from \$483,136 to \$545,800 (STS)
- J. Draft Agenda Item: Authorize professional services contracts with five consulting firms for the engineering design of twenty-six erosion control improvement projects (list attached), not to exceed \$990,043 (TWM)
- K. Draft Agenda Item: A resolution adopting the Complete Streets Design Manual as a comprehensive policy guide to design and build context sensitive streets that are safe and convenient for all modes of travel - Financing: No cost consideration to the City (PNV)
- L. Draft Agenda Item: A public hearing to receive comments to amend the City of Dallas Thoroughfare Plan to change the dimensional classification of Akard Street from IH-30 to Corinth Street from a standard four-lane undivided (S-4-U) roadway within 60-feet of right-of-way to a special two-lane undivided (SPCL 2U) roadway with bicycle facilities within 60-feet of right-of-way; and at the close of the hearing, authorize an ordinance implementing the change. Financing: No cost consideration to the City (PNV)
- M. Draft Agenda Item: A public hearing to receive comments to amend the City of Dallas Thoroughfare Plan to change the dimensional classification of Camp Wisdom Road from FM 1382 to the Grand Prairie City Limits from a standard six-lane divided (S-6-D) roadway within 107-feet of right-of-way to a special four-lane undivided (SPCL 4U) roadway with bicycle facilities within 100-feet of right-of-way and at the close of the hearing, authorize an ordinance implementing the change. Financing: No cost consideration to the City (PNV)

N. Draft Agenda Item: A public hearing to receive comments to amend the City of Dallas Central Business District Streets and Vehicular Circulation Plan to change the proposed rights-of-way on (1) Record Street from Wood Street to Young Street from 80-feet to 64-feet of right-of-way; and (2) Market Street from Wood Street to Young Street from 80-feet to 67-feet of right-of-way; and at the close of the hearing, authorize an ordinance implementing the change. Financing: No cost consideration to the City (PNV)

Adjourn

Lee M. Kleinman, Chair

Transportation and Trinity River Project Committee

A closed executive session may be held if the discussion of any of the above agenda items concerns one of the following:

- Contemplated or pending litigation, or matters where legal advice is requested of the City Attorney. Section 551.071 of the Texas Open Meetings Act.
- The purchase, exchange, lease or value of real property, if the deliberation in an open meeting would have a detrimental effect on the
 position of the City in negotiations with a third person. Section 551.072 of the Texas Open Meetings Act.
- A contract for a prospective gift or donation to the City, if the deliberation in an open meeting would have a detrimental effect on the
 position of the City in negotiations with a third person. Section 551.073 of the Texas Open Meetings Act.
- Personnel matters involving the appointment, employment, evaluation, reassignment, duties, discipline or dismissal of a public officer
 or employee or to hear a complaint against an officer or employee. Section 551.074 of the Texas Open Meetings Act.
- The deployment, or specific occasions for implementation of security personnel or devices. Section 551.076 of the Texas Open Meetings Act.
- Deliberations regarding economic development negotiations. Section 551.087 of the Texas Open Meetings Act.

"Pursuant to Section 30.06, Penal Code (trespass by license holder with a concealed handgun), a person licensed under Subchapter H, Chapter 411, Government Code (handgun licensing law), may not enter this property with a concealed handgun."

"De acuerdo con la sección 30.06 del código penal (ingreso sin autorización de un titular de una licencia con una pistola oculta), una persona con licencia según el subcapitulo h, capítulo 411, código del gobierno (ley sobre licencias para portar pistolas), no puede ingresar a esta propiedad con una pistola oculta."

"Pursuant to Section 30.07, Penal Code (trespass by license holder with an openly carried handgun), a person licensed under Subchapter H, Chapter 411, Government Code (handgun licensing law), may not enter this property with a handgun that is carried openly."

"De acuerdo con la sección 30.07 del código penal (ingreso sin autorización de un titular de una licencia con una pistola a la vista), una persona con licencia según el subcapitulo h, capitulo 411, código del gobierno (ley sobre licencias para portar pistolas), no puede ingresar a esta propiedad con una pistola a la vista."

Transportation and Trinity River Project Council Committee Meeting

Meeting Minutes

Meeting Date: November 9, 2015 Convened: 1:06 p.m. Adjourned: 3:02 p.m.

Councilmembers:	Presenter(s):
Lee M. Kleinman, Chair	Tanya Brooks, Interim Assistant Director, Office of Planning and Urban Design
Deputy Mayor Pro Tem Erik Wilson, Vice Chair	Todd Plesko, Vice-President of Planning and Development, DART
Mayor Pro Tem Monica R. Alonzo	Mark Rauscher, Third Tier Executive, Public Works Department
Sandy Greyson	John Brunk, Brunk Government Relations Services
Casey Thomas II	Mark McDaniel, Assistant City Manager
Adam Medrano	
Councilmembers Absent:	Other Councilmembers present:
	Philip T. Kingston
City Staff Present:	
Zaida Basora	Tim Starr
Robert Sims	Obeng Opoku-Acheampong `
Art Hudman	Anna Holmes
Steve Parker	Mark Duebner
Dhruv Pandya	Kevin Oden
Tanya Brooks	Dina Colarossi
Mark Rauscher	

AGENDA:

1. Approval of the October 26, 2015 Meeting Minutes Presenter(s): Lee M. Kleinman, Chair

Action Taken/Committee Recommendation(s): A motion was made to approve the October 26, 2015 Transportation and Trinity River Project Council Committee Meeting Minutes.

Motion made by: Adam Medrano Item passed unanimously: X Item failed unanimously:

Motion seconded by: Sandy Greyson Item passed on a divided vote: Item failed on a divided vote:

2. American Airlines Corporate Headquarters at Dallas/Fort Worth International AirportLink) Interlocal Agreement

Presenters: John Terrell, Vice President of Commercial Development at DFW International **Action Taken/Committee Recommendation(s):** Information Only

Transportation and Trinity River Project Committee Meeting Record November 9, 2015 Page 2

Motion made by: Motion seconded by:

Item passed unanimously: Item passed on a divided vote: Item failed unanimously: Item failed on a divided vote:

3. Flood Control Operations

Presenters: Sarah Standifer, Director, Trinity Watershed Management **Action Taken/Committee Recommendation(s):** Information Only.

Motion made by: Motion seconded by:

Item passed unanimously: Item passed on a divided vote: Item failed unanimously: Item failed on a divided vote:

4. Tour of Baker Pump Station

Action Taken/Committee Recommendation(s): Information Only

Motion made by: Motion seconded by:

Item passed unanimously: Item passed on a divided vote: Item failed unanimously: Item failed on a divided vote:

5. Quarterly Reports (Information Only)

A. Major Transportation Grant Update

B. Trinity River Corridor Bond Program Expenditures

C. Transportation Expenditures

Presenter: Mark McDaniel, Assistant City Manager

Action Taken/Committee Recommendation(s): Information Only

Motion made by: Motion seconded by:

Item passed unanimously: Item passed on a divided vote: Item failed unanimously: Item failed on a divided vote:

6. **Upcoming Agenda Items**

November 10, 2015

A. Agenda Items #2 and #3: Lease buy-out and assignment of lease at Dallas Love Field

- * Authorize a lease buy-out and purchase agreement with Sandra Sue Owens Tucker for that certain lease of land at Dallas Love Field entered into on March 25, 1968 by and between the City of Dallas and Airfreight Expediting Service as authorized by Resolution No. 68-1549
- * Authorize the assignment of all of Sandra Sue Owens Tucker's rights, title and interest between Ms. Tucker and the Hertz Corporation, (Acct. #A507000069) and EAN Holdings dba Enterprise Car Rental (Acct. #507008802), the current sublease tenants at the leased premises, to the City of Dallas through the remainder of their current lease terms, expiring July 23, 2018 and November 11, 2018 respectively (AVI)
- B. Agenda Item #38: Authorize a Master Interlocal Agreement with Dallas County pertaining to the coordination of responsibilities for transportation related maintenance on roadways within the City of Dallas (PBW)
- C. Agenda Items #39 and #40: State of Texas Energy Conservation Office Loan Star Fund

^{*}Authorize (1) the acceptance of a loan from the State of Texas Energy Conservation Office Loan Star Fund in the amount of \$6,935,946, to be repaid plus interest, beginning in FY 2016-17 for a period of ten years from electric and natural gas energy savings; (2) the establishment of appropriations in the amount of \$6,935,946 in the State Energy

Conservation Office Loan Star Fund; (3) Supplemental Agreement No. 1 to the contract with Pepco Energy Services for (a) construction of energy conservation related projects at eight City facilities in an amount not to exceed \$6,935,946 (list attached) and (b) measurement and verification for a period not to exceed ten years, in an amount not to exceed \$798,497 to be paid from electric and natural gas savings; (4) the acceptance and deposit in the Oncor Rebate Fund of rebates from Oncor Electric Delivery

- * Authorize (1) the repayment of a loan from the State of Texas Energy Conservation Office over a ten year period, plus interest, using savings in the City's annual electricity and natural gas budgets (PBW)
- D. Agenda Item #41: Authorize a construction contract with McCon Building and Petroleum Services, Inc., lowest responsible bidder of two, for the installation of an above-ground fuel storage tanks at the Dallas Love Field Airport Maintenance Facility located at 3387 Hawes Avenue (PBW)
- E. Agenda Item #42: Authorize an increase in the contract with Gibson & Associates, Inc. for bridge repair and rehabilitation for the Houston Street Viaduct bridge spans located within the Texas Department of Transportation's IH35 / IH30 right-of-way (PBW)
- F. Agenda Item #43: Authorize an increase in the contract with Gilbert May, Inc. dba Phillips/May Corp. for electrical and lighting improvements, including changes in the configuration, light fixtures, lighting controls and ceiling support, mechanical, plumbing improvements, interior modifications, repair of operable walls in meeting rooms and ballrooms, interior finish materials improvements for durability, painting and water damage repair changes to the construction of interior improvements to C Lobby and Pre-function, Lower C Meeting Rooms, C Ballroom, and C/D/E associated restrooms at the Kay Bailey Hutchison Convention Center Dallas (PBW)
- G. Agenda Item #44: Authorize an increase in the construction services contract with Phoenix 1 Restoration and Construction, Ltd. for additional work including reconfiguring basement entrances, reconstruction of planter boxes, replace drain lines and existing sump pumps to discharge stormwater, install new electrical panel, abate asbestos containing waterproofing at the exterior planters and exit ramp from the basement, additional repairs and or restoration of window sills and increase the height of window sills in the tile roof and installation of metal flashing to prevent water infiltration for the renovation of the Old Municipal Building located at 106 South Harwood Street (PBW)
- H. Agenda Item #51: Authorize an increase in the construction contract with RKM Utility Services, Inc. for additional excavation for detention pond improvements, mobilization for completion of the stormwater box culvert, and additional material for stormwater pollution prevention for the Mockingbird Lane from Maple Avenue to Forest Park Storm Drainage Improvements Project (TWM)
- Agenda Item #52: Authorize an increase in the construction contract with SJ Louis Construction of Texas, Ltd. for additional local drainage improvements and fiber optic cable relocation for the Rush Creek Diversion System and Drainage Improvements Project (TWM)
- J. Agenda Item #54: Authorize an increase in the contract with John Burns Construction Company of Texas, Inc. for the installation of a 48-inch wastewater main across U.S. Highway 75 (Central Expressway) just south of Park Central Plaza (DWU)
- K. Agenda Item #55: Authorize Supplemental Agreement No. 2 to the professional services contract with CH2M HILL Engineers, Inc., to provide additional construction management services for construction contracts related to water quality improvements at the Elm Fork Water Treatment Plant and the Bachman Water Treatment Plant, and the Walcrest Pump Station Improvements (DWU)
- L. Agenda Items 87 and 88: Street Improvement, Benefit Assessment Hearing, and Material Testing for Chalk Hill Road
 - * A benefit assessment hearing to receive comments on street paving, storm drainage, street lighting, landscaping, water and wastewater main improvements for Chalk Hill Road from Davis Street to 800 feet south of I-30; and at the close of the hearing, authorize an ordinance levying benefit assessments, and a construction contract with Pavecon Public Works LP, lowest responsible bidder of two
 - * Authorize a professional services contract with Alliance Geotechnical Group, Inc. to provide construction material testing services during the construction of Chalk Hill Road from Davis Street to 800 feet south of I-30 (PBW)

Transportation and Trinity River Project Committee Meeting Record November 9, 2015 Page 4

> M. Addendum Item: Authorize the (1) deposit of the amount awarded by the Special Commissioners in the condemnation proceeding styled City of Dallas v. Sylvia Greer, et al., Cause No. CC-15-01386-C, pending in County Court at Law No. 1, for acquisition of an improved tract of land containing approximately 10,758 square feet located on Barber Avenue near its intersection with Dixon Avenue for the Mill Creek/Peaks Branch/State Thomas Drainage Relief Tunnel Project and; (2) settlement of the condemnation proceeding for an amount not to exceed the award of the Special Commissioners - Not to exceed \$79,000 (\$75,000 being the amount of the award, plus closing costs and title expenses not to exceed \$3,000); an increase of \$30,000 from the amount Council originally authorized for this acquisition - Financing: 2006 Bond Funds

Adjourn (3:02 p.m.)

Lee M. Kleinman, Chair

Transportation and Trinity River Project Council Committee

Memorandum



DATE January 8, 2016

To Transportation & Trinity River Project Committee Members

SUBJECT DFW Airport Board Interviews and Selection Recommendation

All nominees to the D/FW Board have qualified for possible appointment for the 2016-2018 term. Therefore, the following are scheduled for interview at your Monday, January 11, 2016, meeting:

- Sam Coats
- Venkatakrishnan (Raj) Narayana
- Amir Ali Rupani
- William Mingztong Tsao

Notebooks were previously provided to you containing information on each nominee. Please bring your notebooks to the meeting.

As is the process, the remaining members of the City Council have been invited to participate. Formal appointments to the D/FW Board are scheduled for the January 20, 2016 City Council Meeting. The alternate appointment date is January 27, 2016.

Let me know if you have any questions.

Rosa A. Rios City Secretary

C: Honorable Mayor and Members of the City Council A.C. Gonzalez, City Manager Warren M.S. Ernst, City Attorney Craig D. Kinton, City Auditor Rosa A. Rios, City Secretary Daniel F. Solis, Administrative Judge Ryan S. Evans, First Assistant City Manager Eric D. Campbell, Assistant City Manager Jill A. Jordan, P.E., Assistant City Manager

Joey Zapata, Assistant City Manager
Jeanne Chipperfield, Chief Financial Officer
Sana Syed, Public Information Officer
Elsa Cantu, Assistant to the City Manager – Mayor & Council
Bilierae Johnson, Assistant City Secretary
Tammy Palomino, Assistant City Attorney
Barbara McAninch, Assistant City Attorney
Jesus J. Salazar, Boards and Commissions Manager, CSO

Memorandum



DATE January 6, 2016

The Honorable Members of the Transportation and Trinity River Project Committee:
Lee M. Kleinman (Chair), Deputy Mayor Pro Tem Erik Wilson (Vice-Chair), Sandy Greyson,
Mayor Pro Tem Monica R. Alonzo, Adam Medrano, and Casey Thomas II

SUBJECT

LBJ East Corridor Mobility Options

On Monday, January 11, 2016, you will be briefed on LBJ East Corridor Mobility Options. The briefing materials are attached for your review.

Please feel free to contact me if you have any questions or concerns.

Alan E. Sims, Chief of Neighborhood Plus Office of Planning and Urban Design

alas &

c: Honorable Mayor and Members of the City Council
A.C. Gonzalez, City Manager
Warren M.S. Ernst, City Attorney
Craig D. Kinton, City Auditor
Rosa A. Rios, City Secretary
Daniel F. Solis, Administrative Judge
Ryan S. Evans, First Assistant City Manager

Eric D. Campbell, Assistant City Manager
Jill A. Jordan, P.E., Assistant City Manager
Mark McDaniel, Assistant City Manager
Joey Zapata, Assistant City Manager
Jeanne Chipperfield, Chief Financial Officer
Sana Syed, Public Information Officer
Elsa Cantu, Assistant to the City Manager – Mayor & Council

LBJ EAST CORRIDOR MOBILITY OPTIONS

Transportation and Trinity River Project
Committee
January 11, 2016

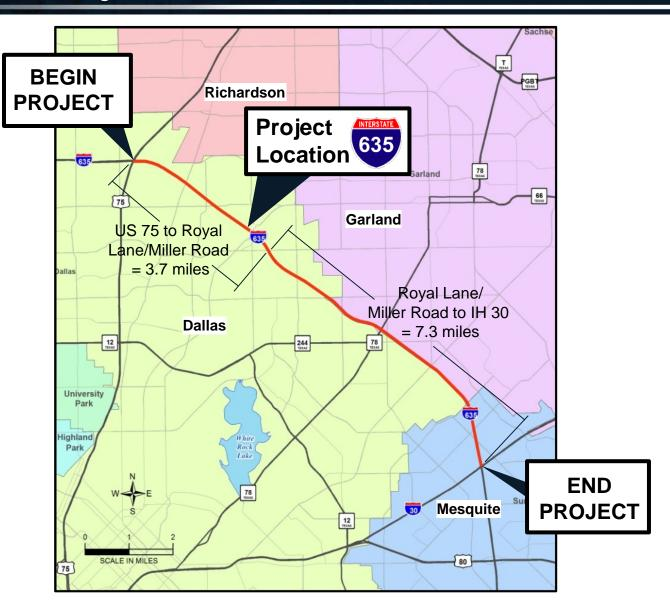




Project Location

Project Limits: US 75 to IH 30

Project Length: 11 miles



Ultimate Design

WEST FROM US 75 TO MILLER RD



EAST FROM MILLER RD TO I-30



Corridor Information

- Status: Under preliminary engineering and environmental studies
- Estimated Project Costs: \$1.35 billion
- Would add one general purpose (non-tolled) lane in each direction
- Would add two managed lanes in each direction:
 - Tolled managed lanes from US 75 to Miller Road/Royal Lane
 - Express (non-tolled) managed lanes from Miller Road/Royal Lane to IH 30
- Would consider truck lane managed lanes to encourage through movement trucks to go around the Dallas Central Business District (CBD)

Funding Components of LBJ East

- Freeway Managed Lane Project
- IH 30/IH 635 Interchange
- Sound Walls (now)
- IH 635 at Skillman/Audelia

RTC Freeway Funding Priorities (Eastern Subregion)

- 1) IH 35E/US 67 Southern Gateway: South of Dallas CBD
- 2) IH 635 East (Phase 3)
- 3) US 75 North of IH 635 (Phase 1)

RTC Action for January/February

- All part of one partnership
- LBJ East
 - Total Cost of \$1.3 billion
 - Tolled managed lanes from US 75 to Miller/Royal and express managed lanes from Miller/Royal to IH 30
 - First project with Proposition 7 funding (IH 635 at IH 30 Interchange)
- Advance \$31 million for LBJ sound walls (Regional Toll Revenue)
- Advance IH 635 at Skillman/Audelia (\$66 million) (Proposition 1)
 - Anticipate right-of-way 2016 and construction 2017
 - Resolving local match for signature elements (if any)

Memorandum



DATE January 7, 2016

The Honorable Members of the Transportation and Trinity River Project Committee:
Lee M. Kleinman (Chair), Deputy Mayor Pro Tem Erik Wilson (Vice-Chair), Sandy Greyson,
Mayor Pro Tem Monica R. Alonzo, Adam Medrano, and Casey Thomas II

SUBJECT Advanced Funding Agreement for Skyline Trail

The Trinity River Corridor contains over 70 miles of trails, which are included as part of the City's Trail Master Plan. In 2012, Council advocated to advance the joint use maintenance trails in the forest known as the Trinity Skyline Trail. The first phase opened in 2014. The subsequent phases include bridging two outfalls and connection to the southern end of the trail between Beckley/Commerce and I 35.

As part of the third phasing plans, the City and the region submitted a TAP grant (authorized by Council Resolution No 140830, dated May 28, 2014). This project was selected as part of the grant. TXDOT serves as the oversight agency and will provide ongoing quality assurance including engineering review, inspection and oversight.

The City desires to enter into the first part of the grant. Subsequent awards for consideration will include design and construction. Upon completion, this project will produce 4.7 miles of trails.

Please feel free to let me know if you have any questions or concerns.

Mark McDaniel

Assistant City Manager

A.C. Gonzalez, City Manager
 Warren M.S. Ernst, City Attorney
 Craig D. Kinton, City Auditor
 Rosa A. Rios, City Secretary
 Daniel F. Solis, Administrative Judge
 Ryan S. Evans, First Assistant City Manager
 Eric D. Campbell, Assistant City Manager

Jill A. Jordan, P.E., Assistant City Manager Joey Zapata, Assistant City Manager Jeanne Chipperfield, Chief Financial Officer Sana Syed, Public Information Officer Elsa Cantu, Assistant to the City Manager – Mayor & Council

Interagency Transportation Report RTC / TxDOT / NTTA / DART / DRMC / DFW Airport / HSR

January 2016

Regional Transportation Council (RTC)

<u>Mobility 2040 Plan Public Meetings</u>. The RTC held a workshop on the development of the 2040 Regional Transportation Plan on November 12th prior to their regular business meeting. Some of the guiding principles for the plan include:

- Improvements for major travel corridors are comprehensively evaluated and fall into four categories: (1) incremental improvements that take advantage of existing pavement that is still serviceable, (2) total reconstruction/widening of an existing corridor, (3) new corridors in developing areas, and (4) identification of projects for future study.
- Based on the availability of new state funding for transportation, the balance between toll roads and tax-funded roads will be reevaluated.
- In addition to regional rail, transit improvement strategies will focus on the opportunity to implement "premium bus" service in managed lane and future rail corridors.
- Consideration for a program that encourages local agencies to actively support regional transportation policy initiatives in exchange for "transportation development credits" that can be used to fund the local match on federally funded projects.

At their December meeting, the RTC authorized NCTCOG staff to present the draft plan at public meetings in December and January. The RTC will adopt the new plan in March 2016.

Regional School Coordination Task Force. As a follow-up to the RTC workshop on schools and transportation, NCTCOG has formed a Regional School Coordination Task Force that will pull together key staff from local agencies and schools to promote better coordination. The first task force meeting was held on December 9, 2015. City staff from Street Services (Traffic Operations) and Planning and Urban Design are participating in the task force.

EPA Lowers Ozone Limit. The Environmental Protection Agency has approved a new ozone standard in an effort to better protect the health of residents in North Texas and across the nation. The EPA published the final rule on October 26 lowering the design value from 75 parts per billion to 70 ppb. By October 1, 2017, the EPA is expected to determine how Dallas-Fort Worth will be classified and if the new standard will change the number of counties in the nonattainment area. Ten DFW counties are in moderate nonattainment for the 75 ppb ozone standard and have until 2017 to comply. If the EPA gives the region a moderate designation, it will have six years to meet the new standard.

Texas Department of Transportation (TxDOT)

<u>Update on Central Expressway north of LBJ Freeway</u>. Improvements to US 75, north of LBJ Freeway are the RTC's third highest priority project behind the Southern Gateway and LBJ East projects. A proposal to convert the existing HOV lanes to tolled managed lanes as an interim measure was abandoned after concerns were raised about the number of tolled facilities in Collin County. The TxDOT Dallas District has recently proposed that the existing HOV lanes, which utilize the original inside shoulder of the facility, be converted to general purpose lanes that would be open only during peak travel periods as was recently done as a pilot project on a section of SH 161 in Irving.

North Texas Tollway Authority (NTTA)

Construction Update on President George Bush Turnpike (I-35E to SH 78). Construction is continuing on this 26-mile project to add a fourth lane in each direction. Workers are beginning construction of the center median between Coit Road and the Dallas North Tollway. Construction is primarily in the median areas between the main lanes. There will be sporadic single lane closures during the day to allow trucks to enter and exit the construction area.

Dallas Area Rapid Transit (DART)

First Public Meeting for D2 Project Development Phase. The Federal Transit Administration (FTA) and DART have initiated the Project Development (PD) phase for the D2 project, which includes preparation of a Supplemental Draft Environmental Impact Statement (SDEIS) and Preliminary Engineering. The purpose of the SDEIS is to evaluate the impacts of the Locally Preferred Alternative (LPA) alignment and of additional design options. Two public meetings were held on December 17th, one at DART Headquarters and the other at First Presbyterian Church. The meetings were well attended. The Project Development phase will take about 18 months, and must be completed within two years according to Federal Transit Administration requirements.

<u>2040 Transit System Plan Development Briefing</u>. The DART Board Planning Committee was briefed on Phase 1 of the 2040 Transit System Plan which focuses on a comprehensive operations analysis of DART's non-rail services. After several months of data collection and public input, the DART staff is focusing on development of a service plan that yields the largest potential ridership gains. The framework presented contains "layers" of bus service types that address particular travel needs:

- Core Frequent Route network addresses regional travel movements with crosstown routes that complement the rail network and improves the bus network serving the core areas of Dallas connecting downtown with nearby neighborhoods.
- High-frequency Rapid Ride network routes that offer faster travel times and enhanced passenger amenities.
- Crosstown / Airport Express network provides limited access express service for longer trips that are not served by the rail network.
- Local and neighborhood routes.
- Activity Center routes such as the Medical District and SMU.
- On-Call Zones.

These service improvements would be implemented in a phased approach that is integrated with DART's financial plan – short-term projects in less than five years, medium-term projects in 5-15 years, and long-term projects beyond 15 years.

Phase 2 of the 2040 Transit System Plan will focus on long-term capital improvements for the rail transit system.

Dallas Regional Mobility Coalition (DRMC)

Senator Van Taylor from District 8 was the speaker for the December 4th DRMC meeting.

<u>Update of Bylaws</u>. Council member Greyson is working with other members of the DRMC Executive Committee to do a comprehensive update of the organization's bylaws.

Dallas Fort Worth International Airport (DFW)

<u>Japan Airlines Returns</u>. DFW International Airport recently celebrated the launch of nonstop service to Tokyo-Narita on Japan Airlines. Japan Airlines, a oneworld alliance partner, is returning to DFW Airport after halting service in 2001. This route will compliment American Airlines' two daily flights to Tokyo-Narita from DFW and will bring a total of three flights a day.

<u>Flights to International Cites Increases</u>. Over the past two years, DFW has launched nonstop service to several international cities including Sydney, Dubai, Shanghai, Hong Kong, Beijing, Tokyo, and several cities in Mexico and Central America increasing the total number of nonstop international destinations to 58. In 2016, Airberlin will begin flying four times a week to Düsseldorf, Germany and Qantas Airways will increase their Sydney service to daily beginning in April. These new air service options are in line with the Board's Strategic Objective of growing their Core Business.

High-Speed Rail (HSR)

FRA Identifies Draft EIS Alignment Alternatives for the Dallas to Houston High-Speed Rail Project. On November 6th, the Federal Railroad Administration released its "Alignment Alternatives Analysis Report" which identifies six potential alignments that will be carried forward for evaluation in the Environmental Impact Statement (EIS) for the high-speed rail project proposed by Texas Central High-Speed Railway. The analysis began with 22 route alternatives, which were evaluated using National Environmental Policy Act screening criteria to compare their potential impacts to the human and natural environment. The Draft EIS is expected to be available for public review in the fall of 2016.

AGENDA ITEM #2

KEY FOCUS AREA: E-Gov

AGENDA DATE: January 13, 2016

COUNCIL DISTRICT(S): 2

DEPARTMENT: Aviation

CMO: Ryan S. Evans, 671-9837

MAPSCO: 34E

SUBJECT

Authorize a twenty-four month professional services contract with M S Benbow and Associates for specialty consulting on aviation projects for the Dallas Airport Systems and Dallas Love Field for the period January 2016 through January 2018 - Not to exceed \$989,750 - Financing: Aviation Current Funds (subject to annual appropriations)

BACKGROUND

The City of Dallas has an Interlocal Agreement with DFW Airport whereas the City of Dallas and DFW Airport agree to allow each other to purchase goods and services under contracts that each has competed and negotiated according to agreed upon standards. DFW Airport has an existing contract with M S Benbow and Associates that the Aviation Department will utilize to purchase services under this contract. This action awards a consultant contract to M S Benbow and Associates for radio frequency system analysis, antenna location and positioning, frequency coordination, conceptual system design support for the Dallas Love Field's other radio frequency that relate to the Commercial Distributed Antenna system and Public Safety Distributed Antenna System, Wi-Fi operation and maintenance.

The scope of work includes planning, programming, design review, project management support, bid plan support, cost review and evaluation, on-going tenant planning, construction observation and reporting, usage trends review and reporting, and construction management coordination and liaison.

PRIOR ACTION / REVIEW (COUNCIL, BOARDS, COMMISSIONS)

Information about this item will be provided to the Transportation & Trinity River Project Committee on January 11, 2016.

FISCAL INFORMATION

\$989,750.00 - Aviation Current Funds (subject to annual appropriations)

OWNER

M S Benbow and Associates

Leo L Holzenthal, Jr., P.E., President

January 13, 2016

WHEREAS, it is now desirable to authorize a twenty-four month professional services contract with M S Benbow and Associates for specialty consulting and professional services on aviation projects for the Dallas Airport Systems and Dallas Love Field projects.

Now, Therefore,

BE IT RESOLVED BY THE CITY COUNCIL OF THE CITY OF DALLAS:

Section 1. That the City Manager is hereby authorized to enter into a twenty-four month professional services contract, in an amount not to exceed \$ 989,750.00 with M S Benbow and Associates for specialty consulting and professional services related to integrating aviation services on projects for Dallas Airport Systems and Dallas Love Field projects, subject to annual appropriations, after it has been approved as to form by the City Attorney.

Section 2. That the Chief Financial Officer is hereby authorized to disburse funds, (subject to annual appropriations) in accordance with the terms of the contract from:

Aviation Current Funds Fund 0130 Dept. AVI, Unit 7754, Act. AV26 Obj. 3070, Service Contract No. MASC MSBA7754 Vendor No. VS0000061603 in an amount not to exceed \$989,750.00

Section 3. That this resolution shall take effect immediately from and after its passage in accordance with the provisions of the Charter of the City of Dallas, and it is accordingly so resolved.

AGENDA ITEM #27

KEY FOCUS AREA: Economic Vibrancy

AGENDA DATE: January 13, 2016

COUNCIL DISTRICT(S): 5, 7

DEPARTMENT: Public Works Department

Water Utilities

CMO: Jill A. Jordan, P.E., 670-5299

Mark McDaniel, 670-3256

MAPSCO: 47W 57B 58J

SUBJECT

Authorize a professional services contract with TranSystems Corporation d/b/a TranSystems Corporation Consultants for the engineering design of a street petition project for Lonsdale Avenue from Sarah Lee Drive to Lake June Road and two bridge repair projects along Second Avenue over White Rock Creek (list attached) - Not to exceed \$186,047 - Financing: 2012 Bond Funds (\$153,217) and Water Utilities Capital Improvement Funds (\$32,830)

BACKGROUND

The consulting firm, TranSystems Corporation d/b/a TranSystems Corporation Consultants, was selected following a qualifications-based selection process in accordance with the City of Dallas procurement guidelines. This action will authorize a professional services contract with TranSystems Corporation d/b/a TranSystems Corporation Consultants for the engineering design of a street petition project for Lonsdale Avenue from Sarah Lee Drive to Lake June Road and two bridge repair projects along Second Avenue over White Rock Creek.

The street petition project will include 33-feet wide reinforced concrete pavement, storm drainage, drive approaches, sidewalks, water and wastewater main improvements. The bridge repair projects will include the repair of defective bridge railings and pier foundation supports. The bridge projects will also repair spalls on the bridge substructure and bridge deck, as well as spot painting of steel bridge members to prevent corrosion.

BACKGROUND (Continued)

Street Petition Improvement	Council <u>District</u>	<u>Amount</u>
Lonsdale Avenue from Sarah Lee Drive to Lake June Road	5	\$140,810.00
Bridge Repair		
Second Avenue over White Rock Creek (Bridge No. 8)	5, 7	\$ 17,772.00
Second Avenue over White Rock Creek (Bridge No. 10)	5, 7	\$ 27,465.00
ESTIMATED SCHEDULE OF PROJECTS		

Street Petition Improvement	Begin <u>Design</u>	Complete <u>Design</u>
Lonsdale Avenue from Sarah Lee Drive to Lake June Road	March 2016	August 2016
Bridge Repair		
Second Avenue over White Rock Creek (Bridge No. 8)	March 2016	July 2016
Second Avenue over White Rock Creek (Bridge No. 10)	March 2016	July 2016

PRIOR ACTION/REVIEW (COUNCIL, BOARDS, COMMISSIONS)

Information about this item will be provided to the Transportation and Trinity River Project Committee on January 11, 2016.

FISCAL INFORMATION

2012 Bond Funds - \$153,217 Water Utilities Capital Improvement Funds - \$32,830

Council District	<u>Amount</u>	
5 7	\$163,428.50 <u>\$22,618.50</u>	
Total	\$186,047.00	

Street Petition Improvement

Lonsdale Avenue from Sarah Lee Drive to Lake June Road

Design - PBW (this action)	\$ 107,980.00
Design - DWU (this action)	\$ 32,830.00
Construction	\$1,392,683.60 (est.)
Total	\$1,533,493.60 (est.)

Bridge Repair

Second Avenue over White Rock Creek (Bridge No. 8)

Design - PBW (this action)	\$ 17,772.00
Construction	\$192,948.80 (est.)
Total	\$210,720.80 (est.)

Second Avenue over White Rock Creek (Bridge No. 10)

Design - PBW (this action)	\$ 27,465.00
Construction	\$278,955.60 (est.)
Total	\$306,420.60 (est.)

M/WBE INFORMATION

See attached.

ETHNIC COMPOSITION

<u>TranSystems Corporation d/b/a TranSystems Corporation Consultants</u>

Hispanic Female	0	Hispanic Male	5
African-American Female	3	African-American Male	1
Other Female	2	Other Male	5
White Female	6	White Male	24

<u>OWNER</u>

TranSystems Corporation d/b/a TranSystems Corporation Consultants

Garry Kraus, P.E., Vice President

MAPS

Attached.

Professional Services Contract

<u>Project</u>	Council <u>District</u>	<u>Amount</u>
Street Petition Improvement		
Lonsdale Avenue from Sarah Lee Drive to Lake June Road	5	\$140,810.00
Bridge Repair		
Second Avenue over White Rock Creek (Bridge No. 8)	5, 7	\$ 17,772.00
Second Avenue over White Rock Creek (Bridge No. 10)	5, 7	\$ 27,465.00

WHEREAS, TranSystems Corporation d/b/a TranSystems Corporation Consultants was selected to provide the engineering design for a street petition project and two bridge repair projects.

Now, Therefore,

BE IT RESOLVED BY THE CITY COUNCIL OF THE CITY OF DALLAS:

Section 1. That the City Manager is hereby authorized to enter into a contract with TranSystems Corporation d/b/a TranSystems Corporation Consultants for engineering services for the indicated projects in an amount not to exceed \$186,047.00, after it has been approved as to form by the City Attorney.

Section 2. That the Chief Financial Officer is hereby authorized to disburse funds in accordance with the terms and conditions of the contract:

TranSystems Corporation d/b/a TranSystems Corporation Consultants for the engineering design of a street petition project on: Lonsdale Avenue from Sarah Lee Drive to Lake June Road; two bridge repair projects along Second Avenue over White Rock Creek:

Street and Transportation Improvements Fund Fund 2U22, Department PBW, Unit W052, Act. STPT Obj. 4111, Program #PB12W052, CT PBW12W052C1 Vendor #350370, in an amount not to exceed	\$107,980.00
Street and Transportation Improvements Fund Fund 2U22, Department PBW, Unit P867, Act. BRAM Obj. 4111, Program #PB06P867, CT PBW12W052C1 Vendor #350370, in an amount not to exceed	\$ 17,772.00
Street and Transportation Improvements Fund Fund 2U22, Department PBW, Unit P868, Act. BRAM Obj. 4111, Program #PB06P868, CT PBW12W052C1 Vendor #350370, in an amount not to exceed	\$ 27,465.00
Water Capital Improvement Fund Fund 2115, Department DWU, Unit PW42 Obj. 4111, Program #716035, CT PBW716035CP Vendor #350370, in an amount not to exceed	\$ 15,430.10

January 13, 2016

Wastewater Capital Improvement Fund Fund 2116, Department DWU, Unit PS42 Obj. 4111, Program #716036, CT PBW716036CP Vendor #350370, in an amount not to exceed

\$ 17,399.90

Total amount not to exceed

\$186,047.00

Section 3. That this resolution shall take effect immediately from and after its passage in accordance with the provisions of the Charter of the City of Dallas, and it is accordingly so resolved.

BUSINESS INCLUSION AND DEVELOPMENT PLAN SUMMARY

PROJECT: Authorize a professional services contract with TranSystems Corporation d/b/a TranSystems Corporation Consultants for the engineering design of a street petition project for Lonsdale Avenue from Sarah Lee Drive to Lake June Road and two bridge repair projects along Second Avenue over White Rock Creek (list attached) - Not to exceed \$186,047 - Financing: 2012 Bond Funds (\$153,217) and Water Utilities Capital Improvement Funds (\$32,830)

TranSystems d/b/a TranSystems Corporation Consultants is a local, non-minority firm, has signed the "Business Inclusion & Development" documentation, and proposes to use the following sub-contractors.

PROJECT CATEGORY: Architecture & Engineering

LOCAL/NON-LOCAL CONTRACT SUMMARY

	<u>Amount</u>	<u>Percent</u>
Total local contracts Total non-local contracts	\$186,047.00 \$0.00	100.00% 0.00%
TOTAL CONTRACT	\$186,047.00	100.00%

LOCAL/NON-LOCAL M/WBE PARTICIPATION

Local Contractors / Sub-Contractors

Local	Certification	<u>Amount</u>	<u>Percent</u>
Alliance Geotechnical Group Lim & Associates, Inc.	BMDB6934Y0116 PMDB01647Y0416	\$4,450.00 \$58,990.00	2.39% 31.71%
Total Minority - Local		\$63,440.00	34.10%

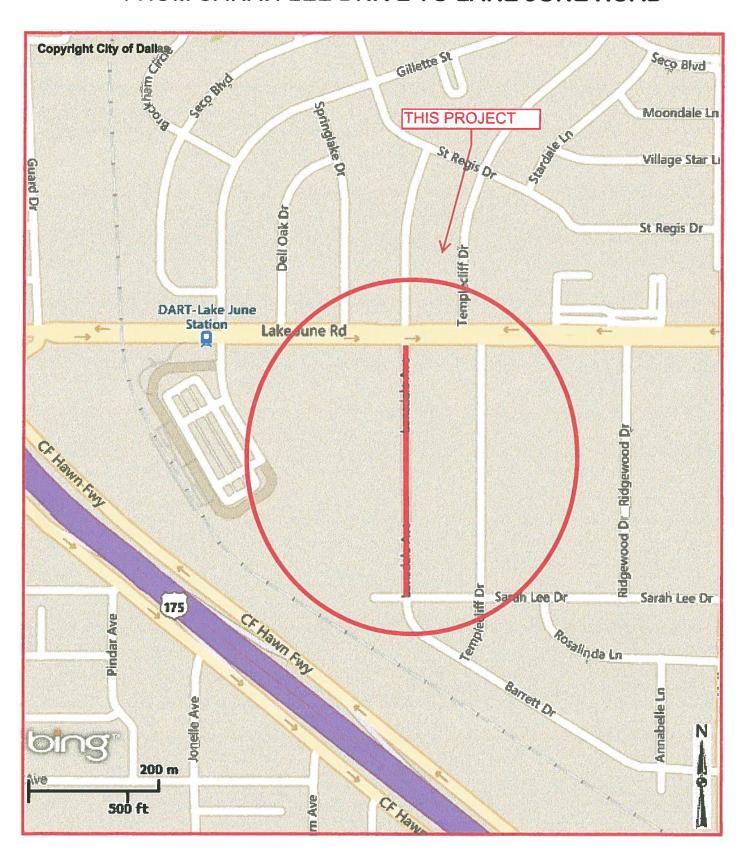
Non-Local Contractors / Sub-Contractors

None

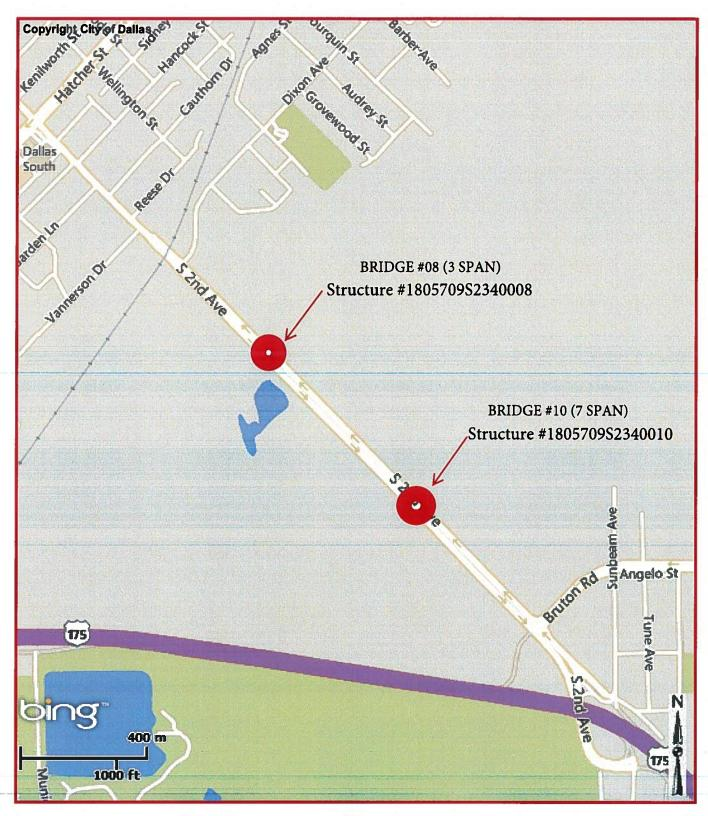
TOTAL M/WBE CONTRACT PARTICIPATION

	<u>Local</u>	<u>Percent</u>	Local & Non-Local	Percent
African American	\$4,450.00	2.39%	\$4,450.00	2.39%
Hispanic American	\$0.00	0.00%	\$0.00	0.00%
Asian American	\$58,990.00	31.71%	\$58,990.00	31.71%
Native American	\$0.00	0.00%	\$0.00	0.00%
WBE	\$0.00	0.00%	\$0.00	0.00%
Total	\$63,440.00	34.10%	\$63,440.00	34.10%

LONSDALE AVENUE FROM SARAH LEE DRIVE TO LAKE JUNE ROAD



BRIDGE REPAIR SECOND AVENUE OVER WHITE ROCK CREEK



AGENDA ITEM #28

KEY FOCUS AREA: Economic Vibrancy

AGENDA DATE: January 13, 2016

COUNCIL DISTRICT(S): All

DEPARTMENT: Public Works Department

CMO: Jill A. Jordan, P.E., 670-5299

MAPSCO: Various

SUBJECT

Authorize the rejection of bids for a thirty-six month sidewalk and barrier free ramp installation paving services contract; and, the re-advertisement for new bids - Financing: No cost consideration to the City

BACKGROUND

This action will authorize the rejection of one single bid received for the sidewalk and barrier free ramp installation paving services contract. NPL Construction Co. submitted the lone bid on September 28, 2015, and the bid was approximately 40% higher than the original cost estimate. The sidewalk and barrier free ramp installation paving services contract for the sidewalk replacement program has been re-advertised and staff anticipates bringing the construction contract to Council for approval consideration at the January 27, 2016 Council meeting.

ESTIMATED SCHEDULE OF PROJECT

Begin Construction March 2016 Complete Construction March 2018

PRIOR ACTION/REVIEW (COUNCIL, BOARDS, COMMISSIONS)

Information about this item will be provided to the Transportation and Trinity River Project Committee on January 11, 2016.

FISCAL INFORMATION

No cost consideration to the City

<u>MAP</u>

Attached.

January 13, 2016

WHEREAS, a bid was received on September 28, 2015, for a thirty-six month paving services contract; and,

WHEREAS, it is now necessary to reject the bid received for paving services; and to re-advertise for new bids.

Now, Therefore,

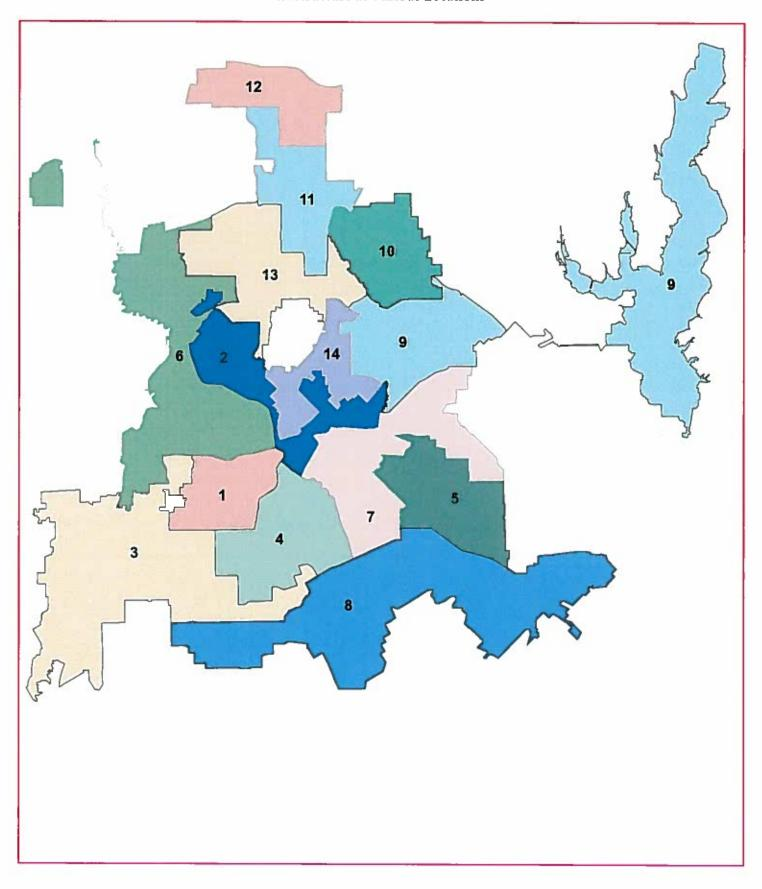
BE IT RESOLVED BY THE CITY COUNCIL OF THE CITY OF DALLAS:

Section 1. That the City Manager is hereby authorized to reject the bids received for a paving services contract, and to re-advertise for new bids.

Section 2. That this resolution shall take effect immediately from and after its passage in accordance with the provisions of the Charter of the City of Dallas, and it is accordingly so resolved.

PAVING SERVICES CONTRACT

Infrastructure at Various Locations



AGENDA ITEM #33

KEY FOCUS AREA: Economic Vibrancy

AGENDA DATE: January 13, 2016

COUNCIL DISTRICT(S): 6

DEPARTMENT: Trinity Watershed Management

CMO: Mark McDaniel, 670-3256

MAPSCO: 32Y 42C D 43A B C D 44A F

SUBJECT

Authorize (1) a Local Transportation Project Advanced Funding Agreement with the Texas Department of Transportation for the design and construction of the Trinity Skyline Trail from Sylvan Avenue to the City of Irving's Campion Trail; (2) the receipt and deposit of Transportation Alternatives Program Funds from the Texas Department of Transportation in an amount not to exceed \$2,989,994; (3) an increase in appropriations in the amount of \$2,989,994 in the TXDOT Transportation Advance Management System Fund; and (4) payment to the Texas Department of Transportation in the amount of \$180,000 - Not to exceed \$3,169,994 - Financing: Stormwater Drainage Management Capital Construction Funds (\$180,000) and TXDOT Transportation Advance Management System Funds (\$2,989,994)

BACKGROUND

The Transportation Alternatives Program (TAP) was authorized under Section 1122 of Moving Ahead for Progress in the 21st Century Act (MAP-21). This transportation funding and authorization bill provides funding for programs and projects defined as transportation alternatives including pedestrian and bicycle facilities. The federally-funded Transportation Alternatives Program requires a minimum 20 percent local match. On May 30, 2014, the City of Dallas submitted an application to the North Central Texas Council of Governments for the nomination of the Trinity Skyline Trail Project under the Transportation Alternatives Program Call for Projects. On August 27, 2015, the Texas Transportation Commission passed Minute Order Number 114335 awarding funding for the Project.

BACKGROUND (Continued)

As part of North Central Texas Council of Governments Fort Worth to Dallas Regional Trail Corridor that connects the two cities, the Trinity Skyline Trail Project provides dedicated bicycle and pedestrian access from Downtown Dallas to the City of Irving. The Trinity Skyline Trail is included in the City of Dallas' Trail Network Master Plan that was adopted by the City of Dallas Park and Recreation Board in April 2005 and updated in 2008. This project calls for the design and construction of a 4.7 mile, 16-foot wide multi-use trail along the Trinity River Corridor from Sylvan Avenue to the City of Irving's Campion Trail. The proposed trail will connect to the recently completed Skyline Trail segment between Sylvan Avenue and the Santa Fe Trestle Trail.

The estimated total cost for this project is \$6,036,988, of which \$2,989,994 will be provided by the Transportation Alternatives Program on a reimbursement basis, \$286,999 will be covered by the State, and the remaining \$2,759,995 is the responsibility of the City of Dallas.

ESTIMATED SCHEDULE

Begin Design May 2016 Complete Design Aug 2017

Begin Construction November 2017 Complete Construction March 2019

PRIOR ACTION/REVIEW (COUNCIL, BOARDS, COMMISSION)

Authorized application to the North Central Texas Council of Governments for the nomination of the Trinity Skyline Trail Project under the Transportation Alternatives Program Call for Projects, on May 28, 2014, by Resolution No. 14-0830.

Information about this item will be provided to the Transportation and Trinity River Project Committee on January 11, 2016.

FISCAL INFORMATION

Stormwater Drainage Management Capital Construction Funds - \$180,000 TXDOT Transportation Advance Management System Funds - \$2,989,994

Project Estimated Costs:

Design \$1,090,000 Construction \$3,909,990 Review, Administration and Oversight by State \$1,036,998

Total \$6,036,988

<u>MAP</u>

Attached

WHEREAS, the Regional Transportation Council, comprised primarily of local elected officials, is the regional transportation policy board associated with the North Central Texas Council of Governments and the regional forum for cooperative decisions on transportation; and,

WHEREAS, the Regional Transportation Council approved approximately \$28 million for the current Transportation Alternatives Program Call for Projects on February 13, 2014; and,

WHEREAS, on May 28, 2014, Resolution No. 14-0830 authorized application submission to the North Central Texas Council of Governments for the nomination of the Trinity Skyline Trail Project under the Transportation Alternatives Program Call for Projects; and,

WHEREAS, on August 27, 2015, the Texas Transportation Commission awarded funding for the Trinity Skyline Trail Project under the 2014 Transportation Alternatives Program; and,

WHEREAS, the Trinity Skyline Trail Project is now approved to receive \$2,989,994 from the Transportation Alternatives Program funds to be matched by \$2,759,995 of local funds; and,

WHEREAS, it is now necessary to authorize a Local Transportation Project Advance Funding Agreement with the Texas Department of Transportation and receipt of funds for the design and construction of the Trinity Skyline Trail from Sylvan Avenue to the City of Irving's Campion Trail in the amount of \$2,989,994; and,

WHEREAS, the City shall remit a warrant payable to the Texas Department of Transportation following the execution of the Local Transportation Project Advance Funding Agreement in an amount not to exceed \$180,000 to cover the City's share of the State's engineering review cost.

NOW, THEREFORE,

BE IT RESOLVED BY THE CITY COUNCIL OF THE CITY OF DALLAS:

Section 1. That the City Manager is hereby authorized to execute a Local Transportation Project Advance Funding Agreement with the Texas Department of Transportation for the design and construction of the Trinity Skyline Trail from Sylvan Avenue to the City of Irving's Campion Trail.

January 13, 2016

Section 2. That the Chief Financial Officer is hereby authorized to receive and deposit funds from Texas Department of Transportation in accordance with the terms and conditions of the Local Transportation Project Advance Funding Agreement in the amount of \$2,989,994.00, into Fund 0584, Department TWM, Unit W051, Revenue Source 6508.

Section 3. That the City Manager is hereby authorized to establish appropriations in Fund 0584, Department TWM, Unit W051, Revenue Source 6508, in the amount of \$2.989,994.00.

Section 4. The Chief Financial Officer is hereby authorized to disburse funds to the Texas Department of Transportation to cover the City's share of the State's engineering review cost in accordance with the terms and conditions of the Local Transportation Project Advance Funding Agreement from:

Stormwater Drainage Management Capital Construction Fund Fund 0063, Dept. SDM, Unit. W051, Act. SD01
Obj. 4111, Program PBSWW051, CT SDMW051BM01
Vendor # 020318
\$180,000.00

TXDOT Transportation Advance Management System Fund Fund 0584, Dept. TWM, Unit. W051, Act. SD01 Obj. 4111, Program PBSWW051, CT SDMW051BM01 Vendor # 020318 \$2,989,994.00

Total not to exceed \$3,169,994.00

Section 5. That the Chief Financial Officer is hereby authorized to deposit any unused funds pertaining to this project into Fund 0063, Department SDM, Unit W051, Object 4111.

Section 6. That this resolution shall take effect immediately from and after its passage in accordance with the provisions of the Charter of the City of Dallas, and it is accordingly so resolved.

Trinity Skyline Trail Council District: 6



MAPSCO: 32Y, 42C,D, 43A,B,C,D, 44A, F

AGENDA ITEM #34

KEY FOCUS AREA: Economic Vibrancy

AGENDA DATE: January 13, 2016

COUNCIL DISTRICT(S): All

DEPARTMENT: Trinity Watershed Management

CMO: Mark McDaniel, 670-3256

MAPSCO: N/A

SUBJECT

Ratify the emergency rental of pumps and pumping equipment for pumping operations to relieve flooding at Loop 12 and Eagle Ford Sump - Moir Watershed Services, L.L.C. - Not to exceed \$125,600 - Financing: Stormwater Drainage Management Current Funds

BACKGROUND

This action will ratify the emergency rental of pumps and pumping equipment during the recent rainfall events. Additional pumps and pumping equipment were necessary to supplement the City's equipment to protect the Citizens of Dallas and their property from flooding due to high water after historic rainfall during the month of November. If immediate action had not been taken, properties, both residential and commercial, would have been flooded.

PRIOR ACTION/REVIEW (COUNCIL, BOARDS, COMMISSIONS)

Information regarding this item will be provided to the Transportation and Trinity River Project Committee on January 11, 2016.

FISCAL INFORMATION

Stormwater Drainage Management Current Funds - \$125,600.00

OWNER(S)

Moir Watershed Services, L.L.C.

James Moir, President

January 13, 2016

WHEREAS, in October 2015 the Dallas/Fort Worth area experienced historic amounts of rainfall; and,

WHEREAS, rainfall continued into November 2015; and,

WHEREAS, property was in eminent danger from flood waters; and,

WHEREAS, the City now desires ratification by the City Council of this expenditure under the Charter of the City of Dallas.

NOW, THEREFORE,

BE IT RESOLVED BY THE CITY COUNCIL OF THE CITY OF DALLAS:

Section 1. That the emergency rental of pumps and pumping equipment for pumping operations to relieve flooding at Loop 12 and Eagle Ford Sump from Moir Watershed Services L.L.C. (VS0000071835), in the amount of \$125,600.00, is hereby ratified as an emergency expenditure.

Section 2. That the Chief Financial Officer is authorized to disburse funds from the following appropriation in an amount not to exceed \$125,600.00:

<u>FUND</u>	DEPT	<u>UNIT</u>	OBJECT	<u>AMOUNT</u>	ENCUMBRANCE
0061	SDM	4792	3060	\$125,600.00	SDM4792BM50

Section 3. That this resolution shall take effect immediately from and after its passage in accordance with the provisions of the Charter of the City of Dallas, and it is accordingly so resolved.

AGENDA ITEM #36

KEY FOCUS AREA: Economic Vibrancy

AGENDA DATE: January 13, 2016

COUNCIL DISTRICT(S): 8

DEPARTMENT: Water Utilities

CMO: Mark McDaniel, 670-3256

MAPSCO: 79 C D

SUBJECT

Authorize an increase in the contract with AUI Contractors, LLC for additional construction services associated with the major maintenance and rehabilitation improvements project at the Southside Wastewater Treatment Plant - Not to exceed \$195,126, from \$8,212,864 to \$8,407,990 - Financing: Water Utilities Capital Improvement Funds

BACKGROUND

On August 22, 2012, the City Council awarded a contract to AUI Contractors, LLC, for the construction of major maintenance improvements at the Southside Wastewater Treatment Plant. Among the items included were road repairs at the storage lagoons and peak flow basins, installation and repair of fire alarms, high water alarms and sprinkler systems throughout the plant, demolition and construction of a new fuel station, roof repairs at the digester complexes, and repair of the chlorine and sulfur dioxide feed systems.

This action will authorize additional work identified during the construction of the major maintenance improvements at the Southside Wastewater Treatment Plant. This work includes heat tracing of above ground conduits at the chlorine contact basin to prevent freezing, rehabilitation of the gate guides at the chlorine contact basin to restore functionality, as well as installation of a fire alarm panels at the Sulfur Dioxide building and Maintenance facility to meet fire code regulations.

ESTIMATED SCHEDULE OF PROJECT

Began Design April 2009
Completed Design May 2011
Began Construction October 2012
Complete Construction March 2016

PRIOR ACTION/REVIEW (COUNCIL, BOARDS, COMMISSIONS)

Authorized a professional services contract with DAL-TECH Engineering, Inc. to evaluate deteriorated equipment and infrastructure and prepare a design report with recommendations for miscellaneous improvements associated with major maintenance and rehabilitation at the Southside Wastewater Treatment Plant on September 12, 2007, by Resolution No. 07-2588.

Authorized Supplemental Agreement No. 1 to the professional services contract with DAL-TECH Engineering, Inc. for design and construction administration services at the Southside Wastewater Treatment Plant associated with major maintenance and rehabilitation improvements on May 27, 2009, by Resolution No. 09-1347.

Authorized a contract with AUI Contractors, LLC for the construction of major maintenance and rehabilitation improvements at the Southside Wastewater Treatment Plant on August 22, 2012, by Resolution No. 12-2113.

Authorized an increase in the contract with AUI Contractors, LLC for additional work associated with the 2012 major maintenance and rehabilitation improvements project at the Southside Wastewater Treatment Plant on January 28, 2015, by Resolution No. 15-0191.

Information about this item will be provided to the Transportation & Trinity River Project Committee on January 11, 2016.

FISCAL INFORMATION

\$195,126.00 - Water Utilities Capital Improvement Funds

Design	\$	748,348.00
Supplemental Agreement No. 1	\$	1,887,707.00
Construction Contract	\$	7,971,400.00
Change Order No. 1	\$	241,464.00
Change Order No. 2 (this action)	<u>\$</u>	195,126.00

Total Project Cost \$11,044,045.00

M/WBE INFORMATION

See attached.

ETHNIC COMPOSITION

AUI Contractors, LLC

Hispanic Female	6	Hispanic Male	81
Black Female	0	Black Male	0
Other Female	0	Other Male	3
White Female	10	White Male	65

<u>OWNER</u>

AUI Contractors, LLC

B. Doug Alumbaugh, President

<u>MAP</u>

Attached

WHEREAS, on August 22, 2012, the City Council awarded Contract No. 12-050 in the amount of \$7,971,400.00, by Resolution No. 12-2113, to AUI Contractors, LLC, for the construction of major maintenance and rehabilitation improvements at the Southside Wastewater Treatment Plant; and,

WHEREAS, on January 28, 2015, the City Council awarded Change Order No. 1 in the amount of \$241,464.00, by Resolution No. 15-0191, for additional work associated with the 2012 major maintenance and rehabilitation improvements project at the Southside Wastewater Treatment Plant; and,

WHEREAS, additional work is necessary for the completion of the major maintenance and rehabilitation improvements at the Southside Wastewater Treatment Plant; and,

WHEREAS, AUI Contractors, LLC, 4775 North Freeway, Fort Worth, Texas 76106, has submitted an acceptable proposal for this additional work; and,

WHEREAS, Dallas Water Utilities recommends that Contract No. 12-050 be increased by \$195,126.00, from \$8,212,864.00 to \$8,407,990.00.

Now, Therefore,

BE IT RESOLVED BY THE CITY COUNCIL OF THE CITY OF DALLAS:

Section 1. That the proposed Change Order No. 2 be accepted and that Contract No. 12-050 with AUI Contractors, LLC, be revised accordingly.

Section 2. That the Chief Financial Officer is hereby authorized to disburse funds in an amount not to exceed \$195,126.00 from the Wastewater Capital Improvement Fund as follows:

<u>FUND DEPT UNIT OBJ PRO ENCUMBRANCE VENDOR</u> 2116 DWU PS31 4330 712050 CT-DWU712050CP 259651

AUI Contractors, LLC - (Contract No. 12-050) - \$195,126.00

Section 3. That this resolution shall take effect immediately from and after its passage in accordance with the provisions of the Charter of the City of Dallas, and it is accordingly so resolved.

BUSINESS INCLUSION AND DEVELOPMENT PLAN SUMMARY

PROJECT: Authorize an increase in the contract with AUI Contractors, LLC for additional construction services associated with the major maintenance and rehabilitation improvements project at the Southside Wastewater Treatment Plant - Not to exceed \$195,126, from \$8,212,864 to \$8,407,990 - Financing: Water Utilities Capital Improvement Funds

AUI Contractors, LLC is a non-local, non-minority firm, has signed the "Business Inclusion & Development" documentation, and proposes to use the following sub-contractors.

PROJECT CATEGORY: Construction

LOCAL/NON-LOCAL CONTRACT SUMMARY - THIS ACTION ONLY

	<u>Amount</u>	<u>Percent</u>
Local contracts	\$51,680.55	26.49%
Non-local contracts	\$143,445.45	73.51%
TOTAL THIS ACTION	\$195,126.00	100.00%

LOCAL/NON-LOCAL M/WBE PARTICIPATION THIS ACTION

Local Contractors / Sub-Contractors

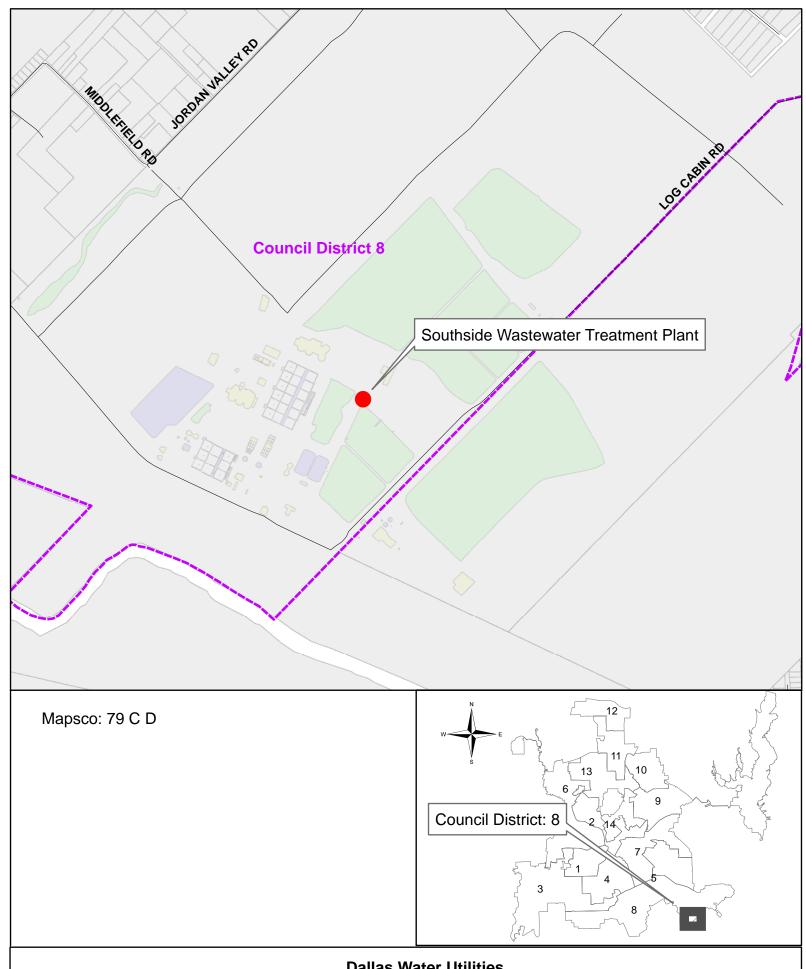
<u>Local</u>	<u>Certification</u>	<u>Amount</u>	<u>Percent</u>
DFW Aggregates Ram Tool	HFMB60488N0217 WFWB61372N0416	\$47,046.80 \$4,633.75	91.03% 8.97%
Total Minority - Local		\$51,680.55	100.00%

Non-Local Contractors / Sub-Contractors

None

TOTAL M/WBE PARTICIPATION

	This Action		Participation to Date	
	<u>Amount</u>	<u>Percent</u>	<u>Amount</u>	<u>Percent</u>
African American	\$0.00	0.00%	\$194,950.00	2.32%
Hispanic American	\$47,046.80	24.11%	\$164,475.00	1.96%
Asian American	\$0.00	0.00%	\$0.00	0.00%
Native American	\$0.00	0.00%	\$230,367.00	2.74%
WBE	\$4,633.75	2.37%	\$1,048,839.00	12.47%
Total	\$51,680.55	26.49%	\$1,638,631.00	19.49%



Dallas Water Utilities
Contract No. 12-050, Change Order No. 2
Southside Wastewater Treatment Plant
Major Maintenance and Rehabilitation Improvements

AGENDA ITEM #37

KEY FOCUS AREA: Economic Vibrancy

AGENDA DATE: January 13, 2016

COUNCIL DISTRICT(S): 4

DEPARTMENT: Water Utilities

CMO: Mark McDaniel, 670-3256

MAPSCO: 56 J

SUBJECT

Authorize Supplemental Agreement No. 3 to the engineering services contract with HDR Engineering, Inc. for additional construction administration services associated with process improvements at the Central Wastewater Treatment Plant - Not to exceed \$149,806, from \$4,370,475 to \$4,520,281 - Financing: Water Utilities Capital Improvement Funds

BACKGROUND

The original engineering scope and supplemental agreements included engineering services for the study, design and construction administration of process improvements at the Central Wastewater Treatment Plant. These process improvements included rehabilitation of the grit removal facilities at the Dallas Headworks and White Rock Headworks facilities to reduce operational and maintenance costs at the plant. Also included were upgrades to the sulfur dioxide and chlorine scrubber systems and chlorine distribution header to address safety and regulatory issues.

This action is for additional construction administration services and design necessary to accommodate unforeseen site conditions that have resulted in extended performance on the contract. These services include additional shop drawing review, site visits and design work to address underground conflicts with existing utilities and repair concrete infrastructure that has deteriorated due to the harsh environment. This item also provides additional compensation as a result of the extended contract time associated with these unforeseen site conditions.

ESTIMATED SCHEDULE OF PROJECT

Began Design September 2011
Completed Design August 2012
Began Construction December 2012
Complete Construction March 2016

PRIOR ACTION/REVIEW (COUNCIL, BOARDS, COMMISSIONS)

Authorized a professional services contract with HDR Engineering, Inc. to provide engineering services associated with process improvements at the Central Wastewater Treatment Plant on May 12, 2010, by Resolution No. 10-1233.

Authorized Supplemental Agreement No. 1 to the professional services contract with HDR Engineering, Inc. for additional design and construction administration services associated with process improvements at the Central Wastewater Treatment Plant on September 14, 2011, by Resolution No. 11-2421.

Authorized Supplemental Agreement No. 2 to the engineering services contract with HDR Engineering, Inc. for additional construction administration services associated with the process improvements project at the Central Wastewater Treatment Plant on December 10, 2014, by Resolution No. 14-2130.

Information about this item will be provided to the Transportation & Trinity River Project Committee on January 11, 2016.

FISCAL INFORMATION

\$149,806.00 - Water Utilities Capital Improvement Funds

Design	\$ 792,469.00
Supplemental Agreement No. 1	\$3,386,180.00
Supplemental Agreement No. 2	\$ 191,826.00
Supplemental Agreement No. 3 (this action)	\$ 149,806.00

Total Project Cost \$4,520,281.00

M/WBE INFORMATION

See attached.

ETHNIC COMPOSITION

HDR Engineering, Inc.

Hispanic Female	7	Hispanic Male	20
Black Female	5	Black Male	4
Other Female	3	Other Male	12
White Female	58	White Male	151

OWNER

HDR Engineering, Inc.

George A. Little, Chairman and Chief Executive Officer

MAP

Attached

BUSINESS INCLUSION AND DEVELOPMENT PLAN SUMMARY

PROJECT: Authorize Supplemental Agreement No. 3 to the engineering services contract with HDR Engineering, Inc. for additional construction administration services associated with process improvements at the Central Wastewater Treatment Plant - Not to exceed \$149,806, from \$4,370,475 to \$4,520,281 - Financing: Water Utilities Capital Improvement Funds

HDR Engineering, Inc. is a local, non-minority firm, has signed the "Business Inclusion & Development" documentation, and proposes to use the following sub-consultants.

PROJECT CATEGORY: Architecture & Engineering

LOCAL/NON-LOCAL CONTRACT SUMMARY - THIS ACTION ONLY

	<u>Amount</u>	<u>Percent</u>
Local contracts Non-local contracts	\$149,806.00 \$0.00	100.00% 0.00%
TOTAL THIS ACTION	\$149,806.00	100.00%

LOCAL/NON-LOCAL M/WBE PARTICIPATION THIS ACTION

Local Contractors / Sub-Contractors

<u>Local</u>	<u>Certification</u>	<u>Amount</u>	<u>Percent</u>
Technical Associates Services, Inc. Gupta & Associates, Inc.	BMDB27862Y0716 PMMB62419Y0716	\$4,000.00 \$15,900.00	2.67% 10.61%
Total Minority - Local		\$19,900.00	13.28%

Non-Local Contractors / Sub-Contractors

None

TOTAL M/WBE PARTICIPATION

	This Action		Participation to Date	
	<u>Amount</u>	<u>Percent</u>	<u>Amount</u>	<u>Percent</u>
African American	\$4,000.00	2.67%	\$318,485.00	7.05%
Hispanic American	\$0.00	0.00%	\$238,846.00	5.28%
Asian American	\$15,900.00	10.61%	\$659,735.00	14.59%
Native American	\$0.00	0.00%	\$0.00	0.00%
WBE	\$0.00	0.00%	\$385,157.00	8.52%
Total	\$19,900.00	13.28%	\$1,602,223.00	35.45%

WHEREAS, on May 12, 2010, the City Council awarded Contract No. 10-022E in the amount of \$792,469.00, by Resolution No.10-1233, to HDR Engineering, Inc., to provide engineering services associated with process improvements at the Central Wastewater Treatment Plant; and,

WHEREAS, on September 14, 2011, the City Council awarded Supplemental Agreement No. 1, in the amount of \$3,386,180.00, by Resolution No. 11-2421, to HDR Engineering, Inc., for additional design and construction administration services associated with process improvements at the Central Wastewater Treatment Plant; and,

WHEREAS, on December 10, 2014, the City Council awarded Supplemental Agreement No. 2, in the amount of \$191,826.00, by Resolution No. 14-2130, to HDR Engineering, Inc., for additional construction administration services associated with the process improvements project at the Central Wastewater Treatment Plant; and,

WHEREAS, Dallas Water Utilities has recognized that additional construction administration services are required for process improvements at the Central Wastewater Treatment Plant; and,

WHEREAS, HDR Engineering, Inc., 17111 Preston Road, Suite 200, Dallas, Texas 75248, has submitted an acceptable proposal to provide these engineering services; and,

WHEREAS, Dallas Water Utilities recommends that Contract No. 10-022E be increased by \$149,806.00, from \$4,370,475.00 to \$4,520,281.00.

Now, Therefore,

BE IT RESOLVED BY THE CITY COUNCIL OF THE CITY OF DALLAS:

Section 1. That the proposed Supplemental Agreement No. 3 be accepted and that Contract No. 10-022E with HDR Engineering, Inc., be revised accordingly.

Section 2. That the City Manager is hereby authorized to execute the contract after it has been approved as to form by the City Attorney.

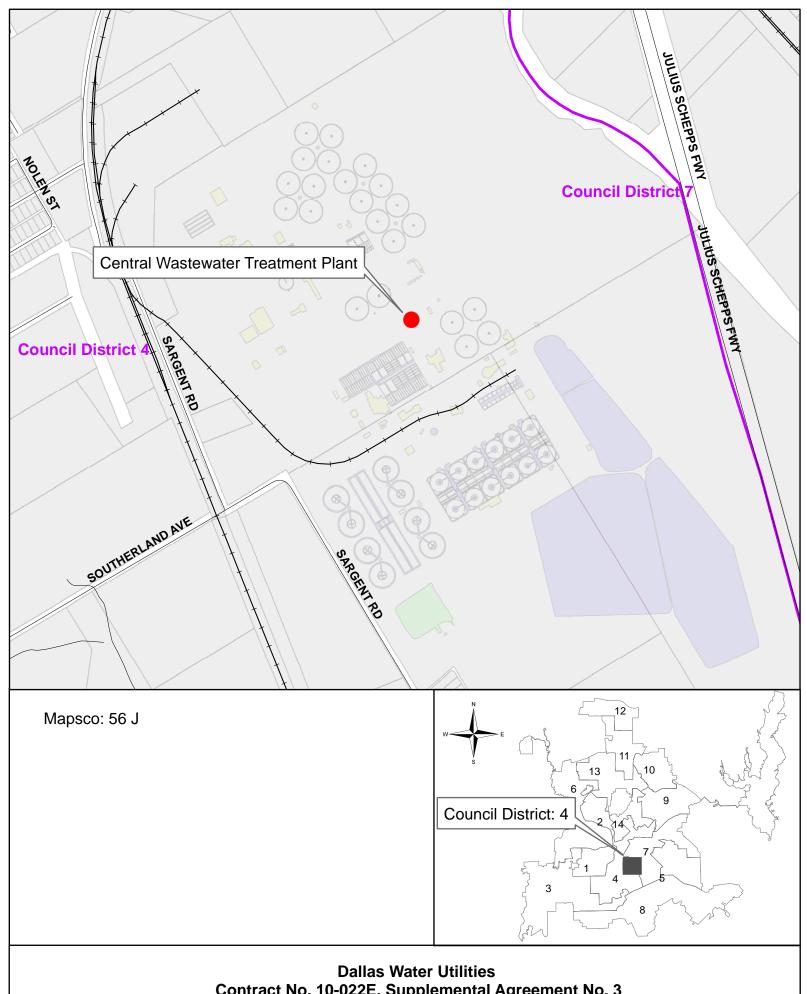
Section 3. That the Chief Financial Officer is hereby authorized to disburse funds in an amount not to exceed \$149,806.00 from the Wastewater Capital Improvement Fund as follows:

January 13, 2016

FUND DEPT UNIT OBJ PRO ENCUMBRANCE VENDOR 2116 DWU PS30 4111 710022 CT-DWU710022CP 181219

HDR Engineering, Inc. - (Contract No. 10-022E) - \$149,806.00

Section 4. That this resolution shall take effect immediately from and after its passage in accordance with the provisions of the Charter of the City of Dallas, and it is accordingly so resolved.



KEY FOCUS AREA: Clean, Healthy Environment

AGENDA DATE: January 13, 2016

COUNCIL DISTRICT(S): All

DEPARTMENT: Code Compliance

Trinity Watershed Management

CMO: Joey Zapata, 670-3009

Mark McDaniel, 670-3256

MAPSCO: N/A

SUBJECT

Authorize (1) an application for the Materials Management Call for Projects grant from the North Central Texas Council of Governments (NCTCOG) to support litter and illegal dumping abatement and community cleanup events for the period of April 2016 through June 2017; and (2) an In-Kind contribution in the amount of \$30,000, in the event the grant is awarded to the City - Financing: This action has no cost consideration to the City

BACKGROUND

The grant will fund a minimum of 18 targeted litter and illegal dumping cleanup events that will include City staff and community volunteers. Code Compliance Services, in collaboration with Trinity Watershed Management, will conduct targeted removal of litter in problematic areas throughout Dallas and conduct events focused along the Trinity River and related bodies of water that experience periodic flooding. The project will also include community awareness and an educational outreach component.

This grant will fund the one-time purchase of small equipment and tools, and also fund overtime for weekend work crews. The City will provide in-kind service match of up to \$30,000 which will include heavy city equipment and staff from Code Compliance Services and Trinity Watershed Management Departments. If the City is awarded the grant, future Council action will be necessary to receive and deposit these funds.

This item is on the addendum due to the grant requiring approval by governing body authorized officials as part of reviewing the application and prior approval of awarding funds to the applicant.

PRIOR ACTION/REVIEW (COUNCIL, BOARDS, COMMISSIONS)

Information about this item will be provided to Quality of Life & Environment Committee on January 11, 2016.

FISCAL INFORMATION

This action has no cost consideration to the City.

January 13, 2016

WHEREAS, the North Central Texas Council of Governments (NCTCOG) is accepting proposals for grant funding that address regional goals and objectives outlined in the Regional Management Plan for Solid Waste; and

WHEREAS, these funds are generated by solid waste disposal fees collected by the Texas Commission on Environmental Quality (TCEQ) and made available to eligible local governments; and

WHEREAS, the solid waste funds are intended for local and cooperative implementation activities consistent with goals of the Regional Solid Waste Management Plan.

Now, Therefore,

BE IT RESOLVED BY THE CITY COUNCIL OF THE CITY OF DALLAS:

Section 1. That the City Manager is hereby authorized to apply for the Materials Management Call for Projects Grant from the North Central Texas Council of Governments to support a project that involves litter and illegal dumping cleanups and community cleanup events for an amount not to exceed \$200,000, and provide the City's in-kind match of \$30,000, in the event the grant is awarded to the City.

Section 2. That this resolution shall take effect immediately from and after its passage in accordance with the provisions of the Charter of the City of Dallas, and it is accordingly so resolved.

KEY FOCUS AREA: Economic Vibrancy

AGENDA DATE: January 13, 2016

COUNCIL DISTRICT(S): 2

DEPARTMENT: Trinity Watershed Management

City Attorney's Office

CMO: Mark McDaniel, 670-3256

Warren M.S. Ernst, 670-3491

MAPSCO: 46E

SUBJECT

Authorize the **(1)** deposit of the amount awarded by the Special Commissioners in the condemnation proceeding styled <u>City of Dallas v. Greenville Ross Partners, Ltd., et al.,</u> Cause No. CC-15-04756-B, pending in Dallas County Court at Law No. 2, to acquire a subsurface easement under approximately 7,621 square feet of land located on Live Oak Street at its intersection with Haskell Avenue for the Mill Creek/Peaks Branch/State Thomas Drainage Relief Tunnel Project; and **(2)** settlement of the condemnation proceeding for an amount not to exceed the award - Not to exceed \$30,436 (\$27,436 plus closing costs and title expenses not to exceed \$3,000); an increase of \$1,525 from the amount Council originally authorized for this acquisition - Financing: 2006 Bond Funds

<u>BACKGROUND</u>

This item is being placed on the addendum requesting Council approval prior to the deadline to file objections to the Award of the Special Commissioners.

On June 17, 2015, the City Council authorized the acquisition of this property, by Resolution No. 15-1257. The property owner was offered \$25,911, which was based on a written appraisal from an independent certified appraiser. The property owner did not accept the offer and the City filed an eminent domain proceeding to acquire the property. After a hearing before the Special Commissioners on December 16, 2015, the property owner was awarded \$27,436. This item authorizes deposit of the amount awarded by the Special Commissioners for the property, which is \$1,525 more than the City Council originally authorized for this acquisition, plus closing costs and title expenses not to exceed \$3,000.

The City has no control over the Special Commissioners appointed by the judge or any award that is subsequently rendered by the Special Commissioners. The City, in order to acquire possession of the property and proceed with its improvements, must deposit the amount awarded by the Special Commissioners in the registry of the Court.

PRIOR ACTION/REVIEW (COUNCIL, BOARDS, COMMISSIONS)

Authorized acquisition on June 17, 2015, by Resolution No. 15-1257.

Council was briefed by memorandum regarding this item.

Information about this item will be provided to the Transportation and Trinity River Project Committee on January 11, 2016.

FISCAL INFORMATION

2006 Bond Funds - \$30,436 (\$27,436, plus closing costs and title expenses not to exceed \$3,000)

OWNER

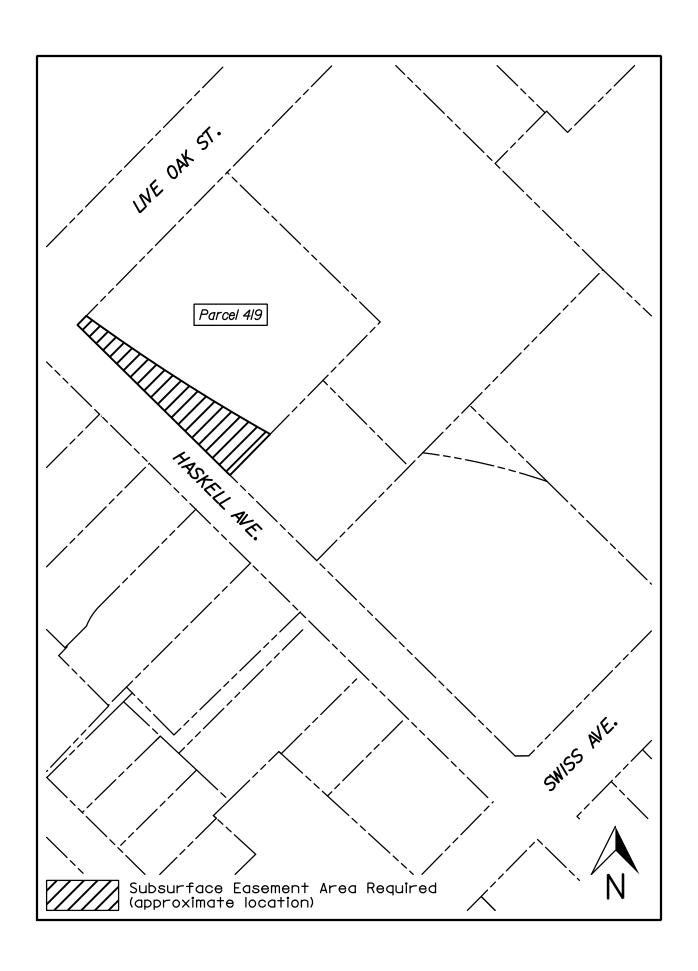
Greenville Ross Partners, Ltd.

M&P LLC, General Partner

Mitchell Rasansky, Member

<u>MAP</u>

Attached



Now, Therefore,

BE IT RESOLVED BY THE CITY COUNCIL OF THE CITY OF DALLAS:

SECTION 1. That the Chief Financial Officer is hereby authorized and directed to issue a check, paid out of and charged to the DESIGNATED FUNDS, in the amount of the AWARD payable to the County Clerk of Dallas County, Texas, to be deposited by the City Attorney with the County Clerk and in the amount of the CLOSING COSTS AND TITLE EXPENSES payable to the title company closing the transaction described herein. The AWARD, CLOSING COSTS AND TITLE EXPENSES together shall not exceed the AUTHORIZED AMOUNT.

SECTION 2. That the City Attorney is authorized to settle the CONDEMNATION PROCEEDING, and if objections are filed, the lawsuit arising from the CONDEMNATION PROCEEDING, for an amount not to exceed the AWARD.

SECTION 3. That this resolution shall take effect immediately from and after its passage in accordance with the provisions of the Charter of the City of Dallas, and it is accordingly so resolved.

APPROVED AS TO FORM Warren M. S. Ernst

City Attorney

Assistant City Attorney

KEY FOCUS AREA: Economic Vibrancy

AGENDA DATE: January 27, 2016

COUNCIL DISTRICT(S): Outside City Limits

DEPARTMENT: Intergovernmental Services

CMO: A. C. Gonzalez, 670-3297

MAPSCO: N/A

SUBJECT

An ordinance approving Dallas/Fort Worth International Airport Board Resolution No. 2015-11-224, amendments to the Construction and Fire Prevention Standards to adopt the 2014 National Electrical Code and certain 2015 series model codes published by the International Code Council,Inc. (ICC) - Financing: No cost consideration to the City

BACKGROUND

The Dallas/Fort Worth International Airport Board is requesting the Owner Clties of Dallas and Fort Worth to approve the following proposed amendments to its Code of Rules and Regulations:

- Model codes set minimum requirements for building design, construction and operation to protect public health, safety and the natural resources that sustain us.
- The International Codes are developed with several goals in mind; to safeguard public health, safety and welfare and to provide for the safety of firefighters and emergency responders.
 - The Texas Energy Systems Laboratory has recommended to the State Energy Conservation Office
 - that the 2015 International Energy Conservation Code (IECC) be adopted as the new Texas Building
 - Energy Performance Standards for commercial, industrial and residential buildings.
 - Resolution No. 88-147, the Construction and Fire Prevention Standards Resolution was approved by the Board on June 7, 1988, to establish standards for construction and fire prevention.
 - Updated model construction and fire codes are adopted from time to time to ensure the health, safety and welfare of the public and to stay current with state and federal regulations.

FISCAL INFORMATION

No cost consideration to the City.

KEY FOCUS AREA: E-Gov

AGENDA DATE: January 27, 2016

COUNCIL DISTRICT(S): N/A

DEPARTMENT: Public Works Department

CMO: Jill A. Jordan, P.E., 670-5299

MAPSCO: N/A

SUBJECT

An ordinance amending Chapter 43, Article VIII of the Dallas City Code, relating to improvements in public right-of-way by (1) amending registration requirements; (2) modifying the permit application requirements; (3) amending trench and backfill requirements; (4) providing additional signage requirements for vehicles and equipment in the right-of-way; (5) providing additional notification requirements; and (6) making conforming changes - Financing: No cost consideration to the City

BACKGROUND

Chapter 43 of the Dallas City Code currently provides conditions for conducting improvements and utility work in the public right-of-way. The proposed ordinance would amend Chapter 43 to include required notification to the city 24-hours before the start of any work, within 24-hours of any temporary pavements repairs, and within 24-hours of completion of permanent pavement repairs. Amendments will also require additional signage on the street or nearby notifying of temporary pavement repairs and provide additional trench backfill requirements.

PRIOR ACTION / REVIEW (COUNCIL, BOARDS, COMMISSIONS)

This item was briefed to Budget, Finance and Audit Committee on August 3, 2015.

Information about this item was provided to the Budget, Finance and Audit Committee on December 7, 2015.

This item was deferred at the request of Councilmember Phillip T. Kingston on December 9, 2015.

FISCAL INFORMATION

No cost consideration to the City.

An ordinance amending Chapter 43, "Streets and Sidewalks," of the Dallas City Code by amending Sections 43-137, 43-139, 43-140.2 and 43-141; amending the registration requirements; modifying the permit application requirements; providing additional trench backfill requirements; providing additional signage requirements; requiring additional notice for phases of construction; making conforming changes; providing a penalty not to exceed \$500; providing a savings clause; providing a severability clause; and providing an effective date.

BE IT ORDAINED BY THE CITY COUNCIL OF THE CITY OF DALLAS:

SECTION 1. That Section 43-137, "Registration; Other Requirements," of Article VIII, "Certain Uses of Public Right-of-Way," of Chapter 43, "Streets and Sidewalks," of the Dallas City Code is amended to read as follows:

"SEC. 43-137. REGISTRATION; OTHER REQUIREMENTS.

- (a) Nothing in this section relieves <u>any person</u> [a <u>public service provider</u>] from obtaining a permit under this article to perform work in the public right-of-way.
- (b) In order to protect the public health, safety, and welfare, a public service provider maintaining or operating existing facilities in the public right-of-way, and any other person working in the public right-of-way, must register with the director in accordance with the following requirements:
- (1) The registration must be on a form furnished by the director and made in the name of the public service provider that owns the facilities or the person working in the public right-of-way.
- (2) Registration expires March 1 of every other year after the calendar year in which the first registration occurs. If a registration is not renewed by the expiration date, the director shall furnish written notice to the public service provider or person that the registration has expired. If <u>a</u> [the] public service provider fails to renew registration within 30 calendar days

after the director gives notice of the expiration, the facilities of the public service provider will be deemed to have been legally abandoned.

- (3) If information provided as part of the registration changes, the public service provider <u>or person</u> must inform the director in writing not more than 30 days after the date the change occurs.
- (4) The public service provider <u>or person</u> shall also include the following with the registration:
- (A) The name of the public service provider <u>or person</u> using the public right-of-way, including any business name, assumed name, or trade name the public service provider operates under or has operated under within the past five years.
- (B) If the public service provider is a certificated telecommunications provider, the certificate number issued by the Texas Public Utility Commission.
- (C) The ordinance number of any franchise or license issued by the city of Dallas that authorizes the public service provider or person to use the public right-of-way.
- (D) The names, addresses, and telephone numbers of at least two persons who will be general, day-to-day contacts for the public service provider <u>or person</u>. At least one of the addresses must be within the Dallas/Fort Worth metropolitan area.
- (E) The name and mailing address of the officer or agent designated as the person authorized to receive service of process on behalf of the public service provider or person.
- (F) The name, address, and telephone number of any contractor or subcontractor, if known, who will be working in the public right-of-way on behalf of the public service provider <u>or person</u>.
- (G) The names and telephone numbers of at least two persons serving as emergency contacts who can be reached by telephone 24 hours a day, seven days a week. The telephone numbers should be accessible without the city having to pay a long distance telephone or toll charge.
- (H) Proof of existing insurance that complies with the following requirements:
- (i) The minimum insurance coverage for a public service provider must be commercial general liability insurance, or any combination of general liability and umbrella/excess insurance, (including, but not limited to, premises operations, personal and advertising injury, products/completed operations, and independent contractors and contractual liability) with a minimum combined bodily injury (including death) and property damage limit of \$25,000,000 per occurrence, \$25,000,000 products/completed operations aggregate, and

\$25,000,000 general aggregate. The liability insurance policy must also include coverage for explosion, collapse, and underground hazards. The insurance coverage must be written by a company or companies approved to conduct business in the State of Texas. The city must be named as an additional insured on the policy by using endorsement CG 20 26 or broader.

- working in the public right-of-way must also meet the same requirements as insurance filed by a permittee under Section 43-140(a)(3) through (a)(7). A public service provider or person registered under this section has the same duties, obligations, and liabilities as a permittee under Section 43-140(a)(3) through (a)(7), except that a public service provider or person registered under this section does not have to file separate proof of insurance every time it obtains a permit to perform work in the public right-of-way.
- (iii) If the public service provider <u>or person</u> is an entity that has a tangible net worth ratio of 3 to 1 (assets to liabilities) with a minimum tangible net worth of at least \$100,000,000, proof of self-insurance sufficient to meet the coverage required in this subparagraph is sufficient to satisfy the insurance requirements of this subparagraph.
- (5) The insurance requirements of Subsection (b)(4)(H) of this section do not apply to:
- (A) construction or other activity performed by the city's own forces or by contractors hired by the city and working on city-owned facilities within the public right-ofway; or
- (B) a public service provider <u>or person</u> operating facilities or performing construction pursuant to a valid existing franchise or license approved by the city council."
- SECTION 2. That Subsection (c) of Section 43-139, "Permit Required; Exceptions; Conditions; Denial and Revocation," of Article VIII, "Certain Uses of Public Right-of-Way," of Chapter 43, "Streets and Sidewalks," of the Dallas City Code is amended to read as follows:
- "(c) The following procedures and requirements govern the application for and issuance of a permit required under Subsection (a) of this section:
- (1) A permit application must be made in writing on a form approved by the director. The application must be signed and submitted by the owner of the facility for which the permit is requested or, if the work does not involve a facility, by the owner of the improvement for which the permit is requested.
- (2) Except in the case of a major project, a permit application must be submitted to the director not less than two business days before commencement of the proposed

construction unless emergency activity is required, in which case immediate notice, including the reasons for the emergency activity, must be given to the director.

- (3) A permit application for a major project must be submitted enough time in advance of the commencement of the proposed construction to allow the director at least 30 business days for review. During this project submission review period, schedules, alternatives to cutting the street, utility assignments, special repair requirements, and all other questions will be resolved. Adjustments to time limits specified in the Pavement Cut and Repair Standards Manual may be granted by the director for major project work. The proposed construction on the project may commence upon issuance of the permit by the director.
- (4) A permit application must include a statement by the applicant that the applicant has collected all available plans for existing city of Dallas underground facilities and other public and private utilities and has included those facilities and utilities in the applicant's design, showing no apparent conflict. The statement must also affirm that the applicant will perform field verifications as necessary during construction to locate all city and other existing underground facilities.
- (5) A permit application for an above ground utility structure in or outside of a public right-of-way must include identification of appropriate locations for the structure that are consistent with the placement criteria set forth in the AGUS Placement Guidelines.
- (6) The permit application on any project must include submittal of plans to the director. When required by the Texas Engineering Practice Act, as amended, the plans must be sealed by a professional engineer licensed to practice in the State of Texas. The plans must include the horizontal alignment of all proposed facilities in relation to all existing public and private facilities in plan view. The plans must clearly show the proposed locations of all above ground utility structures and include a detail view showing the height, width, and depth dimensions of each type of above ground utility structure (including any supporting pad) to be installed. If the project is a major project that is located within the central business district, crosses street intersections, or involves crossing proposed facilities over or under existing facilities, the plans must also include a representation of the vertical alignment of the facilities in profile view. Each sheet of the plans must have a note instructing the contractor to verify the location of underground utilities at least 100 feet in advance of all proposed utility crossings, and also at locations where the proposed facilities are shown to be running parallel to existing facilities within five feet. The plans must be half size (11" X 17") at a scale no smaller than 1" =40' in plan view and 1" = 6' in profile view. Each project must be assigned a project number, which must appear on each sheet.
- (7) A permit is required even if other authority has been granted by the director to make a pavement cut or excavation in a public right-of-way as part of a city construction project.
- (8) The director shall state on the permit the activity for which the permit is issued and include any additional restrictions or requirements determined necessary by the director.

- (9) The permittee has the exclusive responsibility to coordinate with other public service providers to protect all existing facilities in the public right-of-way in which the construction occurs.
- (10) The permittee shall, as an express condition of the permit, comply in all respects with the requirements prescribed for the permitted activity in the Pavement Cut and Repair Standards Manual and with all other city ordinances and state or federal laws or regulations affecting the permitted activity.
- (11) The director shall notify <u>persons who</u> [public service providers that] registered under Section 43-137 during the previous calendar year of pavement surfaces to be reconstructed or resurfaced by the city during the next calendar year.
- (12) A <u>person or</u> public service provider planning construction within the public right-of-way shall notify the director by March 1 of each year of all then-known facility expansion or replacement projects planned for the next fiscal year that may require pavement cuts or excavations.
- (13) The director may require any permittee to use trenchless technology or boring, instead of disturbing a public right-of-way surface, if it is:
 - (A) in the best interest of the city;
 - (B) technically, commercially, and economically feasible; and
- (C) not in violation of federal or state regulations or industry safety standards.
- (14) Directional drilling or boring may not be used in the central business district, unless otherwise approved by the director as being in the best interest of the public health, safety, welfare, and convenience.
- (15) In using trenchless technology or boring, whether or not required under Paragraph (13) of this subsection, the permittee must:
- (A) obtain and have at the construction site recent plans from the city's water utilities department, and, where available, plans from owners of all other underground facilities, showing the horizontal and vertical placement of the underground facilities, if the permittee's proposed facilities will:
 - (i) cross other existing facilities; or
 - (ii) be located within five feet of existing facilities at any point;
- (B) locate all water main lines by potholing, if the permittee's proposed facilities will:

- (i) cross other existing facilities; or
- (ii) be located within five feet of existing facilities at any point;

and

- (C) be able to locate the bore head at all times in accordance with the latest technologies and provide the location of the bore to the director upon request.
- (16) The permittee shall maintain the construction area in a public right-of-way in a manner that avoids dust, other health hazards, and hazards to vehicular and pedestrian traffic until the public right-of-way is permanently repaired.
- (17) When making a pavement cut or excavation, or placing spoils or excavated material in or along a public right-of-way, the permittee shall place barricades, warning signs, and warning lights at the location sufficient to warn the public of the hazard of the cut, excavation, spoils, or excavated material in compliance with the 1980 Edition of the Texas Manual on Uniform Traffic Control Devices, as amended, published by the Texas Department of Transportation.
- (18) The director may require the permittee to share trench space to minimize the disruption of vehicular and pedestrian traffic or to provide space for needed city facility installations if such sharing is:
 - (A) technically, commercially, and economically feasible; and
- (B) not in violation of state or federal regulations or industry safety standards.
- (19) The permit application must include a traffic control plan that includes detailed drawings showing the proposed traffic controls for vehicular and pedestrian traffic for each phase of the proposed work in the public right-of-way."
- SECTION 3. That Subsection (k) of Section 43-139, "Permit Required; Exceptions; Conditions; Denial and Revocation," of Article VIII, "Certain Uses of Public Right-of-Way," of Chapter 43, "Streets and Sidewalks," of the Dallas City Code is amended to read as follows:
- "(k) Any variance from the requirements of this article must be approved in advance by the director. The director may grant a variance only if an extreme hardship exists and the public health, safety, welfare, and convenience is not adversely affected by granting the variance. The director may not approve any variance that would give a competitive advantage to one person [public service provider] over another person [public service provider] providing the same or similar service. The director may not grant a variance from the indemnity requirements of Section 43-140(d)."

SECTION 4. That Section 43-140.2, "Waiver of Bonding Requirements," of Article VIII, "Certain Uses of Public Right-of-Way," of Chapter 43, "Streets and Sidewalks," of the Dallas City Code is amended to read as follows:

"SEC. 43-140.2. WAIVER OF BONDING REQUIREMENTS.

- (a) A <u>person registered under Section 43-137</u> [public service provider] may annually submit to the director a written request for a waiver from the requirement that it provide a performance bond, letter of credit, or cash deposit pursuant to Section 43-140.1.
- (b) The waiver request must set forth in detail the basis for the request, including but not limited to:
- (1) the <u>person's</u> [public service provider's] history of performance in completing its projects and complying with restoration obligations in the city's rights-of-way; and
- (2) documentation, in a form acceptable to the city, demonstrating that the <u>person</u> [public service provider] has unencumbered assets or reserves sufficient to cover the amount of the performance bond, letter of credit, or cash deposit that would otherwise be required under Section 43-140.1.
- (c) Within 30 calendar days after receiving a written request for a waiver, the director may, for good cause shown, grant a waiver from the requirement that the <u>person</u> [public service provider] provide a performance bond, letter of credit, or cash deposit pursuant to Section 43-140.1. In making this decision, the director shall consider all of the following:
- (1) The <u>person's</u> [public service provider's] record of performance in the city's rights-of-way.
- (2) The <u>person's</u> [public service provider's] record of compliance with this article.
- (3) A showing of financial responsibility by the <u>person</u> [public service provider] sufficient to guarantee the full and faithful execution of the estimated work to be performed during the year in which the waiver is in effect.
- (4) Any other factor relevant to a determination of the financial responsibility of the <u>person</u> [public service provider] and its ability to safely and fully perform permitted work.
- (d) A waiver expires one year after being granted by the director, and the <u>person</u> [public service provider] must reapply for a waiver each year during which it will perform work in the city's rights-of-way.

- (e) Upon determining that a <u>person</u> [public service provider] is in violation of this article, the director may deny any request for a waiver and may terminate any existing waiver that had been granted under this section. A <u>person</u> [public service provider] whose waiver is terminated may not reapply for another waiver until two years have elapsed since the date of termination.
- (f) If a waiver is denied or terminated by the director, the <u>person</u> [<u>public service provider</u>] shall immediately take all necessary steps to temporarily restore the right-of-way and then cease all work in the right-of-way until the <u>person</u> [<u>public service provider</u>] has provided a bond, letter of credit, or cash deposit that has been approved by the director."

SECTION 5. That Subsection (f) "Tests," of Section 43-141, "Miscellaneous Requirements for Street Excavation and Installations, Trench Safety, and Above Ground Utility Structures," of Article VIII, "Certain Uses of Public Right-of-Way," of Chapter 43, "Streets and Sidewalks," of the Dallas City Code is amended to read as follows:

"(f) $\underline{\text{Tests}}$.

- (1) The permittee will be required to provide a certified construction materials testing lab, or use a testing method approved by the director, to perform the appropriate tests, at the permittee's expense, to ensure quality control for the backfill and pavement construction phases. Concrete strength test results must be submitted to the director for any placement greater than five cubic yards.
- (2) Unless another method is approved by the director, tests must be made in accordance with the latest methods of the American Society of Testing and Materials. The results from tests for backfill compaction must be supplied to the city within three days of the backfill work completion and before pavement construction begins. The results from tests for pavement construction must be submitted within one week of completion of the project. Retesting after failure to pass the required tests will be at the expense of the permittee.
- (3) Compaction testing is not required when a flowable [type] backfill material that complies with the *Pavement Cut and Repair Standards Manual*, as amended, is used [and accepted].
- (4) If the materials used for the street repairs do not meet the minimum requirements of the *Pavement Cut and Repair Standards Manual*, they may be considered unacceptable and may be ordered to be removed and replaced at the permittee's expense. In cases where the repairs are unacceptable and the permittee refuses to make them acceptable, the work may be accomplished by the city, and all of the direct and indirect costs will be charged back to the permittee responsible for the work.

- (5) The city at its expense may perform, or have performed, any material tests it deems necessary to verify conformance with the specifications set forth in Paragraph (6) of this subsection. If tests performed at the city's expense show cause for additional work or rework by the permittee, then further testing required to show conformance with the specifications will be at the expense of the permittee, including the cost of the original testing that showed the need for additional work or rework.
- (6) Specifications for backfill compaction must meet the requirements contained in the *Pavement Cut and Repair Standards Manual*. Specifications for pavement testing must meet the requirements contained in the applicable provisions of the *Standard Specifications for Public Works Construction North Central Texas* and the city's addendum thereto, as amended."

SECTION 6. That Section 43-141, "Miscellaneous Requirements for Street Excavation and Installations, Trench Safety, and Above Ground Utility Structures," of Article VIII, "Certain Uses of Public Right-of-Way," of Chapter 43, "Streets and Sidewalks," of the Dallas City Code is amended to add Subsection (h) to read as follows:

"(h) <u>Signage</u>.

- (1) A copy of the approved permit must be displayed by the permittee at the worksite at all times during construction in the public right-of-way.
- (2) Each vehicle and piece of equipment located in the permitted area of construction in the right-of-way must display a sign identifying the business name and primary contact information of the permittee. The sign letters and numbers must be legible and at least two inches in height.
- (2) A copy of the approved traffic control plan required in Section 43-139 must be displayed at the permitted area of construction at all times when barriers are erected to divert or alter the flow of traffic.
- (3) At least one sign labeled "Temporary Paving Repairs" must be displayed in accordance with the *Dallas Pavement Cut and Repair Standards Manual*, as amended, in any location that has temporary paving repairs. If temporary paving repairs exceed 50 feet in length, one "Temporary Paving Repairs" sign must be provided every 50 feet on the perimeter of the permitted area of public right-of-way under construction. Alternatively, a "Temporary Paving Repairs" sign may be written on the temporary paving repairs in accordance with this paragraph. The lettering of the written sign on the temporary paving repairs must be a minimum of three inches using only white paint. If temporary paving repairs exceed 40 feet in length, one painted "Temporary Paving Repairs" sign must be painted on the temporary paving repairs every 30 feet on the perimeter on the perimeter of the permitted area of public right-of-way under construction."

SECTION 7. That Section 43-141, "Miscellaneous Requirements for Street Excavation and Installations, Trench Safety, and Above Ground Utility Structures," of Article VIII, "Certain Uses of Public Right-Of-Way," of Chapter 43, "Streets and Sidewalks," of the Dallas City Code is amended to add Subsection (i) to read as follows:

"(i) Permittee notice requirements.

- (1) After issuance of a permit under this article, the permittee shall provide written notice to the director:
- (A) at least one business day before any material or equipment is placed in the permitted area or the commencement of any temporary construction;
- (B) within one business day after completing the temporary construction; and
- (C) at least one business day before any permanent construction begins."
- SECTION 8. That a person violating a provision of this ordinance, upon conviction, is punishable by a fine not to exceed \$500.
- SECTION 9. That Chapter 43 of the Dallas City Code shall remain in full force and effect, save and except as amended by this ordinance.
- SECTION 10. That the terms and provisions of this ordinance are severable and are governed by Section 1-4 of Chapter 1 of the Dallas City Code, as amended.
- SECTION 11. That this ordinance shall take effect on April 1, 2016, and it is accordingly so ordained.

APPROVED AS TO FORM:

WARREN M.S. ERNST, City Attorney

By	
٠	Assistant City Attorney
Dassed	

KEY FOCUS AREA: Economic Vibrancy

AGENDA DATE: January 27, 2016

COUNCIL DISTRICT(S): 12

DEPARTMENT: Public Works Department

CMO: Jill A. Jordan, P.E., 670-5299

MAPSCO: 5P Q S U V 6S

SUBJECT

Authorize a contract with RBR Infrastructure & Road, LLC, lowest responsible bidder of two, for the reconstruction of alley paving, storm drainage and drive approaches for Alley Reconstruction Group 12-2037 (list attached) - Not to exceed \$1,436,079 - Financing: 2012 Bond Funds

BACKGROUND

Alley Reconstruction Group 12-2037 was approved in the 2012 Bond Program. On September 25, 2013, Resolution No. 13-1731 authorized a professional services contract with Michael Baker Jr., Inc. for engineering design services. This action will authorize a contract for the reconstruction of alley paving, storm drainage, and drive approaches for Alley Reconstruction Group 12-2037, which consists of alley between Amberwood Road (16101-16239) and Wickerwood Drive (6401-6535) from Shadybank Drive to Shadybank Drive; the alley between Caulfield Drive (6701-6805) and Spanky Branch Court (6904-7000) from Brushfield Drive to Caulfield Drive; the alley between La Cabeza Drive (7707-7765) and Scotia Drive (7702-7718) from Salado Drive to Spring Creek Road; the alley between La Manga Drive (7707-7765) and La Cabeza Drive (7708-7764) from Salado Drive to Spring Creek Road; the alley between Rustic Valley Drive (7238-7420) and Echo Bluff Drive (7104-7132) from Hillcrest Road to Meandering Way; and the alley between Timber Creek Lane (6001-6037) and Gentle Knoll Lane (6002-6030) from Rustic Meadows Drive to Keller Springs Road.

The projects consist of reconstructing the existing alley pavement with 6-inch thick reinforced concrete pavement, drive approaches and storm drainage.

RBR Infrastructure & Road, LLC has no completed contractual activities with the City of Dallas within the past three years.

ESTIMATED SCHEDULE OF PROJECT

Began Design
Completed Design
Begin Construction
Complete Construction

January 2014
October 2015
March 2016
September 2017

PRIOR ACTION/REVIEW (COUNCIL, BOARDS, COMMISSIONS)

Authorized a professional services contract for engineering design services on September 25, 2013, by Resolution No. 13-1731.

Information about this item will be provided to the Transportation and Trinity River Project Committee on January 25, 2016.

FISCAL INFORMATION

2012 Bond Funds - \$1,436,079

Design - PBW \$ 213,946.00

Construction (this action)

Paving & Drainage - PBW \$1,436,079.00

Total Project Cost \$1,650,025.00

M/WBE INFORMATION

See attached.

ETHNIC COMPOSITION

RBR Infrastructure & Road, LLC

Hispanic Female	2	Hispanic Male	15
African-American Female	0	African-American Male	0
Other Female	0	Other Male	0
White Female	0	White Male	0

BID INFORMATION

The following bids with quotes were received and opened on November 20, 2015:

*Denotes successful bidder(s)

BIDDERS BID AMOUNT

RBR Infrastructure & Road, LLC \$1,436,079.00 Ark Contracting Services \$1,691,452.00

Original estimate: PBW - \$1,248,789.50

OWNER

RBR Infrastructure & Road, LLC

Julio Rafael Betances, President

<u>MAPS</u>

Attached.

Alley Reconstruction Group 12-2037

Alley Reconstruction Group 12-2037	Council <u>District</u>
Alley between Amberwood Road (16101-16239) and Wickerwood Drive (6401-6535) from Shadybank Drive to Shadybank Drive	12
Alley between Caulfield Drive (6701-6805) and Spanky Branch Court (6904-7000) from Brushfield Drive to Caulfield Drive	12
Alley between La Cabeza Drive (7707-7765) and Scotia Drive (7702-7718) from Salado Drive to Spring Creek Road	12
Alley between La Manga Drive (7707-7765) and La Cabeza Drive (7708-7764) from Salado Drive to Spring Creek Road	12
Alley between Rustic Valley Drive (7238-7420) and Echo Bluff Drive (7104-7132) from Hillcrest Road to Meandering Way	12
Alley between Timber Creek Lane (6001-6037) and Gentle Knoll Lane (6002-6030) from Rustic Meadows Drive to Keller Springs Road	12

BUSINESS INCLUSION AND DEVELOPMENT PLAN SUMMARY

PROJECT: Authorize a contract with RBR Infrastructure & Road, LLC, lowest responsible bidder of two, for the reconstruction of alley paving, storm drainage and drive approaches for Alley Reconstruction Group 12-2037 (list attached) - Not to exceed \$1,436,079 - Financing: 2012 Bond Funds

RBR Infrastructure & Road, LLC is a local, minority firm, has signed the "Business Inclusion & Development" documentation, and proposes to use the following sub-contractors.

PROJECT CATEGORY: Construction

LOCAL/NON-LOCAL CONTRACT SUMMARY

	Amount	Percent
Total local contracts	\$1,371,079.00	95.47%
Total non-local contracts	\$65,000.00	4.53%
TOTAL CONTRACT	\$1,436,079.00	100.00%

LOCAL/NON-LOCAL M/WBE PARTICIPATION

Local Contractors / Sub-Contractors

<u>Local</u>	<u>Certification</u>	<u>Amount</u>	<u>Percent</u>
RBR Infrastructure & Road, LLC	HMMB63300N0816	\$1,371,079.00	100.00%
Total Minority - Local		\$1,371,079.00	100.00%

Non-Local Contractors / Sub-Contractors

Non-local	<u>Certification</u>	<u>Amount</u>	<u>Percent</u>
Champion Fuel Solutions	WFDB79263Y0416	\$65,000.00	100.00%
Total Minority - Non-local		\$65,000.00	100.00%

TOTAL M/WBE CONTRACT PARTICIPATION

	<u>Local</u>	<u>Percent</u>	<u>Local & Non-Local</u>	<u>Percent</u>
African American	\$0.00	0.00%	\$0.00	0.00%
Hispanic American	\$1,371,079.00	100.00%	\$1,371,079.00	95.47%
Asian American	\$0.00	0.00%	\$0.00	0.00%
Native American	\$0.00	0.00%	\$0.00	0.00%
WBE	\$0.00	0.00%	\$65,000.00	4.53%
Total	\$1,371,079.00	100.00%	\$1,436,079.00	100.00%

January 27, 2016

WHEREAS, on September 25, 2013, Resolution No. 13-1731 authorized a professional services contract with Michael Baker Jr., Inc. for Alley Reconstruction Group 12-2037 for engineering design services; and,

WHEREAS, bids were received on November 20, 2015, for the reconstruction of alley paving, storm drainage, and drive approaches for Alley Reconstruction Group 12-2037, as follows:

BIDDERS	BID AMOUNT
RBR Infrastructure & Road, LLC	\$1,436,079.00
Ark Contracting Services, LLC	\$1,691,452.00

Now, Therefore,

BE IT RESOLVED BY THE CITY COUNCIL OF THE CITY OF DALLAS:

Section 1. That the City Manager is hereby authorized to enter into a contract with RBR Infrastructure & Road, LLC for the reconstruction of alley paving, storm drainage, and drive approaches for Alley Reconstruction Group 12-2037 in an amount not to exceed \$1,436,079.00, this being the lowest responsible bid received as indicated by the tabulation of bids, after it has been approved as to form by the City Attorney.

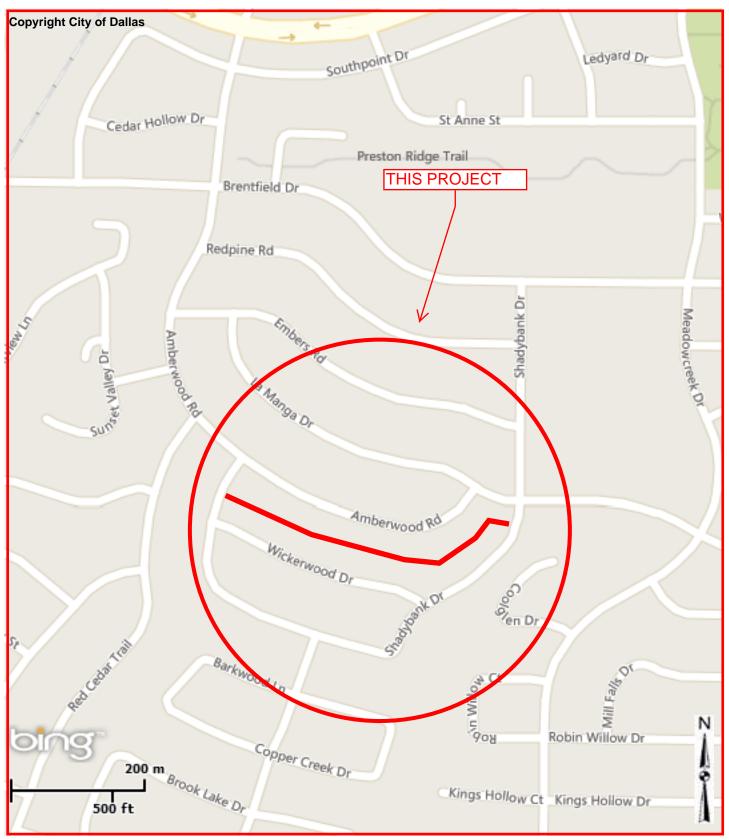
Section 2. That the Chief Financial Officer is hereby authorized to disburse funds in accordance with the terms and conditions of the contract from:

Street and Transportation Improvements Fund Fund 3U22, Department PBW, Unit S215, Act. AREC Obj. 4510, Program #PB12S215, CT PBW12S215D1 Vendor #VS0000085267, in amount not to exceed	\$ 302,281.50
Street and Transportation Improvements Fund Fund 3U22, Department PBW, Unit S228, Act. AREC Obj. 4510, Program #PB12S228, CT PBW12S215D1 Vendor #VS0000085267, in amount not to exceed	\$ 157,338.50
Street and Transportation Improvements Fund Fund 3U22, Department PBW, Unit S269, Act. AREC Obj. 4510, Program #PB12S269, CT PBW12S215D1 Vendor #VS0000085267, in amount not to exceed	\$ 191,246.00

Street and Transportation Improvements Fund Fund 3U22, Department PBW, Unit S273, Act. AREC Obj. 4510, Program #PB12S273, CT PBW12S215D1 Vendor #VS0000085267, in amount not to exceed	\$	196,090.00
Street and Transportation Improvements Fund Fund 3U22, Department PBW, Unit S298, Act. AREC Obj. 4510, Program #PB12S298, CT PBW12S215D1 Vendor #VS0000085267, in amount not to exceed	\$	337,950.00
Street and Transportation Improvements Fund Fund 3U22, Department PBW, Unit S304, Act. AREC Obj. 4510, Program #PB12S304, CT PBW12S215D1 Vendor #VS0000085267, in amount not to exceed	<u>\$</u>	251,173.00
Total amount not to exceed	\$^	1,436,079.00

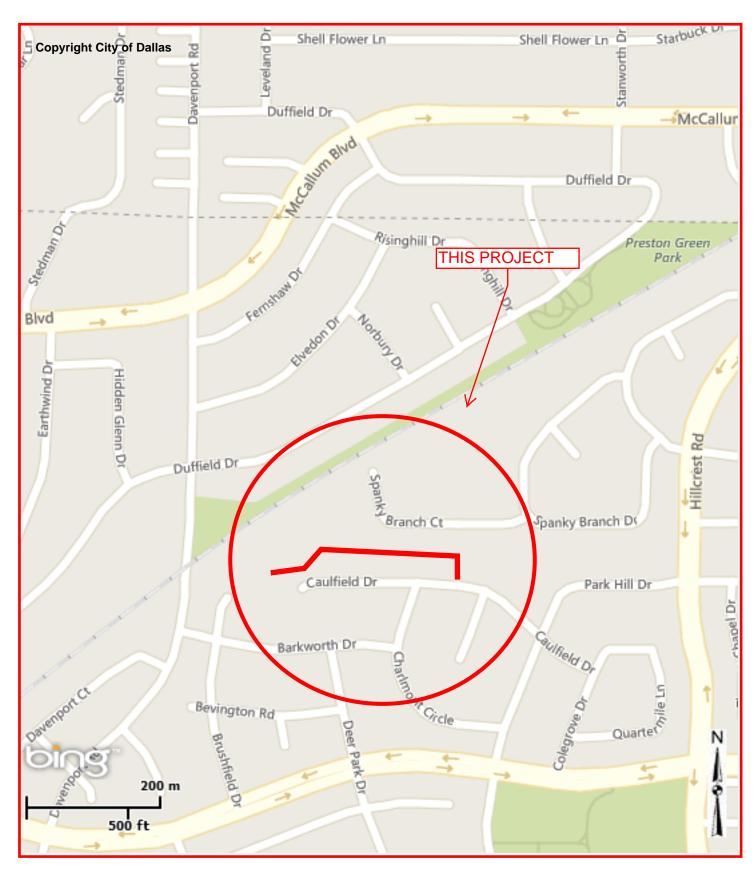
Section 3. That this resolution shall take effect immediately from and after its passage in accordance with the provisions of the Charter of the City of Dallas, and it is accordingly so resolved.

ALLEY RECONSTRUCTION GROUP 12-2037 ALLEY BETWEEN AMBERWOOD ROAD AND WICKERWOOD DRIVE FROM SHADYBANK DRIVE TO SHADYBANK DRIVE

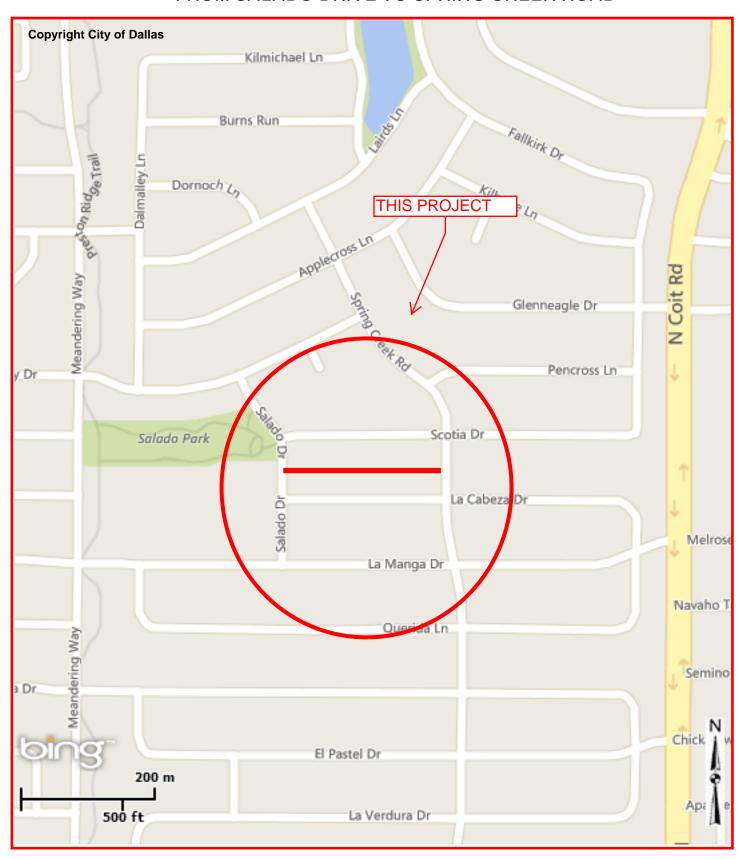


MAPSCO 5U

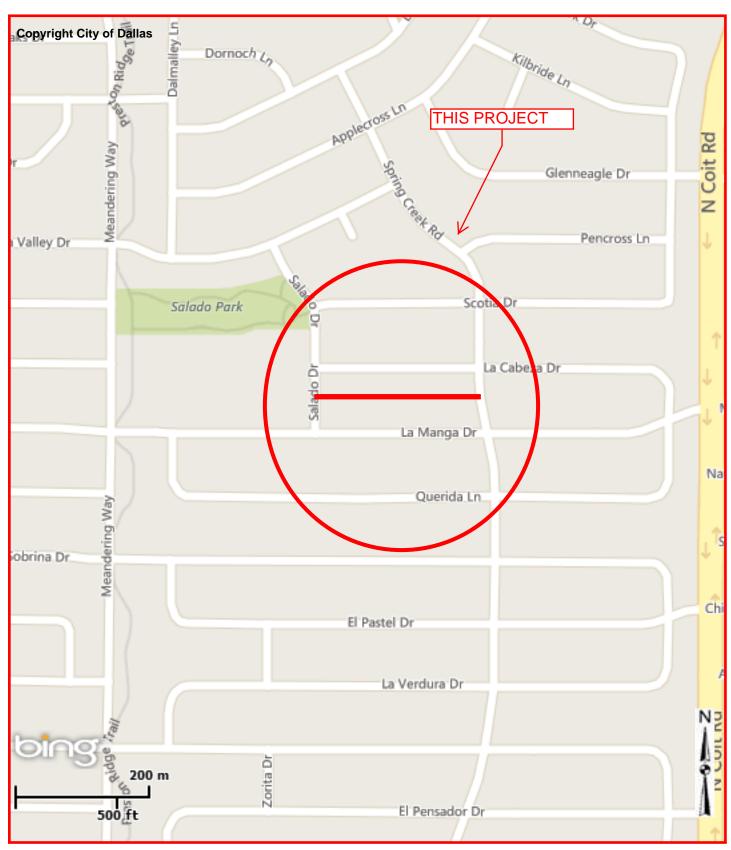
ALLEY RECONSTRUCTION GROUP 12-2037 ALLEY BETWEEN CAULFIELD DRIVE AND SPANKY BRANCH COURT FROM BRUSHFIELD DRIVE TO CAULFIELD DRIVE



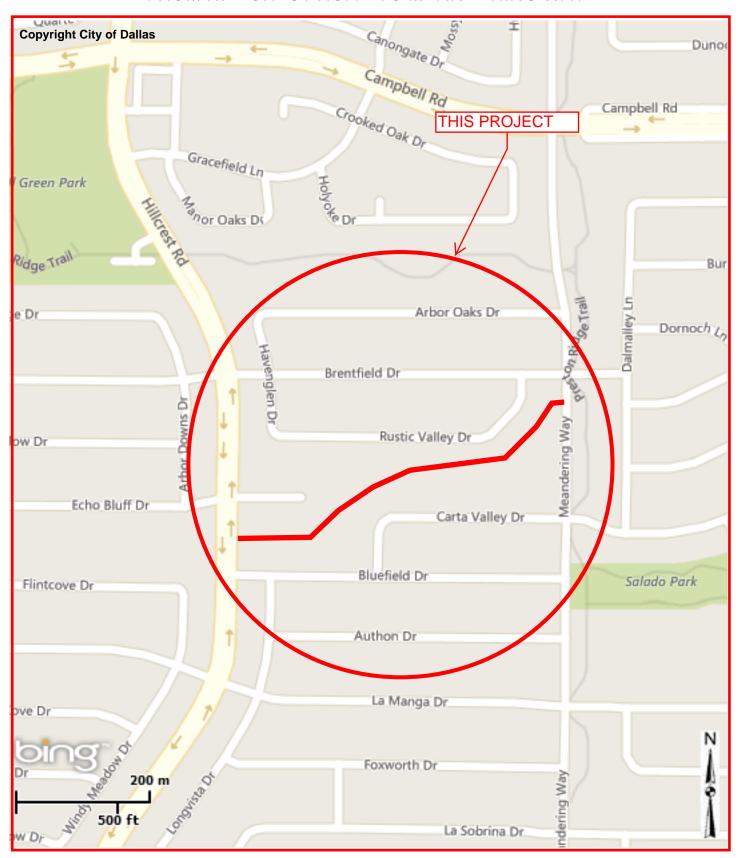
ALLEY RECONSTRUCTION GROUP 12-2037 ALLEY BETWEEN LA CABEZA DRIVE AND SCOTIA DRIVE FROM SALADO DRIVE TO SPRING CREEK ROAD



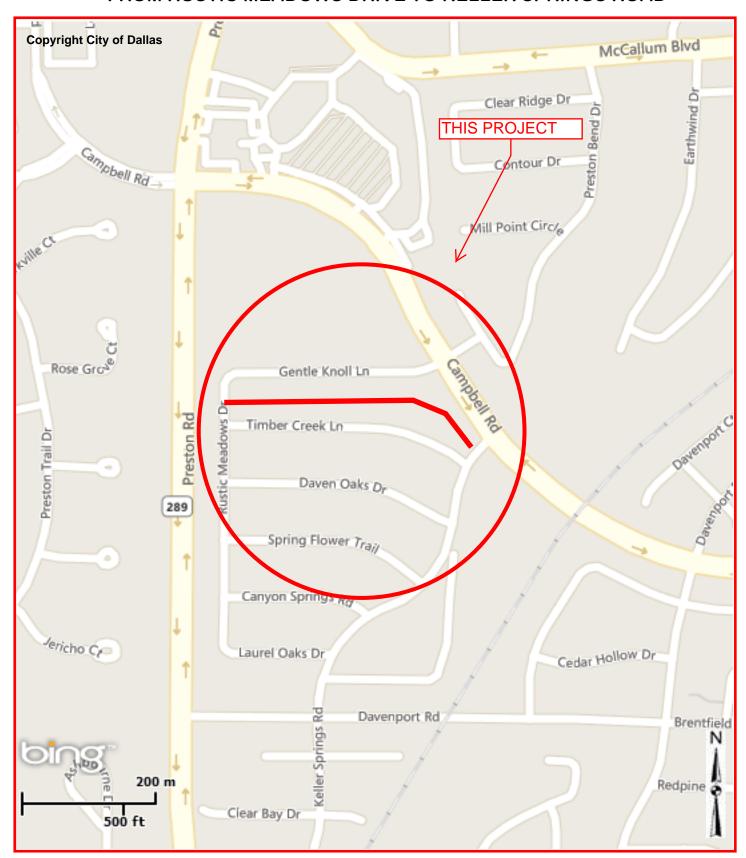
ALLEY RECONSTRUCTION GROUP 12-2037 ALLEY BETWEEN LA MANGA DRIVE AND LA CABEZA DRIVE FROM SALADO DRIVE TO SPRING CREEK ROAD



ALLEY RECONSTRUCTION GROUP 12-2037 ALLEY BETWEEN RUSTIC VALLEY DRIVE AND ECHO BLUFF DRIVE FROM HILLCREST ROAD TO MEANDERING WAY



ALLEY RECONSTRUCTION GROUP 12-2037 ALLEY BETWEEN TIMBER CREEK LANE AND GENTLE KNOLL LANE FROM RUSTIC MEADOWS DRIVE TO KELLER SPRINGS ROAD



MAPSCO 5P

KEY FOCUS AREA: Economic Vibrancy

AGENDA DATE: January 27, 2016

COUNCIL DISTRICT(S): 6, 13

DEPARTMENT: Public Works Department

Water Utilities

CMO: Jill A. Jordan, P.E., 670-5299

Mark McDaniel, 670-3256

MAPSCO: 13V Y 14S W 23D F G L

SUBJECT

Authorize a contract with Ark Contracting Services, LLC, lowest responsible bidder of two, for the reconstruction of alley paving, storm drainage, drive approaches, and wastewater main and adjustment improvements for Alley Reconstruction Groups 12-2041 and 12-2043 (list attached) - Not to exceed \$2,871,476 - Financing: 2012 Bond Funds (\$2,566,981), Water Utilities Capital Improvement Funds (\$290,895) and Water Utilities Capital Construction Funds (\$13,600)

BACKGROUND

Alley Reconstruction Groups 12-2041 and 12-2043 were approved in the 2012 Bond Program. On September 25, 2013, Resolution No. 13-1731 authorized professional services contracts for engineering design services with Bury - DFW, Inc. f/k/a Bury + Partners, Inc. for Alley Reconstruction Group 12-2041 and GarzaBury, LLC for Alley Reconstruction Group 12-2043. This action will authorize a construction contract for the reconstruction of alley paving, storm drainage, drive approaches, and wastewater main and adjustment improvements for Alley Reconstruction Group 12-2041, which consists of the alley between Cedar Bend Drive (12317-12417) and LBJ Freeway from Marsh Lane to Cedar Bend Drive; the alley between Cedarbrush Drive (3809-3951) and Goodfellow Drive (3810-3948) from Cox Lane to Rosser Road; the alley between Coral Gables Drive (3608-3660) and Pallos Verdas Drive (3627-3675) from Pallos Verdas Drive to Coral Gables Drive; the alley between Cromwell Drive (12112-12132) and High Mesa Drive (3403-3416) from High Meadow Drive and High Bluff Drive to High Mesa Drive; the alley between Deep Valley Drive (3920-3890) and Clear Cove Lane (3911-3951) from Rosser Road to Rosser Road; and Alley Reconstruction Group 12-2043, which consists of the alley behind Beauty Lane (10804-11030) from Royal Lane to Townsend Drive; the alley between Catamore Lane (3117-3185) and Flowerdale Lane (3112-3162) from alley between Channel Drive and Dundee Drive to Dundee Drive; and the alley between Chapel Downs Drive (3108-3256)

BACKGROUND (Continued)

and Timberview Road (3111-3253) from Dale Crest Drive to Chapel Downs Drive.

The project includes reconstruction of a 10-foot wide reinforced concrete alley pavement and drive approaches, storm drainage, and wastewater main and adjustment improvements.

Ark Contracting Services, LLC has no completed contractual activities with the City of Dallas within the past three years.

ESTIMATED SCHEDULE OF PROJECT

Began Design January 2014
Completed Design September 2015
Begin Construction February 2016
Complete Construction February 2017

PRIOR ACTION/REVIEW (COUNCIL, BOARDS, COMMISSIONS)

Authorized a professional services contract with Bury - DFW, Inc. f/k/a Bury + Partners, Inc. and GarzaBury, LLC for engineering design services on September 25, 2013, by Resolution No. 13-1731.

Information about this item will be provided to the Transportation and Trinity River Project Committee on January 25, 2016.

FISCAL INFORMATION

2012 Bond Funds - \$2,566,981 Water Utilities Capital Improvement Funds - \$290,895 Water Utilities Capital Construction Funds - \$13,600

Design - PBW	\$ 282,381.50
Design - DWU	\$ 9,195.00
Construction (this action)	

Paving & Drainage - PBW \$2,566,981.00
Wastewater - DWU \$304,495.00

Total Project Cost \$3,163,052.50

FISCAL INFORMATION (Continued)

Council District	<u>Amount</u>		
6 13	\$ 249,220.00 \$2,622,256.00		
Total	\$2,871,476.00		

M/WBE INFORMATION

See attached.

ETHNIC COMPOSITION

Ark Contracting Services, LLC

Hispanic Female	0	Hispanic Male	131
African-American Female	0	African-American Male	0
Other Female	0	Other Male	0
White Female	5	White Male	14

BID INFORMATION

Total

The following bids with quotes were received and opened on October 30, 2015:

^{*}Denotes successful bidder(s)

<u>BIDDERS</u>		BID AMOUNT
*Ark Contracting Se 420 S. Dick Price Kennedale, Texas	Road	\$2,871,476.00
RBR Infrastructure	& Road, LLC	\$2,999,512.00
Original estimate:	PBW - \$1,778,157.00 WTR - <u>\$ 148,717.00</u>	

\$1,926,874.00

OWNER

Ark Contracting Services, LLC

Steven C. Bowman, President

<u>MAPS</u>

Attached.

Alley Reconstruction Groups 12-2041 and 12-2043

Alley Reconstruction Group 12-2041	Council <u>District</u>
Alley between Cedar Bend Drive (12317-12417) and LBJ Freeway from Marsh Lane to Cedar Bend Drive	13
Alley between Cedarbrush Drive (3809-3951) and Goodfellow Drive (3810-3948) from Cox Lane to Rosser Road	13
Alley between Coral Gables Drive (3608-3660) and Pallos Verdas Drive (3627-3675) from Pallos Verdas Drive to Coral Gables Drive	13
Alley between Cromwell Drive (12112-12132) and High Mesa Drive (3403-3416) from High Meadow Drive and High Bluff Drive to High Mesa Drive	6
Alley between Deep Valley Drive (3920-3890) and Clear Cove Lane (3911-3951) from Rosser Road to Rosser Road	13
Alley Reconstruction Group 12-2043	
Alley behind Beauty Lane (10804-11030) from Royal Lane to Townsend Drive	13
Alley between Catamore Lane (3117-3185) and Flowerdale Lane (3112-3162) from alley between Channel Drive and Dundee Drive to Dundee Drive	13
Alley between Chapel Downs Drive (3108-3256) and Timberview Road (3111-3253) from Dale Crest Drive to Chapel Downs Drive	13

BUSINESS INCLUSION AND DEVELOPMENT PLAN SUMMARY

PROJECT: Authorize a contract with Ark Contracting Services, LLC, lowest responsible bidder of two, for the reconstruction of alley paving, storm drainage, drive approaches, and wastewater main and adjustment improvements for Alley Reconstruction Groups 12-2041 and 12-2043 (list attached) - Not to exceed \$2,871,476 - Financing: 2012 Bond Funds (\$2,566,981), Water Utilities Capital Improvement Funds (\$290,895) and Water Utilities Capital Construction Funds (\$13,600)

Ark Contracting Services, LLC is a non-local, non-minority firm, has signed the "Business Inclusion & Development" documentation, and proposes to use the following sub-contractors.

PROJECT CATEGORY: Construction

LOCAL/NON-LOCAL CONTRACT SUMMARY

	<u>Amount</u>	<u>Percent</u>
Total local contracts	\$699,200.00	24.35%
Total non-local contracts	\$2,172,276.00	75.65%
TOTAL CONTRACT	\$2,871,476.00	100.00%

LOCAL/NON-LOCAL M/WBE PARTICIPATION

Local Contractors / Sub-Contractors

Local	<u>Certification</u>	<u>Amount</u>	Percent
J & A Trucking	HMMB64410N0317	\$122,000.00	17.45%
LKT & Associates	WFDB26473Y1016	\$34,200.00	4.89%
Magnum Manhole & Underground	WFDB64723Y0416	\$5,000.00	0.72%
Total Minority - Local		\$161,200.00	23.05%

Non-Local Contractors / Sub-Contractors

Non-local	<u>Certification</u>	<u>Amount</u>	<u>Percent</u>
Viking Fence Co.	HMMB31501N0617	\$88,600.00	4.08%
Cowtown Redi Mix	WFWB06682Y0916	\$473,000.00	21.77%
ANA Consultants, LLC	WFDB57431Y0516	\$12,000.00	0.55%
Total Minority - Non-local		\$573,600.00	26.41%

TOTAL M/WBE CONTRACT PARTICIPATION

	<u>Local</u>	<u>Percent</u>	Local & Non-Local	<u>Percent</u>
African American	\$0.00	0.00%	\$0.00	0.00%
Hispanic American	\$122,000.00	17.45%	\$210,600.00	7.33%
Asian American	\$0.00	0.00%	\$0.00	0.00%
Native American	\$0.00	0.00%	\$0.00	0.00%
WBE	\$39,200.00	5.61%	\$524,200.00	18.26%
Total	\$161,200.00	23.05%	\$734,800.00	25.59%

January 27, 2016

WHEREAS, on September 25, 2013, Resolution No. 13-1731 authorized professional services contracts for engineering design services with Bury - DFW, Inc. f/k/a Bury + Partners, Inc. for Alley Reconstruction Group 12-2041 and GarzaBury, LLC for Alley Reconstruction Group 12-2043; and,

WHEREAS, bids were received on October 30, 2015, for the reconstruction of alley paving, storm drainage, drive approaches, and wastewater main and adjustment improvements for Alley Reconstruction Groups 12-2041 and 12-2043, as follows:

BIDDERS BID AMOUNT

Ark Contracting Services, LLC \$2,871,476.00 RBR Infrastructure & Road, LLC \$2,999,512.00

Now, Therefore,

BE IT RESOLVED BY THE CITY COUNCIL OF THE CITY OF DALLAS:

Section 1. That the City Manager is hereby authorized to enter into a contract with Ark Contracting Services, LLC for the reconstruction of alley paving, storm drainage, drive approaches, and wastewater main and adjustment improvements for Alley Reconstruction Groups 12-2041 and 12-2043 in an amount not to exceed \$2,871,476.00, this being the lowest responsible bid received as indicated by the tabulation of bids, after it has been approved as to form by the City Attorney.

Section 2. That the Chief Financial Officer is hereby authorized to disburse funds in accordance with the terms and conditions of the contract from:

Street and Transportation Improvements Fund Fund 2U22, Department PBW, Unit S229, Act. AREC Obj. 4510, Program #PB12S229, CT PBW12S220D1 Vendor #VS0000017816, in amount not to exceed

\$ 150,131.00

Street and Transportation Improvements Fund Fund 3U22, Department PBW, Unit S229, Act. AREC Obj. 4510, Program #PB12S229, CT PBW12S220D1 Vendor #VS0000017816, in amount not to exceed

\$ 153,955.00

January 27, 2016

Street and Transportation Improvements Fund Fund 3U22, Department PBW, Unit S230, Act. AREC Obj. 4510, Program #PB12S230, CT PBW12S220D1 Vendor #VS0000017816, in amount not to exceed	\$	291,164.00
Street and Transportation Improvements Fund Fund 2U22, Department PBW, Unit S240, Act. AREC Obj. 4510, Program #PB12S240, CT PBW12S220D1 Vendor #VS0000017816, in amount not to exceed	\$	159,179.00
Street and Transportation Improvements Fund Fund 3U22, Department PBW, Unit S240, Act. AREC Obj. 4510, Program #PB12S240, CT PBW12S220D1 Vendor #VS0000017816, in amount not to exceed	\$	156,395.00
Street and Transportation Improvements Fund Fund 3U22, Department PBW, Unit S243, Act. AREC Obj. 4510, Program #PB12S243, CT PBW12S220D1 Vendor #VS0000017816, in amount not to exceed	\$	160,915.00
Street and Transportation Improvements Fund Fund 2U22, Department PBW, Unit S245, Act. AREC Obj. 4510, Program #PB12S245, CT PBW12S220D1 Vendor #VS0000017816, in amount not to exceed	\$	207,660.00
Street and Transportation Improvements Fund Fund 3U22, Department PBW, Unit S245, Act. AREC Obj. 4510, Program #PB12S245, CT PBW12S220D1 Vendor #VS0000017816, in amount not to exceed	\$	270,895.00
Street and Transportation Improvements Fund Fund 3U22, Department PBW, Unit S220, Act. AREC Obj. 4510, Program #PB12S220, CT PBW12S220D1 Vendor #VS0000017816, in amount not to exceed	9	341,358.00
Street and Transportation Improvements Fund Fund 2U22, Department PBW, Unit S227, Act. AREC Obj. 4510, Program #PB12S227, CT PBW12S220D1 Vendor #VS0000017816, in amount not to exceed	\$	101,333.00

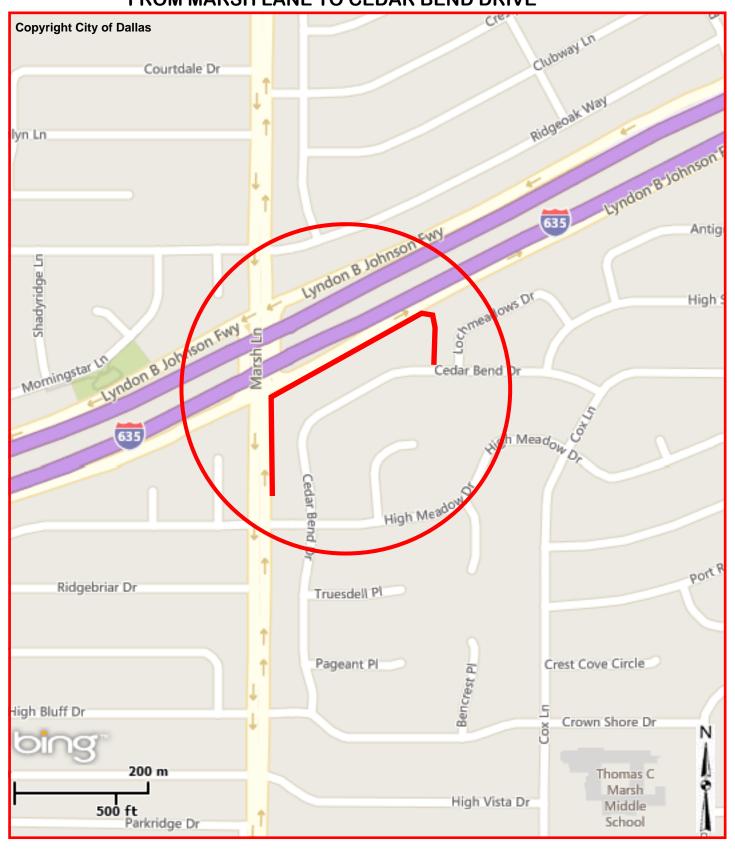
<u>January</u>	27,	2016	
-			

Street and Transportation Improvements Fund Fund 3U22, Department PBW, Unit S227, Act. AREC Obj. 4510, Program #PB12S227, CT PBW12S220D1 Vendor #VS0000017816, in amount not to exceed	\$ 166,203.00
Street and Transportation Improvements Fund Fund 2U22, Department PBW, Unit S231, Act. AREC Obj. 4510, Program #PB12S231, CT PBW12S220D1 Vendor #VS0000017816, in amount not to exceed	\$ 111,143.00
Street and Transportation Improvements Fund Fund 3U22, Department PBW, Unit S231, Act. AREC Obj. 4510, Program #PB12S231, CT PBW12S220D1 Vendor #VS0000017816, in amount not to exceed	\$ 296,650.00
Wastewater Capital Improvement Fund Fund 2116, Department DWU, Unit PS42 Obj. 4560, Program #716034, CT PBW716034CP Vendor #VS0000017816, in amount not to exceed	\$ 290,895.00
Wastewater Construction Fund Fund 0103, Department DWU, Unit CS42 Obj. 3222, Program #716034X, CT PBW716034EN Vendor #VS0000017816, in amount not to exceed	\$ 13,600.00
Total amount not to exceed	\$2,871,476.00

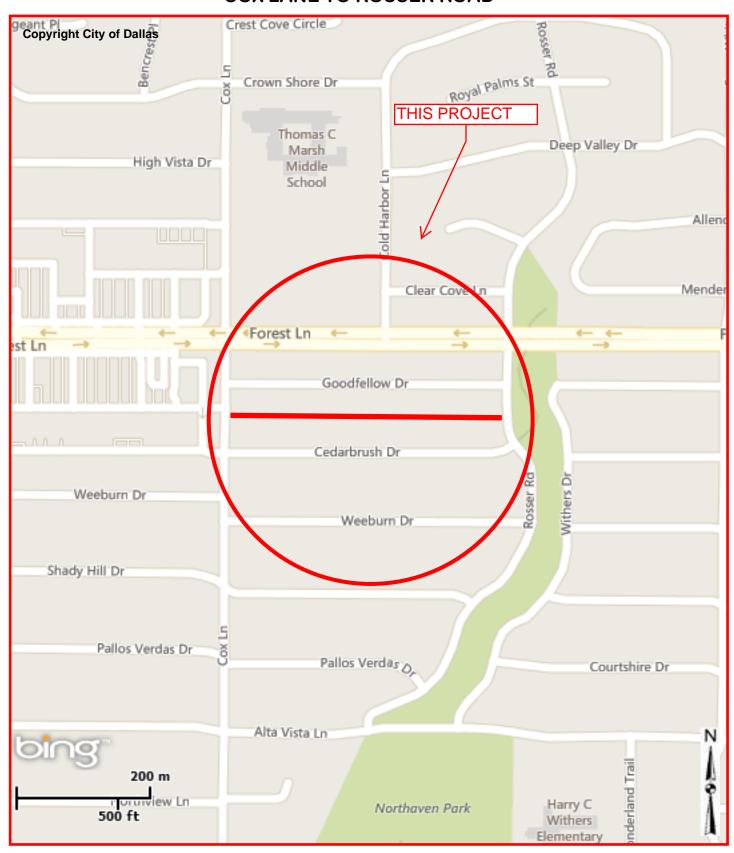
Section 3. That this resolution shall take effect immediately from and after its passage in accordance with the provisions of the Charter of the City of Dallas, and it is accordingly so resolved.

ALLEY RECONSTRUCTION GROUP 12-2041

ALLEY BETWEEN CEDAR BEND DRIVE AND LBJ FREEWAY FROM MARSH LANE TO CEDAR BEND DRIVE

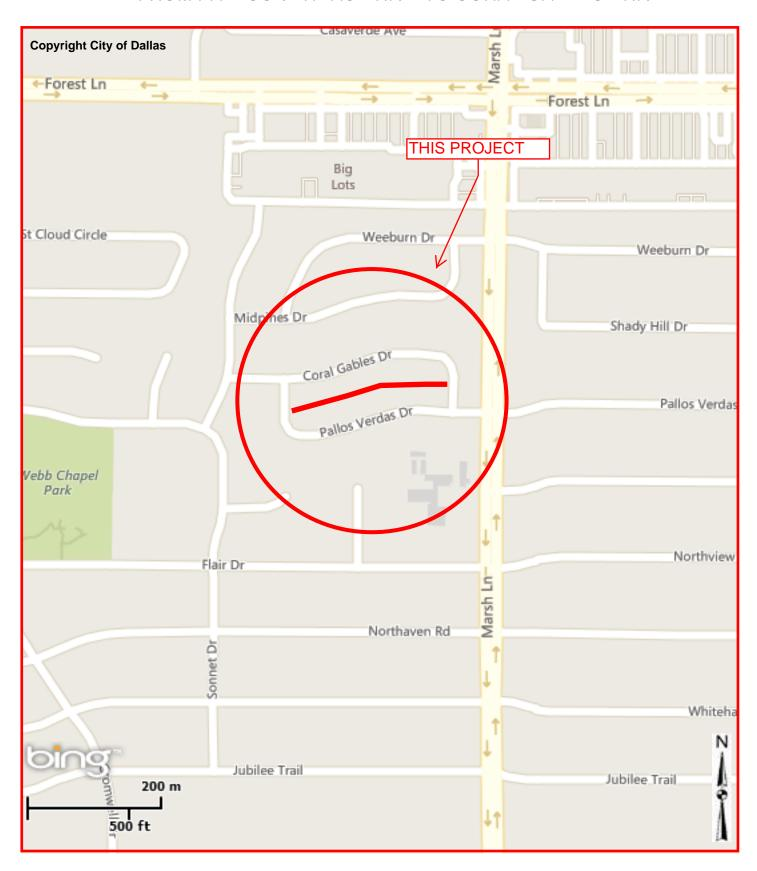


ALLEY RECONSTRUCTION GROUP 12-2041 ALLEY BETWEEN CEDARBRUSH DRIVE AND GOODFELLOW DRIVE FROM COX LANE TO ROSSER ROAD



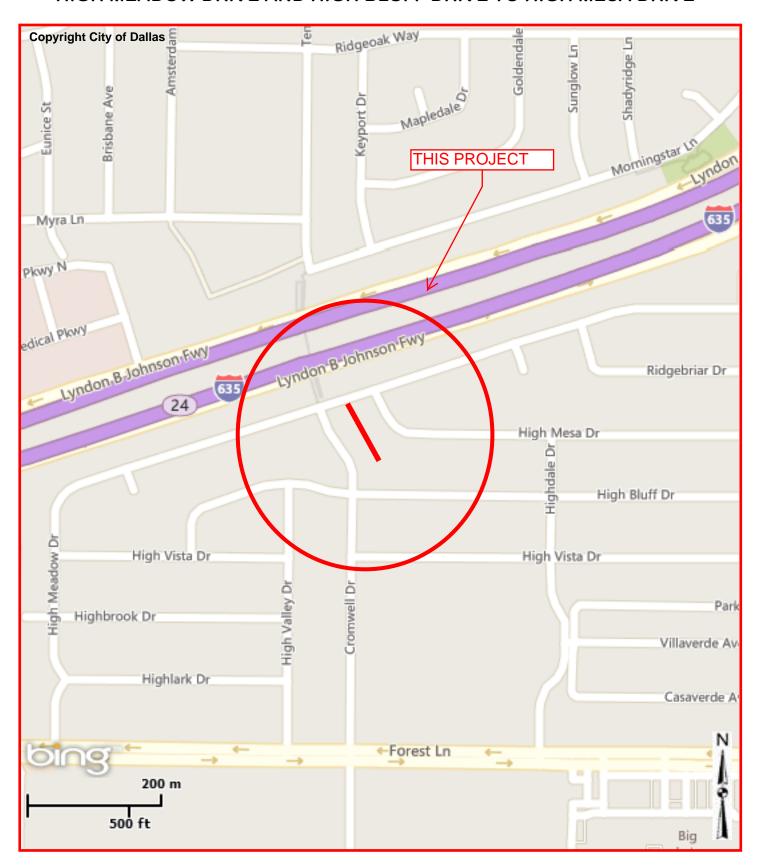
ALLEY RECONSTRUCTION GROUP 12-2041

ALLEY BETWEEN CORAL GABLES DRIVE AND PALLOS VERDAS DRIVE FROM PALLOS VERDAS DRIVE TO CORAL GABLES DRIVE

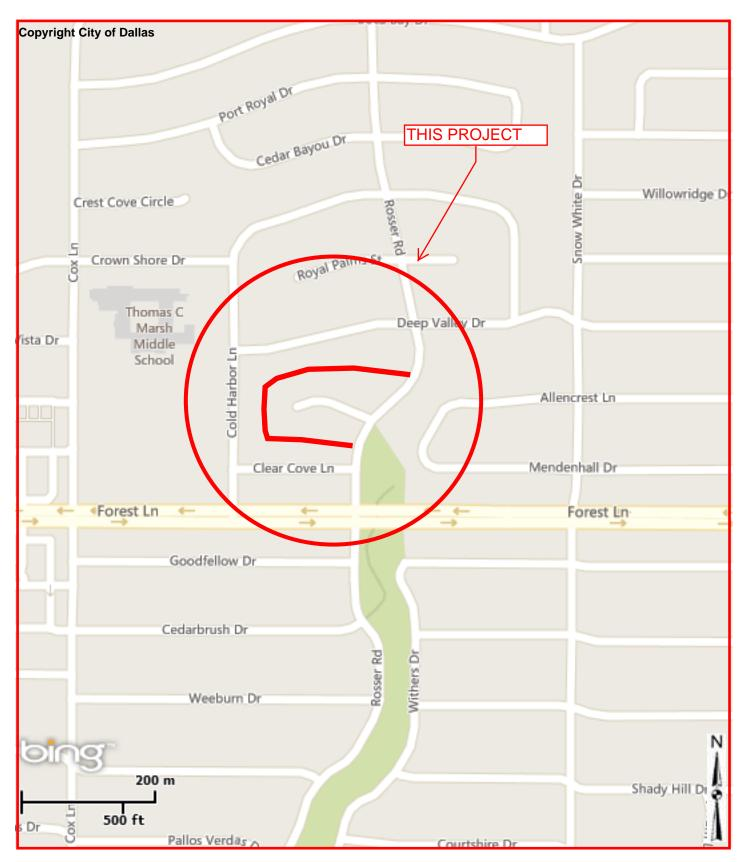


ALLEY RECONSTRUCTION GROUP 12-2041

ALLEY BETWEEN CROMWELL DRIVE AND HIGH MESA DRIVE FROM HIGH MEADOW DRIVE AND HIGH BLUFF DRIVE TO HIGH MESA DRIVE



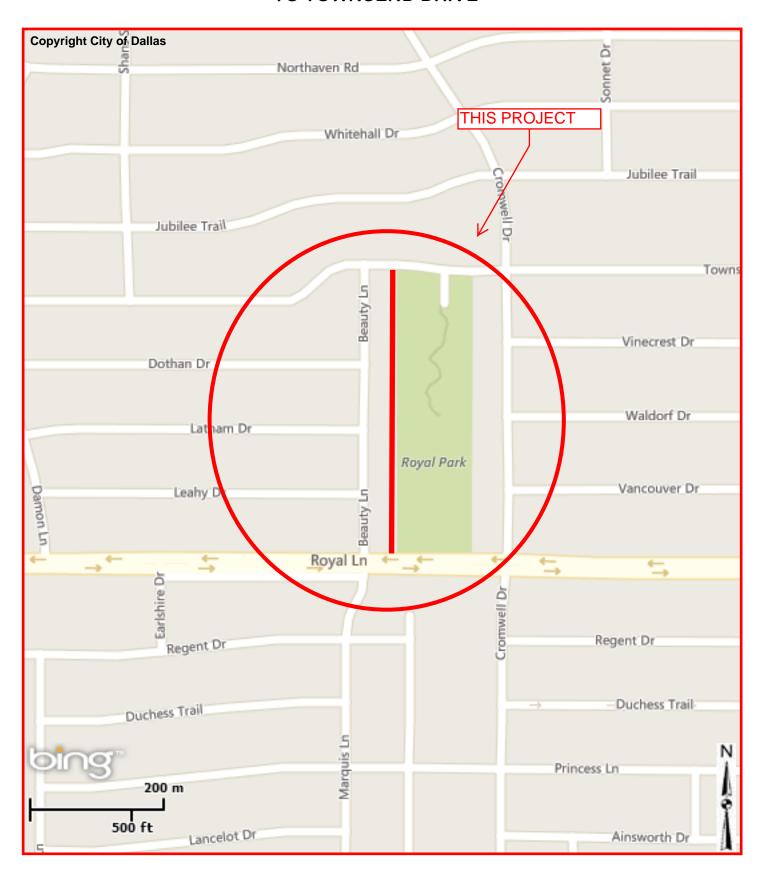
ALLEY RECONSTRUCTION GROUP 12-2041 ALLEY BETWEEN DEEP VALLEY DRIVE AND CLEAR COVE LANE FROM ROSSER ROAD TO ROSSER ROAD



MAPSCO 14W

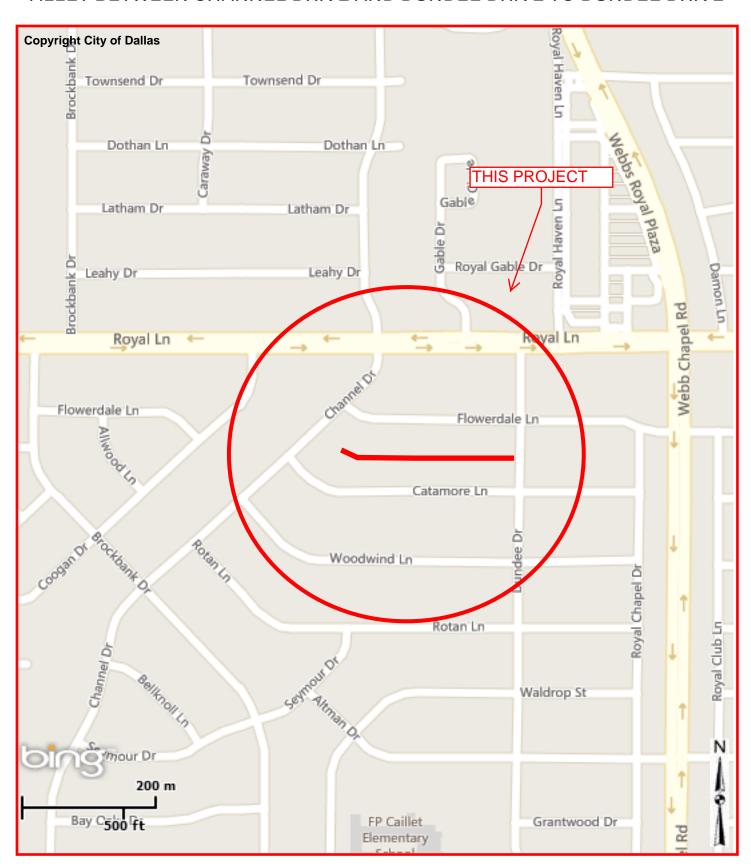
ALLEY RECONSTRUCTION GROUP 12-2043

ALLEY BEHIND BEAUTY LANE FROM ROYAL LANE TO TOWNSEND DRIVE



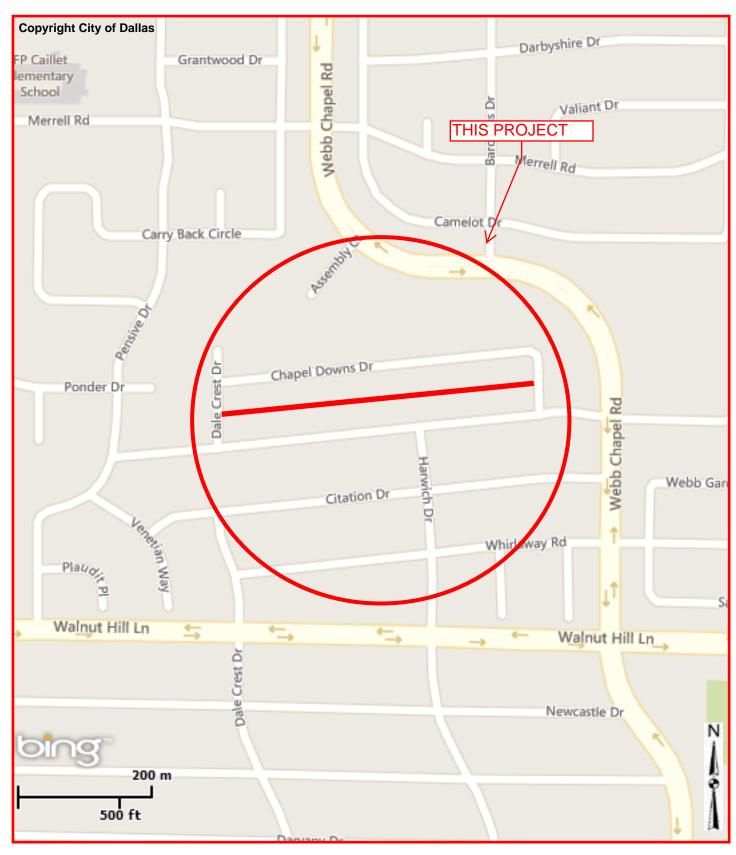
ALLEY RECONSTRUCTION GROUP 12-2043

ALLEY BETWEEN CATAMORE LANE AND FLOWERDALE LANE FROM ALLEY BETWEEN CHANNEL DRIVE AND DUNDEE DRIVE TO DUNDEE DRIVE



ALLEY RECONSTRUCTION GROUP 12-2043

ALLEY BETWEEN CHAPEL DOWNS DRIVE AND TIMBERVIEW ROAD FROM DALE CREST DRIVE TO CHAPEL DOWNS DRIVE



AGENDA DATE: January 27, 2016

COUNCIL DISTRICT(S): All

DEPARTMENT: Public Works Department

Water Utilities

CMO: Jill A. Jordan, P.E., 670-5299

Mark McDaniel, 670-3256

MAPSCO: Various

SUBJECT

Authorize a twenty-four month sidewalk and barrier free ramp installation paving services contract at various locations throughout the city - Vescorp Construction, LLC dba Chavez Concrete Cutting, lowest responsible bidder of four - Not to exceed \$3,501,400 - Financing: Capital Assessment Funds (\$350,999), 2003 Bond Funds (\$276,687), 2006 Bond Funds (\$2,355,922), 2012 Bond Funds (\$442,917) and Water Utilities Capital Construction Funds (\$74,875)

BACKGROUND

This action will authorize a twenty-four month sidewalk and barrier free ramp installation paving services contract for the sidewalk replacement and barrier free ramp program. The installation of barrier free ramps throughout the city is required in order to be in compliance with the Americans with Disabilities Act (ADA). This contract will also include water and wastewater adjustments. This is a citizen-driven program based on demand. Work orders are created as citizens pay to get their sidewalk replaced.

ESTIMATED SCHEDULE OF PROJECT

Begin Construction March 2016 Complete Construction March 2018

PRIOR ACTION/REVIEW (COUNCIL, BOARDS, COMMISSIONS)

Information about this item will be provided to the Transportation and Trinity River Project Committee on January 25, 2016.

FISCAL INFORMATION

Capital Assessment Funds - \$350,999.00 2003 Bond Funds - \$276,687.00 2006 Bond Funds - \$2,355,922.00 2012 Bond Funds - \$442,917.00 Water Utilities Capital Construction Funds - \$74,875.00

M/WBE INFORMATION

See attached.

ETHNIC COMPOSITION

Vescorp Construction, LLC dba Chavez Concrete Cutting

Hispanic Female	4	Hispanic Male	33
African-American Female	0	African-American Male	0
Other Female	0	Other Male	0
White Female	0	White Male	0

BID INFORMATION

The following bids with quotes were received and opened on November 6, 2015.

^{*}Denotes successful bidder

<u>BIDDERS</u>	BID AMOUNT
*Vescorp Construction, LLC dba Chavez Concrete Cutting 4422 S. Peachtree Road Balch Springs, TX 75180	\$3,501,400.00
Omega Contracting, Inc. RBR Infrastructure Road NPL Construction Co.	\$4,253,708.97 \$4,984,600.00 \$5,340,000.00

<u>OWNER</u>

Vescorp Construction, LLC dba Chavez Concrete Cutting

Hugo Chavez, President

MAP

Attached.

January 27, 2016

WHEREAS, bids were received on November 6, 2015, for sidewalk and barrier free ramp installation paving services contract, water and wastewater adjustments at various locations throughout the city:

<u>BIDDERS</u>	BID AMOUNT
Vescorp Construction, LLC dba Chavez Concrete Cutting	\$3,501,400.00
Omega Contracting, Inc.	\$4,253,708.97
RBR Infrastructure Road	\$4,984,600.00
NPL Construction Co.	\$5,340,000.00

WHEREAS, the bid submitted by Vescorp Construction, LLC dba Chavez Concrete Cutting, in the amount of \$3,501,400.00 is the lowest and best of all bids received.

Now, Therefore,

BE IT RESOLVED BY THE CITY COUNCIL OF THE CITY OF DALLAS:

Section 1. That the City Manager is hereby authorized to execute a twenty-four month contract with Vescorp Construction, LLC dba Chavez Concrete Cutting for sidewalk and barrier free ramp installation paving services contract, water and wastewater adjustments, in an amount not to exceed \$3,501,400.00, this being the lowest responsive bid received as indicated by the tabulation of bids, after it has been approved as to form by the City Attorney.

Section 2. That the Chief Financial Officer is hereby authorized to disburse funds in accordance with the terms and conditions of the contract from:

Capital Assessment Fund Fund L098, Department PBW, Unit Various, Act. SIDI, Obj. 4510, Vendor # VS89922 in an amount not to exceed

\$350,999.00

Street and Transportation Improvements Fund Fund 4R22,5R22,6R22, Department PBW, Unit Various, Act. SIDI, Obj. 4510, Vendor # VS89922 in an amount not to exceed

\$276,687.00

Street and Transportation Improvements Fund Fund 2T22, 4T22,7T22, Department PBW, Unit Various, Act. SIDI, Obj. 4510, Vendor # VS89922 in an amount not to exceed

\$2,355,922.00

January 27, 2016

Street and Transportation Improvements Fund Fund 1U22,2U22, Department PBW, Unit Various, Act. SIDI, Obj. 4510, Vendor # VS89922 in an amount not to exceed

\$442,917.00

Water Construction Fund Fund 0102, Department DWU, Unit CW42, Obj. 3221, Program# 7A1311X, Vendor #VS89922 in an amount not to exceed

\$70,375.00

Wastewater Construction Fund Fund 0103, Department DWU, Unit CS42, Obj. 3222, Program# 7A1310X, Vendor #VS89922 in an amount not to exceed

\$4,500.00

Total in an amount not to exceed

\$3,501,400.00

Section 3. That this resolution shall take effect immediately from and after its passage in accordance with the provisions of the Charter of the City of Dallas, and it is accordingly so resolved.

BUSINESS INCLUSION AND DEVELOPMENT PLAN SUMMARY

PROJECT: Authorize a twenty-four month sidewalk and barrier free ramp installation paving services contract at various locations throughout the city - Vescorp Construction, LLC dba Chavez Concrete Cutting, lowest responsible bidder of four - Not to exceed \$3,501,400 - Financing: Capital Assessment Funds (\$350,999), 2003 Bond Funds (\$276,687), 2006 Bond Funds (\$2,355,922), 2012 Bond Funds (\$442,917) and Water Utilities Capital Construction Funds (\$74,875)

Vescorp Construction, LLC dba Chavez Concrete Cutting is a local, minority firm, has signed the "Business Inclusion & Development" documentation, and proposes to use the following sub-contractors.

PROJECT CATEGORY: Construction

LOCAL/NON-LOCAL CONTRACT SUMMARY

	<u>Amount</u>	<u>Percent</u>
Total local contracts	\$3,501,400.00	100.00%
Total non-local contracts	\$0.00	0.00%
TOTAL CONTRACT	\$3,501,400.00	100.00%

LOCAL/NON-LOCAL M/WBE PARTICIPATION

Local Contractors / Sub-Contractors

Local	<u>Certification</u>	<u>Amount</u>	<u>Percent</u>
Vescorp Construction Thousand Mile South Construction Inc	HMDB63992Y0116 HMMB64788Y0417	\$2,626,050.00 \$875,350.00	75.00% 25.00%
Total Minority - Local		\$3,501,400.00	100.00%

Non-Local Contractors / Sub-Contractors


None

TOTAL M/WBE CONTRACT PARTICIPATION

	<u>Local</u>	<u>Percent</u>	Local & Non-Local	<u>Percent</u>
African American	\$0.00	0.00%	\$0.00	0.00%
Hispanic American	\$3,501,400.00	100.00%	\$3,501,400.00	100.00%
Asian American	\$0.00	0.00%	\$0.00	0.00%
Native American	\$0.00	0.00%	\$0.00	0.00%
WBE	\$0.00	0.00%	\$0.00	0.00%
Total	\$3,501,400.00	100.00%	\$3,501,400.00	100.00%

PAVING SERVICES CONTRACT

Infrastructure at Various Locations



AGENDA DATE: January 27, 2016

COUNCIL DISTRICT(S): 3

DEPARTMENT: Public Works Department

Office of Economic Development

CMO: Jill A. Jordan, P.E., 670-5299

Ryan S. Evans, 671-9837

MAPSCO: 43T X

SUBJECT

Authorize an increase in the contract with North Texas Contracting, Inc. for the removal of unsuitable subgrade material discovered during excavation and replacing the void with select fill material, pavement marking modifications and to provide necessary slope stabilization measures to prevent erosion along the Colorado Boulevard extension from Interstate Highway 30 eastbound service road to Westmoreland Road - Not to exceed \$218,406, from \$4,219,951 to \$4,438,357 - Financing: 2012 Bond Funds

BACKGROUND

On June 25, 2014, Resolution No. 14-1018 authorized a contract with North Texas Contracting, Inc. for the construction of utilities, roadway and streetscape improvements for the Colorado Boulevard Extension from IH30 eastbound service road to approximately 1900 feet south, as well as construction of water line from 1900 feet south of IH30 to Westmoreland Road. This action will authorize an increase in the contract with North Texas Contracting, Inc. for the removal of unsuitable subgrade material discovered during excavation and replacing the void with select fill material, pavement marking modifications and to provide necessary slope stabilization measures to prevent erosion along the Colorado Boulevard extension from Interstate Highway 30 eastbound service road to Westmoreland Road.

BACKGROUND (Continued)

During construction, isolated pockets of contaminated soil were encountered and had to be disposed of properly. The resulting voids created by the removal of the contaminated soil were filled with approximately 1,016 cubic yard of fill material suitable for a roadway subgrade. Additionally, approximately 1,440 tons of rocks and boulders not suitable for subgrade material were hauled off. In order to stabilize steep slope areas in the parkway and prevent erosion during rain events, it was also necessary to provide 24,600 square yards of erosion control blankets. In order to minimize future maintenance, pavement marking modifications that entailed replacing the originally proposed thermo lane markings with an adhesive tape product were incorporated into the construction project in areas where the roadway consisted of brick pavers.

ESTIMATED SCHEDULE OF PROJECT

Began Design March 2013
Completed Design April 2014
Began Construction July 2014
Complete Construction July 2016

PRIOR ACTION/REVIEW (COUNCIL, BOARDS, COMMISSIONS)

Authorized a Chapter 380 economic development grant agreement with SLF III - THE CANYON TIF, LP to support the proposed Canyon Development on March 27, 2013, by Resolution No. 13-0551.

Authorized a construction contract with North Texas Contracting, Inc. on June 25, 2014, by Resolution No. 14-1018.

Authorized Change Order No. 1 to the construction contract with North Texas Contracting, Inc. on January 28, 2015, by Resolution No. 15-0173.

Information about this item will be provided to the Transportation and Trinity River Project Committee on January 11, 2016.

FISCAL INFORMATION

2012 Bond Funds - \$218,406.00

Design (SLF III) \$ 327,140.00

Construction

Paving & Drainage - PBW \$3,713,015.70 Change Order No. 1 \$ 506,934.50 Change Order No. 2 (this action) \$ 218,406.00

Total Project Cost \$4,765,496.20

M/WBE INFORMATION

See attached.

ETHNIC COMPOSITION

North Texas Contracting, Inc.

Hispanic Female	3	Hispanic Male	311
African-American Female	0	African-American Male	2
Other Female	0	Other Male	0
White Female	3	White Male	46

OWNER

North Texas Contracting, Inc.

Zach Fusilier, Vice President

MAP

Attached.

BUSINESS INCLUSION AND DEVELOPMENT PLAN SUMMARY

PROJECT: Authorize an increase in the contract with North Texas Contracting, Inc. for the removal of unsuitable subgrade material discovered during excavation and replacing the void with select fill material, pavement marking modifications and to provide necessary slope stabilization measures to prevent erosion along the Colorado Boulevard extension from Interstate Highway 30 eastbound service road to Westmoreland Road - Not to exceed \$218,406, from \$4,219,951 to \$4,438,357 - Financing: 2012 Bond Funds

North Texas Contracting, Inc. is a non-local, non-minority firm, has signed the "Business Inclusion & Development" documentation, and proposes to use the following sub-contractors.

PROJECT CATEGORY: Construction

LOCAL/NON-LOCAL CONTRACT SUMMARY - THIS ACTION ONLY

	<u>Amount</u>	<u>Percent</u>
Local contracts	\$0.00	0.00%
Non-local contracts	\$218,406.00	100.00%
TOTAL THIS ACTION	\$218,406.00	100.00%

LOCAL/NON-LOCAL M/WBE PARTICIPATION THIS ACTION

Local Contractors / Sub-Contractors

None

Non-Local Contractors / Sub-Contractors

Non-local	Certification	<u>Amount</u>	Percent
Brenda Price Trucking	WFDB22413Y0516	\$15,260.00	6.99%
Total Minority - Non-local		\$15,260,00	6.99%

TOTAL M/WBE PARTICIPATION

	This Action		Participation	n to Date
	<u>Amount</u>	<u>Percent</u>	<u>Amount</u>	<u>Percent</u>
African American	\$0.00	0.00%	\$0.00	0.00%
Hispanic American	\$0.00	0.00%	\$397,302.00	8.95%
Asian American	\$0.00	0.00%	\$0.00	0.00%
Native American	\$0.00	0.00%	\$0.00	0.00%
WBE	\$15,260.00	6.99%	\$687,844.50	15.50%
Total	\$15.260.00	6.99%	\$1.085.146.50	24.45%

WHEREAS, on March 27, 2013, Resolution No. 13-0551 authorized the City to enter into a Chapter 380 economic development grant agreement with SLF III - THE CANYON TIF, LP to reimburse the developer for the design and engineering costs for public infrastructure in the amount of \$327,140.00; and,

WHEREAS, on June 25, 2014, Resolution No. 14-1018 authorized a construction contract with North Texas Contracting, Inc. for the construction of utilities, roadway and streetscape improvements for the Colorado Boulevard Extension Project in the amount of \$3,713,015.70; and,

WHEREAS, on January 28, 2015, Resolution No. 15-0173 authorized Change Order No. 1 to the contract with North Texas Contracting, Inc. for construction of utilities, roadway and streetscape improvements for the Colorado Boulevard Extension from Interstate Highway 30 eastbound service road to Westmoreland Road to add new pay items and increase the quantity of some of the existing pay items related to grading, earthwork, drainage and utility infrastructure necessary to complete the project in the amount of \$506,934.50, increasing the contract from \$3,713,015.70 to \$4,219,950.20.

WHEREAS, it is now necessary to authorize Change Order No. 2 to the contract with North Texas Contracting, Inc. for the removal of unsuitable subgrade material discovered during excavation and replacing the void with select fill material, pavement marking modifications and to provide necessary slope stabilization measures to prevent erosion along the Colorado Boulevard extension from Interstate Highway 30 eastbound service road to Westmoreland Road in the amount of \$218,406.00, increasing the contract from \$4,219,950.20 to \$4,438,356.20.

Now, Therefore,

BE IT RESOLVED BY THE CITY COUNCIL OF THE CITY OF DALLAS:

Section 1. That the City Manager is hereby authorized to execute Change Order No. 2 to the contract with North Texas Contracting, Inc. for the removal of unsuitable subgrade material discovered during excavation and replacing the void with select fill material, pavement marking modifications and to provide necessary slope stabilization measures to prevent erosion along the Colorado Boulevard extension from Interstate Highway 30 eastbound service road to Westmoreland Road in the amount of \$218,406.00, increasing the contract from \$4,219,950.20 to \$4,438,356.20, after it has been approved as to form by the City Attorney.

January 27, 2016

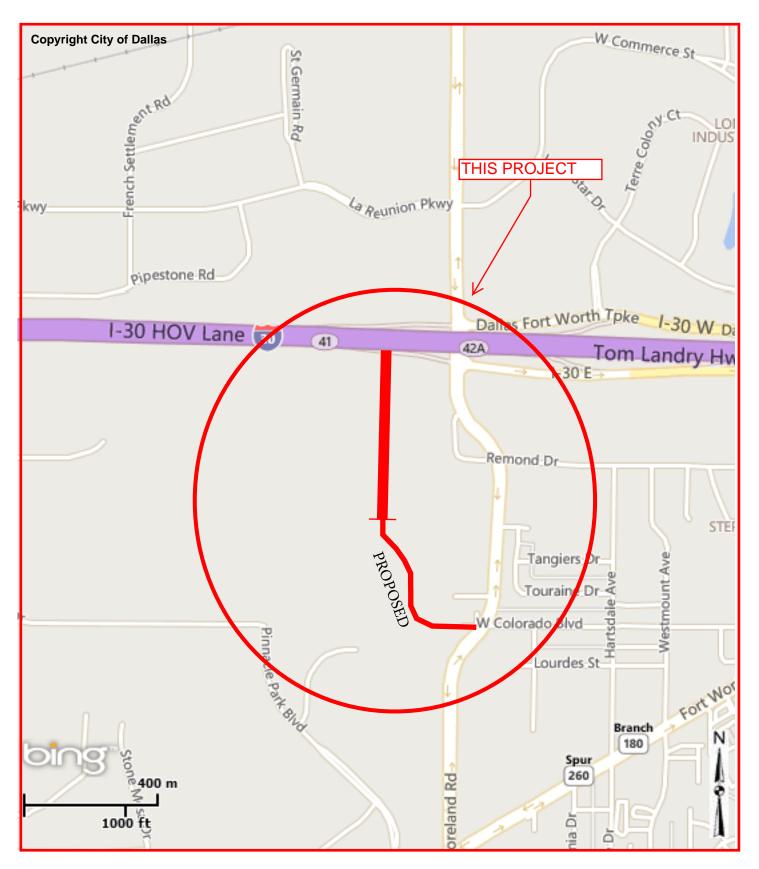
Section 2. That the City Controller is hereby authorized to disburse funds in accordance with the terms and conditions of the contract from:

Economic & S. Area of City Transit-Oriented Development Fund Fund 2U52, Department ECO, Unit P889, Act. ECNR Obj. 4599, Program #ECO12P889, CT ECOP889H272 Vendor #514455, in an amount not to exceed \$218,406.00

Section 3. That this resolution shall take effect immediately from and after its passage in accordance with the provisions of the Charter of the City of Dallas, and it is accordingly so resolved.

COLORADO BOULEVARD EXTENSION

FROM IH 30 EASTBOUND SERVICE ROAD TO APPROX. 1900 FEET SOUTH



MAPSCO 43T, X

AGENDA DATE: January 27, 2016

COUNCIL DISTRICT(S): 2

DEPARTMENT: Public Works Department

Aviation

CMO: Jill A. Jordan, P.E., 670-5299

Ryan S. Evans, 671-9837

MAPSCO: 34K

SUBJECT

Authorize Supplemental Agreement No. 1 to the contract with O'Brien Engineering, Inc. to provide engineering services for design and construction documents for a parking area adjacent to the Tom Braniff Channel Cover project at Dallas Love Field - Not to exceed \$49,874, from \$195,596 to \$245,470 - Financing: Aviation Capital Construction Funds

BACKGROUND

This action will authorize Supplemental Agreement No. 1 to the contract with O'Brien Engineering, Inc., to provide engineering services for design and construction documents for a parking area adjacent to the Tom Braniff Channel Cover project at Dallas Love Field.

The Department of Aviation has identified an opportunity to expand the area located adjacent to the Tom Braniff Channel project for additional surface lot parking.

ESTIMATED SCHEDULE OF PROJECT

Began Design May 2015
Complete Design October 2016
Begin Construction January 2017
Complete Construction January 2018

PRIOR ACTION / REVIEW (COUNCIL, BOARDS, COMMISSIONS)

Authorized a professional services contract for the design and preparation of construction documents for the Tom Braniff Channel Cover project at Dallas Love Field on June 17, 2015, by Resolution No. 15-1160.

Information about this item will be provided to the Transportation and Trinity River Project Committee on January 25, 2016

FISCAL INFORMATION

Aviation Capital Construction Funds - \$49,874

Design	\$195,595.60
Supplemental Agreement No. 1 (this action)	\$ 49,874.00

Total \$245,469.60

M/WBE INFORMATION

See attached.

ETHNIC COMPOSITION

O'Brien Engineering, Inc.

Hispanic Female	0	Hispanic Male	1
African-American Female	0	African-American Male	0
Other Female	0	Other Male	0
White Female	3	White Male	6

OWNER

O'Brien Engineering, Inc.

Jim O'Brien, P.E., Certified Floodplain Manager, Fellow Society of American Military Engineers

MAP

Attached

WHEREAS, Dallas Love Field has determined a need for additional parking for the Taxicab Queuing lot located adjacent to the Tom Braniff Channel Cover project; and,

WHEREAS, covering the existing Tom Braniff open channel will result in additional parking areas for the Taxicab Queuing Lot; and,

WHEREAS, O'Brien Engineering, Inc. was selected as the most qualified proposer of four, as a result of a qualifications-based selection process in accordance with City of Dallas procurement guidelines for the professional services for the Tom Braniff Channel Cover project at Dallas Love Field; and,

WHEREAS, on June 17, 2015, Resolution No. 15-1160 authorized a contract with O'Brien Engineering, Inc. to provide engineering services for design and construction documents for the Tom Braniff Channel Cover project at Dallas Love Field, in the amount of \$195,595.60; and,

WHEREAS, an area adjacent to the Tom Braniff Channel Cover project was identified as an area that can be utilized for additional parking; and,

WHEREAS, it is desirable to authorize Supplemental Agreement No. 1 with O'Brien Engineering, Inc. to provide engineering services for design and construction documents for a parking area adjacent to the Tom Braniff Channel Cover Project at Dallas Love Field, in an amount not to exceed \$49,874.00, from \$195,595.60 to \$245,469.60.

Now, Therefore,

BE IT RESOLVED BY THE CITY COUNCIL OF THE CITY OF DALLAS:

Section 1. That the City Manager is hereby authorized to execute Supplemental Agreement No. 1 to the contract with O'Brien Engineering, Inc. to provide engineering services for design and construction documents for a parking area adjacent to the Tom Braniff Channel Cover project at Dallas Love Field, not to exceed \$49,874.00, from \$195,595.60 to 245,469.60, after it has been approved as to form by the City Attorney.

Section 2. That the Chief Financial Officer is hereby authorized to disburse funds, not to exceed \$49,874.00, in accordance with the terms and conditions of the contract from:

Aviation Capital Construction Fund Fund 0131, Department AVI, Unit P949, Activity AAIP, Object 4111, Program AVTBCCP, CT AVIOEIP949 Vendor # 352724 in an amount not to exceed

\$49,874.00

January 27, 2016

Section 3. That this resolution shall take effect immediately from and after its passage in accordance with the provisions of the Charter of the City of Dallas, and it is accordingly so resolved.

BUSINESS INCLUSION AND DEVELOPMENT PLAN SUMMARY

PROJECT: Authorize Supplemental Agreement No. 1 to the contract with O'Brien Engineering, Inc. to provide engineering services for design and construction documents for a parking area adjacent to the Tom Braniff Channel Cover project at Dallas Love Field - Not to exceed \$49,874, from \$195,596 to \$245,470 - Financing: Aviation Capital Construction Funds

O'Brien Engineering, Inc. is a non-local, non-minority firm, has signed the "Business Inclusion & Development" documentation, and proposes to use the following sub-contractors.

PROJECT CATEGORY: Architecture & Engineering

LOCAL/NON-LOCAL CONTRACT SUMMARY - THIS ACTION ONLY

	<u>Amount</u>	<u>Percent</u>
Local contracts Non-local contracts	\$49,874.00 \$0.00	100.00% 0.00%
TOTAL THIS ACTION	\$49,874.00	100.00%

LOCAL/NON-LOCAL M/WBE PARTICIPATION THIS ACTION

Local Contractors / Sub-Contractors

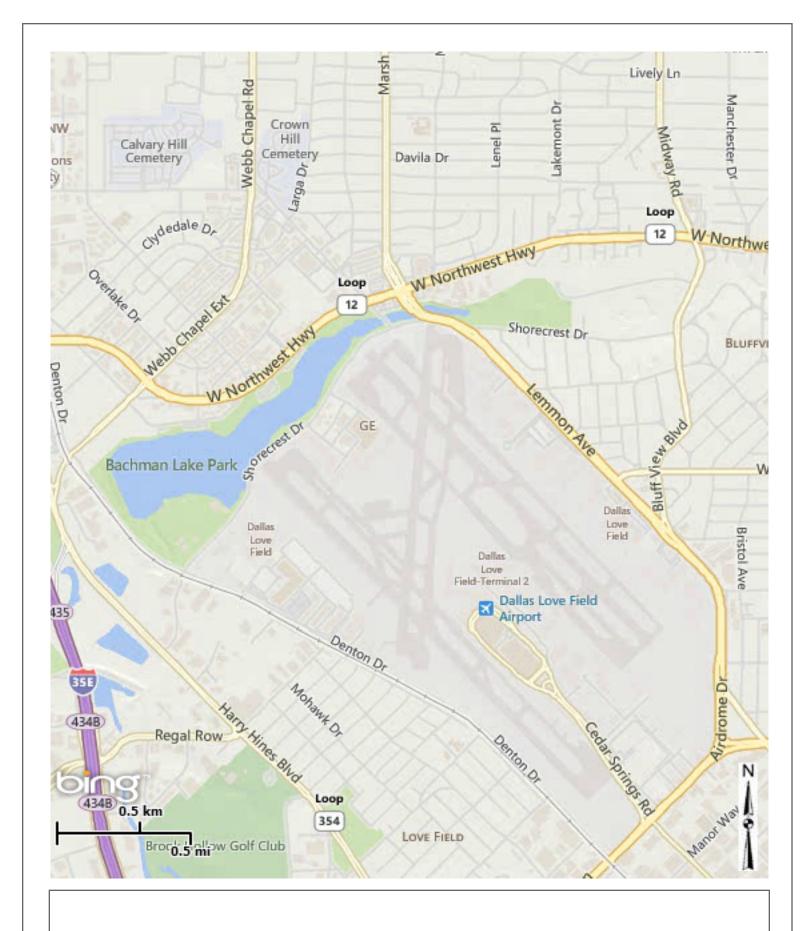
Local	<u>Certification</u>	<u>Amount</u>	<u>Percent</u>
Alliance Geotechnical Group	BMDB6934Y0116	\$5,000.00	10.03%
CP&Y	PMMB64115Y0217	\$2,400.00	4.81%
Craig Design Group	WFDB25886Y0916	\$5,950.00	11.93%
Total Minority - Local		\$13,350.00	26.77%

Non-Local Contractors / Sub-Contractors

None

TOTAL DBE PARTICIPATION

	This Action		Participation Participation	n to Date
	<u>Amount</u>	<u>Percent</u>	<u>Amount</u>	<u>Percent</u>
African American	\$5,000.00	10.03%	\$5,000.00	10.03%
Hispanic American	\$0.00	0.00%	\$0.00	0.00%
Asian American	\$2,400.00	4.81%	\$47,020.00	94.28%
Native American	\$0.00	0.00%	\$0.00	0.00%
WBE	\$5,950.00	11.93%	\$23,200.00	46.52%
Total	\$13,350.00	26.77%	\$75,220.00	150.82%



Dallas Love Field

AGENDA DATE: January 27, 2016

COUNCIL DISTRICT(S): 2

DEPARTMENT: Public Works Department

Aviation

CMO: Jill A. Jordan, P.E., 670-5299

Ryan S. Evans, 671-9837

MAPSCO: 23Z; 24W; 33D H; 34A E

SUBJECT

Authorize Supplemental Agreement No. 2 to the professional services contract with HNTB Corporation to provide design, construction documents and bidding services for a Runway Incursion Project identified by the Federal Aviation Administration to be part of the Runway 18-36 Conversion Project at Dallas Love Field - Not to exceed \$287,434, from \$762,421 to \$1,049,855 - Financing: Aviation Capital Construction Funds

BACKGROUND

This action will authorize Supplemental Agreement No. 2 to the professional services contract with HNTB Corporation to provide design, construction documents and bidding services for a Runway Incursion Project identified by the Federal Aviation Administration to be part of the Runway 18-36 Conversion Project at Dallas Love Field.

Dallas Love Field has a high incident rate of runway incursions on the approach end of Runway 13L. A runway incursion occurs when an aircraft does not stop at the hold sign before it has been cleared to enter the runway for takeoff. The FAA requested this project, which will simplify the geometry in that area, to mitigate future runway incursions. The FAA requested that the construction bids be procured by the summer of 2016. This design and construction documents will delineate the work required to physically remove a section of Taxiway A from Runway 18/36.

ESTIMATED SCHEDULE OF PROJECT

Began DesignApril 2015Complete DesignAugust 2016Begin ConstructionJuly 2016End ConstructionJuly 2017

PRIOR ACTION / REVIEW (COUNCIL, BOARDS, COMMISSIONS)

Authorized a professional services contract with HNTB Corporation on April 22, 2015, by Resolution No. 15-0806.

Authorized Supplemental Agreement No. 1 with HNTB Corporation on October 14, 2015, by Resolution No. 15-1880.

Information about this item will be presented to the Transportation and Trinity River Project Committee on January 25, 2016.

FISCAL INFORMATION

Aviation Capital Construction Funds - \$287,434

Engineering Services \$236,929
Project administration costs \$50,000
Engineering Services (SA #1) \$525,492

Engineering Services (this action) \$287,434

Total \$1,099,855

M/WBE INFORMATION

See attached.

ETHNIC COMPOSITION

HNTB Corporation

Hispanic Female	6	Hispanic Male	7
African-American Female	2	African-American Male	1
Other Female	6	Other Male	7
White Female	22	White Male	46

OWNER

HNTB Corporation

Kevin L. Wallace, P.E., Vice President

MAP

Attached

WHEREAS, Runway 18/36 does not meet Federal Aviation Administration (FAA) standards for runway safety areas or for visual approach slope indicator lights; and,

WHEREAS, the Department of Aviation has determined that decommissioning the runway is more prudent than correcting the deficiencies; and,

WHEREAS, HNTB Corporation was selected as the most qualified proposer of the three proposers as a result of a qualifications-based selection process, in accordance with the City of Dallas procurement guidelines; and,

WHEREAS, on April 22, 2015, Resolution No. 15-0806 authorized a contract with HNTB Corporation to provide engineering services for the Runway 18-36 Conversion Project at Dallas Love Field, in an amount not to exceed \$236,929.00; and,

WHEREAS, HNTB Corporation, as part of the evaluation phase, developed a preferred alignment that has been approved by the Department of Aviation and the Federal Aviation Administration; and,

WHEREAS, on October 14, 2015, Council Resolution No. 15-1880 authorized Supplemental Agreement No. 1 with HNTB Corporation to provide design, construction documents and bidding services for the physical improvements necessary to convert the existing Runway 18/36 to a taxiway for the Runway 18-36 Conversion Project at Dallas Love Field in an amount not to exceed \$525,492.00, from \$236,929.00 to \$762,421.00; and,

WHEREAS, The Federal Aviation Administration has initiated a nationwide Runway Incursion Mitigation Program with the purpose of reducing the number of runway incursions throughout the air traffic system; and,

WHEREAS, The Federal Aviation Administration has identified an area located at Dallas Love Field that has a high number of runway incursions; and,

WHEREAS, The Federal Aviation Administration has identified improvements to the airfield geometry whose purpose is to reduce the number of runway incursions at Dallas Love Field; and.

WHEREAS, The Federal Aviation Administration has requested Dallas Love Field to include this Runway Incursion Mitigation Project in the 2016 Capital Improvement Program as a construction project; and,

January 27, 2016

WHEREAS, it is now necessary to authorize Supplemental Agreement No. 2 to the professional services contract with HNTB Corporation to provide design, construction documents and bidding services for a Runway Incursion Project identified by the Federal Aviation Administration to be part of the Runway 18-36 Conversion Project at Dallas Love Field, in an amount not to exceed \$287,434.00, from \$762,421.00 to \$1,049,855.00.

Now, Therefore,

BE IT RESOLVED BY THE CITY COUNCIL OF THE CITY OF DALLAS:

Section 1. That the City Manager is hereby authorized to execute Supplemental Agreement No. 2 to the professional services contract with HNTB Corporation to provide design, construction documents and bidding services for a Runway Incursion Program Project identified by the Federal Aviation Administration to be part of the Runway 18-36 Conversion Project at Dallas Love Field, in an amount not to exceed \$287,434.00, from \$762,421.00 to \$1,049,855.00, after it has been approved as to form by the City Attorney..

Section 2. That the City will apply for Passenger Facility Charge (PFC) funding at a later date for the eligible design of the Runway Incursion Mitigation Project in an amount not to exceed \$71,856.00; and upon approval of the PFC for these projects, the Chief Financial Officer is hereby authorized to transfer an amount not to exceed \$71,856.00 from the PFC Fund 0477, Dept. AVI, Balance Sheet Account 0001 to the Aviation Capital Construction Fund 0131, Dept. AVI, Balance Sheet Account 0001. The transfer of cash is contingent upon the approval of Passenger Facility Charge (PFC) Funds by the Federal Aviation Administration.

Section 3. That the City will apply for grant funds from the FAA at a later date and apon approval and deposit of the grant funds, the Chief Financial Officer is hereby authorized to reclassify eligible design and construction costs for the 18-36 Runway Incursion Mitigation Project to the AIP Grant Fund Program (AIP) Grant Fund F482, Department AVI, Unit W047, OBJ 4111, from Aviation Capital Construction Fund 0131, Department AVI, Unit W047, OBJ 4111 in an amount not to exceed \$215,578.00.

January 27, 2016

Section 4. That the Chief Financial Officer is hereby authorized to disburse funds in an amount not to exceed \$287,434.00 to be paid to HNTB Corporation in accordance with the terms and conditions of the contract:

Aviation Capital Construction Fund

Fund 0131, Department AVI, Unit W047, Act. AAIP, Comm. 92500, Object 4111, Program # W047, CT AVIW047HNTFY16, Vendor #352433, in an amount not to exceed \$287,434.00

Section 5. That this resolution shall take effect immediately from and after its passage in accordance with the provisions of the Charter of the City of Dallas, and it is accordingly so resolved.

BUSINESS INCLUSION AND DEVELOPMENT PLAN SUMMARY

PROJECT: Authorize Supplemental Agreement No. 2 to the professional services contract with HNTB Corporation to provide design, construction documents and bidding services for a Runway Incursion Project identified by the Federal Aviation Administration to be part of the Runway 18-36 Conversion Project at Dallas Love Field - Not to exceed \$287,434, from \$762,421 to \$1,049,855 - Financing: Aviation Capital Construction Funds

is a non-local, non-minority firm, has signed the "Business Inclusion & Development" documentation, and proposes to use the following sub-contractors.

PROJECT CATEGORY: Architecture & Engineering

LOCAL/NON-LOCAL CONTRACT SUMMARY - THIS ACTION ONLY

	<u>Amount</u>	<u>Percent</u>
Local contracts	\$208,900.00	72.68%
Non-local contracts	\$78,534.00	27.32%
TOTAL THIS ACTION	\$287,434.00	100.00%

LOCAL/NON-LOCAL M/WBE PARTICIPATION THIS ACTION

Local Contractors / Sub-Contractors


Local	<u>Certification</u>	<u>Amount</u>	<u>Percent</u>
ARS Engineers, Inc.	IMDB14605Y0516	\$28,947.08	13.86%
Total Minority - Local		\$28,947.08	13.86%

Non-Local Contractors / Sub-Contractors

Non-local	<u>Certification</u>	<u>Amount</u>	<u>Percent</u>
Avialtion Alliance, Inc.	WFDB85002Y0516	\$51,534.00	65.62%
Williams CM Group, LLC DBE	WFDB33386Y0716	\$27,000.00	34.38%
Total Minority - Non-local		\$78,534.00	100.00%

TOTAL DBE PARTICIPATION

	This Action		Participation	i to Date
	<u>Amount</u>	<u>Percent</u>	<u>Amount</u>	<u>Percent</u>
African American	\$0.00	0.00%	\$11,585.00	1.10%
Hispanic American	\$0.00	0.00%	\$0.00	0.00%
Asian American	\$28,947.08	10.07%	\$68,146.89	6.49%
Native American	\$0.00	0.00%	\$0.00	0.00%
WBE	\$78,534.00	27.32%	\$258,116.00	24.59%
Total	\$107,481.08	37.39%	\$337,847.89	32.18%



Dallas Love Field

Draft Item 31 was deleted from the January 27, 2016 Agenda after the Transportation and Trinity River Project Committee Agenda was posted.

Authorize an increase in the contract with Siemens Industry, Inc., for fire and closed circuit television camera monitoring at Klyde Warren Park - Not to exceed \$62,664, from \$483,136 to \$545,800 - Financing: Current Funds (subject to annual appropriations)

AGENDA DATE: January 27, 2016

COUNCIL DISTRICT(S): 1, 2, 3, 7, 9, 10, 11, 13

DEPARTMENT: Trinity Watershed Management

CMO: Mark McDaniel, 670-3256

MAPSCO: 16L 26E H Y 27F K 28S Y 34Q 38A J R 44Y 47D

53G L Z 63A B U 64N

SUBJECT

Authorize professional services contracts with five consulting firms for the engineering design of twenty-six erosion control improvement projects (list attached), not to exceed \$990,043 - Financing: 2012 Bond Program Funds (\$751,871), and Water Utilities Capital Improvement Fund (\$238,172)

BACKGROUND

This action will authorize professional services contracts with five consulting firms for the engineering design of twenty-six erosion control improvement projects. These projects were funded in the 2012 Bond Program.

Erosion control improvement projects will include the installation of gabion walls, retaining walls, gabion mattresses, slope and channel improvements to protect structures and minimize creek bank erosion along various creeks throughout the city.

Following are the locations, design cost, and the selected consulting firm for each project. The consulting firms were selected following a qualifications-based selection process in accordance with the City of Dallas AD 4-5 procurement guidelines.

ESTIMATED SCHEDULE OF PROJECT

Erosion Control Improvement	Begin <u>Design</u>	Complete <u>Design</u>
Group 2		
7832 & 7920 Royal Lane	March 2016	September 2016
6121, 6123, 6125, 6127,		
6139 & 6141 Summer Creek Circle	March 2016	September 2016

ESTIMATED SCHEDULE OF PROJECT

Erosion Control Imp	provement	Begi	n Comp	lete

Group F	<u>Design</u>	<u>Design</u>
Group 5 8444 Spring Valley	March 2016	September 2016
9750 Royal Lane	March 2016	September 2016
8201 Fair Oaks Crossing	March 2016	September 2016
7920 Skillman	March 2016	September 2016
7 520 Okiminari	Waron 2010	Coptember 2010
Group 6		0 1 0010
9233 Church Road	March 2016	September 2016
11825 Sunland Street	March 2016	September 2016
1251 Tranquilla Dr.	March 2016	September 2016
6607, 6615, 6621 Mercedes	March 2016	September 2016
8668 and 8656 Langdale Circle	March 2016	September 2016
10741 N. Lanett Circle	March 2016	September 2016
Dixon Branch at Easton Road	March 2016	September 2016
Group 8		
3435 Clarendon	March 2016	September 2016
5910 Cedar Springs	March 2016	September 2016
3431 Kiesthill Drive	March 2016	September 2016
705 W Colorado	March 2016	September 2016
3721 Blue Ridge	March 2016	September 2016
2488 Wild Oak	March 2016	September 2016
445 Cavender	March 2016	September 2016
Group 10		
3817 S Hampton Rd	March 2016	September
2016		-
5810, 5816 Caracas	March 2016	September 2016
2733 Bainbridge	March 2016	September 2016
2729 Blackstone	March 2016	September 2016
2745 Blackstone	March 2016	September 2016
2709 Blackstone	March 2016	September 2016

PRIOR ACTION/REVIEW (COUNCIL, BOARDS, COMMISSIONS)

This item has no prior action.

Information on this item will be briefed to the Transportation and Trinity River Project Committee on January 25, 2016.

FISCAL INFORMATION

2012 Bond Funds – \$751,870.58 Water Utilities Capital Improvement Fund - \$238,172.00

Council District	<u>Amount</u>
1	\$ 66,974.00
2	\$ 33,168.00
3	\$238,674.17
7	\$ 29,743.00
9	\$109,730.39
10	\$272,640.02
11	\$147,372.00
13	<u>\$ 91,741.00</u>
Total Cost	\$990,042.58

Erosion Control Improvement

Grou	p 2
------	-----

Design (TWM)	\$ 138,400.00
Design (DWU)	\$ 49,596.00
Construction	\$ 779,471.00
Total Project Cost	\$967,467.00 (est.)

Group 5

Design (TWM)	\$ 169,958.50
Design (DWU)	\$ 51,588.00
Construction	\$1,008,997.00
Total Project Cost	\$1,230,543.50 (est)

Group 6

Design (TWM)	\$163,304.91
Design (DWU)	\$ 48,636.00
Construction	<u>\$873,866.58</u>
Total Project Cost	\$1,085,807.49 (est)

Group 8

Design (TWM)	\$141,840.00
Design (DWU)	\$ 44,652.00
Construction	<u>\$786,020.15</u>
Total Project Cost	\$972,512.15 (est)

FISCAL INFORMATION (Continued)

Group 10

 Design (TWM)
 \$138,367.17

 Design (DWU)
 \$ 43,700.00

 Construction
 \$762,606.78

 Total Project Cost
 \$944,673.95 (est)

M/WBE INFORMATION

See attached.

ETHNIC COMPOSITION

Huitt-Zollars, Inc.

Hispanic Female	8	Hispanic Male	10
African-American Female	3	African-American Male	2
Other Female	3	Other Male	5
White Female	26	White Male	51
Urban Engineers Group, Inc.			
Hispanic Female	2	Hispanic Male	1
African-American Female	0	African-American Male	1
Other Female	0	Other Male	4
White Female	0	White Male	1
GWC Engineering, LP			
Hispanic Female	0	Hispanic Male	0
African-American Female	0	African-American Male	1

Walter P. Moore & Associates

Other Female

White Female

Hispanic Female	1	Hispanic Male	0
African-American Female	0	African-American Male	0
Other Female	2	Other Male	5
White Female	13	White Male	22

0

Other Male

White Male

0

1

ETHNIC COMPOSITION

HDR Engineering, Inc.

Hispanic Female	7	Hispanic Male	20
African-American Female	5	African-American Male	4
Other Female	3	Other Male	12
White Female	58	White Male	151

MAPS

Attached

AGENDA DATE: January 27, 2016

COUNCIL DISTRICT(S): All

DEPARTMENT: Planning and Urban Design

CMO: Alan Sims, Chief of Neighborhood Plus, 670-1611

MAPSCO: N/A

SUBJECT

A resolution adopting the Complete Streets Design Manual as a comprehensive policy guide to design and build context sensitive streets that are safe and convenient for all modes of travel - Financing: No cost consideration to the City

BACKGROUND

In June, 2010, the City of Dallas received a planning grant award of \$400,000 from the Federal Highway Administration through the Transportation and Community and System Preservation grant program to develop a Complete Streets Design Manual for citywide use. The City of Dallas also obtained \$400,000 of Regional Toll Revenue (RTR) funds from the Regional Transportation Council to match this federal grant.

In June, 2011, the City of Dallas launched the Complete Streets Initiative with the goal of instituting a new approach to designing and building streets. The Complete Streets vision is to design and build streets that are safe for all modes of travel and comfortable for everyone, all ages and abilities; motorists and bicyclists, pedestrians and wheelchair users; bus and train riders alike; and to accommodate the surrounding neighborhood character based on public input.

Complete streets improve safety for all users. Complete streets connect employment, education, residential, recreation, retail centers and public facilities, promotes healthy lifestyles, creates more livable communities and reduces traffic congestion and greenhouse gas emissions. Street design that is inclusive of all modes of transportation has economic benefits as well. It improves conditions for existing businesses, and is a method for revitalizing an area and attracting new development.

BACKGROUND (Continued)

The Complete Streets Design Manual will serve as a comprehensive design policy guide for City professionals who are involved in street-related project planning, design and review. The manual can be used immediately to inform public improvement projects and as a guide for review of zoning requests that involve street design elements. It will establish a basis for future amendments to regulations and standards affecting street design in the Thoroughfare Plan, the Dallas Development Code and various engineering manuals.

PRIOR ACTION/REVIEW (COUNCIL, BOARDS, COMMISSIONS)

The Dallas City Council was briefed on the Complete Streets Initiative and Design Manual on December 2, 2015 and previously on October 5, 2011

Information about this item was provided to the Transportation and Trinity River Project Committee on September 15, 2015 and previously on September 24, 2013

Information about this item was provided to the Transportation and Environment Committee on September 26, 2011; June 13, 2011; February 28, 2011 and December 13, 2010

FISCAL INFORMATION

Financing: No cost consideration to the City

AGENDA DATE: January 27, 2016

COUNCIL DISTRICT(S): 2

DEPARTMENT: Planning and Urban Design

CMO: Alan Sims, Chief of Neighborhood Plus, 670-1611

MAPSCO: 45Q, U, V

SUBJECT

A public hearing to receive comments to amend the City of Dallas Thoroughfare Plan to change the dimensional classification of Akard Street from IH-30 to Corinth Street from a standard four-lane undivided (S-4-U) roadway within 60-feet of right-of-way to a special two-lane undivided (SPCL 2U) roadway with bicycle facilities within 60-feet of right-of-way; and at the close of the hearing, authorize an ordinance implementing the change. Financing: No cost consideration to the City

BACKGROUND

The City of Dallas' Office of Economic Development is working with Hamilton Properties Corporation to redevelop the hotel located at 1011 South Akard Street. Together they are requesting an amendment to the City of Dallas Thoroughfare Plan to change the designation of Akard Street from IH-30 to Griffin Street West. Staff looked at the area comprehensively and recommends amending Akard Street from IH-30 to Corinth Street. The proposed complete street design will enhance multi-modal connectivity from the DART Cedars Station and improve connectivity from the Cedars District to the downtown core. Although the proposed complete street cross section reduces auto capacity, it can accommodate existing and projected traffic volumes; it also adds bicycle facilities and maintains some parking.

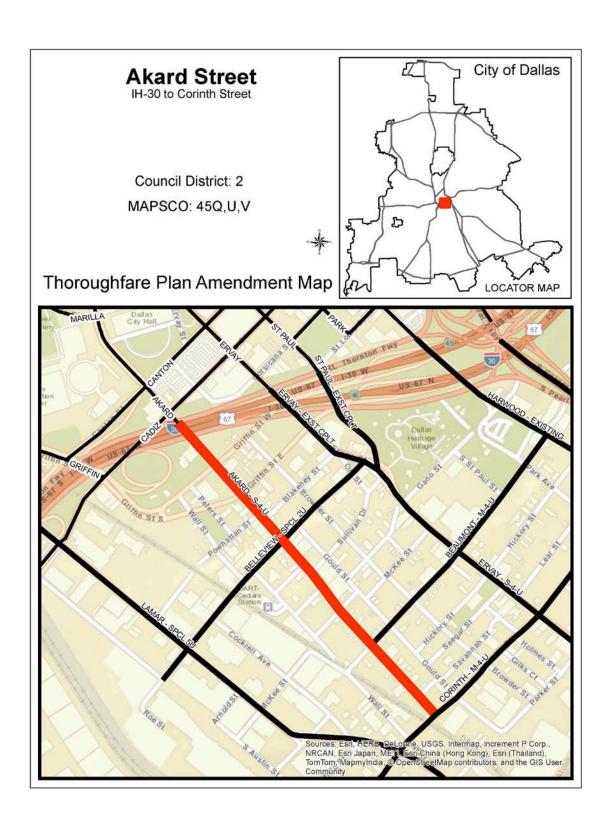
PRIOR ACTION/REVIEW (COUNCIL, BOARDS, COMMISSIONS)

The City Plan Commission acted on this item on December 3, 2015, and followed staff recommendation of approval.

The City Plan Commission Transportation Committee acted on this item on November 19, 2015, and followed staff recommendation of approval.

MAP

Attached



AGENDA DATE: January 27, 2016

COUNCIL DISTRICT(S): 3

DEPARTMENT: Planning and Urban Design

CMO: Alan Sims, Chief of Neighborhood Plus, 670-1611

MAPSCO: 61A-X Y 71A-B

SUBJECT

A public hearing to receive comments to amend the City of Dallas Thoroughfare Plan to change the dimensional classification of Camp Wisdom Road from FM 1382 to the Grand Prairie City Limits from a standard six-lane divided (S-6-D) roadway within 107-feet of right-of-way to a special four-lane undivided (SPCL 4U) roadway with bicycle facilities within 100-feet of right-of-way and at the close of the hearing, authorize an ordinance implementing the change. Financing: No cost consideration to the City

BACKGROUND

The City of Dallas' Public Works Department is requesting an amendment to the City of Dallas Thoroughfare Plan to change the dimensional classification of Camp Wisdom Road from FM 1382 to the Grand Prairie City Limits. This amendment is to facilitate a joint project between the City of Dallas and Dallas County to reconstruct this segment of roadway. This complete street project design will provide multi-modal connectivity for pedestrians, cyclists and automotive users. The cross section can be accommodated within the existing right-of-way.

PRIOR ACTION/REVIEW (COUNCIL, BOARDS, COMMISSIONS)

The City Plan Commission acted on this item on December 3, 2015, and followed staff recommendation of approval.

The City Plan Commission Transportation Committee acted on this item on November 19, 2015, and followed staff recommendation of approval.

MAP

Attached

Camp Wisdom

Grand Prairie City Limits to FM 1362

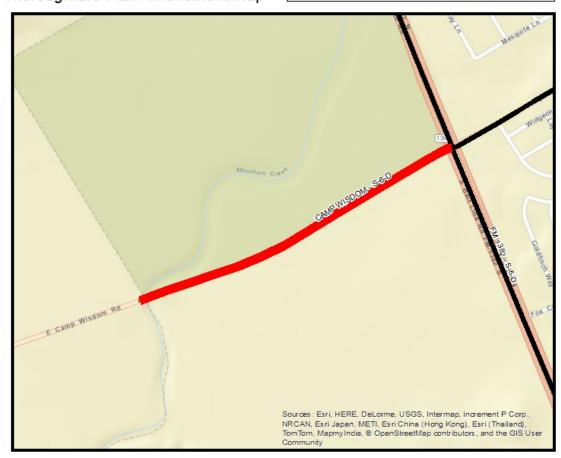
Council District: 3

MAPSCO: 61A-X,Y; 71A-B



Thoroughfare Plan Amendment Map





AGENDA DATE: January 27, 2016

COUNCIL DISTRICT(S): 2

DEPARTMENT: Planning and Urban Design

CMO: Alan Sims, Chief of Neighborhood Plus, 670-1611

MAPSCO: 45P

SUBJECT

A public hearing to receive comments to amend the City of Dallas Central Business District Streets and Vehicular Circulation Plan to change the proposed rights-of-way on (1) Record Street from Wood Street to Young Street from 80-feet to 64-feet of right-of-way; and (2) Market Street from Wood Street to Young Street from 80-feet to 67-feet of right-of-way; and at the close of the hearing, authorize an ordinance implementing the change. Financing: No cost consideration to the City

BACKGROUND

400 South Record Street, LLC is requesting amendments to change the proposed rights-of-way on (1) Record Street and (2) Market Street. The rights-of-way on both streets were abandoned by the City of Dallas in 1982, Ordinance Number 17423, however, amendments to the Central Business District Streets and Vehicular Circulation Plan were not processed. The applicant has submitted plans to improve the property bound by Record Street, Market Street, Young Street, and Wood Street. Amendments to the Central Business District Streets and Vehicular Circulation Plan are required to move the project forward. A reduction in the rights-of-way will not change the operation of Record Street or Market Street.

PRIOR ACTION/REVIEW (COUNCIL, BOARDS, COMMISSIONS)

The City Plan Commission acted on this item on December 3, 2015, and followed staff recommendation of approval.

The City Plan Commission Transportation Committee acted on this item on November 19, 2015, and followed staff recommendation of approval.

MAP

Attached

Record Street Wood Street to Young Street

Market Street

Wood Street to Young Street

Council District: 2

MAPSCO: 45P

Central Business District Vehicle Circulation Plan Amendment Map



