

EFING KATY TRAIL MASTER PLAN_MAY 19, 2016 BR PARK & RECREATION BOARD



OBJECTIVES

OBJECTIVE 01

OBJECTIVE 03

CREATE A **SAFE AND INVITING** KATY TRAIL

OBJECTIVE 02

STRENGTHEN THE **IDENTITY** OF THE KATY TRAIL



AMPLIFY THE **DIVERSE LANDSCAPES** OF THE KATY TRAIL

OBJECTIVE 04

OBJECTIVE 05

EXPAND THE KATY TRAIL'S AMENITIES AND PROGRAMMING

ESTABLISH THE KATY TRAIL AS AN EVOLVING **CULTURAL CORRIDOR**

OBJECTIVE 06

FULLY CONNECT THE KATY TRAIL WITH THE COMMUNITY



OBJECTIVE 07

REIMAGINE THE KATY TRAIL AS A **BENCHMARK** FOR GREEN INFRASTRUCTURE



ONE TRAIL, FOUR ZONES...



THE SPUR THE PARKWAY

THE FOREST

THE PRAIRIE





VICTORY GATEWAY_EXISTING








VICTORY OVERLOOK_EXISTING



VICTORY OVERLOOK_PROPOSED



11 KATY TRAIL VISION PLAN



ZONE 02 THE PARKWAY

"The Parkway" is characterized by its fluid connections and open views to the amenities of the Turtle Creek corridor. This is the most heavily programmed portion of the Katy Trail leveraging the densely populated neighborhoods and rich cultural amenities along its length.

KNOX STREET (

MCKINNON STREET

LYTE STREET

BLACKBURN STRE






REVERCHON MEANDER_EXISTING






REVERCHON OVERLOOK_EXISTING



ROUTH SHIFT_THE PARKWAY





19 KATY TRAIL VISION PLAN



ROUTH STREET_PROPOSED

DEAN PARK AMPHITHEATER_THE PARKWAY










THE FOREST

Forest" is the most intimate stretch of the Katy Trail, characterized by it's dense planting and heightened sense of enclosure.




CAMBRICK ENTRY + SHIFT_THE FOREST





CAMBRICK STREET_EXISTING








ZONE 04 THE PRAIRIE

BLACKBURN




KNOX STREET BRIDGE_THE PRAIRIE
















HARVARD AVENUE BRIDGE_THE PRAIRIE











FOUR ZONES ONE TRAIL

KNOX STREET



PARK & RECREATION BOARD BRIEFING KATY TRAIL MASTER PLAN_MAY 19, 2016

