ZONING BOARD OF ADJUSTMENT, PANEL A TUESDAY, JANUARY 17, 2017 AGENDA

BRIEFING	5ES 1500 MARILLA STREET DALLAS CITY HALL	11:30 A.M.
PUBLIC HEARING	COUNCIL CHAMBERS 1500 MARILLA STREET DALLAS CITY HALL	1:00 P.M.
	Donna Moorman, Chief Planner Steve Long, Board Administrator Jennifer Munoz, Senior Planner	
	MISCELLANEOUS ITEM	
	Approval of the November 15, 2016 Panel A Public Hearing Minutes	M1
	UNCONTESTED CASES	
BDA167-005(JM)	10845 Eden Roc Drive REQUEST: Application of Shawn Thomas Watkins for a special exception to the single family use regulations to authorize more than one electrical utility service or electrical meter	1
BDA167-007(SL)	9820 Meadowbrook Drive (AKA 5311 Falls Drive) REQUEST: Application of Robert Baldwin of Baldwin and Associates for a special exception to the fence standards	2
BDA167-009(SL)	1545 W. Colorado Boulevard REQUEST: Application of E. Lee Roth for a variance to the front yard setback regulations	3

EXECUTIVE SESSION NOTICE

The Commission/Board may hold a closed executive session regarding any item on this agenda when:

- 1. seeking the advice of its attorney about pending or contemplated litigation, settlement offers, or any matter in which the duty of the attorney to the Commission/Board under the Texas Disciplinary Rules of Professional Conduct of the State Bar of Texas clearly conflicts with the Texas Open Meetings Act. [Tex. Govt. Code §551.071]
- 2. deliberating the purchase, exchange, lease, or value of real property if deliberation in an open meeting would have a detrimental effect on the position of the city in negotiations with a third person. [Tex. Govt. Code §551.072]
- 3. deliberating a negotiated contract for a prospective gift or donation to the city if deliberation in an open meeting would have a detrimental effect on the position of the city in negotiations with a third person. [Tex. Govt. Code §551.073]
- 4. deliberating the appointment, employment, evaluation, reassignment, duties, discipline, or dismissal of a public officer or employee; or to hear a compliant or charge against an officer or employee unless the officer or employee who is the subject of the deliberation or hearing requests a public hearing. [Tex. Govt. Code §551.074]
- 5. deliberating the deployment, or specific occasions for implementation, of security personnel or devices.. [Tex. Govt. Code §551.076]
- 6. discussing or deliberating commercial or financial information that the city has received from a business prospect that the city seeks to have locate, stay, or expand in or near the city and with which the city is conducting economic development negotiations; or deliberating the offer of a financial or other incentive to a business prospect. [Tex. Govt. Code §551.086]

(Rev. 6-24-02)

FILE NUMBER: BDA167-005(JM)

BUILDING OFFICIAL'S REPORT: Application of Shawn Thomas Watkins for a special exception to the single family use regulations to authorize more than one electrical utility service or electrical meter at 10845 Eden Roc Drive. This property is more fully described as Lot 6, Block 3/7083, and is zoned R-7.5(A), which requires that a single family dwelling use in a single family, duplex, or townhouse district may be supplied by not more than one electrical utility service, and metered by not more than one electrical meter. The applicant proposes to have more than one electrical utility service or electrical meter on a lot with a single family use, which will require a special exception to the single family use regulations.

LOCATION: 10845 Eden Roc Drive

APPLICANT: Shawn Thomas Watkins

REQUEST: A special exception to the single family use regulations is requested in conjunction with installing and maintaining an additional electrical meter on a site that is currently developed with a single family use.

STANDARD FOR A SPECIAL EXCEPTION TO THE SINGLE FAMILY USE REGULATIONS TO AUTHORIZE MORE THAN ONE ELECTRICAL UTILITY SERVICE OR MORE THAN ONE ELECTRICAL METER:

The board may grant a special exception to authorize more than one electrical utility service or more than one electrical meter for a single family use on a lot in a single family zoning, duplex, or townhouse district when, in the opinion of the board, the special exception will: 1) not be contrary to the public interest; 2) not adversely affect neighboring properties; and 3) not be used to conduct a use not permitted in the zoning district.

STAFF RECOMMENDATION (special exception):

No staff recommendation is made on this or any request for a special exception to authorize more than one electrical utility service or more than one electrical meter for a single family use on a lot in a single family zoning district since the basis for this type of appeal is when in the opinion of the board, the standards described above are met.

BACKGROUND INFORMATION:

Zoning:

Site: R-7.5(A) (Single family district 7,500 sq. ft.)

North: R-7.5(A) (Single family district 7,500 sq. ft.)
South: R-7.5(A) (Single family district 7,500 sq. ft.)
East: R-7.5(A) (Single family district 7,500 sq. ft.)
West: R-7.5(A) (Single family district 7,500 sq. ft.)

Land Use:

The subject site is developed with a single family use. The requested second meter service is for a new one-story accessory structure. The areas to the north, south, east, and west are developed with single family uses.

Zoning/BDA History:

None.

GENERAL FACTS/STAFF ANALYSIS:

- This request focuses on installing and maintaining a second electrical meter on a site developed with a single family home and use consisting of—a two-story main dwelling unit structure with a detached garage, and a detached accessory building totaling approximately 3,324 square feet, according to DCAD records, and a new one-story accessory structure providing 795 additional square feet.
- The parcel contains approximately 20,668 square feet of land.
- The site is zoned an R-7.5(A) Single-Family District.
- The Dallas Development Code states that in a single family, duplex, or townhouse district, a lot for a single family use may be supplied by not more than one electrical utility service, and metered by not more than one electrical meter. The board of adjustment may grant a special exception to authorize more than one electrical utility service or more than one electrical meter on a lot in a single family, duplex, or townhouse district when, in the opinion of the board, the special exception will: 1) not be contrary to the public interest; 2) not adversely affect neighboring properties; and 3) not be used to conduct a use not permitted in the zoning district
- The applicant has submitted a site plan that indicates the location of the two electrical meters on the subject site- one noted as "existing meter" and the other labeled "proposed 2nd meter."
- The application states that an additional meter is required due to the distance of the new accessory structure from the existing meter. According to the site plan submitted, the two meters would be approximately 150 feet apart in distance. The nearest corner of the new accessory structure is about 100 feet away from the existing electrical meter located along Capri Drive.
- The applicant has the burden of proof in establishing that the additional electrical meter to be installed and/or maintained on the site will: 1) not be contrary to the public interest; 2) not adversely affect neighboring properties; and 3) not be used to conduct a use not permitted in the zoning district.

Timeline:

November 10, 2016: The applicant submitted an "Application/Appeal to the Board of Adjustment" and related documents which have been included as part of this case report.

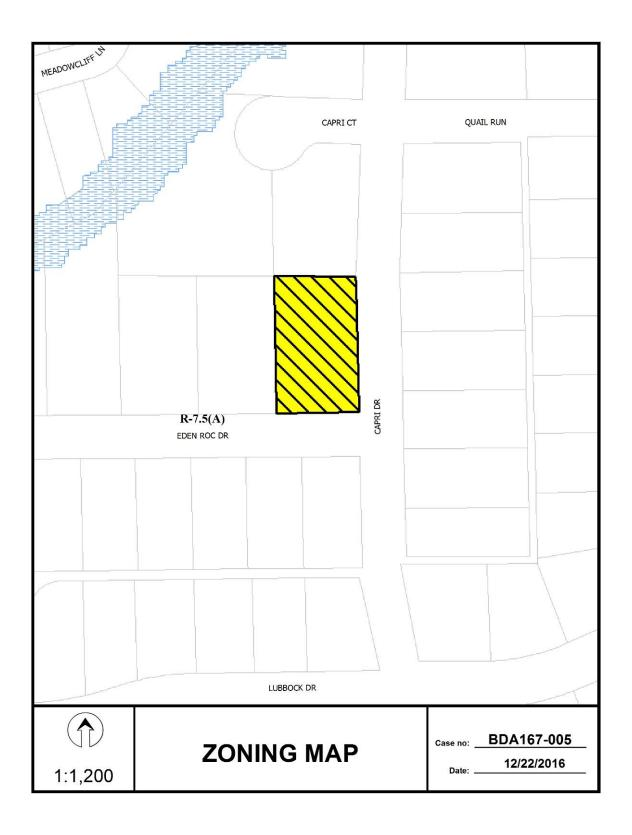
December 7, 2016: The Board of Adjustment Secretary assigned this case to Board of Adjustment Panel A.

December 12, 2016: The Board Senior Planner emailed the applicant the following information:

- a copy of the application materials including the Building Official's report on the application;
- an attachment that provided the public hearing date and panel that will consider the application the December 28th deadline to submit additional evidence for staff to factor into their analysis; and the January 6th deadline to submit additional evidence to be incorporated into the Board's docket materials;
- the criteria/standard that the board will use in their decision to approve or deny the request; and
- the Board of Adjustment Working Rules of Procedure pertaining to "documentary evidence."

January 3, 2017: The Board of Adjustment staff review team meeting was held regarding this request and the others scheduled for August public hearings. Review team members in attendance included: the Sustainable Development and Construction Board of Adjustment Chief Planner, the Assistant Building Official, the Board Inspection Senior Administrator. the Building Plans Examiners/Development Code Specialist, the City of Dallas Chief Sustainable Development and the Construction Department Current Planner, the Sustainable Development and Construction Department Project Engineer, and the Assistant City Attorney to the Board.

No review comment sheets with comments were submitted in conjunction with this application.





BDA 167-005



APPLICATION/APPEAL TO THE BOARD OF ADJUSTMENT

	Case No.: BDA 167-005
Data Relative to Subject Property:	Date: 11-10-2016
Location address: 10845 EDEN ROC DR	Zoning District: R-7.5(A)
Lot No.: 4 Block No.: 3/7683 Acreage:,50	Census Tract: <u>130.07</u>
Street Frontage (in Feet): 1) 110 2) 183 3)	4) 5) _
To the Honorable Board of Adjustment :	N.SI.
Owner of Property (per Warranty Deed): ShawnTwatking	JAILEY WATEINS
Applicant: Shawn WATEINS	Telephone: 214-344-2335
Mailing Address: 10845 EDEN Rue De	Zip Code: 7573 &
E-mail Address: SHAWN T WATKINS @ YAKE. USM	
Represented by: SHAWN WATKINS	_ Telephone: 214-394 &335
Mailing Address: 10845 EDBN ROC DR	Zip Code: 7573 &
E-mail Address: Symmet Twatkins & yanco.com	
Affirm that an appeal has been made for a Variance, or Special Excep	otion X, of
2003 Service for CHOTENST	
Application is made to the Board of Adjustment, in accordance with the p Development Code, to grant the described appeal for the following reason	provisions of the Dallas
DISTANCE OF ACCOSSORY MANIT TO MAIN DOCATION FOR SAFETY THIS WILL A	House AND FOOD I
Weigh Boring Property. This is A Acce fee the use of Office Awa Tool Bur	essery Buelly unit
Note to Applicant: If the appeal requested in this application is grante	
permit must be applied for within 180 days of the date of the final action specifically grants a longer period.	on of the Board, unless the Board
Affidavit	
Before me the undersigned on this day personally appeared	un Thomas Walkins.
who on (his/her) oath certifies that the above statements are tr knowledge and that he/she is the owner/or principal/or authorize	ant/Applicant's name printed) ue and correct to his/her best
property.	a representative of the subject
Respectfully submitted.	
1999	ffiant/Applicant's signature)
Subscribed and sworp to before me this 9 day of November ERIKA ORDONEZ-CERDA 8	2016
	c in and for Dallas County, Texas
Wy Comm. Exp. 11-30-18	

nted OR Denied

Building Official's Report

I hereby certify that

Shawn Thomas Watkins

did submit a request

provide an additional electrical meter

at 10845 Eden Roc Drive

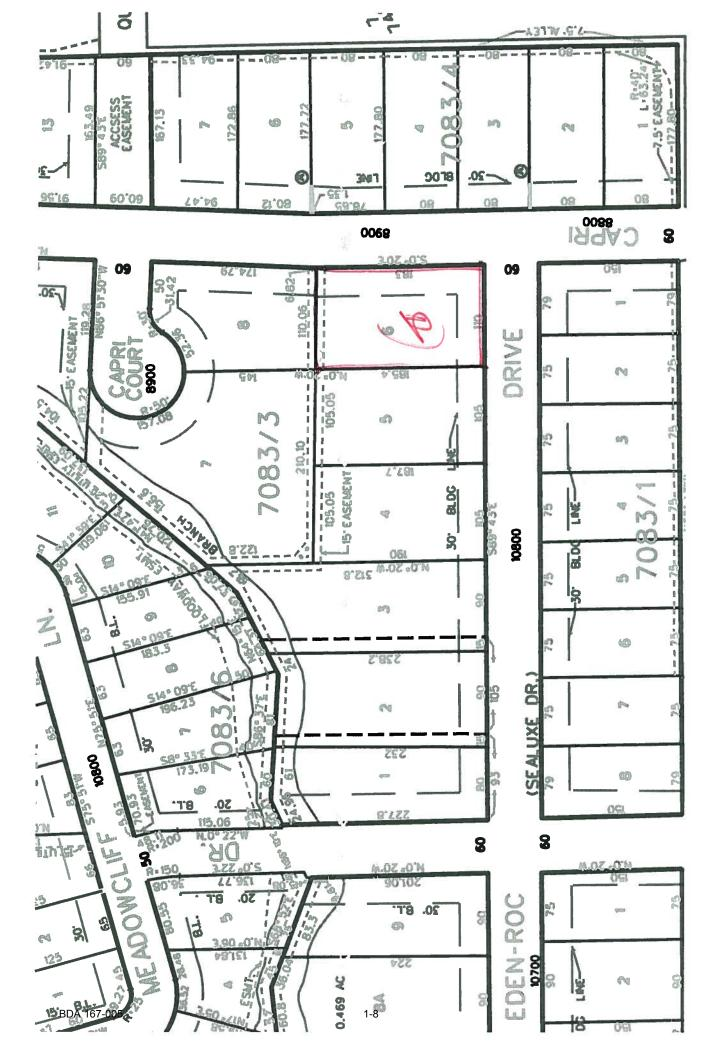
BDA167-005. Application of Shawn Thomas Watkins to provide an additional electrical meter at 10845 Eden Roc Drive. This property is more fully described as Lot 6, Block 3/7083, and is zoned R-7.5(A), which requires that a single family dwelling use in a single family, duplex, or townhouse district may be supplied by not more than one electrical utility service, and metered by not more than one electrical meter. The applicant proposes to construct and maintain a single family dwelling in a single family, duplex, or townhouse district and have more than one electrical utility service, or more than one electrical meter, which will require a special exception to the single family zoning use regulations.

Sincerely,

Philip Sikes, Building Official

BDA 167-005

1-7



TO IC IC

40 HL H.

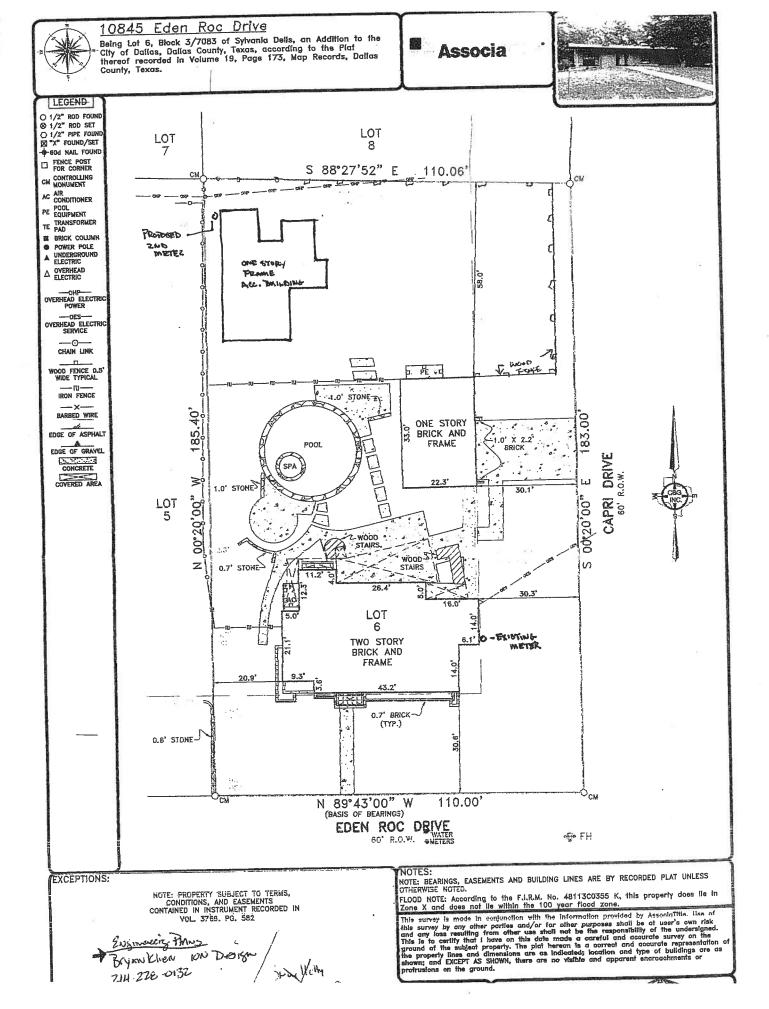
wer.

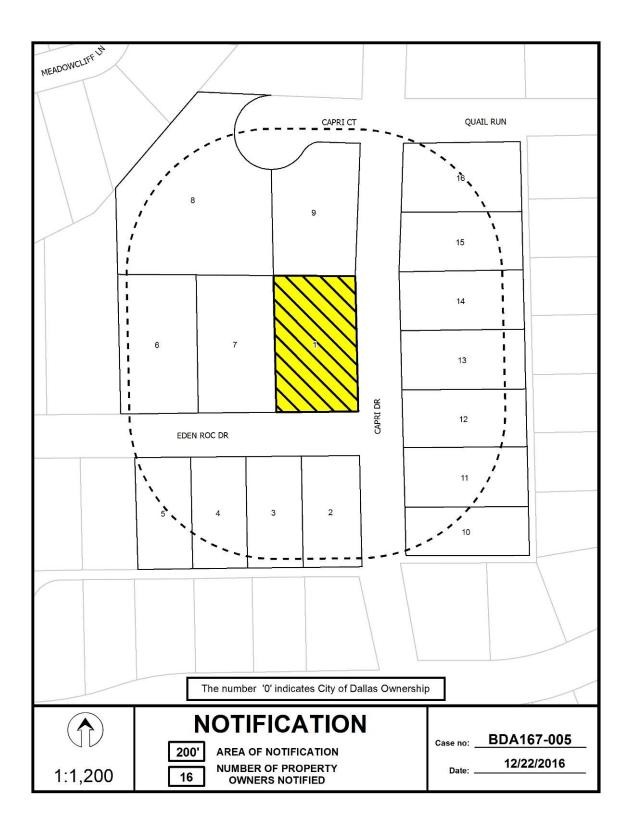
18 £ £.

http://gis.cod/sdc_devdata/

Internal Development Research Site

11/10/2010





Notification List of Property Owners BDA167-005

16 Property Owners Notified

Label #	Address		Owner
1	10845	EDEN ROC DR	WATKINS SHAWN T & JALIE Y
2	10846	EDEN ROC DR	WEST SALLY SHULL &
3	10840	EDEN ROC DR	ROZELL DONA ROSE
4	10834	EDEN ROC DR	KRACH PATRICIA
5	10828	EDEN ROC DR	LOVELL FAMILY LIVING TRUST THE
6	10829	EDEN ROC DR	DAVIE KIMBERLY D
7	10837	EDEN ROC DR	WHITE JOHN THOMAS &
8	8939	CAPRI CT	WOOD MICHAEL C & JILL D
9	8931	CAPRI CT	WHITING MARK R
10	8822	CAPRI DR	LOSEY BARBARA D
11	8828	CAPRI DR	NYE KINDRA &
12	8834	CAPRI DR	LIPSETT JASON S & TIFFANY M
13	8904	CAPRI DR	CALVIN DARRELL
14	8910	CAPRI DR	SMITH JIMMIE D & LINDA S
15	8916	CAPRI DR	THISTLETWAITE BARRY &
16	8924	CAPRI DR	BRINER CHARLES D

FILE NUMBER: BDA167-007(SL)

<u>BUILDING OFFICIAL'S REPORT</u>: Application of Robert Baldwin of Baldwin and Associates for a special exception to the fence standards at 9820 Meadowbrook Drive (AKA 5311 Falls Drive). This property is more fully described as Lot 6, Block 2/5603, and is zoned R-1ac(A), which limits the height of a fence in the front yard to 4 feet. The applicant proposes to construct a 9 foot high fence in a required front yard, which will require a 5 foot special exception to the fence standards.

LOCATION: 9820 Meadowbrook Drive (AKA 5311 Falls Drive)

APPLICANT: Robert Baldwin of Baldwin and Associates

REQUEST:

A request for a special exception to the fence standards related to fence height of 5' is made to construct and maintain a fence/gate higher than 4' in the front yard setback (an 8' high wrought iron fence with 8.5' high cast stone columns with a 9' high open wrought iron gate) on a site that is being developed with a single family home.

STANDARD FOR A SPECIAL EXCEPTION TO FENCE STANDARDS:

Section 51A-4.602 of the Dallas Development Code states that the board may grant a special exception to the fence standards when, in the opinion of the board, the special exception will not adversely affect neighboring property.

STAFF RECOMMENDATION:

No staff recommendation is made on this or any request for a special exception to the fence standards since the basis for this type of appeal is when in the opinion of the board, the special exception will not adversely affect neighboring property.

BACKGROUND INFORMATION:

Zoning:

Site: R-1ac(A) (Single family district 1 acre)
North: R-1ac(A) (Single family district 1 acre)
South: R-1ac(A) (Single family district 1 acre)
East: R-1ac(A) (Single family district 1 acre)
West: R-1ac(A) (Single family district 1 acre)

Land Use:

The subject site is developed with being a single family home. The areas to the north, south, east, and west are developed with single family uses.

Zoning/BDA History:

1. BDA090-070, Property located at 5306 Falls Road (the property south of the subject site)

On June 16, 2010, the Board of Adjustment Panel B granted a request for special exception to the fence height regulations of 4' 6" and imposed the submitted revised site plan/elevation dated 6-10-10 as a condition. The case report stated that the requests focused on constructing and maintaining an 8' high "masonry/wrought iron" fence/wall (5' wrought iron atop a 3' masonry base) in the site's Falls Road front yard setback, and an alternating 8' high solid masonry or stone fence wall with an 8' high wrought iron fence in the site's Meadowbrook Drive front yard setback.. The site is currently developed with a single family home that appears from the submitted site plan to be planned for demolition. A fence height special exception of 4' 6" is requested to account for columns and gates (a pedestrian gate on Falls Road, a vehicular gate on Meadowbrook Drive) that would reach 8' 6" in height in both front yard setbacks.

BDA134-050, Property at 5322
 Falls Road (the lot southeast of the subject site)

On May 21, 2014, the Board of Adjustment Panel B granted a request for special exception to the fence height regulations of 4' and imposed the submitted full site plan and partial site/full elevation as a condition. The case report stated that the request was made to construct and maintain an approximately 7' 6" high open iron fence and gate with 8' high stucco columns in the 40' front yard setback on a site that is being developed with a single family home/use.

3. BDA 089-106, Property at 5405 Falls Road (two lots east of the subject site)

On September 14, 2009, the Board of Adjustment Panel C granted a request for special exception to the fence height regulations of 4' 10" and imposed the submitted site plan and elevation as a condition. The case report stated that the request were made in conjunction with constructing and maintaining the following in the site's 40' front yard setback on a site being developed with a single family home: a 5' 4" high open ornamental iron fence with 5' 8" high brick columns; and a 6' 6" high iron gate flanked by two, 8' 10" high brick entry columns and solid brick entry wing walls (each about 12' in length) ranging in height from 6' 2" - 7' 2".

GENERAL FACTS/STAFF ANALYSIS:

- This request for a special exception to the fence standards related to fence height of 5' focuses on constructing and maintaining an 8' high wrought iron fence with 8.5' high cast stone columns with a 9' high open wrought iron gate on a site that is being developed with a single family home.
- The subject site is zoned R-1ac(A).
- The Dallas Development Code states that in all residential districts except multifamily districts, a fence may not exceed 4' above grade when located in the required front yard.
- The site is located at the northeast corner of Falls Road and Meadowbrook Drive.
- The subject site has one 40' front yard setback along Falls Road (the shorter of the two frontages of the subject site which is always a front yard in this case) and a side setback along Meadowbrook Drive (the longer of the two frontages) where there is no continuity of a front yard setback to be maintained along Meadowbrook Drive to the north. The property to the north of the subject site fronts northward to Edlen Drive and does not require a special exception.
- The applicant has submitted a site plan and elevation of the proposal with notations indicating that the proposal reaches a maximum height of 9'.
- The following additional information was gleaned from the submitted site plan:
 - The proposal over 4' in height in the front yard setback is represented as being approximately 200' in length parallel to Falls Road.
 - The proposal is represented as being located approximately on the front lot line or approximately 20' from the pavement line.
- Two single family lots front the proposed fence. Each of these lots has a fence in the
 front yard that appears to have been the result of special exceptions granted by the
 Board in 2010 and 2014. The fence directly south is an approximately 8' high
 masonry/wrought iron fence, and the fence southeast is an approximately 7.5' high
 open metal fence.

- The Board Administrator conducted a field visit of the site and surrounding area and noted one other fence in addition to the fences previously mentioned that appeared to be above 4' in height and located in a front yard setback. As approximately 6' high open metal fence is located 2 lots east of the subject site. This fence appears to be the result of a special exception granted by the Board in 2009.
- As of January 6, 2017, no letters had been submitted in support of or in opposition to the request.
- The applicant has the burden of proof in establishing that the special exception to the fence standards related to fence height of 5' will not adversely affect neighboring property.
- Granting this special exception with a condition imposed that the applicant complies
 with the submitted site plan and elevation would require the proposal exceeding 4' in
 height to be constructed and maintained in the location and of the heights and
 materials as shown on these documents.

Timeline:

September 23, 2016: The applicant submitted an "Application/Appeal to the Board of Adjustment" and related documents which have been included as part of this case report.

December 7, 2016: The Board of Adjustment Secretary randomly assigned this case to Board of Adjustment Panel A.

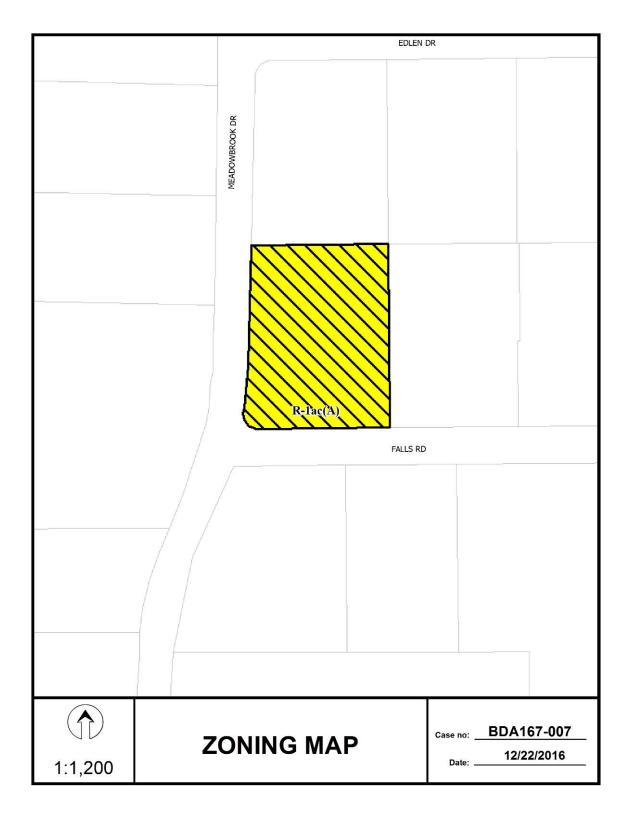
December 7, 2016: The Board Administrator emailed the applicant the following information:

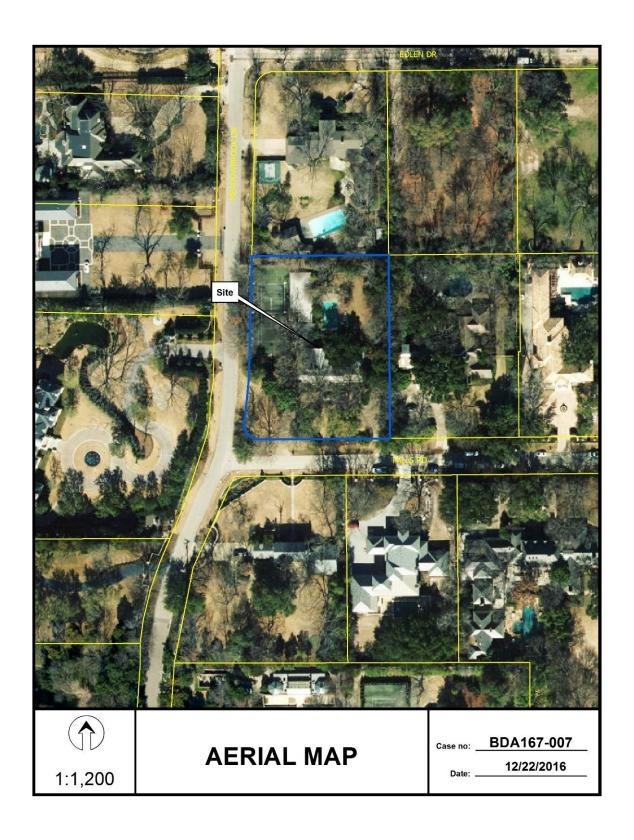
- an attachment that provided the public hearing date and panel that will consider the application; the December 28th deadline to submit additional evidence for staff to factor into their analysis; and the January 6th deadline to submit additional evidence to be incorporated into the Board's docket materials;
- the criteria/standard that the board will use in their decision to approve or deny the request; and
- the Board of Adjustment Working Rules of Procedure pertaining to documentary evidence.

January 3, 2017:

The Board of Adjustment staff review team meeting was held regarding this request and the others scheduled for the January public hearings. Review team members in attendance included: the Sustainable Development and Construction Assistant Director, the Sustainable Development and Construction Assistant Director Engineering, the Board of Adjustment Chief Planner, the Building Inspection Chief Planner, the Board Administrator, the Building Inspection Senior Plans Examiner/Development Code Specialist, the Chief Arborist, the Sustainable Development and Construction Department Senior Planner, and the Assistant City Attorney to the Board.

No review comment sheets were submitted in conjunction with this application.







APPLICATION/APPEAL TO THE BOARD OF ADJUSTMENT

	Case No.: BDA 167-007
Data Relative to Subject Property:	Date: September 23, 2016
Location address: 5311 Falls Road- 9820 Mezdow k	Zoning District: R1-ac(A)
Lot No.: 6 Block No.: 2/5603 Acreage: 1	acre Census Tract: 206.00
Street Frontage (in Feet): 1) 176 ft 2) 250 ft 3)	4)5)
To the Honorable Board of Adjustment :	North
Owner of Property (per Warranty Deed): 9820 Meadowbroo	ok LLC
Applicant: Rob Baldwin, Baldwin Associates	Telephone: 214-824-7949
Mailing Address: 3904 Elm Street Suite B Dallas TX	Zip Code: _75226
E-mail Address: rob@baldwinplanning.com	
Represented by: Rob Baldwin, Baldwin Associates	Telephone: 214-824-7949
Mailing Address: 3904 Elm Street Suite B Dallas TX	Zip Code: _75226
E-mail Address: <u>rob@baldwinplanning.com</u>	
Affirm that an appeal has been made for a Variance, or Spetto allow a 9 feet tall fence in a required front yard	cial Exception X, of 5 feet to the
Application is made to the Board of Adjustment, in accordance Development Code, to grant the described appeal for the follow The proposed fence will not adversely impact surroundir four feet in height exist in the immediate area.	ving reason:
Note to Applicant: If the appeal requested in this application permit must be applied for within 180 days of the date of the pecifically grants a longer period. Affidavit	n is granted by the Board of Adjustment, a final action of the Board, unless the Board
Before me the undersigned on this day personally appeared	
who on (his/her) oath certifies that the above statement consuledge and that he/she is the owner/or principal/or property.	
Respectfully submitted:	
ath	(Affiant/Applicant's signature)
subscribed and sworn to before me this 9th day of No	
Rev. 08-01-11) MICHELE ELIZABETH STOY Notary Public, State of Toxas	otary Public in and for Dallas County, Texas

BDA 167-007

Comm. Expires 07-20-20208 Notary ID 130747076

Chairman
19
Remarks
Appeal wasGranted OR Denied
Date of Hearing
MEMORANDUM OF ACTION TAKEN BY THE BOARD OF ADJUSTMENT

Building Official's Report

I hereby certify that

Robert Baldwin

did submit a request

for a special exception to the fence height regulations


at

9820 Meadowbrook Drive (AKA: 5311 Falls Drive)

BDA167-007. Application of Robert Baldwin for a special exception to the fence height regulations at 9820 Meadowbrook Drive. This property is more fully described as Lot 6, Block 2/5603, and is zoned R-1ac(A), which limits the height of a fence in the front yard to feet. The applicant proposes to construct a 9 foot high fence in a required front yard, which will require a 5 foot special exception to the fence regulation.

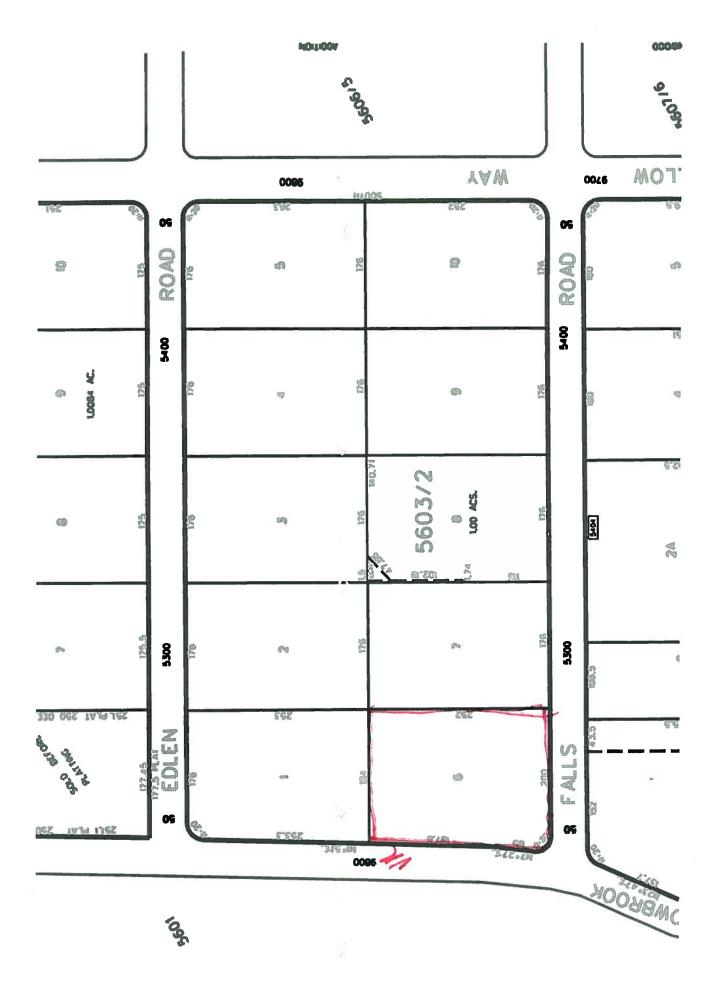
Sincerely,

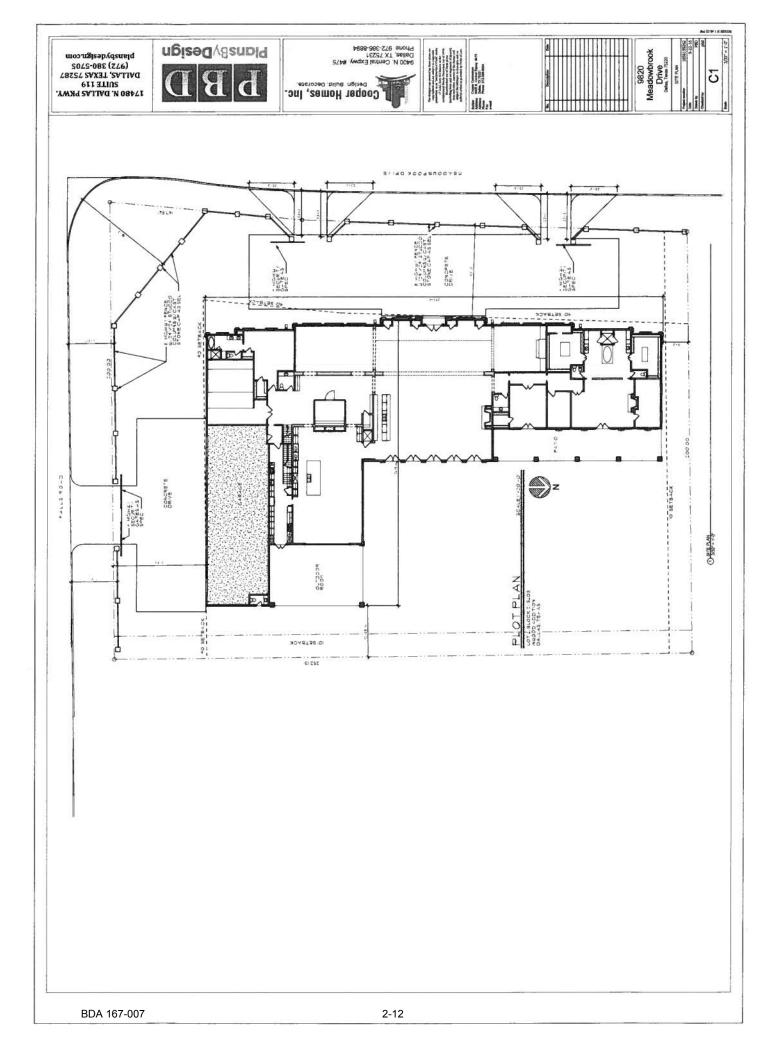
Philip Sikes, Building Official

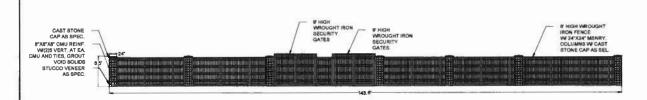





1:2,400



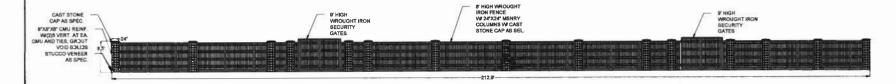




TALLS ROAD FENCE AND GATE ELEVATION SCALE: 1'-1/2" = 1'-0"



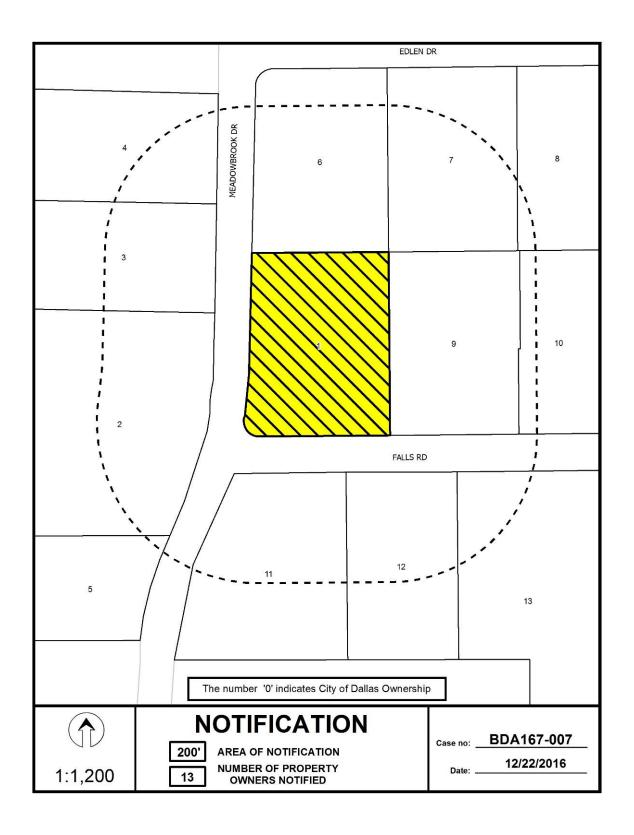
1b INTERSECTION CORNER ELEVATION SCALE: 1'-1/2" = 1'-0"



MEADOWBROOK DRIVE FENCE AND GATE ELEVATION

SCALE: 1'-1/2" = 1'-0"

1 FENCE & GATE ELEVATIONS SCALE: 1'-1/2" = 1'-0"



Notification List of Property Owners BDA167-007

13 Property Owners Notified

Label #	Address		Owner
1	5311	FALLS RD	AMERICAN ESCROW CO TRUSTEE
2	9807	MEADOWBROOK DR	BARRETT NONA & RICHARD 2013 TR
3	9821	MEADOWBROOK DR	NETZER SHULA & AHARON
4	9831	MEADOWBROOK DR	PAULSON ROY STEVEN &
5	9741	MEADOWBROOK DR	AARON STEVEN L & CAROL R
6	5310	EDLEN DR	WALKER REID S & STACEY S
7	5326	EDLEN DR	GSSG HOLDINGS LC
8	5400	EDLEN DR	ALLEN HENRY &
9	5323	FALLS RD	ROBINSON JEFFREY M
10	5405	FALLS RD	WILSON CHARLES
11	5306	FALLS RD	WARREN KELCY
12	5322	FALLS RD	JOHNSON WHITAKER M & DEBRA B
13	5404	FALLS RD	MUSSELMAN JAMES C

FILE NUMBER: BDA167-009(SL)

<u>BUILDING OFFICIAL'S REPORT</u>: Application of E. Lee Roth for a variance to the front yard setback regulations at 1545 W. Colorado Boulevard. This property is more fully described as Lot 7 & part of Lot 8, Block 8/3826, and is zoned CD 13 (Subarea 1), which requires a minimum front yard setback equal to the average of the front yards of the houses on the contiguous lots. The applicant proposes to construct and maintain structures and provide a 0 foot front yard setback, which will require a 74 foot 7 inch variance to the front yard setback regulations.

LOCATION: 1545 W. Colorado Boulevard

APPLICANT: E. Lee Roth

REQUEST:

A request for a variance to the front yard setback regulations of 74' 7" is made to construct and maintain a fountain structure and fence on a property developed with a single family home, which, according to the submitted site plan, would be located 5' from one of the site's two front property lines (Olympia Drive) or 69' 5" into the 74' 7" Olympia Drive front yard setback.

STANDARD FOR A VARIANCE:

The Dallas Development Code Section 51A-3.102(d)(10) specifies that the board has the power to grant variances from the front yard, side yard, rear yard, lot width, lot depth, lot coverage, floor area for structures accessory to single family uses, height, minimum sidewalks, off-street parking or off-street loading, or landscape regulations provided that the variance is:

- (A) not contrary to the public interest when, owing to special conditions, a literal enforcement of this chapter would result in unnecessary hardship, and so that the spirit of the ordinance will be observed and substantial justice done;
- (B) necessary to permit development of a specific parcel of land that differs from other parcels of land by being of such a restrictive area, shape, or slope, that it cannot be developed in a manner commensurate with the development upon other parcels of land with the same zoning; and
- (C) not granted to relieve a self created or personal hardship, nor for financial reasons only, nor to permit any person a privilege in developing a parcel of land not permitted by this chapter to other parcels of land with the same zoning.

STAFF RECOMMENDATION:

Approval, subject to the following condition:

• Compliance with the submitted site plan is required.

Rationale:

- Staff concluded that the subject site is unique and different from most lots zoned CD
 13 given its slope, its irregular shape, and restrictive area caused by it having two
 front yard setbacks. The subject site has a number of physical site constraints that
 preclude the applicant from developing it in a manner commensurate with
 development found on other similarly zoned CD 13 properties that are flat,
 rectangular in shape, and with one front yard setback.
- Granting the variance would not be contrary to public interest if the Board imposes the submitted site plan as a condition since the features on this plan represent no structure closer than 5' from the Olympia Drive front property line which is the required rear yard setback in this zoning district.

BACKGROUND INFORMATION:

Zoning:

Site: CD 13 (Conservation District)
North: CD 13 (Conservation District)
South: CD 13 (Conservation District)
East: CD 13 (Conservation District)
West: CD 13 (Conservation District)

Land Use:

The subject site is developed with a single family home structure/use. The areas to the north, south, east, and west are developed with single family uses.

Zoning/BDA History:

 BDA056-224, Property located at 1541 W. Colorado Boulevard (the lot east of the subject site)

On October 17, 2006, the Board of Adjustment Panel A granted requests for the front yard variances to setback regulations of 19' and to the off-street parking regulations of 14', and imposed the submitted site plan as a condition to both requests, and additionally imposed the following conditions to the parking variance: an automatic garage door must be installed and maintained in working order at all times; and at no time may the area in front of the garage be utilized for the parking of vehicles. The case report stated that the requests were made to construct a detached accessory garage structure on a site developed with a single family use.

GENERAL FACTS /STAFF ANALYSIS:

- The request for variance of 74' 7" focuses on constructing and maintaining an approximately 36 square foot fountain structure and fence on the site developed with an single family use/structure, which, according to the submitted site plan, would be located as close as 5' from one of the site's two front property lines (Olympia Drive) or 69' 5" into the 74' 7" Olympia Drive front yard setback.
- The subject site is zoned CD 13.
- The subject site is located between Olympia Drive on the north and West Colorado Boulevard on the south. Regardless of how the existing single family structure on the site is oriented to front south to West Colorado Boulevard and to back northward to Olympia Drive, the site has two front yard setbacks since the code states that if a lot runs from one street to another and has double frontage, a required front yard must be provided on both streets.
- CD 13 states that the minimum front yard must equal the average of the front yards of the houses on contiguous lots.
- The submitted site plan represents that the West Colorado Boulevard front yard setback is 30.5' and that the Olympia Drive front yard setback is the average of 76' on the east and 73' 4" on the west or 74' 7".
- The application states that a variance of 74' 7" to the front yard setback line is requested. The Building Official's report states that the applicant proposes to construct and maintain a structure and provide a 0 foot front yard setback. The submitted site plan represents that a 5' setback is provided on the north/Olympia Drive side of the subject site.
- The site plan represents that a fence, a fountain, and "residence" is located in the 74' 7" Olympia Drive front yard setback.
- Prior to the creation of CD 13 in 2005, the subject site and surrounding properties had been zoned R-7.5(A) where the front yard setback is 25 feet.
- According to DCAD records, the "main improvement" at 1545 West Colorado Boulevard is a structure built in 1927 with 4,483 square feet of living/total area; and with "additional improvements" listed as a 308 square foot detached quarters and a 440 square foot attached garage.
- It appears that the existing residence on the subject site that is located in the 74' 7" Olympia Drive front yard setback is a nonconforming structure.
- The code defines nonconforming structure as a structure that does not conform to the regulations of the code, but which was lawfully constructed under the regulations in force at the time of construction.
- The code states that the right to rebuild a nonconforming structure ceases if the structure is destroyed by the intentional act of the owner or the owner's agent.
- The applicant request for a variance to the front yard setback regulations is only to locate and maintain the proposed fountain and fence in the Olympia Drive front yard setback, and not to remedy/address the nonconforming aspect of the existing nonconforming structure that is located in this setback.
- The site is sloped, somewhat irregular in shape, and according to the application is
 0.4 acres (or approximately 17,400 square feet) in area. The site has two front yard

setbacks and two side yard setbacks. Most lots in CD 13 have one front yard setback, one rear yard setback, and two side yard setbacks.

- The applicant has the burden of proof in establishing the following:
 - That granting the variance to the front yard setback regulations will not be contrary to the public interest when, owing to special conditions, a literal enforcement of this chapter would result in unnecessary hardship, and so that the spirit of the ordinance will be observed and substantial justice done.
 - The variance to front yard setback regulations are necessary to permit development of the subject site that differs from other parcels of land by being of such a restrictive area, shape, or slope, that the subject site cannot be developed in a manner commensurate with the development upon other parcels of land in districts with the same CD 13 zoning classification.
 - The variance to front yard setback regulations would not be granted to relieve a self created or personal hardship, nor for financial reasons only, nor to permit any person a privilege in developing this parcel of land (the subject site) not permitted by this chapter to other parcels of land in districts with the same CD 13 zoning classification.
- If the Board were to grant the request, imposing a condition whereby the applicant must comply with the submitted site plan, the structures in the front yard setback would be limited to that what is shown on the submitted plan a structure that is located no closer than 5' from the Olympia Drive front property which is the required rear yard setback in CD 13.

Timeline:

November 18, 2016: The applicant submitted an "Application/Appeal to the Board of Adjustment" and related documents which have been included as part of this case report.

December 7, 2016: The Board of Adjustment Secretary randomly assigned this case to Board of Adjustment Panel A.

December 7, 2016: The Board Administrator emailed the applicant the following information:

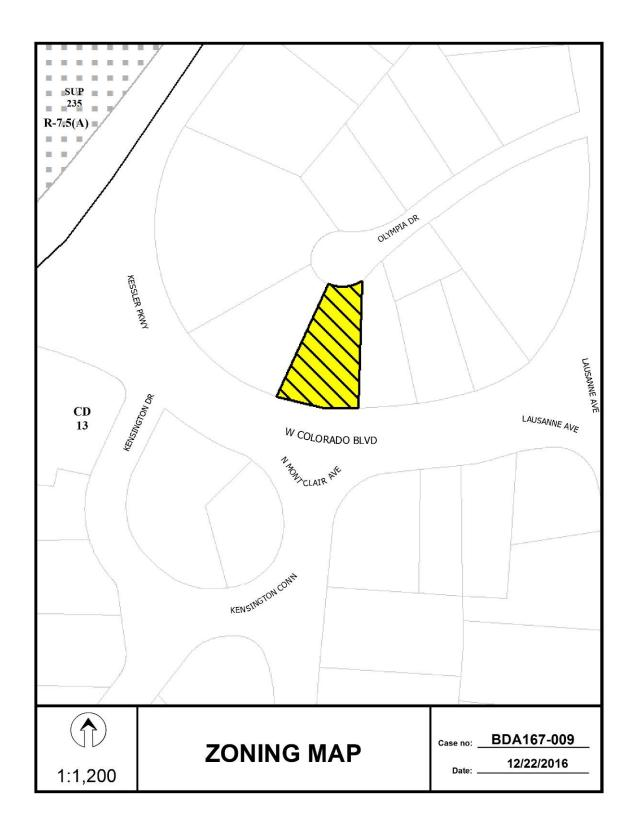
- an attachment that provided the public hearing date and panel that will consider the application; the December 28th deadline to submit additional evidence for staff to factor into their analysis; and the January 6th deadline to submit additional evidence to be incorporated into the Board's docket materials;
- the criteria/standard that the board will use in their decision to approve or deny the request; and
- the Board of Adjustment Working Rules of Procedure pertaining to documentary evidence.

January 3, 2017:

The Board of Adjustment staff review team meeting was held regarding this request and the others scheduled for the January public hearings. Review team members in attendance included: the Sustainable Development and Construction Assistant Director, the Sustainable Development and Construction Assistant Director Engineering, the Board of Adjustment Chief Planner, the Building Inspection Chief Planner, the Board Administrator, the Building Inspection Senior Plans Examiner/Development Code Specialist, the Chief Arborist, the Sustainable Development and Construction Department Senior Planner, and the Assistant City Attorney to the Board.


January 6, 2017:

The Sustainable Development and Construction Department Districts Senior Planner emailed Conservation the Board Administrator the following comments: "It is the opinion of the Senior Conservation District Planner that the variance to the front yard setback for 1545 W Colorado would not adversely affect neighboring properties and is consistent with existing conditions for the vast majority of the Kessler Park Conservation District. Because the property has a frontage on both West Colorado Boulevard and Olympia Drive, it is encumbered with two front vards, which makes the development of what is commonly used as the back yard impossible. Only six lots in the district, all of which are adjacent to the property at 1545 W Colorado, exhibit the same issue. At its establishment, the Conservation District Ordinance did not take these lots in account separately to allow for their future development. The front yard setback variance is necessary to allow what is commonly used as the back yard of the lot to be developed in a manner commensurate with the back yards of other lots located in the district."



3-6

BDA 167-009





APPLICATION/APPEAL TO THE BOARD OF ADJUSTMENT

	Case No.: BDA 167-009
Data Relative to Subject Property:	Date:
Location address: 1545 W. Colorado Blvd.	Zoning District: <u>CD13 (Sub a 1</u>)
Lot No.: 7/8 Block No.: 8/3826 Acreage: 0.4	Census Tract: 44,00
Street Frontage (in Feet): 1) //5 ./5 2) 47.97 3)	4) 5) (
To the Honorable Board of Adjustment:	210
Owner of Property (per Warranty Deed): Hark Anders	on : Luy Beth Anderson
Applicant: E. Lee Both	Telephone: <u>214-215-4</u> 153
Mailing Address: 15/8 Baxtershire Dr.	Zip Code: _ 75230
E-mail Address: rdlae.mac.com	=
Represented by:	Telephone:
Mailing Address:	Zip Code:
E-mail Address:	
Affirm that an appeal has been made for a Variance x, or Special Exception to the morth property line adjacent to the March property line adjacent to Application is made to the Board of Adjustment, in accordance with the Development Code, to grant the described appeal for the following reason consensus of the property and, per Consensation District having 2 front yards. Resident is prohibited from a mother typical to a statement of the property and the property	provisions of the Dallas on: He front and rear of 13, is classified as bited from using his
Note to Applicant: If the appeal requested in this application is gran permit must be applied for within 180 days of the date of the final ac specifically grants a longer period. Affidavit	ated by the Board of Adjustment, a tion of the Board, unless the Board
Before me the undersigned on this day personally appeared (Af	fiant/Applicant's name printed)
who on (his/her) oath certifies that the above statements are the knowledge and that he/she is the owner/or principal/or authorize property. Respectfully submitted:	true and correct to his/her best
Subscribed and sworn to before me this day of) June of Dallas County, Texas
THE OF THE PARTY AND THE PARTY	

Date of Hearing Appeal wasGranted OR Denied Remarks															Chairman
---	--	--	--	--	--	--	--	--	--	--	--	--	--	--	----------

Building Official's Report

I hereby certify that

E. Lee Roth

did submit a request

for a variance to the front yard setback regulations

at

1545 W. Colorado Blvd.

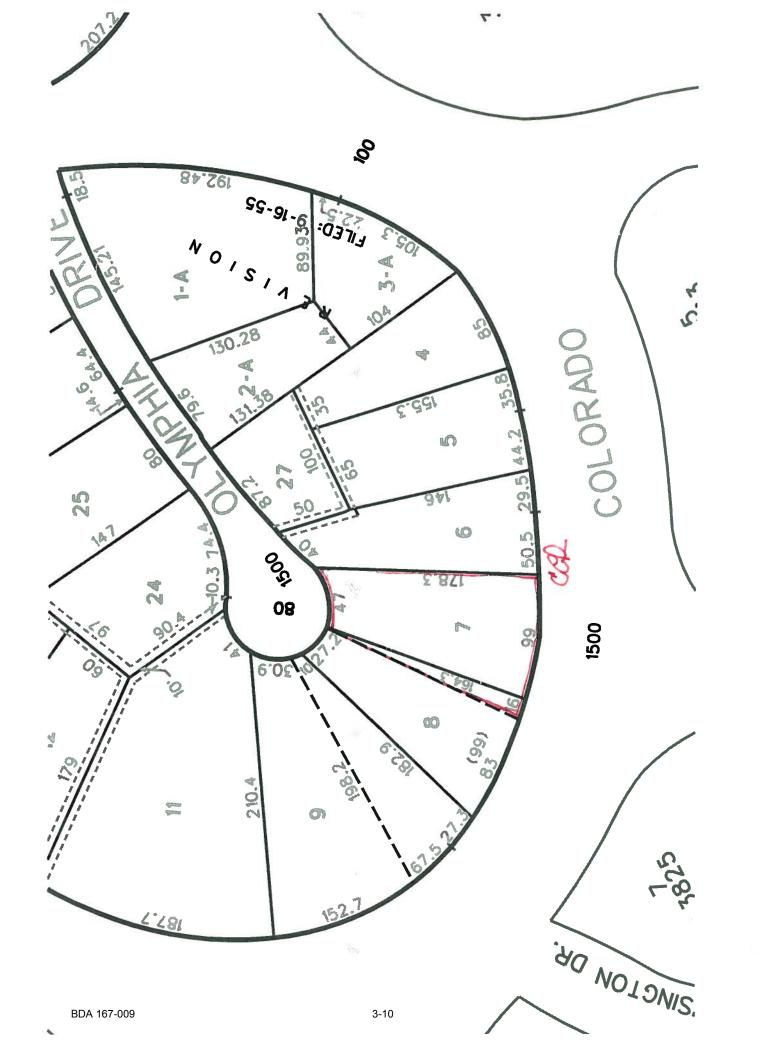
BDA167-009. Application of E. Lee Roth for a variance to the front yard setback regulations at 1545 W. Colorado Blvd. This property is more fully described as Lot 7 & par of Lot 8, Block 8/3826, and is zoned CD-13 (Subarea 1), which requires a minimum front yard setback equal to the average of the front yards of the houses on the contiguous lots. The applicant proposes to construct and maintain a single family residential structure and provide a 0 foot front yard setback, which will require a 74 foot 7 inch variance to the front yard setback regulation.

Sincerely,

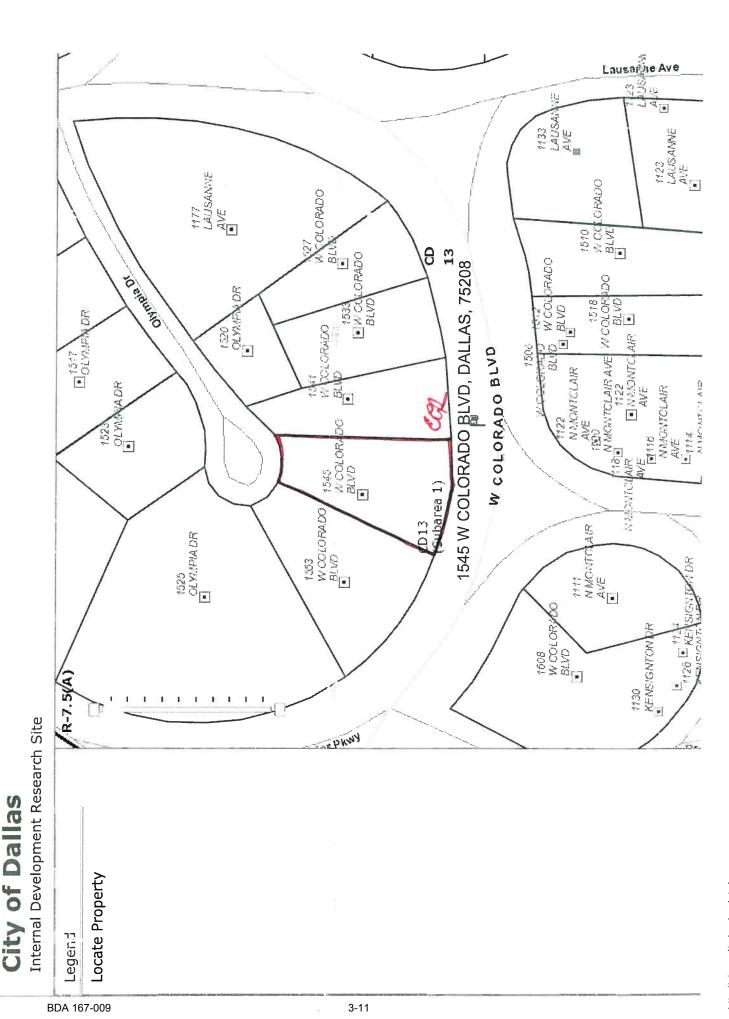
Philip Sikes, Building Official

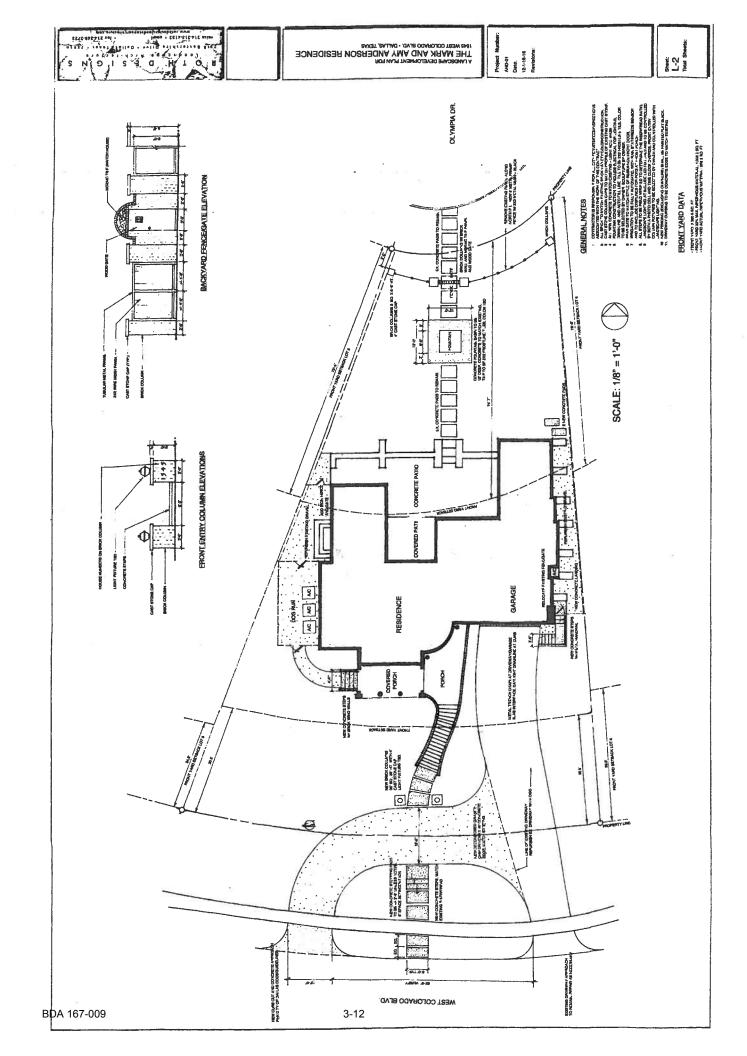
BDA 167-009

3-9



10/ 12/20 10



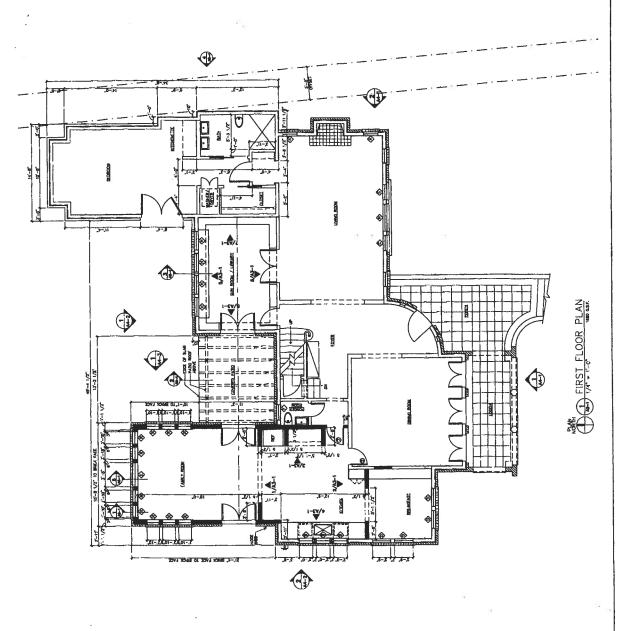




A LANDSCAPE DEVELOPMENT PLAN FOR THE MARK AND ENCY. THE MARK AND AMY ANDERSON RESIDENCY 1845 WEST COLOMAGO SEVEL - DALLAS, TEXAS



Total Sheets:





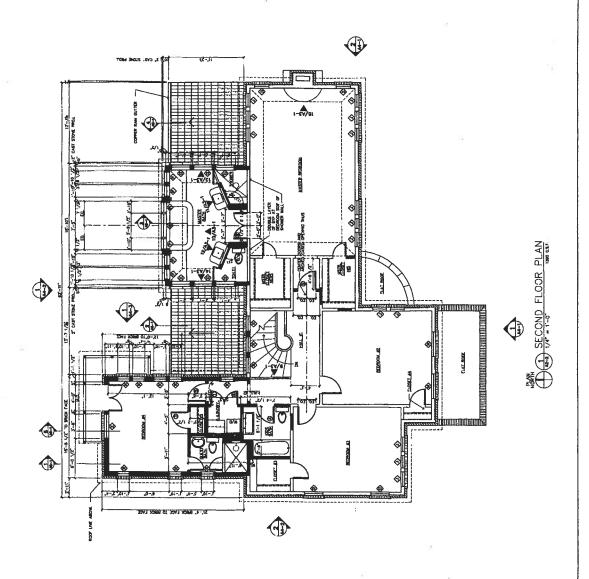
A LANGBOARD BLYD, OMITAS, TEXAS

THE MARK AND ANY ANDERSON RESIDENCE

THE WASH OF THE ANY OF THE ANY AND THE ANY A

Project Number AND-81 Desc. 11-10-18 Perfeions.

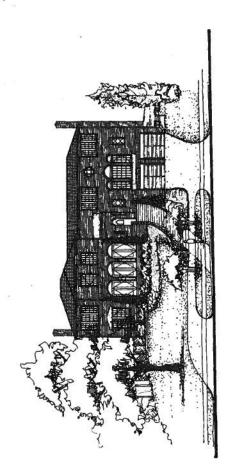
A-2

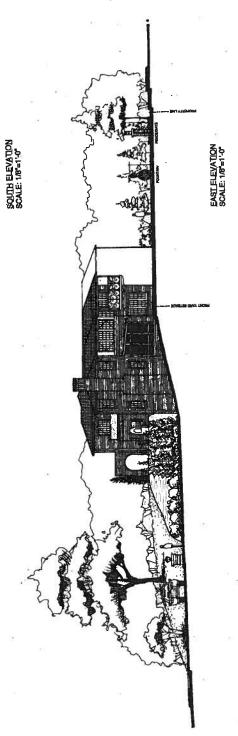


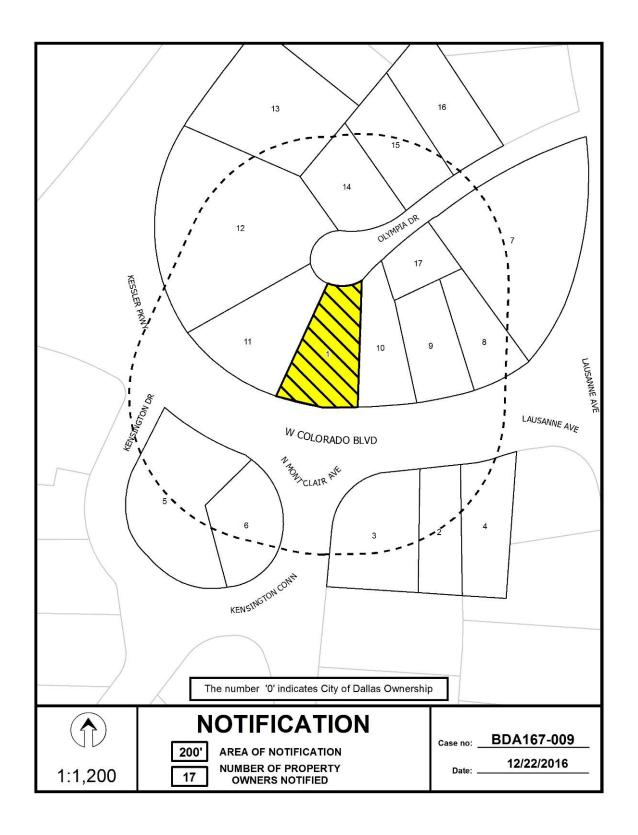




A-3 hu Speek







Notification List of Property Owners BDA167-009

17 Property Owners Notified

Label #	Address		Owner
1	1545	W COLORADO BLVD	TRUBEY BRYAN KERR &
2	1518	W COLORADO BLVD	NANCE MICHAEL W
3	1122	N MONTCLAIR AVE	FOSTER ANNE WHITE &
4	1510	W COLORADO BLVD	COLLIN ROBERT R III &
5	1608	W COLORADO BLVD	TOWNSEND JAMES F III &
6	1111	N MONTCLAIR AVE	WALDMANN DANIEL R &
7	1177	LAUSANNE AVE	SPANN MICHAEL G &
8	1527	W COLORADO BLVD	SALINAS SANTIAGO
9	1533	W COLORADO BLVD	SCHWEGMANN CHRISTOPHER J & SHELBI L
10	1541	W COLORADO BLVD	SMITH CYNTHIA CARPENTER
11	1553	W COLORADO BLVD	LINIADO MARK E & AMY
12	1525	OLYMPIA DR	GOSSARD WAYNE H
13	2322	KESSLER PKWY	ROACH PAUL ALTON & RHONDA ELAINE HARRIS
14	1523	OLYMPIA DR	CHARHON DEVIN &
15	1517	OLYMPIA DR	STUNDINS KARL A
16	1511	OLYMPIA DR	DUGGER SCOTT O & RHONDA
17	1520	OLYMPIA DR	MOORE WINFIELD &