### ZONING BOARD OF ADJUSTMENT, PANEL C MONDAY, MARCH 19, 2018 AGENDA

BRIEFING	5ES 1500 MARILLA STREET DALLAS CITY HALL	11:30 A.M.							
PUBLIC HEARING	COUNCIL CHAMBERS	1:00 P.M.							
•	Neva Dean, Assistant Director Steve Long, Board Administrator/ Chief Planner Oscar Aguilera, Senior Planner								
	MISCELLANEOUS ITEM								
	Approval of the February 22, 2018 Board of Adjustment Panel C Public Hearing Minutes	M1							
	UNCONTESTED CASES								
BDA178-030(SL)	1520 Olympia Drive  REQUEST: Application of Winfield Moore, represented by Chris Bowers, for a variance to the front yard setback regulations	1							
BDA178-032(OA)	10564 Lennox Lane REQUEST: Application of Eric Einsenberg, represented by Bob Mirabito, for special exceptions to the visual obstruction regulations	2							
REGULAR CASE									
BDA178-034(SL)	8457 San Benito Way  REQUEST: Application of Robert Baldwin of Baldwin and Associates for a variance to the front yard setback regulations	3							

### **EXECUTIVE SESSION NOTICE**

A closed executive session may be held if the discussion of any of the above agenda items concerns one of the following:

- 1. seeking the advice of its attorney about pending or contemplated litigation, settlement offers, or any matter in which the duty of the attorney to the City Council under the Texas Disciplinary Rules of Professional Conduct of the State Bar of Texas clearly conflicts with the Texas Open Meetings Act. [Tex. Govt. Code §551.071]
- 2. deliberating the purchase, exchange, lease, or value of real property if deliberation in an open meeting would have a detrimental effect on the position of the city in negotiations with a third person. [Tex. Govt. Code §551.072]
- 3. deliberating a negotiated contract for a prospective gift or donation to the city if deliberation in an open meeting would have a detrimental effect on the position of the city in negotiations with a third person. [Tex. Govt. Code §551.073]
- 4. deliberating the appointment, employment, evaluation, reassignment, duties, discipline, or dismissal of a public officer or employee; or to hear a complaint or charge against an officer or employee unless the officer or employee who is the subject of the deliberation or hearing requests a public hearing. [Tex. Govt. Code§551.074]
- 5. deliberating the deployment, or specific occasions for implementation, of security personnel or devices. [Tex. Govt. Code §551.076]
- 6. discussing or deliberating commercial or financial information that the city has received from a business prospect that the city seeks to have locate, stay or expand in or near the city and with which the city is conducting economic development negotiations; or deliberating the offer of a financial or other incentive to a business prospect. [Tex Govt. Code §551.087]
- 7. deliberating security assessments or deployments relating to information resources technology, network security information, or the deployment or specific occasions for implementations of security personnel, critical infrastructure, or security devices. [Tex. Govt. Code §551.089]

**FILE NUMBER**: BDA178-030(SL)

BUILDING OFFICIAL'S REPORT: Application of Winfield Moore, represented by Chris Bowers, for a variance to the front yard setback regulations at 1520 Olympia Drive. This property is more fully described as Lot 27, Block 8/3826, and is zoned CD 13, which requires a front yard setback of 31 feet 6 inches. The applicant proposes to construct and maintain a structure and provide a 20 foot 3 inch front yard setback, which will require an 11 foot 3 inch variance to the front yard setback regulations.

**LOCATION**: 1520 Olympia Drive

**APPLICANT**: Winfield Moore

Represented by Chris Bowers

### REQUEST:

A request for a variance to the front yard setback regulations of 11' 3" is made to construct and maintain a "ventless firebox" and "planter/retaining wall" structures on a property developed with a single family home, which, according to the submitted revised site plan, would be located as close as 20' 3" from the front property line or as much as 11' 3" into the 31' 6" front yard setback.

### **STANDARD FOR A VARIANCE**:

Section 51(A)-3.102(d)(10) of the Dallas Development Code specifies that the board has the power to grant variances from the front yard, side yard, rear yard, lot width, lot depth, lot coverage, floor area for structures accessory to single family uses, height, minimum sidewalks, off-street parking or off-street loading, or landscape regulations provided that the variance is:

- (A) not contrary to the public interest when, owing to special conditions, a literal enforcement of this chapter would result in unnecessary hardship, and so that the spirit of the ordinance will be observed and substantial justice done;
- (B) necessary to permit development of a specific parcel of land that differs from other parcels of land by being of such a restrictive area, shape, or slope, that it cannot be developed in a manner commensurate with the development upon other parcels of land with the same zoning; and
- (C) not granted to relieve a self-created or personal hardship, nor for financial reasons only, nor to permit any person a privilege in developing a parcel of land not permitted by this chapter to other parcels of land with the same zoning.

### **STAFF RECOMMENDATION:**

Approval, subject to the following condition:

• Compliance with the submitted revised site plan is required.

### Rationale:

- Staff concluded that the subject site is unique and different from most lots zoned CD
  13 given its irregular shape and restrictive area with approximately 6,000 square feet
  in a zoning district where lots are typically 7,500 square feet. These physical site
  constraints preclude the applicant from developing it in a manner commensurate
  with development found on other similarly zoned CD 13 properties that are
  rectangular in shape and with the typical 7,500 square feet in area.
- Staff concluded that the applicant has shown by submitting a document indicating among other things that the total living area/additional improvements on the subject site at approximately 3,400 square feet is commensurate to that what is found on 14 other properties in the same CD 13 zoning district with approximately 4,400 square feet.
- Granting the variance would not be contrary to public interest if the Board imposes
  the submitted revised site plan as a condition since the features on this plan
  represent the only new structures to be located in the front yard setback is an
  approximately 20 square foot "ventless firebox" structure and "planter/retaining wall"
  structure structures located farther from the front property line than the existing
  nonconforming single family home structure on the site.

### **BACKGROUND INFORMATION:**

### Zoning:

Site: CD 13 (Conservation District)
 North: CD 13 (Conservation District)
 South: CD 13 (Conservation District)
 East: CD 13 (Conservation District)
 West: CD 13 (Conservation District)

### Land Use:

The subject site is developed with a single family home structure/use. The areas to the north, south, east, and west are developed with single family uses.

### **Zoning/BDA History**:

 BDA167-009, Property located at 1545 W. Colorado Boulevard (two lots west of the subject site) On January 17, 2017, the Board of Adjustment Panel A granted a request for variance to the front yard setback regulations of 74' 7", and imposed the submitted site plan as a condition to the request.

The case report stated that the request was made to construct and maintain a fountain structure and fence on a property developed with a single family home, which, according to the submitted site plan, would be located 5' from one of the site's two front property lines (Olympia Drive) or 69' 5" into the 74' 7" Olympia Drive front yard setback.

 BDA056-224, Property located at 1541 W. Colorado Boulevard (the lot west of the subject site)

On October 17, 2006, the Board of Adjustment Panel A granted requests for variances to the front yard setback regulations of 19' and to the off-street parking regulations of 14', and imposed the submitted site plan as a condition to both requests, and additionally imposed the following conditions to the parking variance: an automatic garage door must be installed and maintained in working order at all times: and at no time may the area in front of the garage be utilized for the parking of vehicles. The case report stated that the requests made to construct a detached were accessory garage structure on a site developed with a single family use.

### **GENERAL FACTS /STAFF ANALYSIS:**

- The request for variance to the front yard setback regulations of 11' 3" focuses on constructing and maintaining an approximately 21 square foot "ventless firebox" structure and "planter/retaining wall" structure on the site developed with a single family use/structure, which, according to the submitted revised site plan, would be located as close as 20' 3" from the front property line or as much as 11' 3" into the 31' 6" front yard setback.
- The subject site is zoned CD 13.
- CD 13 states that the minimum front yard must equal the average of the front yards of the houses on contiguous lots.

- The submitted revised site plan existing and proposed structures in the 31' 6" front yard setback – an existing structure that is as close as 17' 7" from the front property line, and a "new 36" tall planter/retaining wall" structure as close as 20' 3" from the front property line.
- According to DCAD records, the "main improvement" at 1520 Olympia Drive is a structure built in 1927 with 2,791 square feet of living/total area; and with "additional improvements" listed as a 400 square foot detached garage, a 230 square foot outbuilding, and an 8 square foot storage space.
- Prior to the creation of CD 13 in 2005, the subject site and surrounding properties had been zoned R-7.5(A) where the front yard setback is 25 feet.
- Because records show that the main improvement/structure on this site was built in the 1920's, it is assumed that the part of the existing structures on the site (house and garage) in the 31' 6" front yard setback are nonconforming structures.
- The code defines nonconforming structure as a structure that does not conform to the regulations of the code, but which was lawfully constructed under the regulations in force at the time of construction.
- The code states that the right to rebuild a nonconforming structure ceases if the structure is destroyed by the intentional act of the owner or the owner's agent.
- The code states that a person may renovate, remodel, repair, rebuild, or enlarge a nonconforming structure if the work does not cause the structure to become more nonconforming as to the yard, lot, and space regulations.
- The submitted revised site plan represents that the front yard setback is 31.5' or 31'
   6" and that the closest new/proposed structure to be located in the front yard setback is the "new 36" tall planter/retaining wall" structure located 20' 3" from the front property line.
- The applicant's request for variance to the front yard setback regulations is only made to located and maintain new structures (firebox and planter/retaining wall structures) in the front yard setback, and not to remedy the existing nonconforming structures (house and garage) in the front yard setback.
- The applicant submitted a comparison table of 14 other nearby properties that appear to be in CD 13. This table represents that the living area and additional improvements on the site is approximately 3,400 square feet while the average of the other 14 living area/additional improvements is approximately 4,400 square feet. The comparison table represents that the subject site is the smallest in area of the other 14 properties.
- The site is generally flat, slightly irregular in shape, and according to the application is 0.1387 acres (or approximately 6,000 square feet) in area. Prior to the creation of CD 13 in 2005, the subject site and surrounding properties had been zoned R-7.5(A) where the typical lot size is 7,500 square feet.
- The applicant has the burden of proof in establishing the following:
  - That granting the variance to the front yard setback regulations will not be contrary to the public interest when, owing to special conditions, a literal enforcement of this chapter would result in unnecessary hardship, and so that the spirit of the ordinance will be observed and substantial justice done.

- The variance to front yard setback regulations are necessary to permit development of the subject site that differs from other parcels of land by being of such a restrictive area, shape, or slope, that the subject site cannot be developed in a manner commensurate with the development upon other parcels of land in districts with the same CD 13 zoning classification.
- The variance to front yard setback regulations would not be granted to relieve a self created or personal hardship, nor for financial reasons only, nor to permit any person a privilege in developing this parcel of land (the subject site) not permitted by this chapter to other parcels of land in districts with the same CD 13 zoning classification.
- If the Board were to grant the request, imposing a condition whereby the applicant must comply with the submitted revised site plan, the structures in the front yard setback would be limited to that what is shown on this plan – new structures that are located as close as 20' 3" from the front property line.
- Note that the applicant is aware that granting the request for a variance to the front yard setback regulations will not provide any relief to the existing nonconforming structures in the this (or any other) required setback since the applicant did not request that the Board consider this aspect as part of this application for a request for a variance to the front yard setback regulations.

### Timeline:

January 23, 2018: The applicant submitted an "Application/Appeal to the Board of Adjustment" and related documents which have been included as part of this case report.

February 12, 2018: The Board of Adjustment Secretary randomly assigned this case to Board of Adjustment Panel C.

February 12, 2018: The Board Administrator emailed the applicant's representative the following information:

- an attachment that provided the public hearing date and panel that will consider the application; the February 28<sup>th</sup> deadline to submit additional evidence for staff to factor into their analysis; and the March 9<sup>th</sup> deadline to submit additional evidence to be incorporated into the Board's docket materials;
- the criteria/standard that the board will use in their decision to approve or deny the request; and
- the Board of Adjustment Working Rules of Procedure pertaining to documentary evidence.

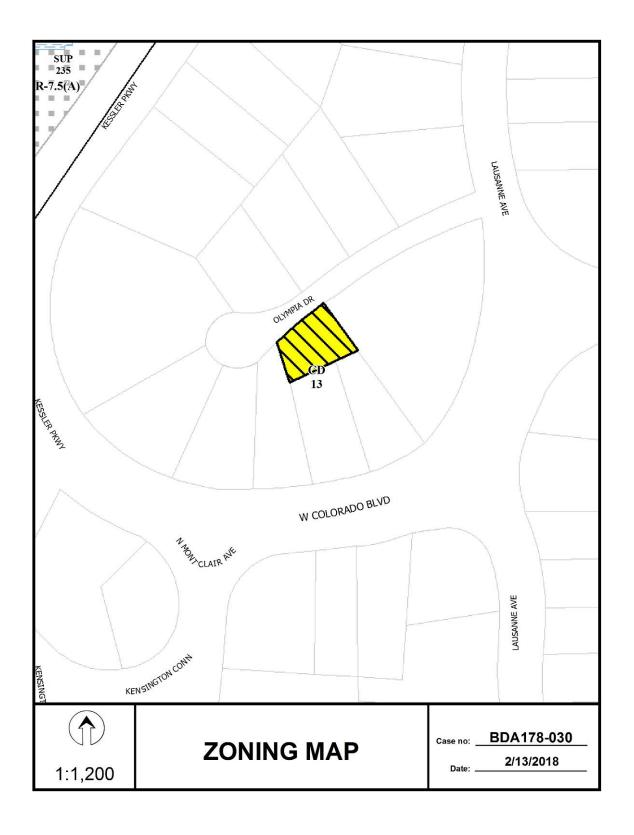
February 15 & 28, 2018


The applicant submitted additional information to staff beyond what was submitted with the original application (see Attachments A, B and C).

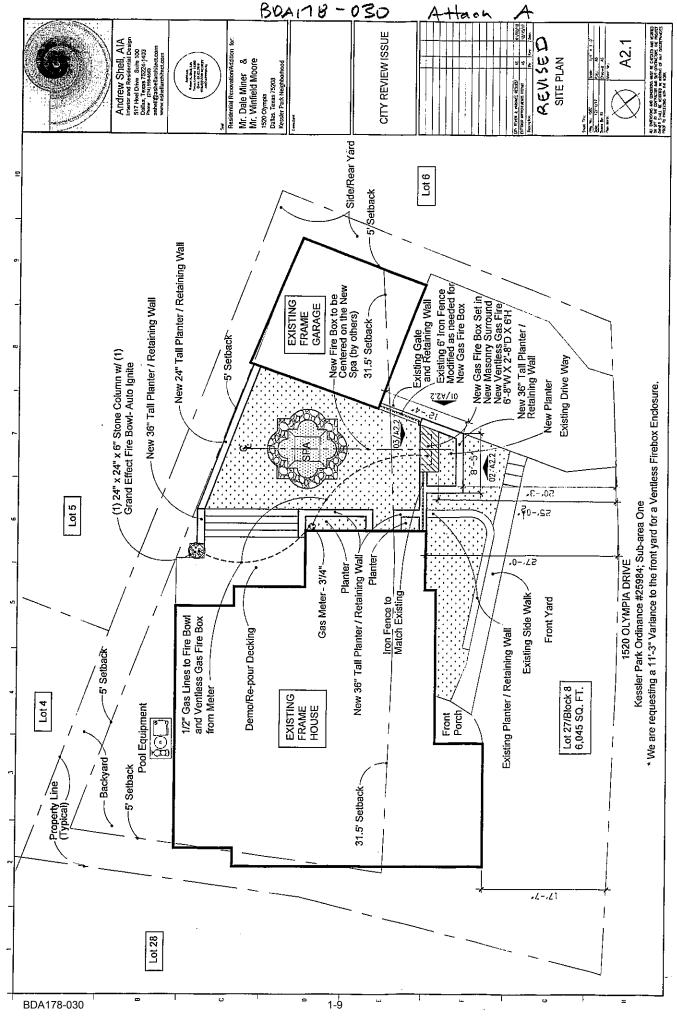
March 6, 2018:

The Board of Adjustment staff review team meeting was held regarding this request and the others scheduled for the March public hearings. Review team members in attendance included: the Sustainable Development and Construction Assistant Director, the Building Official, the Assistant Building Official, the Board of Adjustment Chief Planner/Board Administrator, the Sustainable Development and Construction Conservation District Chief Planner, the Building Inspection Senior Plans Examiner/Development Code Specialist, the Sustainable Development and Construction Project Engineer, the Sustainable Development and Construction Department Senior Planner, and the Assistant City Attorney to the Board.

No review comment sheets were submitted in conjunction with this application.







BDA178-030 Attache B1

Exhibit F

BDA178-030

1-10

BOA178-030 Altich B B2

# Comparision of Nearby Properties to 1520 Olympia Drive

	1	•										. ٠					<u>.                                      </u>			<u></u> .	. <u>.</u> .				כו	_
NONCONFORMING STRUCTURES FYSBS		House and Garage, proposed	m cooy pranter	Brick Fences, Front Yard Fountain	(re-built in FYSB)					Garage; Variance was granted for	rrsb and parking on Olympia Unive	Variance granted for FYSB for	exterior structure on Olympia Drive	and fountain			Garage on side		*							
LOT SIZE in SQR FEET		GOAS	25.00	30,270		8950	3	10695	10463			12439		:	42548	(two	parts)		10811	11509	13600	(two	parts)	16043	18250	
10T 3 in SQ ADDITIONAL IMPROVEMENTS SQFT FEET		638	355C	2220	The second secon	400		1344	549			748					1096		400	276	1600		,	1286	909	
ADDITIONAL IMPROVEMENTS		Detached garage, deck, closet	Basement. Detached garage nool	attached quarters, attached	carport	Detached garage		Detacijeu garage, attached quarte	Room addition and enclosed patio			Detached quarters, attached	garage			Detached quarters, detached	garage, enclosed patío		Enclosed garage	Attached garage	Detached garage and outbuilding			Basement	Attached garage	
LIVING AREA in SQR FEET		2791	6358			2240	33/10	C+00	2440		4600	4483				7	3064			1760	2850			4708	4586	
ADDRESS/LOT	1,000	LSZU Olympia Drive/Lot 27	1177 Lausanne/Lots	1,2,3,28	1527 W. Colorada	Blvd/Lot 4	1533 W Colorado Blvd/Lot 5	45.44 1187 (7.11.	LOGIC W COlorado	פואמ/ רסר פ	1545 W Colorado	Diva/i of 7	Pival LOL /		1525 Ohimaia	Define A man of 1111	Drive/Lots 9 and 11	1523 Olympia Drive	/Lot 24	1517 Olmpia Drive/Lot 25	1511 Olympia	Drive/Lot 26		1203 Lausanne/Lot 22	1209 Lausanne/Lot 23	

## Comparision of Nearby Properties to 1520 Olympia Drive

1234	LIVING AREA in SQR FEET	ADDITIONAL IMPROVEMENTS	AND THE STATE OF T	LOT SIZE in SQR	
	1	CHEMENO	ADDITIONAL IMPROVEMENTS SOFT FEET	PEES	NONCONFORMING STRUCTURES FYSBS
Of sleeply on a	3356	Detached garage and room	882	14560	The second secon
Lausaillie/ DIOCK 10-		addition			Possibly the house/garage on the
					West side
TTTT Tansaune 5	2949	Detached garage	USV	15350	Description the person of the
Block 10-Lot 1	1		OOF.	00707	rossinty the nouse/garage on the
					East side
_	4502	Detached garage and pool	1506	19530	
Blvd/Block 6-Lot 21	·		)» 	)	
	20.0				
	246⊥.8U		957.73		

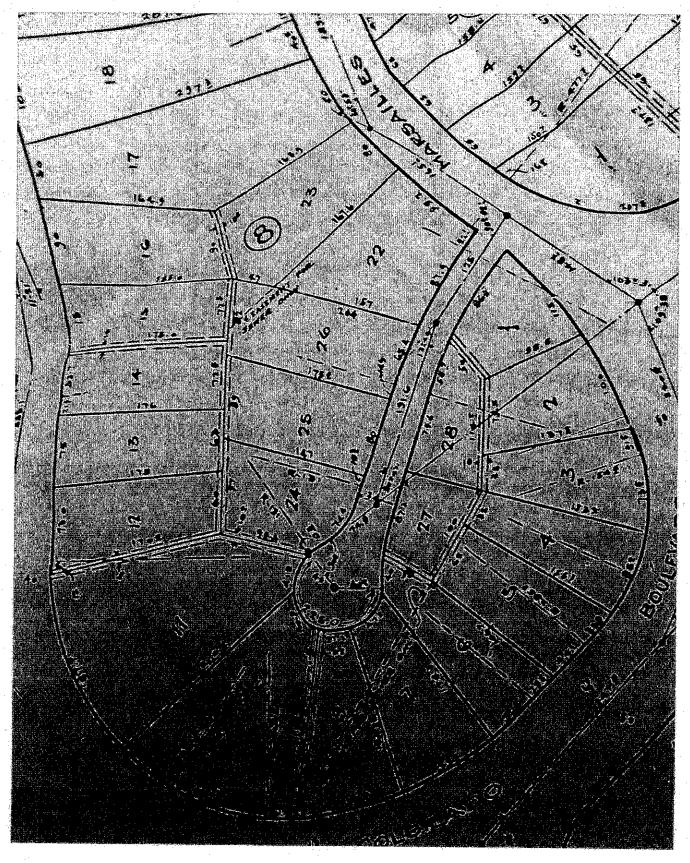
Minimum Lot size prior to Kessler Park CD ORD was 7500 square feet for R-7.5 (A) Minimum Lot size 9000 sqr feet after CD ORD #25984 in 2005

\*The front yard setback of 1520 Olympia increased from 25' in R-7,5 to 31.6' due to the Kessler CD ordinance.

\*Statistical Data provided by DCAD

BDA 178-030 Attach B PS 4





The following websites provide information from various sources regarding the history of Kessler Park.

### https://kesslerneighborsunited.org/history/

Please note paragraph four (4) which references the irregular shape with large lots and winding and circular streets (2018). Retrieved February 28, 2018, Kessler Neighbors United website: https://kesslerneighborsunited.org/history/

### http://www.preservationdallas.org/resources/discover-dallas/kessler-park/

Please note paragraph three (3) sentence three (3) regarding the fact that curved street and irregular shaped lots were purposely created in order to maintain the hilly terrain (2018). Retrieved February 28, 2018, Preservation Dallas website: http://www.preservationdallas.org/resources/discover-dallas/kessler-park/

### https://hewitthabgood.com/kesslerpark

Please note paragraph three (3) sentences two (2) and three (3) regarding the wide range of homes and lot sizes (2017). Retrieved February 28, 2018, Hewitt & Habgood website: https://hewitthabgood.com/kesslerpark

BDAITE -030 Attack C

## Petition in Support of the Request for a Variance from the Front Yard Setback at 1520 Olympia

Olympia and have had an opportunity to discuss and ask questions about the request. I believe that, due to the small and irregular size and shape of the property, the Dallas Board of Adjustment should grant the request. from the front yard setback regulation for 1520 Olympia. I have met with at least one of the owners of 1520 I am familiar with the property at 1520 Olympia, the neighboring properties, and the request for a variance

		2										P.S.	
Signature	Holmer			The Shot	Cholo			SASAM		Ship Mar In		8. 000 2011	
Print address	1527 W-Closus DVO.	1207 N. Willomere	PISN. WIND A FINE	1217 N. WIND MENE	1211 N Windomera	1211 N Windomera	1214 BUILDAY DAVE	15-45 W. ColoRado Blud	1545 V. Colorado Blus	1533 W. Colindo Blat	1511 Olympia Or	1517 Olompia line	ŝ
Print name	XSANTHES SALINAS	280BERT KUCHARSKI	8. BAET ScHUCH	4. KARIN Schuch	5. Chad Batch	6. Jasun Gravis	T. John Warran	8. Amy Anderson	9. Mark Anhuson	10. Shelly Barnhouse	A. Scott Ougas	12. Jen RURN	

## Petition in Support of the Request for a Variance from the Front Yard Setback at 1520 Olympia

Olympia and have had an opportunity to discuss and ask questions about the request. I believe that, due to the from the front yard setback regulation for 1.520 Olympia. I have met with at least one of the owners of 1.520 small and irregular size and shape of the property, the Dallas Board of Adjustment should grant the request. l am familiar with the property at 1520 Olympia, the neighboring properties, and the request for a variance

Signature	X. Clavia Charabac.		V. Dewin On whom	<u>)</u> (1)	choldter worth	Jr. 4 1. 21	& Clark Salinks	A Partie of the second of the	MINION MISSION	JAN 20	ve Las Year	n Katha Bus	
Print address	1523 0 WIMMIR T	4576	1603 olympia D	1939 M. Chylada	4923 W. Haynover	= 23/6 Kessler	2316 Kesder	20 15 11 0 June	r 1541 W. COLOGENDO BILL	151	1214 Bellesu Drive	1410 /AKIMO &	
Print name	I. Closive Charhon	A. Shella B. Rice	3. Devin Charlon	A Childwea Sample	S. and Butterworth	B. Sur, Me Nick	1. Oak Solivits	8. Khonda Dug ag	SCOLLED CORPORTER	10. KARL STUNDINS	11. Jacob Kearns	2. Kithy Health	



### APPLICATION/APPEAL TO THE BOARD OF ADJUSTMENT

	Case No.: BDA (8-030
	Data Relative to Subject Property:  Date: 1-23-18
	Location address: 1520 Olympia Drive Dallas Zoning District: CD13 (SUBARRA 1)
	Lot No.: 27 Block No.: 8/3826 Acreage: 1387 Census Tract: 44.00
	Street Frontage (in Feet): 1) 87.2 2) 3) 4) 5)
	To the Honorable Board of Adjustment :
	Owner of Property (per Warranty Deed): Winfield Move
	Applicant: Winfield Moore Telephone: 214,642.1733
	Mailing Address: 1520 Olympia Drile Dallas Zip Code: 75208
	E-mail Address: wmfred moone @ yahoo.com
	Represented by: Chris Bowers Telephone: Telephone: 14. 202, 9265
	Mailing Address: 1800 Valley VIEW Ln Ste. 360 Farmers Branch Zip Code: 75234
	E-mail Address: chris @ mikloslegal. com
	Affirm that an appeal has been made for a Variance of Special Exception, of 11'3" to the minimum 31'6" front yard set back required by section 36(1) A the Kensly Park Conservation District Ordinary to authorize and Application is made to the Board of Adjustment, in accordance with the provisions of the Dallas Development Code, to grant the described appeal for the following reason:  Due to the extremely restricted area (\$13e) and restrictive and irrugular shape of the let in comparison to contiguous and reignificants. We are unable to develop our property in a same young classification.  Note to Applicant: If the appeal requested in this application is granted by the Board of Adjustment, a permit must be applied for within 180 days of the date of the final action of the Board, unless the Board specifically grants a longer period.
	specifically grants a longer period.  Affidavit
	Before me the undersigned on this day personally appeared WMFRL WOVE
	who on (his/her) oath certifies that the above statements are true and correct to his/her best knowledge and that he/she is the owner/or principal/or authorized representative of the subject property.
	Respectfully submitted: (Affiant/Applicant's signature)
	Subscribed and sworn to before me this 23 day of January, 2018
	(Rev. 08-01-11)  LIZETTE PENA Commission # 128774637 My Commission Expires  Notary Public in and for Dallas County, Texas
ЫL	DA178-030 October 14, 2019 1-17

Chairman												Appeal wasGranted OR Denied Remarks	Date of Hearing	MEMORANDUM OF ACTION TAKEN BY THE BOARD OF ADJUSTMENT
----------	--	--	--	--	--	--	--	--	--	--	--	-------------------------------------	-----------------	-------------------------------------------------------------

### **Building Official's Report**

I hereby certify that

Winfeild Moore

did submit a request

for a variance to the front yard setback regulations

at

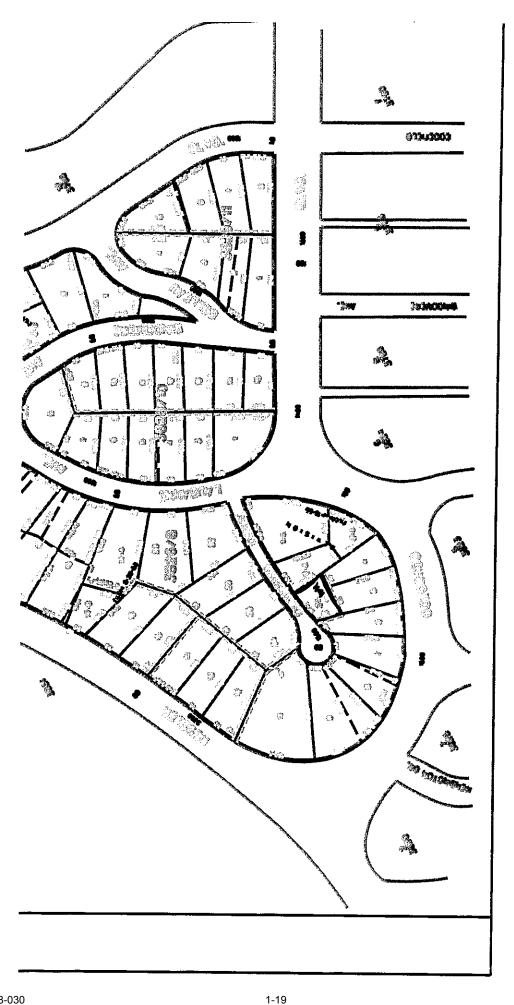
1520 Olympia Drive

BDA178-030. Application of Winfeild Moore for a variance to the front yard setback regulations at 1520 OLYMPIA DR. This property is more fully described as Lot 27, Block 8/3826, and is zoned CD-13, which requires a front yard setback of 31.6 feet. The applicant proposes to construct a single family residential accessory structure and provide a 20 foot 3 inch front yard setback, which will require an 11 foot 3 inch variance to the fron yard setback regulations.

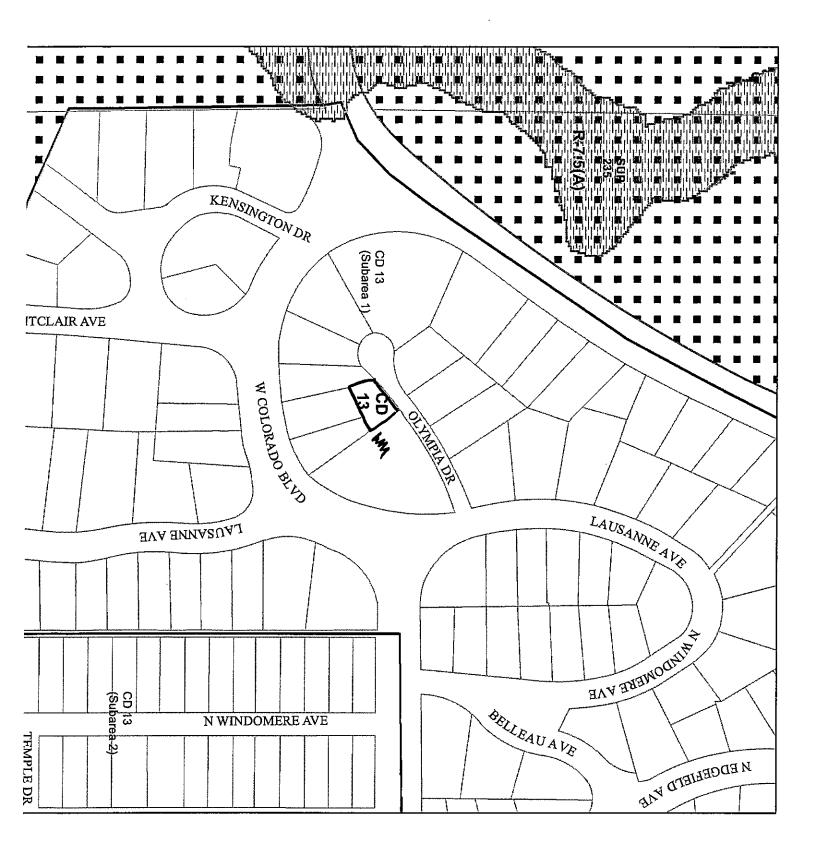
Sincerely,

Philip Sikes, Building Official

BDA178-030



BDA178-030



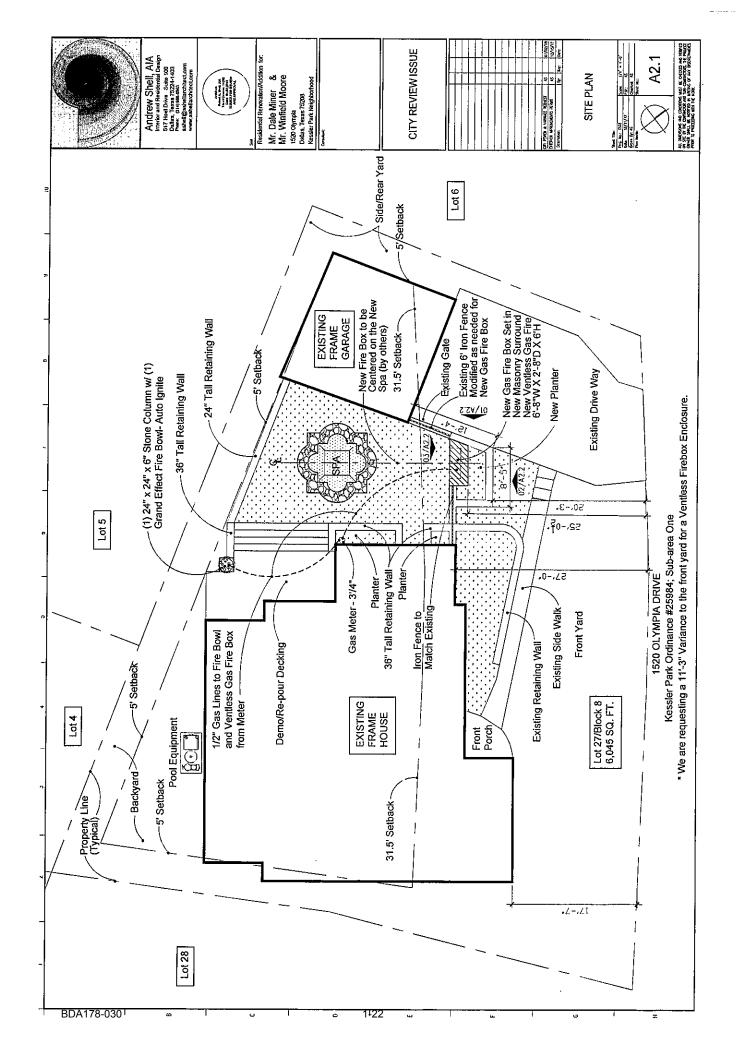
1-20


### Application/Appeal to the Board of Adjustments

Affirm that an appeal has been made for a variance of: 11'3" to the minimum 31'6" front yard setback required by Section 3(u)(1)(A) of the Kessler Park Conservation District ordinance to authorize construction of a proposed ventless firebox and retaining wall.

Application is made to the Board of Adjustment, in accordance with the provisions of the Dallas Development Code, to grant the described appeal for the following reason(s):

Due to the extremely restrictive area (size) and restrictive and irregular shape of the lot in comparison to contiguous and neighboring lots, we are unable to develop our property in a manner commensurate with the other properties with the same zoning classification.





### Exhibit A

BDA178-030

Subject: Fw: 1520 Olympia Drive Set backs

From: winfield moore (winfieldmoore@yahoo.com)

To: winfieldmoore@yahoo.com; daleminer@yahoo.com;

Date: Sunday, June 4, 2017 5:52 PM

of See page 3

---- Forwarded Message ----

From: Lindsay Bender <LBender@jcaldwellcustompools.com>

To: winfield moore <winfieldmoore@yahoo.com>
Sent: Monday, February 27, 2017 12:01 PM
Subject: FW: 1520 Olympia Drive Set backs

Here is what they sent. Look it over and let me know if you feel like we need to meet with Todd or you understand everything through the attachments.

Thank You,

Lindsay Bender

Sales/Design Consultant 817-929-7315

5744 Boat Club Road Suit 200 FTW, TX 76179

From: Duerksen, Todd [mailto:todd.duerksen@dallascityhall.com]

Sent: Monday, February 27, 2017 11:37 AM

To: Lindsay Bender <LBender@jcaldwellcustompools.com>
Cc: Hersch, William <william.hersch@dallascityhall.com>

Subject: RE: 1520 Olympia Drive Set backs

The Board of Adjustment hears appeals to the zoning ordinances. Appeals to setback requirements are filed as variances. No case sets a precedence. I have attached the Board of Adjustment appeal instructions and application for your review and use. You will state a front yard setback variance appeal on the application as in the example below.

"Affirm that an appeal has been made for a Variance  $\underline{X}$ , or Special Exception \_ , of  $\underline{?}$  feet to the required ? foot front yard setback."

In the next section on the application you will explain to the board why the setback variance is needed in order to overcome a property hardship of a restrictive area, shape, or slope, so as to allow development of your property commensurate with other properties of the same zoning, as outlined at the bottom of page 3 of the instructions for a <u>variance</u>. Do not write on the back of the application.

Please contact me or come in to the office to see me if you have any questions. I am normally available Mon-Fri, 8am-4pm.

Todd Duerksen
Sr. Plans Examiner - Zoning Code Consultant
City of Dallas
Building Inspection Division
Department of Sustainable Development & Construction
Oak Cliff Municipal Center
320 E. Jefferson Blvd., Rm. 105

From: Hersch, William

Sent: Monday, February 27, 2017 11:29 AM

To: Lindsay Bender Cc: Duerksen, Todd

Subject: RE: 1520 Olympia Drive Set backs

For sure! I have copied Todd Duerksen, our Board of Adjustment liaison on this email. He should be able to fill you in what is required for the variance, scheduling, and fees.

### Thanks!

From: Lindsay Bender [mailto:LBender@jcaldwellcustompools.com]

Sent: Monday, February 27, 2017 11:16 AM

To: Hersch, William

Subject: RE: 1520 Olympia Drive Set backs

Hi Bill,

Thank you for your time and research. I hate to hear that but understand there is a lot to cover.

My customers would like to go ahead with the variance process. Please let me know what that takes and what we need to do if you don't mind.

Thank You,

Lindsay Bender

Sales/Design Consultant 817-929-7315

5744 Boat Club Road Suit 200 FTW, TX 76179

From: Hersch, William [mailto:william.hersch@dallascityhall.com]

Sent: Monday, February 27, 2017 10:07 AM

To: Lindsay Bender < LBender@jcaldwellcustompools.com>

Subject: RE: 1520 Olympia Drive Set backs

Lindsay.

I spoke with Todd Duerksen, our Board of Adjustment liaison and zoning guru, about this situation. We went over the surveys and the ordinance requirements and it appears that you might have a bit of an issue. First, I have to apologize for getting you some misguided information. Per Ord. 25984 (30(u)(1)(A), "The minimum front yard must equal the average of the front yards of the *houses* on contiguous lots", which differs a bit from other CD zoning districts. So the front yard setback of your lot must be based on the house setback, not any other structure. Because the house at Lausanne has two frontages, we would use the shorter frontage of that house. Unfortunately, I cannot make out the numbers in the survey, so the closest point of the house at Lausanne to the street (either

from Lausanne or Olympia) is what we would use. The survey for the lot on the other side just shows the accessory structure, but we would take the front yard setback for this lot to be the portion of the house closest to either Olympia or to W Colorado, whichever is less. Unfortunately, it sounds like you will most likely need to go before the Board of Adjustment in order to receive a front yard setback variance for your lot. Because of the restrictive size of your lot, you have an extremely good chance of receiving this variance. If this is something you guys want to go for, just let me know and we can set up a meeting with Todd and Myself to discuss the process going forward. Hope this clears up a bit and again, I apologize for getting you inaccurate information.

Thanks, Bill

From: Lindsay Bender [mailto:LBender@jcaldwellcustompools.com]

Sent: Friday, February 24, 2017 9:25 AM

To: Hersch, William

Subject: 1520 Olympia Drive Set backs

Hi Bill,

I hope you are having a great week. I wanted to touch base with you on the project that I met with you about last week. I have attached his surveys from each neighbor and I just want to make sure I have everything correct so we are all on the same page.

The neighbor on Lausanne has the fountain on the actual property line (not sure if I would use 0 as their measurement from the street to a structure?)

The neighbor that has the garage on the Olympia Drive side is 7.4' from property to the garage.

So if I take neighbor 1 (0) plus neighbor 2 (7.4) = 7.4 divided by 2 = 3.7

Is this correct for my front set back on 1520 Olympia Drive?

I know I still have the back setback for the fire feature if the customer wants to do that or get a variance.

Again, thank you so much for your help. We greatly appreciate it and your timely manner. I hope your Friday is great!!!

Thank You,

Lindsay Bender

Sales/Design Consultant 817-929-7315

5744 Boat Club Road Suit 200 FTW. TX 76179

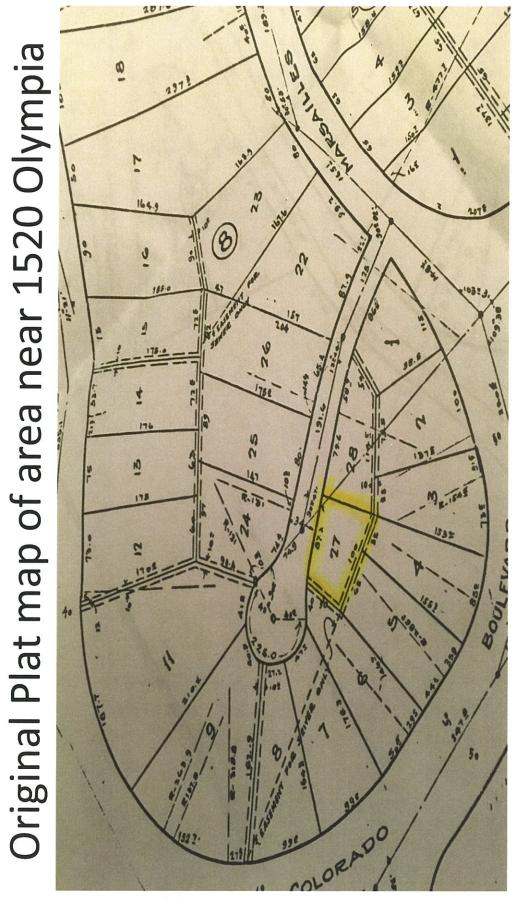
From: scanner

Sent: Friday, February 24, 2017 9:17 AM

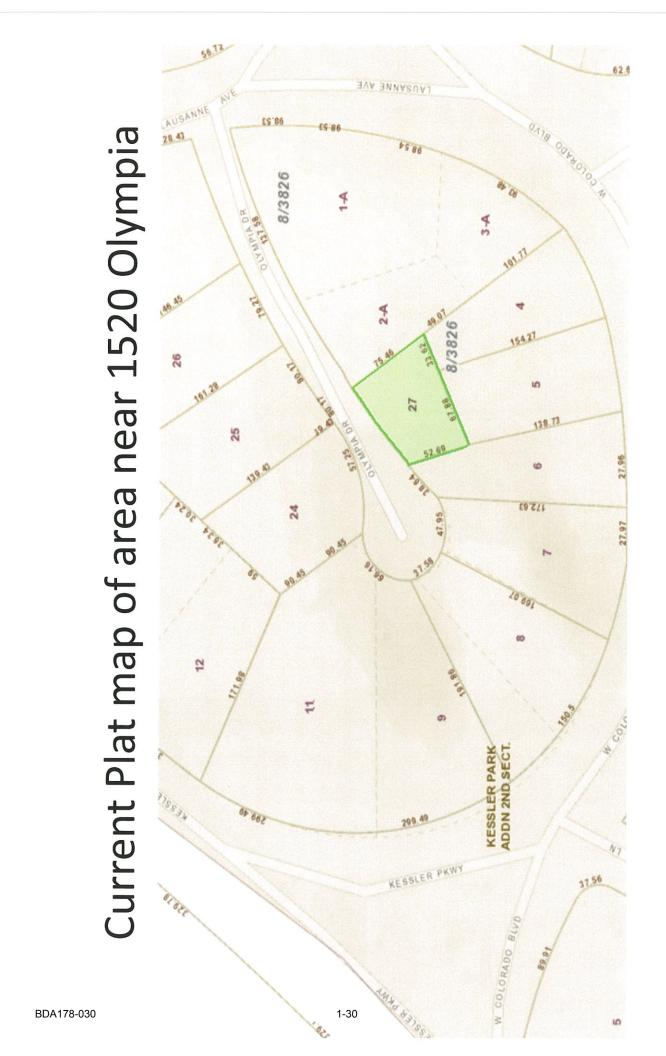
To: Lindsay Bender < LBender@jcaldwellcustompools.com>

Subject: Attached Image

### Exhibit B



1-29 BDA178-030



# 1520 Olympia Drive Facts

### Setback

- The 2005 Kessler Park CD ordinance provides that the front yards of the houses on the contiguous lots are averaged to determine the minimum front yard setback
- The houses on the two lots contiguous to 1520 Olympia have front yards of 37' and 26'.
- The home at 1520 Olympia was built in 1927 and is 13′11" within the front yard setback of 31′6"

### ot sizes

- The Kessler Park CD ordinance requires minimum lot size of 9,000 SF
- Lot size of 1520 Olympia is 6,045 SF (smallest out of about 800 in Kessler Park CD)
- The lot sizes of the two contiguous properties are 10,462 SF and 36,270 SF

4


# 1520 Olympia Drive Facts

### Lot depths

- The lot depths of 1520 Olympia are:
- 52.69' on west side
  - 75.46' on east side
- The lot depths of the two abutting properties on Olympia are much deeper
  - 191.42' on west side (1541 W. Colorado)
- 226.3' on east side (1177 Lausanne)

# Variances needed due to unusual sizes and shapes of nearby properties

- Board granted front yard variance of 19' and granted a variance of 14' to the parking regulations for Lot 6 (1541 W. Colorado)
- Board granted front yard variance of 74'7" for Lot 7 (1545 W. Colorado)
- 1177 Lausanne would need front yard variances for fence and fountain if they were to be built today



1-33

### Lot 6: View from Olympia Dr.

The Board granted a 19' variance from the front yard setback as per case BDA056-224 for this garage facing Olympia (see Exhibit E)




## Lot 6: View from 1541 W. Colorado Blvd.

The Kessler Park CD ordinance provides the two abutting properties are averaged to determine front yard setbacks. This results in two big, deep lots establishing my front yard setback even though my property is much smaller and narrower than either abutting property.

y






### Lot 7: View from Olympia Dr.

BDA167-009 for this "solid gate" facing Olympia. The Board granted a 74' 7" variance from the front yard setback during 2017 as per case (see Exhibit E)


## Lot 7: View from 1545 W. Colorado Blvd.

This lot is much larger than my 6045 square foot lot



# Lots 1,2,3 and 28: View from Lausanne Ave.

Property includes Lots 1, 2, 3 and 28 on original plat. Large fountain is in the front yard setback, but apparently is grandfathered




# Lot 28: View from Olympia Dr.

Fence is on property line and thus in front yard setback of Lot 28. Fence is 8 feet high at manmade built up grade of 3 feet. At 11 feet high from street level, fence violates "height looming" provision in Kessler Park CD

### Lot 27: View of 1520 Olympia D

1520 Olympia Dr.
Photo shows existing front yard, including retaining wall and 6' fence on side yard. The firebox and matching retaining wall are proposed for the area on the right side of the photo.



## Lot 27: 1520 Olympia Dr.

Photos show existing 6' iron fence.
We plan to retain as much of the fence as possible.






BDA178-030



Photo taken from 1545 W. Colorado Blvd. facing East. Photo shows home at 1520 Olympia (Lot 27) is irregularly positioned and is in the front yard setback due to the small size of the lot and the two large abutting lots.



### Exhibit C












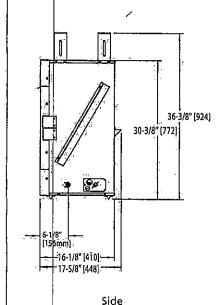
Exhibit D

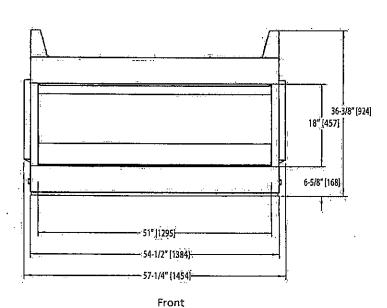


Please consult the manufacturer's installation manual for all details and requirements before making a final design layout decision.

Lanai Outdoor Gas Fireplace

MOI	)EL	FRONT	WIDTH	BACK	WIDTH	HEI	GHT	DEI	TĤ :	VIEWING AREA
	,,,,,,	Actual	Framing	Actual	Framing	Actual	Framing	Actual	Framing	F411 4011
ODLAN	AIG-51	57-1/4" [1454]	57-3/4" [1467]	57-1/4" [1454]	57-3/4" [1467]	36-3/8" [924]	39-1/2" [1003]	17-5/8" [448]	17-5/8" [448]	51" x 18" [1295 x 457]



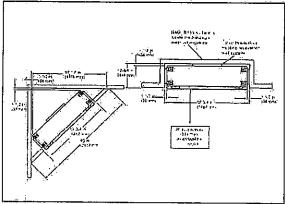


Carol Rose "Ventless" Fireplace Enclosure (Outdoor gas fireplace):

This model was selected due to the fact that it can be used and it does not require a tall chimney. It can be built into the retaining wall so that it is inconspicuous from the street view and blends with the existing hardscape. We did not want a chimney to distract from the historic nature of the home; therefore a ventless option is best.

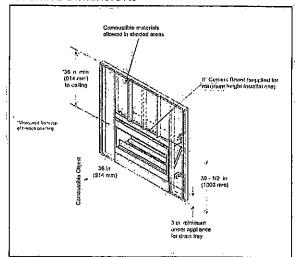
Specifications Lanai

### APPLIANCE LOCATION

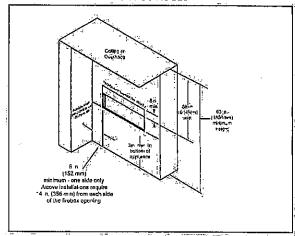


# MANTEL PROJECTIONS | Indiana | Indi

### FRAMING DIMENSIONS



### **CLEARANCES TO COMBUSTIBLES**



PRODUC	T LISTING CODES	Product information provided is not complete and is subject to change
US ANSI 221.97-2014		without notice Product Installation must adhere strictly to instructions
CAN	CSA 2,41-2014	accompanying product to avoid hisk of fire and potential in urv.

Additional information can be found online at yww.fireplaces.com



CUL) US LISTED

657-HT/L H19-1-ODLANAIG51 0-216

### Exhibit E

### **Building Official's Report**

I hereby certify that

did submit a request

for a variance to the front yard setback regulations, and for a variance to the parking regulations



BDA056-224. Application ... for a variance to the front yard setback regulations, and for a variance to the parking regulations at 1541 W COLORADO BLVD. This property is more fully described as lot 6 in city block 8/3826 and is zoned CD-13, which requires a 20 foot setback for an enclosed parking space and requires a front yard setback of 25 feet for accessory structures. The applicant proposes to construct an accessory garage and provide a 6 foot front yard setback, which would require a variance of 19 feet to the front yard setback regulations, and to construct an accessory garage and provide a 6 foot setback for an enclosed parking space, which would require a variance of 14 feet to the parking regulations.

Sincerely,

Ed Levine, Building Official

BDA178-030

BOARD OF ADJUSTMENT  Date of Hearing
Appeal was-Granted OR Denied
Appeal was-Granted OR Denied Remarks
Appeal was-Granted OR Denied Remarks
Appeal wasGranted OR Denied Remarks
Appeal wasGranted OR Denied Remarks
Appeal wasGranted OR Denied Remarks
Appeal wasGranted OR Denied Remarks
Appeal wasGranted OR Denied Remarks
Appeal wasGranted OR Denied Remarks
Appeal wasGranted OR Denied Remarks
Remarks
Remarks
Remarks
Remarks
Remarks
Remarks
Remarks
Remarks
Remarks

### **Building Official's Report**

I hereby certify that

did submit a request for a variance to the front yard setback regulations

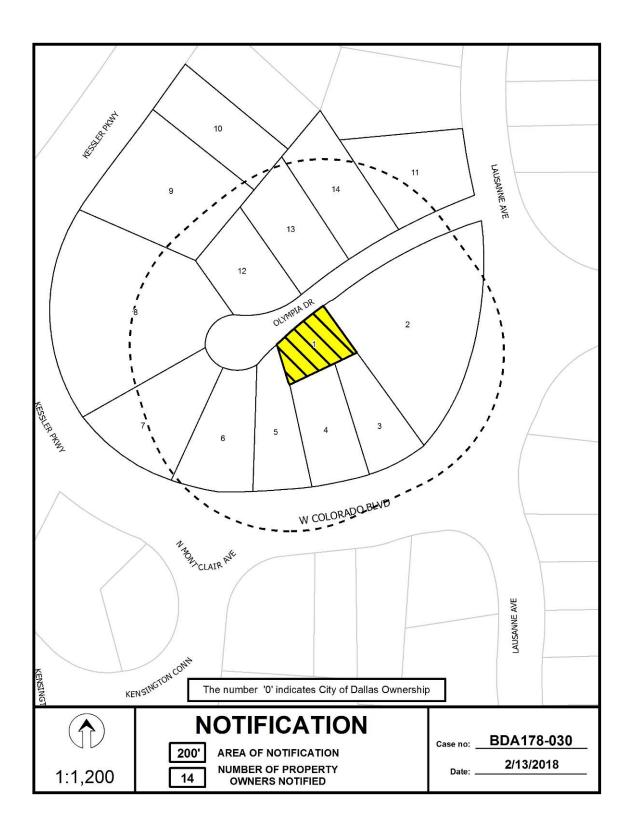
at 1545 W. Colorado Blych

BDA167-009. Application for a variance to the front yard setback regulations at 1545 W. Colorado Blvd. This property is more fully described as Lot 7 & part of Lot 8, Block 8/3826, and is zoned CD-13 (Subarea 1), which requires a minimum front yard setback equal to the average of the front yards of the houses on the contiguous lots. The applicant proposes to construct and maintain a single family residential structure and provide a 0 foot front yard setback, which will require a 74 foot 7 inch variance to the front yard setback regulation.

Sincerely,

•

Philip Sikes, Building Official



### Notification List of Property Owners BDA178-030

### 14 Property Owners Notified

Label #	Address		Owner
1	1520	OLYMPIA DR	MOORE WINFIELD &
2	1177	LAUSANNE AVE	SPANN MICHAEL G &
3	1527	W COLORADO BLVD	SALINAS SANTIAGO
4	1533	W COLORADO BLVD	SCHWEGMANN CHRISTOPHER J & SHELBI L
5	1541	W COLORADO BLVD	SMITH CYNTHIA CARPENTER
6	1545	W COLORADO BLVD	ANDERSON MARK & BETH
7	1553	W COLORADO BLVD	LINIADO MARK E & AMY
8	1525	OLYMPIA DR	GOSSARD WAYNE H
9	2322	KESSLER PKWY	ROACH PAUL ALTON & RHONDA ELAINE HARRIS
10	2316	KESSLER PKWY	MELNICK SUSAN L &
11	1203	LAUSANNE AVE	LEE GEORGE T JR & NATALIE
12	1523	OLYMPIA DR	CHARHON DEVIN DAVID &
13	1517	OLYMPIA DR	STUNDINS KARL A
14	1511	OLYMPIA DR	DUGGER SCOTT O & RHONDA

FILE NUMBER: BDA178-032(OA)

<u>BUILDING OFFICIAL'S REPORT</u>: Application of Eric Einsenberg, represented by Bob Mirabito, for special exceptions to the visual obstruction regulations at 10564 Lennox Lane. This property is more fully described as Lot 3, Block 2/5521, and is zoned R-1ac(A), which requires a 20 foot visibility triangle at driveway approaches. The applicant proposes to locate and maintain items in required visibility triangles, which will require special exceptions to the visual obstruction regulations.

**LOCATION**: 10564 Lennox Lane

**APPLICANT**: Eric Einsenberg

Represented by Bob Mirabito

### **REQUESTS**:

The following requests have been made on a site that is developed with a single family home:

- Special exceptions to the visual obstruction regulations are made to maintain a 6' high stone column and to construct and maintain a 6' high open wrought iron fence with a sliding wrought iron gate in the two 20' visibility triangles on both sides of the driveway into the site from Harry's Lane; and
- 2. A special exception to the visual obstruction regulations is made to maintain a 6' high stone column in the 20 foot visibility triangle on the south side of the driveway onto the site from Lennox Lane.

Note that while the applicant requested special exceptions to the visual obstruction in the two 20 foot visibility triangles on both sides of the driveway into the site from Lennox Lane, the submitted site plan represents that only a special exception to the south side visual obstruction of the driveway is required.

### STANDARD FOR A SPECIAL EXCEPTION TO VISUAL OBSTRUCTION REGULATIONS:

Section 51A-4.602(d)(3) of the Dallas Development Code states that the Board shall grant a special exception to the requirements of the visual obstruction regulations when, in the opinion of the Board, the item will not constitute a traffic hazard.

### **STAFF RECOMMENDATION:**

Approval, subject to the following condition:

• Compliance with the submitted site plan and elevation is required.

### Rationale:

- The Sustainable Development Department Senior Engineer has no objections to the requests.
- Staff concluded that requests for special exceptions to the visual obstruction regulations should be granted (with the suggested conditions imposed) because the items located/to be located in the visibility triangles do not/will not constitute a traffic hazard.

### **BACKGROUND INFORMATION:**

### **Zoning:**

Site: R-1ac (A) (Single family district 1 acre)
North: R-1ac (A) (Single family district 1 acre)
South: R-1ac (A) (Single family district 1 acre)
East: R-1ac (A) (Single family district 1 acre)
West: R-1ac (A) (Single family district 1 acre)

### Land Use:

The subject site is developed with a single family home. The areas to the north, south, east, and west are developed with single family uses.

### **Zoning/BDA History**:

1. BDA167-140, Property at 10564 Lennox Lane (the subject site) On December 11, 2017, The Board of Adjustment Panel granted a request for a special exception to the fence height regulations and a special exception to the fence materials and imposed the following condition: 1) compliance with the submitted site plan and elevation is required.

The case report stated the request was made to construct and maintain a 6' high wrought iron fence with 6' high wrought iron swinging gates and 6' high brick columns in the site's Lennox Lane 40' front yard setback along the property line; and, a 6' high wrought iron fence with 6' high wrought iron sliding gates and 6' high brick columns and a 6' high solid wood fence in the site's Harry's Lane 40' front yard setback along the property line.

### **GENERAL FACTS/STAFF ANALYSIS**:

- These requests for special exceptions to the visual obstruction regulations focus on maintaining a 6' high stone column, and constructing and maintaining a 6' high open wrought iron fence with a sliding wrought iron gate in the two 20 foot visibility triangles on both sides of the driveway into the site from Harry's Lane; and maintaining a 6 foot high stone column in the 20' visibility triangle on the south side of the driveway into the site from Lennox Lane.
- Section 51A-4.602(d) of the Dallas Development Code states the following: a person shall not erect, place, or maintain a structure, berm, plant life or any other item on a lot if the item is:
  - in a visibility triangle as defined in the Code (45-foot visibility triangles at street intersections, and 20 foot visibility triangles at drive approaches and at alleys on properties zoned single family); and
  - between two and a half and eight feet in height measured from the top of the adjacent street curb (or the grade of the portion on the street adjacent to the visibility triangle).
- The property is located in an R-1ac (A) zoning district which requires, the portion of a lot with a triangular area formed by connecting together the point of intersection of the edge of a driveway or alley and the adjacent street curb line (or, if there is no street curb, what would be the normal street curb line) and points on the driveway or alley edge end the street curb line 20 feet from the intersection.
- A site plan and elevation have been submitted indicating portions of an existing 6 foot high stone column and a proposed 6' high open wrought iron fence with a sliding wrought iron gate located in the 20' visibility triangles on both sides of the driveway into the site from Harry's Lane; and an existing 6' high stone column located in the 20' visibility triangle on the south side of the driveway into the site from Lennox Lane.
- The Sustainable Development Department Senior Engineer has submitted a review comment sheet marked "Has no objections".
- The applicant has the burden of proof in establishing how granting the requests for special exceptions to the visual obstruction regulation to maintain a 6' high stone column and to construct and maintain a 6' high open wrought iron fence with a sliding wrought iron gate in the two 20 foot visibility triangles on both sides of the driveway into the site from Harry's Lane; and to maintain a 6' high stone column in the 20' visibility triangle on the south side of the driveway into the site from Lennox Lane do not constitute a traffic hazard.
- Granting these requests with a condition imposed that the applicant complies with the submitted site plan and elevation would limit the items located in the 20' drive approach visibility triangles into the site from Harry's Lane, and the 20' south side of the drive approach visibility triangle into the site from Lennox Lane to that what is shown on these documents a 6' high stone column and a 6' high open wrought iron fence with a sliding wrought iron gate in the two 20 foot visibility triangles on both sides of the driveway into the site from Harry's Lane, and a 6' high stone column in the 20' visibility triangle on the south side of the driveway into the site from Lennox Lane.

### Timeline:

January 24, 2018: The applicant submitted an "Application/Appeal to the Board of

Adjustment" and related documents which have been included as

part of this case report.

February 12, 2018: The Board of Adjustment Secretary assigned this case to Board of

Adjustment Panel C.

February 13, 2018: The Board Senior Planner emailed the applicant the following

information:

 an attachment that provided the public hearing date and panel that will consider the application; the February 28<sup>th</sup> deadline to submit additional evidence for staff to factor into their analysis; and the March 9<sup>th</sup> deadline to submit additional evidence to be incorporated into the Board's docket materials;

 the criteria/standards that the Board will use in their decision to approve or deny the requests; and

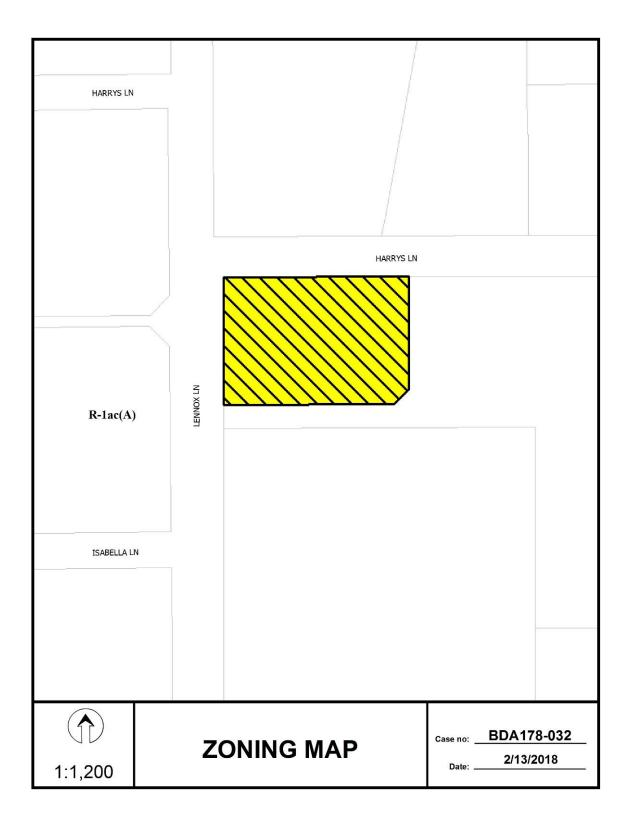
• The Board of Adjustment Working Rules of Procedure pertaining to documentary evidence.

March 6, 2018:

The Board of Adjustment staff review team meeting was held regarding this request and the others scheduled for the March public hearings. Review team members in attendance included: the Sustainable Development and Construction Assistant Director, the Building Official, the Assistant Building Official, the Board of Adjustment Chief Planner/Board Administrator, the Sustainable Development and Construction Conservation District Chief Planner, the Building Inspection Senior Plans Examiner/Development Code Specialist, the Sustainable Development and Construction Project Engineer, the Sustainable Development and Construction Department Senior Planner, and the Assistant City Attorney to the Board.

March 8, 2018:

The Sustainable Development Department Senior Engineer has submitted a review comment sheet marked "Has no objections".







### 0

### APPLICATION/APPEAL TO THE BOARD OF ADJUSTMENT

	Case No.: BDA 110 000
Data Relative to Subject Property:	Date: January 16, 2018
Data Relative to Subject Property:  Location address: 10564 Lennox Lane, Dallas, 2	Zoning District: Single family
Lot No.: 3 Block No.: 2/5.521 Acreage: 1.002	
Street Frontage (in Feet): 1) 145 ft 2) 228 ft. 3)	4) 5)
To the Honorable Board of Adjustment: Kenny A. Troutt, the Lisa C. Troutt Communication of Property (per Warranty Deed): the Troutt Family	trustee of the Kenny A. and parto
Applicant: Eric Fisenberg	
Mailing Address: 10595 Strait Lane, Dallas, TX	
E-mail Address: eric. 5249@yahoo. com	· · · · · · · · · · · · · · · · · · ·
Represented by: Bob Mirabito	Telephone: <u>214 - 908 - 54</u> 35
Mailing Address: 4013 Halifay Dr. Plano, TX	Zip Code: 75023
E-mail Address: bomirabitog verizon. net	
Affirm that an appeal has been made for a Variance, or Special Exception of 5 visibility trian a 15 visibility trian a 15 visibility trian a 15 visibility triangle along Harry and provide a 19 visibility triangle a Application is made to the Board of Adjustment, in accordance with the property and will fit in the neighbor property and will fit in the neighbor	Pane and provide Pane and a l'encroachment Jong Lennox Lane ovisions of the Dallas
Note to Applicant: If the appeal requested in this application is granted permit must be applied for within 180 days of the date of the final action specifically grants a longer period.  Affidavit	
Before me the undersigned on this day personally appeared	Fischberg "
Before me the undersigned on this day personally appeared (Affiai	nt/Applicant's name printed)
who on (his/her) oath certifies that the above statements are true knowledge and that he/she is the owner/or principal/or authorized property.	e and correct to his/her best
6	
Respectfully submitted:	iant/Applicant's signature)
Subscribed and sworn to before me this 24th day of <u>January</u>	7018
JENNIEED SPEECLE MESSED	in and for Dallas County, Texas

Chairman	J. Samer	,	7.		Remarks	Date of HearingAppeal wasGranted OR Denie	MEMORANDUM OF ACTION TAKEN BY THE BOARD OF ADJUSTMEN
						nied	N F

### Building Official's Report

I hereby certify that

Eric Eisenberg

represented by

at

Robert A Mirabito

did submit a request

for a special exception to the visibility obstruction regulations

10564 Lennox Lane

BDA178-032. Application of Robert A Mirabito for a special exception to the visibility obstruction regulations at 10564 LENNOX LN. This property is more fully described as Lot 3, Block 2/5521, and is zoned R-1ac(A), which requires a 20 foot visibility triangle at driveway approaches. The applicant proposes to construct a fence in a required visibility obstruction triangle, which will require a special exception to the visibility obstruction regulations.

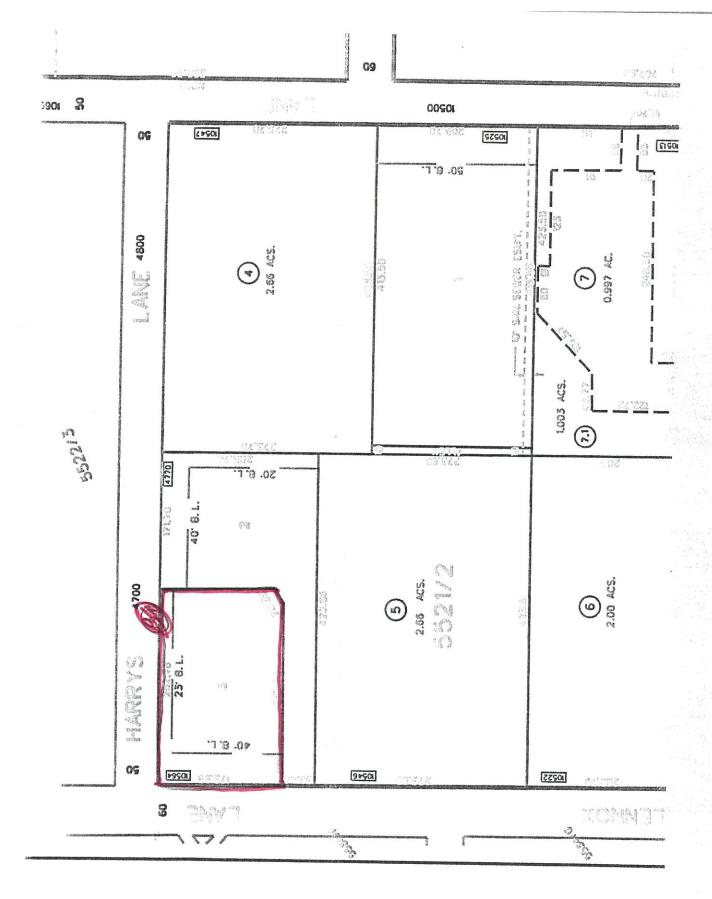
Sincerely,

Philip Sikes, Building Official

1102101



://gis.cod/sdc\_devdata/



This is to certify that I have, this date, made a careful and accurate survey, on the ground of property located at 10546 LENNOX LANE in Datias County. Teams, and the plat shown hereon is a correct and accurate representation of the property. Here, and dimensions are as indicated, location and type of buildings are as shown; and EXCEPT AS SHOWN, all improvements are located within the boundaries. The distance indicated, and EXCEPT AS SHOWN without each of the property of the boundaries connection with the GY EVINDA EXCEPT AS SHOWN. There are no visible and apparent easternents, connection with the GY EVINDA EVI Lot 3 in Block 2/5521 of C. Blaylock Addition, an addition to the City of Dailas, Dailas County, Texas, according to the Map or Plat thereofrecorded in Volume \$1035. Page 1985, Plat Records, Dailas County, Texas, CERTIFIED TO COUNTESS DIANA, LTD with GF No. 1071253. Date Surveyed September 19, 2007. Revised in Office Only September 25, 2007. State of Texas County of Dallas HARRY'S LANE (TAJ9) '97.25S 3 "11'E S9°39'11" E 5 23' BUILDING LINE (PLAT) 0.7° (OUT) 0.7' (IN) 40' B.L.(PLAT) 40' BUILDING LINE (PLAT) S 00°02'01" W 153.42' (PLAT) LENNOX LANE .61 20208" E 173.55 (PLAT) BLOCK 2/5621 BRICK RESIDENCE LEGEND LOT 2 POOL .002 ACRES OF LAND tricks in the state of the stat SAS AD THE (TAJ9) '87.255 W "82'75' (88 S - 32.9'-41.0N) 29 4 GRAPHIC SCALE 10 ( IN FEET ) 1 inch = 30 ft S00'00'41'E 513 62 TO 1.2' IRF NORTH LOT 2 09:19/2007 07-3220 000 JOB NO SCALE DATE BDA 178-032 2-11

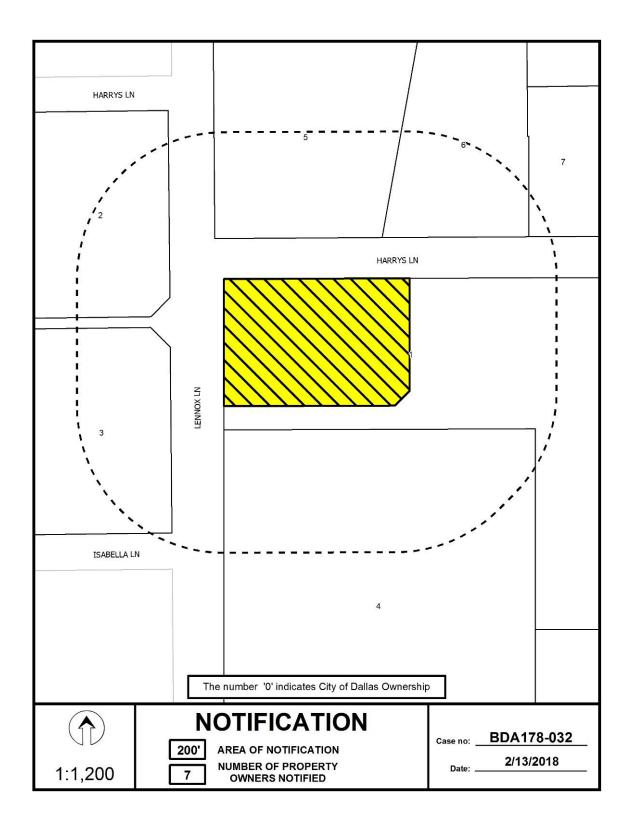


A & W SURVEYORS, INC. P.O. BOX 870029, MESGUITE, TX. 75187 PHONE: (972) 681-4975 FAX: (972) 681-4954 WWW, AWSURVEY. COM

Scott P. Anderson - Registered Professional Land Surveyor No. 4888

DESCRIPTION OF PROPERTY

AND TO STEWART TITLE NORTH TEXAS in connection



### Notification List of Property Owners BDA178-032

### 7 Property Owners Notified

Label #	Address		Owner
1	10595	STRAIT LN	TROUTT KENNY A & LISA C
2	10615	LENNOX LN	AZOUZ DAVID & ANGIE B
3	10545	LENNOX LN	LENNY TRUST
4	10540	LENNOX LN	ANDERSON MICHAEL SCOTT
5	10626	LENNOX LN	JUTRAS ROBERT N & DORIS L
6	4777	HARRYS LN	MARTIN PAUL A
7	4851	HARRYS LN	CHAPMAN JEFFREY A

**FILE NUMBER**: BDA178-034(SL)

BUILDING OFFICIAL'S REPORT: Application of Robert Baldwin of Baldwin and Associates for a variance to the front yard setback regulations at 8457 San Benito Way. This property is more fully described as Lot 1, Block 27/5278 and is zoned PD 575 (Subarea D), which requires a front yard setback of 50 feet. The applicant proposes to construct and maintain a structure and provide a 30 foot front yard setback, which will require a 20 foot variance to the front yard setback regulations.

**LOCATION**: 8457 San Benito Way

**APPLICANT:** Robert Baldwin of Baldwin and Associates

### REQUEST:

A request for a variance to the front yard setback regulations of 20' is made to construct and maintain a single family home, part of which is proposed to be located in one of the site's two 50' front yard setbacks (Whittier Avenue) on a site that is undeveloped.

### **STANDARD FOR A VARIANCE**:

Section 51(A)-3.102(d)(10) of the Dallas Development Code specifies that the board has the power to grant variances from the front yard, side yard, rear yard, lot width, lot depth, lot coverage, floor area for structures accessory to single family uses, height, minimum sidewalks, off-street parking or off-street loading, or landscape regulations provided that the variance is:

- (A) not contrary to the public interest when, owing to special conditions, a literal enforcement of this chapter would result in unnecessary hardship, and so that the spirit of the ordinance will be observed and substantial justice done;
- (B) necessary to permit development of a specific parcel of land that differs from other parcels of land by being of such a restrictive area, shape, or slope, that it cannot be developed in a manner commensurate with the development upon other parcels of land with the same zoning; and
- (C) not granted to relieve a self-created or personal hardship, nor for financial reasons only, nor to permit any person a privilege in developing a parcel of land not permitted by this chapter to other parcels of land with the same zoning.

### **STAFF RECOMMENDATION:**

### Denial

### Rationale:

- While staff recognized that the subject site is slightly sloped, with mature trees on its western side, and unique and different from most lots in the PD 575 (Subdistrict D) zoning district in that it is the only lot in this subdistrict with two, 50' front yard setbacks, and according to the applicant, is the smallest lot in this subdistrict, staff concluded that the applicant had not substantiated how any/all of these features preclude the lot from being developed in a manner commensurate with the development upon other parcels of land with the same PD 575 (Subdistrict D) zoning district. The site is over 26,000 square feet in area in a zoning district that had been zoned R-10(A) where lots are typically 10,000 square feet in area. (While the applicant submitted a document indicating that the "percent buildable area" on the subject property zoned PD 575 (Subdistrict 10) is 30 percent, and the "typical interior lot" in R-10(A) has 56 percent, the applicant's same document shows that the subject is 23,200 square feet while the typical interior lot in R-10(A) is 10,000 square feet.
- In addition, the applicant had not substantiated how the proposed two-story single family home structure with, according to notations on a revised site plan, an approximately 2,600 square foot footprint and approximately 5,100 square feet of total area was commensurate to the development upon other parcels of land with the same PD 575 (Subdistrict D).

### **BACKGROUND INFORMATION:**

### Zoning:

Site: PD 575 (Subdistrict D) (Planned Development)
North: PD 575 (Subdistrict F) (Planned Development)
South: PD 575 (Subdistrict H) (Planned Development)
East: PD 575 (Subdistrict F) (Planned Development)
West: PD 575 (Subdistrict D) (Planned Development)

### Land Use:

The subject site is undeveloped. The areas to the north, south, east and west are developed with single family residential uses.

### **Zoning/BDA History**:

 BDA145-104, Property at 8441 San Benito Way (the lot southwest of the subject site) On October 19, 2015, the Board of Adjustment Panel C granted a request for a variance to the front yard setback regulations of 33' 7", and imposed the submitted site plan as a condition to the request.

The case report stated that the request was made to construct and maintain additions (air-conditioned living space and carport with building footprints of approximately 1,500 square feet) to an existing single family home structure/use that has (according to the applicant) approximately 4,100 square feet, part of which would be located as close as 16' 5" from the site's San Pedro Parkway property line or 33' 7" into this 50' front yard setback.

### **GENERAL FACTS/STAFF ANALYSIS:**

- This request for variance to the front yard setback regulations of 20' focuses on constructing and maintaining a two-story single family home structure with, according to notations on a revised site plan, an approximately 2,600 square foot footprint and approximately 5,100 square feet of total area), part of which would be located in one of the site's two 50' front yard setbacks (Whittier Avenue).
- The property is located in the PD 575 (Subdistrict D) zoning district which requires a minimum front yard setback of 50 feet.
- The subject site is located at the west corner of San Benito Way and Whittier Avenue. The subject site has 50' front yard setbacks along both street frontages. The site has a 50' front yard setback along Whittier Avenue, the shorter of the two frontages, which is always deemed the front yard setback on a corner lot in this zoning district even though the proposed house is to be oriented to front onto San Benito Way. The site also has a 50' front yard setback along San Benito Way, the longer of the two frontages of this corner lot, which is typically regarded as a side yard where a 6' side yard setback is required. The site's San Benito Way frontage is a front yard setback to maintain the continuity of the established front yard setback established by the lot to the southwest that fronts/is oriented southeastward towards San Benito Way.
- The application states that a variance is requested of 20' which implies (given a 50' front yard setback) that the proposed structure would be 30' from a front property line. However, both the originally submitted site plan and revised site plan show no part of the structure 30' away from a property line. The revised site plan shows a building footprint that is at is closest point 31' from the Whittier Avenue front property line and located outside the 50' front yard setback on San Benito Way.

- The applicant has stated in a letter that the request is to match what appears to be a 30' front yard setback of the property to the north of the subject site.
- According to DCAD records, there are no "main or additional improvements" for property addressed at 8457 San Benito Way.
- The applicant has stated in a letter that not only is the site unusual in that it has two 50' front yard setbacks, it is also the smallest lot in the PD subdistrict.
- The site is relatively flat, rectangular in shape, and, according to the application, 0.61 acres (or approximately 26,000 square feet) in area. The site is zoned PD 575 (Subdistrict D). Prior to when this PD was created in 2000, the subject site had been zoned R-10(A) that required a 30' front yard setback.
- The site has two 50' front yard setbacks and two 6' side yard setbacks. Most lots in this zoning district have one 50' front yard setback, two 6' side yard setbacks, and one 6' rear yard setback.
- The applicant has the burden of proof in establishing the following:
  - That granting the variance to the front yard setback regulations will not be contrary to the public interest when, owing to special conditions, a literal enforcement of this chapter would result in unnecessary hardship, and so that the spirit of the ordinance will be observed and substantial justice done.
  - The variance is necessary to permit development of the subject site that differs from other parcels of land by being of such a restrictive area, shape, or slope, that the subject site cannot be developed in a manner commensurate with the development upon other parcels of land in districts with the same PD 575 (Subdistrict D) zoning classification.
  - The variance would not be granted to relieve a self-created or personal hardship, nor for financial reasons only, nor to permit any person a privilege in developing this parcel of land (the subject site) not permitted by this chapter to other parcels of land in districts with the same PD 575 (Subarea D) zoning classification.
- If the Board were to grant the variance request, and impose the submitted site plan as a condition, the structure in the front yard setback would be limited to what is shown on this document which in this case is single family home structure that would be located 31' from the site's Whittier Avenue front property line (or as 19' into this 50' front yard setback).

### Timeline:

January 24, 2018: The applicant submitted an "Application/Appeal to the Board of Adjustment" and related documents which have been included as part of this case report.

February 12, 2018: The Board of Adjustment Secretary randomly assigned this case to Board of Adjustment Panel C.

February 12, 2018: The Board Administrator emailed the applicant the following information:

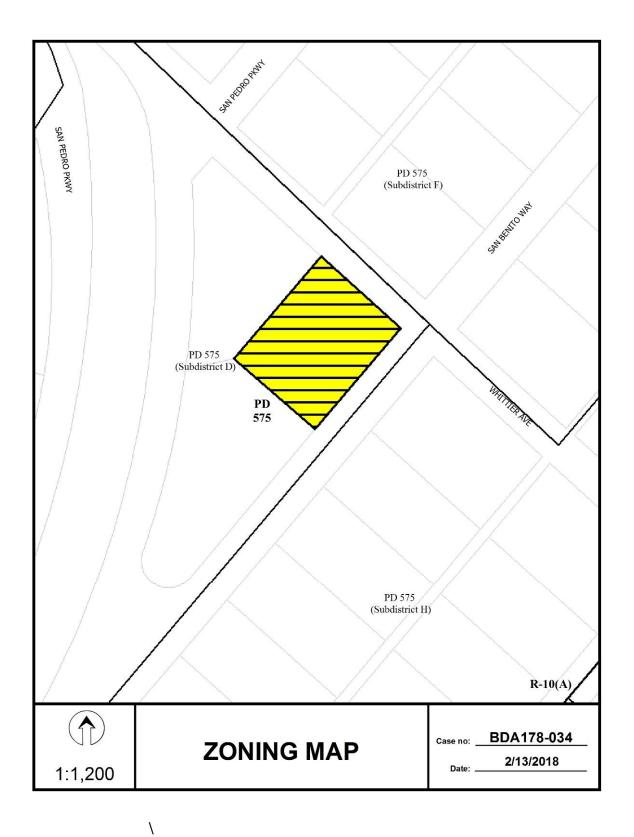
- an attachment that provided the public hearing date and panel that will consider the application; the February 28<sup>th</sup> deadline to submit additional evidence for staff to factor into their analysis; and the March 9<sup>th</sup> deadline to submit additional evidence to be incorporated into the Board's docket materials;
- the criteria/standard that the board will use in their decision to approve or deny the request; and
- the Board of Adjustment Working Rules of Procedure pertaining to documentary evidence.

February 28, 2018 The applicant submitted additional information to staff beyond what was submitted with the original application (see Attachment A).

March 6, 2018:

The Board of Adjustment staff review team meeting was held regarding this request and the others scheduled for the March public hearings. Review team members in attendance included: the Sustainable Development and Construction Assistant Director, the Building Official, the Assistant Building Official, the Board of Adjustment Chief Planner/Board Administrator, the Sustainable Development and Construction Conservation District Chief Planner, the Building Inspection Senior Plans Examiner/Development Code Specialist, the Sustainable Development and Construction Project Engineer, the Sustainable Development and Construction Department Senior Planner, and the Assistant City Attorney to the Board.

No review comment sheets were submitted in conjunction with this application.







BOA 173-034 Attach A PSI

February 28, 2018

Steve Long, Board Administrator City of Dallas Board of Adjustment 1500 Marilla 5BN Dallas, TX 75201

RE:

BDA178-034

8457 San Benito Way

Dear Mr. Long:

Our firm is assisting Christopher and Courtney Panatier as the property owners of 8457 San Benito Way in their application before the City of Dallas. The property is located at the northwest corner of San Benito Way and Whittier Avenue. The zoning rules considers both the San Benito and Whittier frontages as front yards and impose 50-foot setbacks along each frontage.

The property is currently located in Subdistrict D of PD-575. This zoning requires a 50-foot front yard setback. In this instance, our neighbor to the north on Whittier Avenue appears to have a 30-foot front yard setback. We are asking for permission to a match this setback requirement. We are not asking for any relief to the front yard setback along San Benito Way.

The property has two 50-foot front yards, which no other property in our subdistrict is restricted by two front yards. To demonstrate that the subject property has a restrictive size, please consider the below analysis of the buildable area after setbacks. A typical R-10(A) lot is used for comparison based on the minimum lot area in Subdistrict D. It is important to note that a typical R-10(A) lot has over half of the lot area to choose where the building pad will be placed, whereas the subject property is limited to 30% of its lot area to locate a building pad.

Lot Area Subject Pro	23,200 sf	
San Benito FY 50' BL	9,022	
Whittier FY 50' BL		4,792
North Side Yard 1 - 3	10'	1,337
West Side Yard 2 - 1	0'	965
Buildable area after	setbacks	7,083 sf
Percent buildable ar	ea	30%

Typical interior lot	R-10(A)
100 X 100	10,000 sf
FY 30' BL	3,000
(2) 6' Side Yards	840
6' Rear yard	528
Buildable area after setbacks	5,632 sf
Percent buildable area	56%

BDA178-034 Page 2

A review of the aerial maps for the neighborhood reveals that no other lot in the immediate area provides a 50-foot setback along Whittier. Lots to the north and east are in another subdistrict of the same PD, but the corner lots are required to treat Whittier as a side yard, rather than a front yard. The Panatier's have demolished the existing structure and the proposed new home actually has a building footprint that is smaller than the previous home. The Panatier's request will allow for the existing trees at the rear of the lot to be maintained and allow for construction on the flattest part of the lot. The western corner of the property drops approximately 6 feet in a 30-50-foot span according to NCTXCOG topo maps.

Following is a summary of the lot areas of the properties within our zoning subdistrict. As you can see, the subject property has the smallest lot area of Subdistrict D by about 20%. Some of these lots are irregularly shaped, as the roads curve around the city park property. A few lots are quite deep, allowing those lots to enjoy a larger back yard than the subject property.

Subdistrict D Properties

Address	DCAD Lot area (SF)
8457 San Benito Way	26,078
1515 Whittier Ave	29,983
8441 San Benito Way	38,343
8441 San Pedro Pkwy	32,577
8435 San Pedro Pkwy	34,888
8423 San Pedro Pkwy	36,380
8407 San Pedro Pkwy	34,066

Average lot area	33,188 SF
% difference of subject property from average	21%

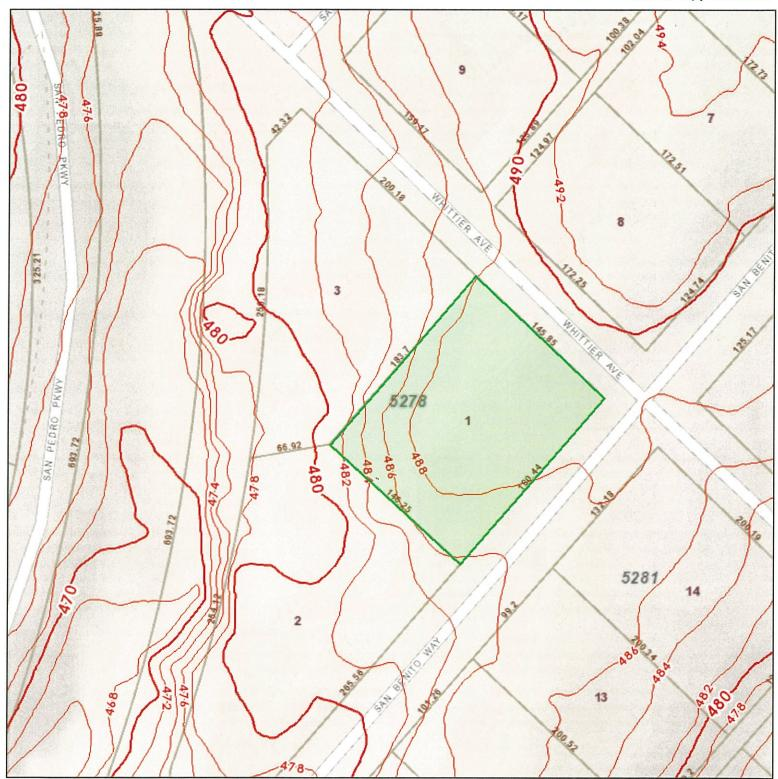
We hope you can support our request. We believe the subject property has a hardship by its two-front yard requirement unlike other properties within our subdistrict, a slight slope at the western corner, and is the smallest lot of our subdistrict. Please contact me with any questions or concerns.

With kind regards,

Rob Baldwin

# San Benito topo NCTXCOG Attack A PS 3

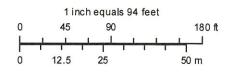
DCAD ID: 00000371719000000 Date of copy: 1/23/2018

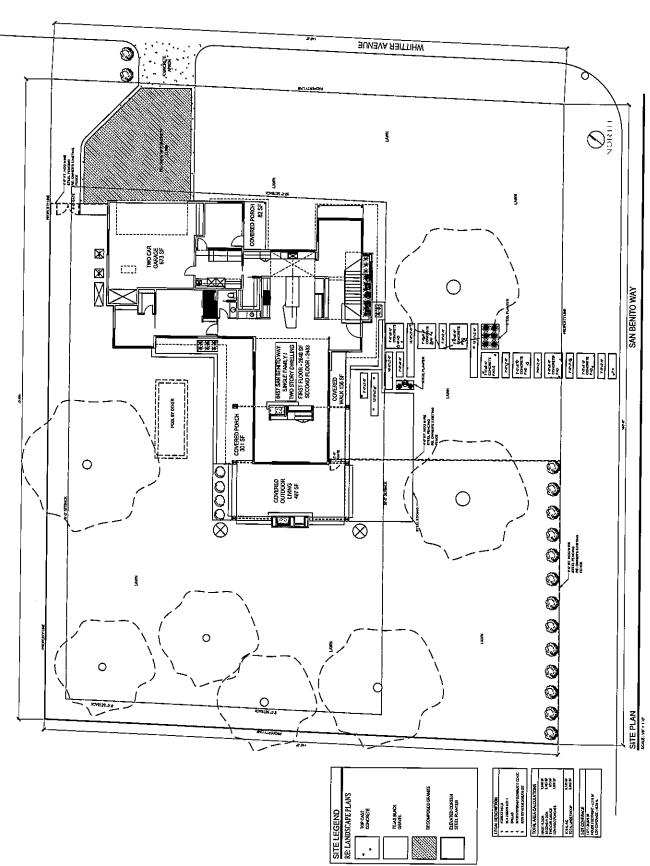


This product is for informational purposes only and may not have been prepared for or be suitable for legal, engineering, or surveying purposes. It does not represent an on-the-ground survey and represents only the approximate relative location of property boundaries.



**Dallas Central Appraisal District** 2949 N Stemmons Freeway Dallas, TX 75247-6195 (214) <u>6</u> 3 1,-1342 www.dallascad.org







#### APPLICATION/APPEAL TO THE BOARD OF ADJUSTMENT

Case No.: BDA 178-034 Data Relative to Subject Property: Date: January 24, 2018 Location address: 8457 San Benito Way Zoning District: PD 575 Sub. D Lot No.: 1 Block No.: 27/5278 Acreage: 0.61 acres Census Tract: 81.00 Street Frontage (in Feet): 1) To the Honorable Board of Adjustment: Owner of Property (per Warranty Deed): Christopher and Courtney Panatier Applicant: Rob Baldwin, Baldwin Associates Telephone: 214-824-7949 Mailing Address: 3904 Elm Street Suite B Dallas TX Zip Code: 75226 E-mail Address: rob@baldwinplanning.com Represented by: Rob Baldwin, Baldwin Associates Telephone: 214-824-7949 Mailing Address: 3904 Elm Street Suite B Dallas TX Zip Code: 75226 E-mail Address: rob@baldwinplanning.com Affirm that an appeal has been made for a Variance X, or Special Exception \_\_\_, of 20' to the front yard Cequired 50 ft. Trenty and with 24 inch cave overhang Application is made to the Board of Adjustment, in accordance with the provisions of the Dallas Development Code, to grant the described appeal for the following reason: Subdistrict D requires a minimum 50' front yard. This corner lot property has two 50' front yard requirements. The property slopes in the rear and has trees that are to be preserved. The property is has the smallest lot area of all properties in Subdistrict D and no other lots have two front yard setbacks required. The proposed 30' front yard setback along Whittier Ave will match the previous home and line up with the adjacent existing home on Whittier. Note to Applicant: If the appeal requested in this application is granted by the Board of Adjustment, a permit must be applied for within 180 days of the date of the final action of the Board, unless the Board specifically grants a longer period. **Affidavit** Before me the undersigned on this day personally appeared Robert Baldwin (Affiant/Applicant's name printed) who on (his/her) oath certifies that the above statements are true and correct to his/her best knowledge and that he/she is the owner/or principal/or authorized representative of the subject property. Respectfully submitted: (Affiant/Applicant's signature) Subscribed and sworn to before me this Notary Public in and for Dallas County, Texas (Rev. JANELL RENAE BAKER My Commission Expires

July 15, 2018

BDA 178-0

	.		78. ≥	Da
			ppea mar#	B B
ļ			was	<b>⊤ Ο ≧</b>
Chai			Gra	MEMOR CTION TO ARD OF
Chairman			inted	ARE AD
			OR	N BY JUST
			Deni	WEN CHANGE
			ed	<b></b>

### Building Official's Report

I hereby certify that

Robert Baldwin

did submit a request

for a variance to the front yard setback regulations

at 8457 San Benito Wa

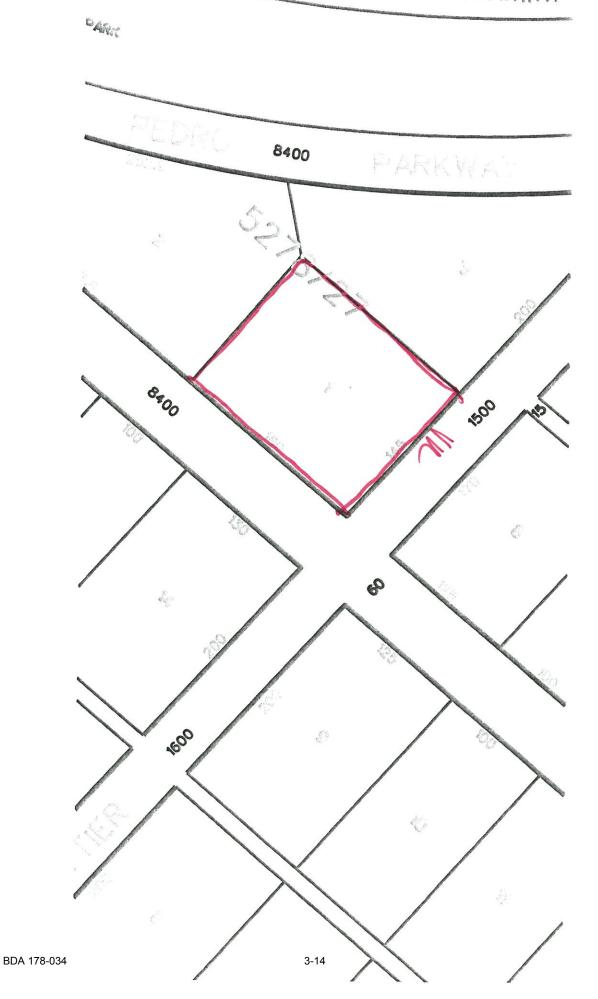
BDA178-034. Application of Robert Baldwin for a variance to the front yard setback regulations at 8457 SAN BENITO WAY. This property is more fully described as item 1, Block 27/5278 and is zoned PD-575. (Subarea D) which requires a front yard setback of 50 feet. The applicant proposes to construct a single family resident a structure and provide a 30 foot front yard setback measured at the foundation (with a 2 foot roof eave), which will require a 20 foot variance to the front yard setback regulation.

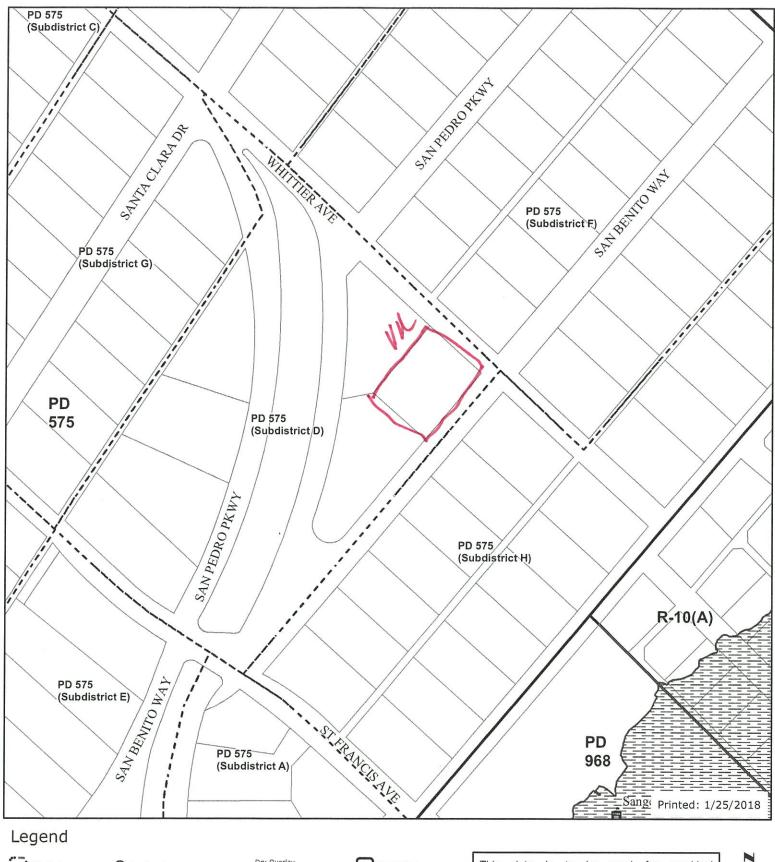
Sincerely,

Philip Sikes, Building Official

·9 33 (8)

3-13

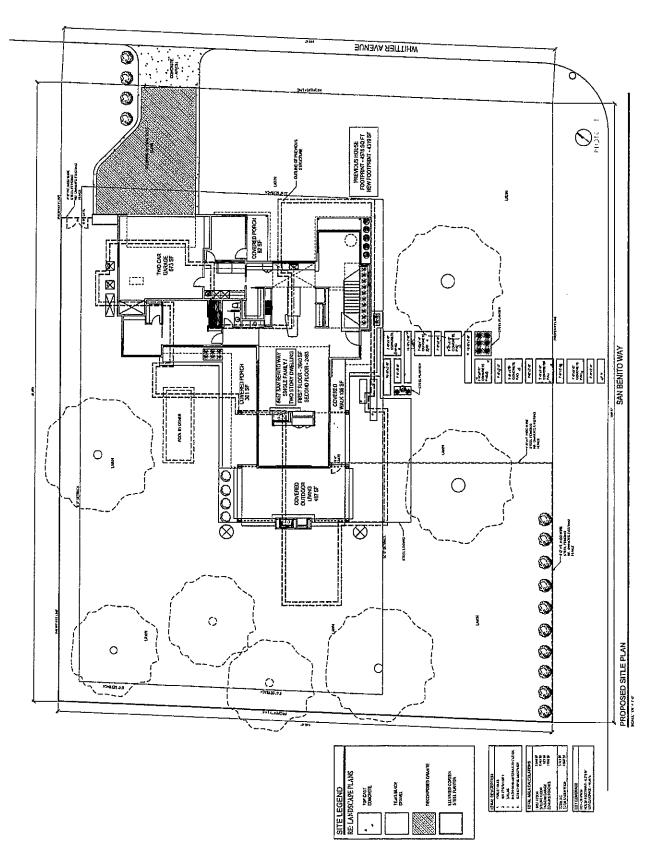


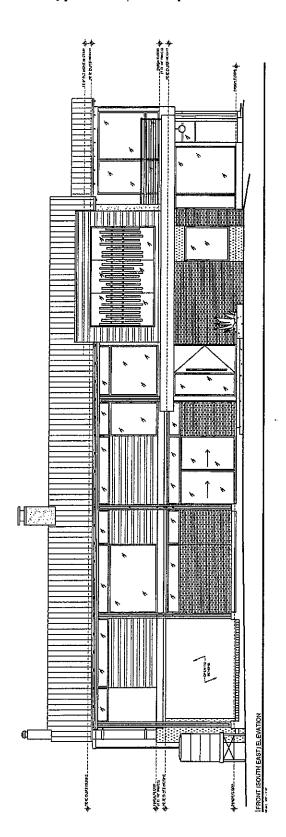


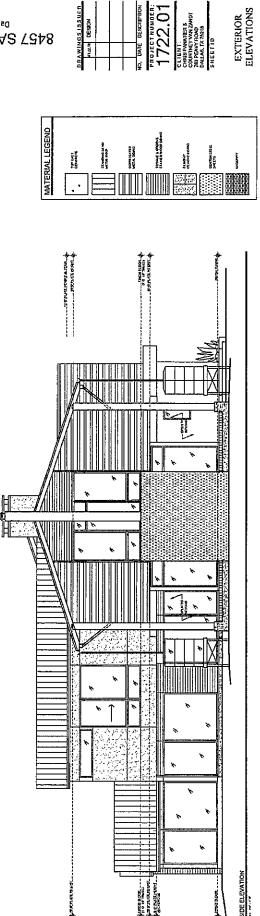
City Limits	$\sim$ railroad	Dry Overlay	CD Subdistricts
School	Certified Parcels		PD Subdistricts
Floodplain	Base Zoning	D-1	PDS Subdistricts
100 Year Flood Zone	PD193 Oak Lawn	SP	NSO Subdistricts
Mill's Creek	Dallas Environmental Corridors	MD Overlay	NSO_Overlay
Peak's Branch  X Protected by Levee	SPSD Overlay	Historic Subdistricts	Escarpment Overlay
	Deed Restrictions 78-034	Historic Overlay	Parking Management Overla 3-15
— BDA I	SUP	Height Map Overlay	Shop Front Overlay

This data is to be used for graphical representation only. The accuracy is not to be taken/used as data produced by a Registered Professional Land Surveyor (RPLS) for the State of Texas. 'This product is for informational purposes and may not have been prepared for or be suitable for legal, engineering, or surveying purposes. It does not represent an on-the-ground survey and represents only the approximate relative location of property boundaries.' (Texas Government Code § 2051.102)

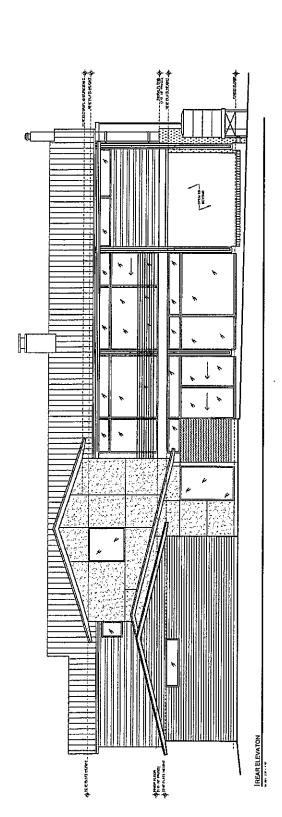


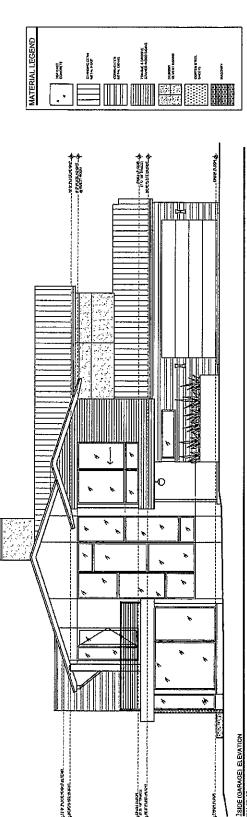


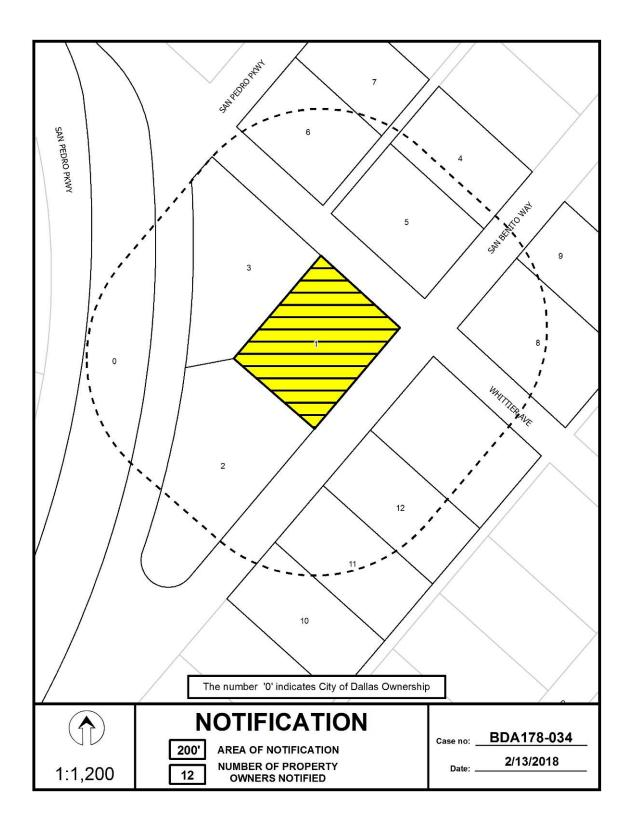




EXTERIOR ELEVATIONS







BDA 178-034 3-19

## Notification List of Property Owners BDA178-034

### 12 Property Owners Notified

Label #	Address		Owner
1	8457	SAN BENITO WAY	PANATIER CHRISTOPHER &
2	8441	SAN BENITO WAY	HOPSON ROBERT J &
3	1515	WHITTIER AVE	SWIRCZYNSKI HERBERT B
4	8515	SAN BENITO WAY	MIER BRIAN C & JENNIFER T
5	8507	SAN BENITO WAY	RAY CARL D &
6	8506	SAN PEDRO PKWY	GULLEDGE ROSEMARY
7	8514	SAN PEDRO PKWY	DEBUS RICHARD & QIAO LI
8	8506	SAN BENITO WAY	NOSTER TRINA G
9	8514	SAN BENITO WAY	COHEN BARBARA
10	8430	SAN BENITO WAY	YOUNGBLOOD GARY K TR
11	8438	SAN BENITO WAY	CROW KYLE
12	8446	SAN BENITO WAY	BELL MICHAEL B & JENELLE HAMPTON BELL

BDA 178-034 3-20